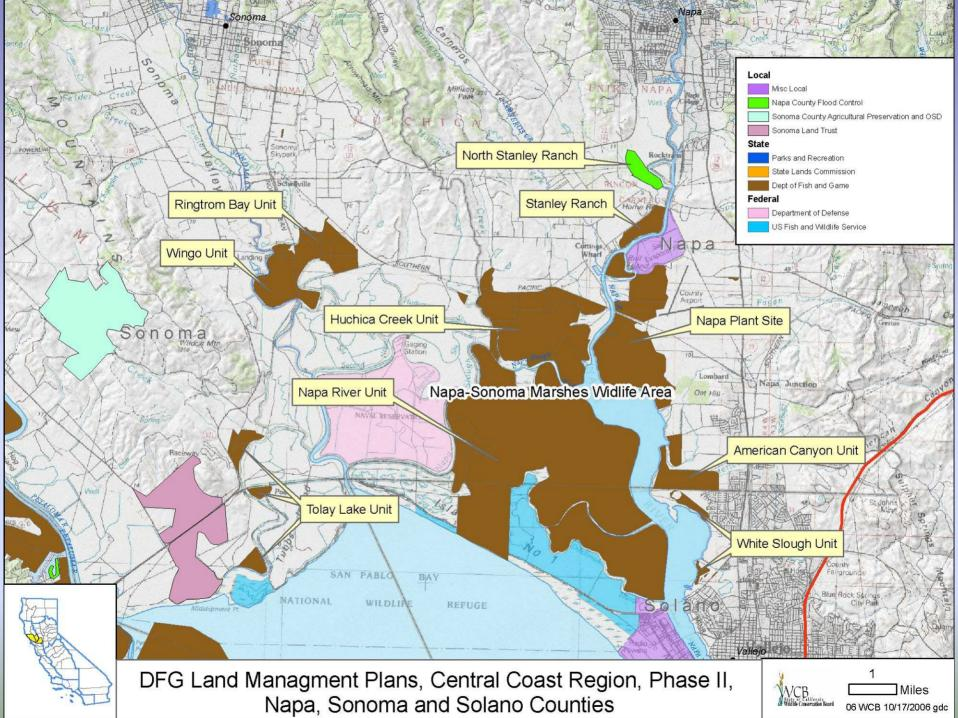
Eagle Lake, Spaulding Tract Boat Ramp, Lassen County

> November 16, 2006 WCB Board Meeting State Capitol, Room 4203 Sacramento, California 95814







Tolay Creek Unit



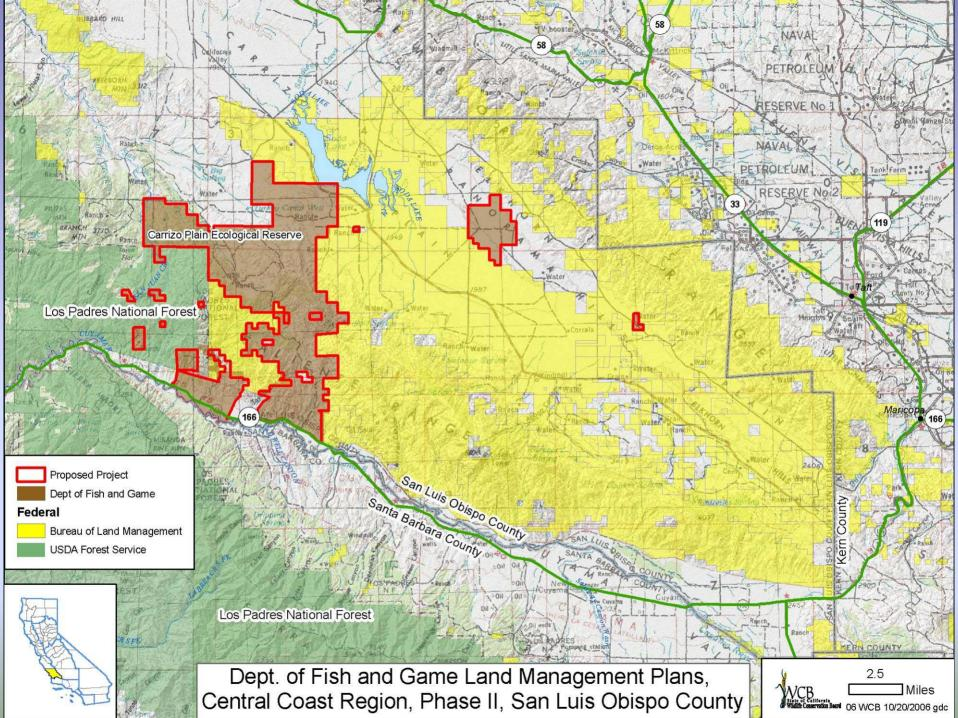
Huichica Creek Unit, Coon Island



Napa River Unit



Ringstrom Bay Unit





Aerial photo of Chimineas Ranch Unit



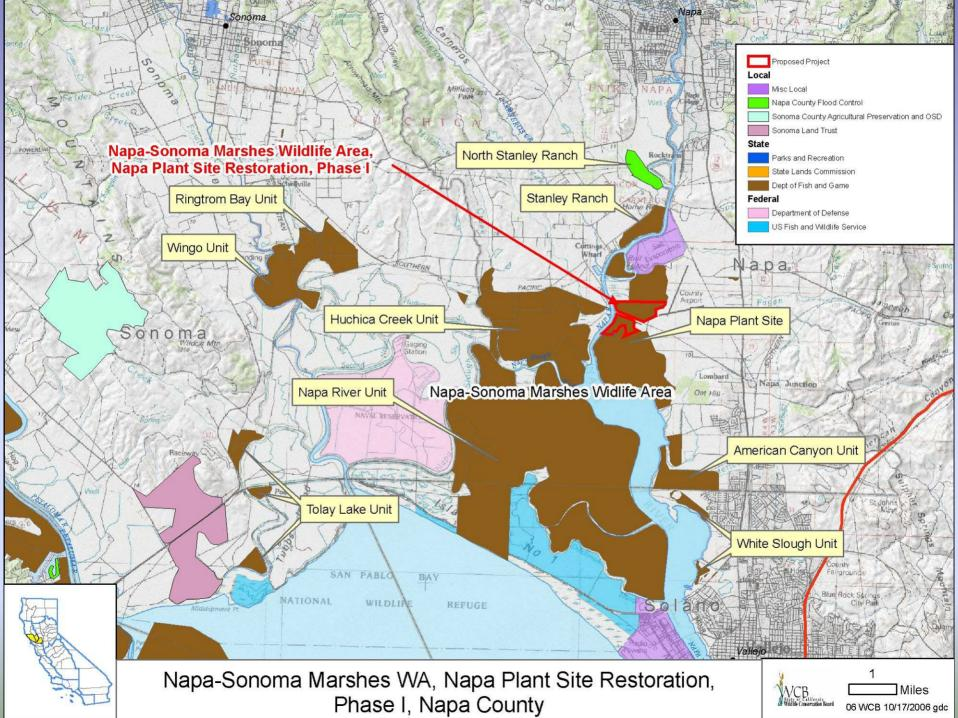
Broken Dam Lake



Oak woodland habitats



bull tule elk on Carrizo Plain American Unit





Northeastern corner of pond 10 (looking southwest)



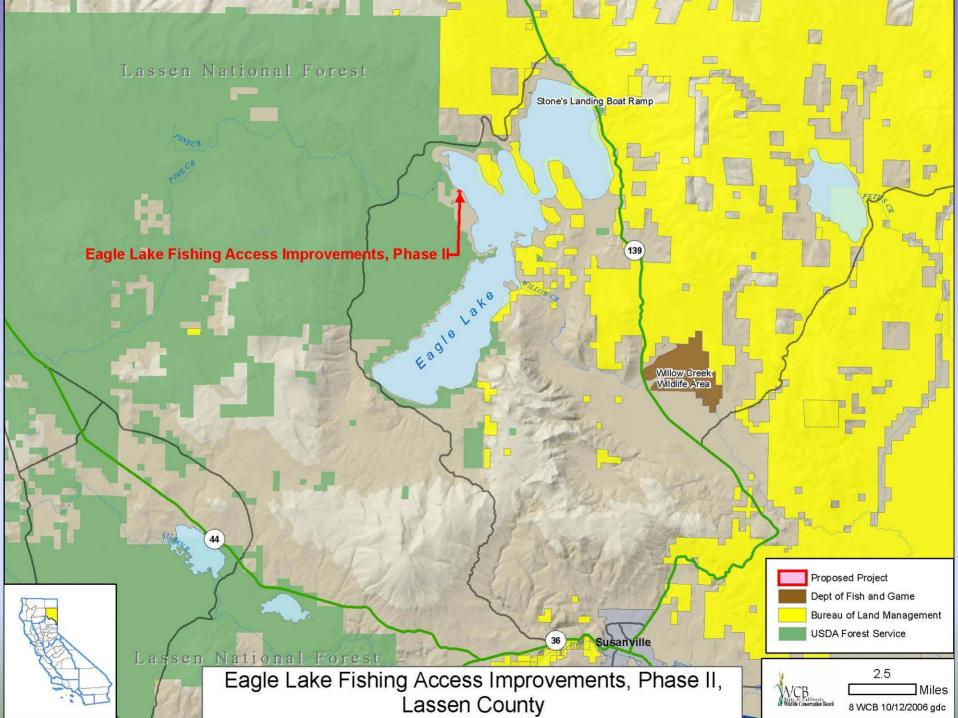
Northwestern corner of pond 9 (looking south)



Seasonal wetland habitats (looking northeast)



Aerial view of wash pond area of Phase 1 Restoration



Eagle Lake Fishing Access Improvements, Phase II, Lassen County



A 32-foot section of dock will be added to get the public courtesy mooring into deeper water.

Eagle Lake Fishing Access Improvements, Phase II, Lassen County



The north ramp will be extended 8.5 feet and dredged to facilitate boat launching in low water conditions.

Eagle Lake Fishing Access Improvements, Phase II, Lassen County



Railing will be added to these ramps to comply the Americans with Disabilities Act.





Key reach of Buena Vista Creek



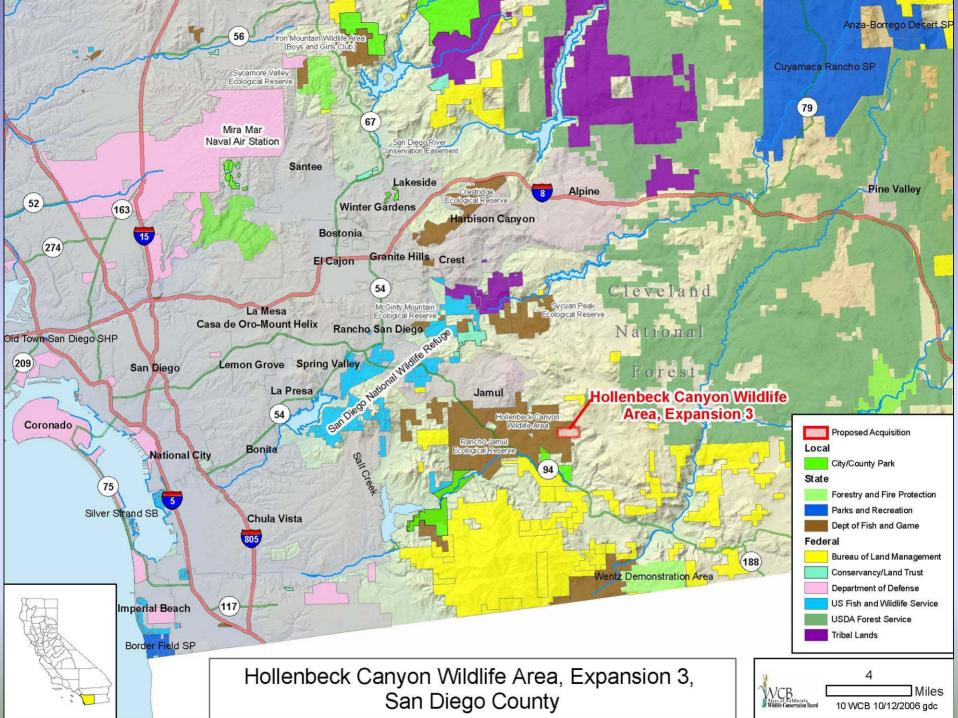
Artesian pond just south of Buena Vista Creek




Coastal California gnatcatcher



least Bell's vireo





A wildlife movement corridor, the property provides habitat for sensitive species including orange-throated whiptail, northern red diamond rattlesnake, and California gnatcatcher



California gnatcatcher



Orange-throated whiptail

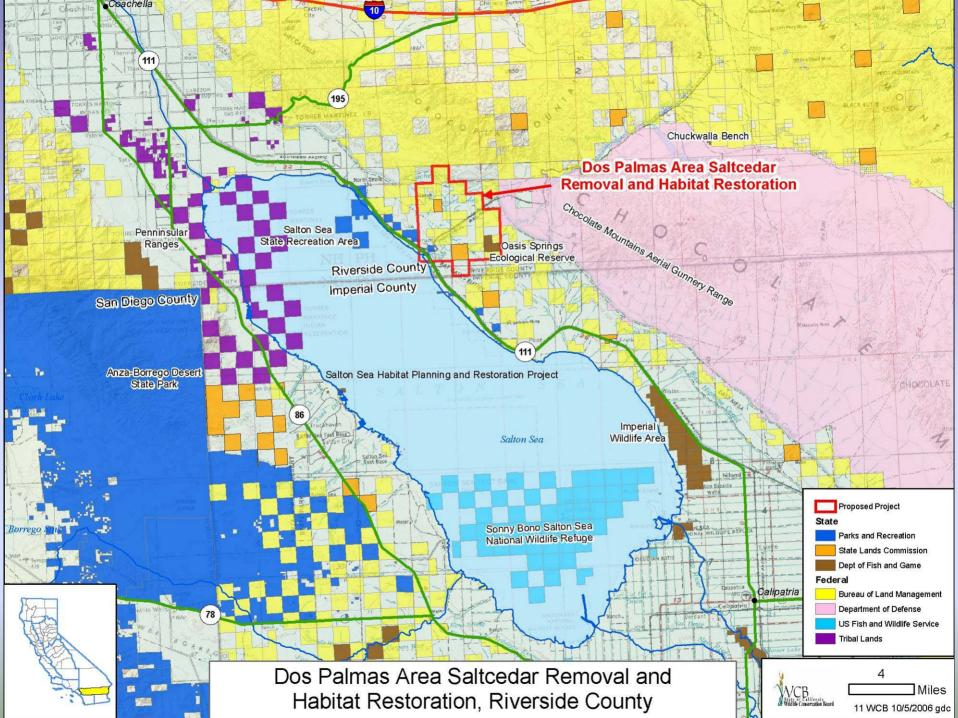
A1930

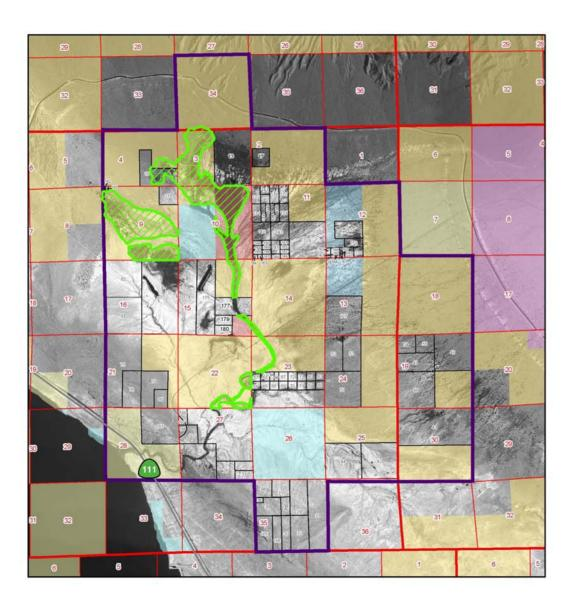


Euphydryas editha quino of Otay Mtn., San Diego Co., CA, USA 15-III-05

© 2005 Doug Aguillard

Quino checkerspot butterfly





Dos Palmas ACEC



Legend









Dos Palmas area. Green areas are where saltcedar has been sprayed with herbicide.









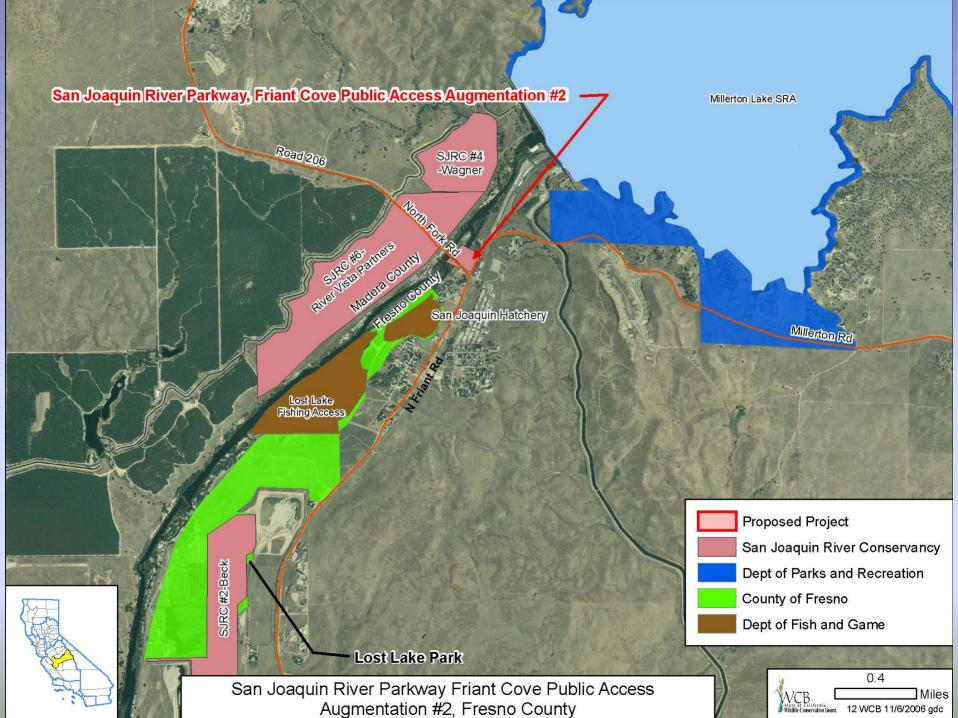
Yuma Clapper Rail

Desert Pupfish





COPYRIGHT © NOELLA BALLENGER




San Joaquin River Parkway, Friant Cove Public Access, Augmentation #2, Fresno County



Proposed parking area. The river is indicated by the tree-line. North Fork Road is on the left.

San Joaquin River Parkway, Friant Cove Public Access, Augmentation #2, Fresno County



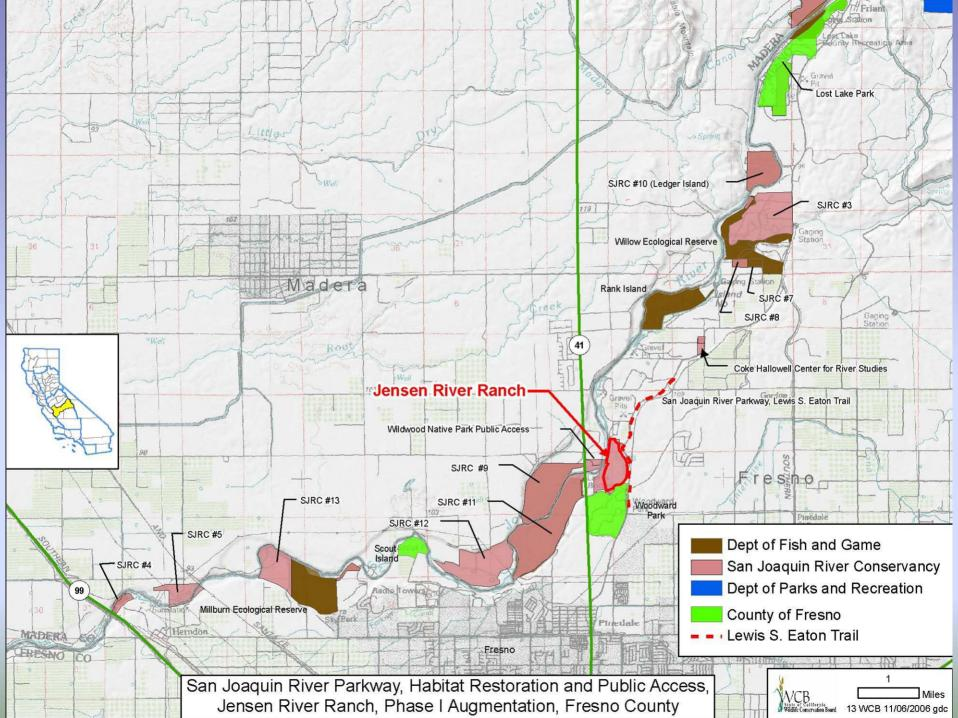


Site of proposed car-top boat launch and terminus of barrier-free path.

San Joaquin River Parkway, Friant Cove Public Access, Augmentation #2, Fresno County




Canoes soon to be launched at site.





View of Jensen Ranch property, looking north, to be cleared of weedy species before construction begins.



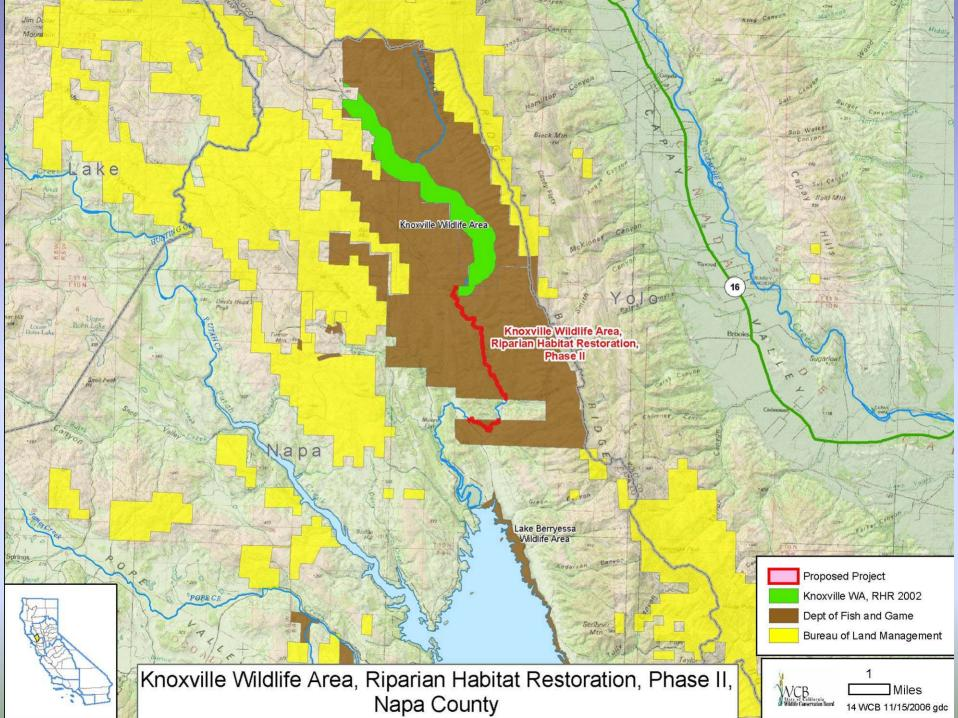
Jensen Ranch Trail, San Joaquin River view.



Stormwater treatment channel at Jensen River Ranch



MacMichael Trail to San Joaquin River



Knoxville Wildlife Area, Riparian Habitat Restoration Phase II, Napa County



Untreated tamarisk is growing in the streambed of Eticuera Creek; this is a typical sight, and will be removed during this project.

Knoxville Wildlife Area, Riparian Habitat Restoration Phase II, Napa County



Piles of tamarisk that were cut by CDF crew earlier this year. These plants will resprout and the project will spray them with herbicide.





The bright green plants are re-sprouting tamarisk, at the "whip" stage. This is the best stage for herbicide application, and these plants will be treated this year.

Knoxville Wildlife Area, Riparian Habitat Restoration Phase II, Napa County



This is a section of the creek that was treated in Phase I (finished in 2005) and is regenerating healthy native vegetation (willow, cattails, cottonwood, etc.)