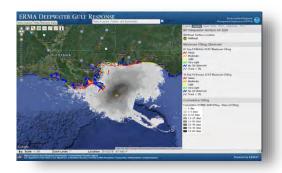
office of Response and Restoration







Environmental Response Management Application (ERMA®)

Matt Dorsey NOAA Office of Response & Restoration Chevron OSPR Technology Conference San Ramon, CA February 27th, 2017



Presentation Overview

ERMA

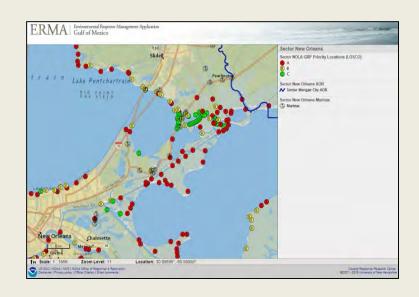
- Overview
- Recently Released Developments
- Recent GRP Data Efforts
- Where we are headed

National DIVER Portal

- Overview
- File Collections
- Explorer
- Public DIVER

What is ERMA?

- Common Operating Picture (COP)
- Web-based mapping tool
- Centralized access to information
- Increases communication, coordination, and efficiency
- Prepare for, respond to, assess impacts from incidents or conditions
- Analyze and visualize environmental information relevant to all hazards

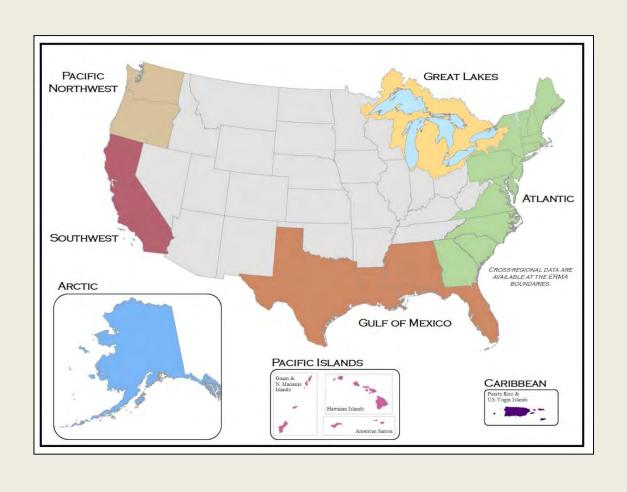


Key ERMA Functionality

- Tiered system security
- Build customized maps and share with others.
- Open source technology
- Interoperability with external systems



Where is ERMA?



NOAA ERMA Support

Requested through the NOAA SSC

- Small spill: Remote Support
 - o OSPR GIS
- Large Event: On-Scene Support → PRFA
 - Immediate availability of existing planning and real time data
 - Provides incident specific data for Unified Command
 - Situational Awareness to Off-Site Leadership & Partners
 - Ensures Federal Retention of Response Data

How ERMA is Used in Response

Operations Section

- Incident Location
- Vessel Locations
- Dispersant Zones
- In-Situ Burns
- Divisions & Segments
- Booming Strategies

Environmental Unit

- Threatened & Endangered Species
- SCAT Data
- Sensitive Sites
- Wildlife Observations
- Overflight Observations

Situation Unit

- Mirror SitStat Board
- Trajectories
- Weather
- Current Operations

Unified Command

Up-To-Date Picture of All Operations

JIC

- Up-To-Date Picture of All Operations
- Potential to show publically released data

New ERMA Developments - Interoperability

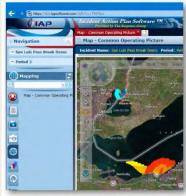


NEW Feature:

Secure Electronic Data Sharing

- Tokenized
- IP Specific
- Event Specific

TRG IAP/IMSS





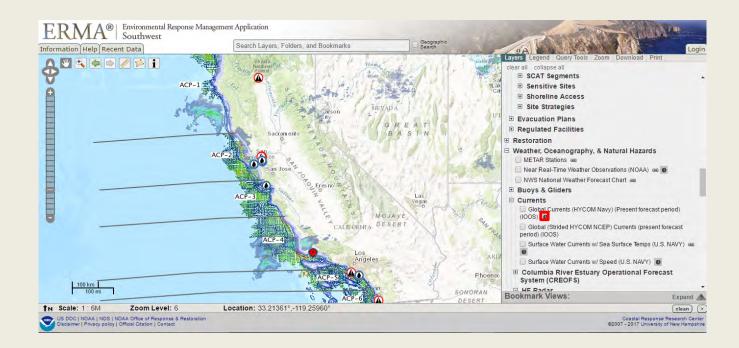


Response Manager, Flex Viewer, NDOW, Shell, ArcGIS Online

New ERMA Developments - Time Slider

- Time Slider
 - Allows User to step data through time
 - Multiple Datasets at one time
 - Can be used with shapefile based layers and WMS T





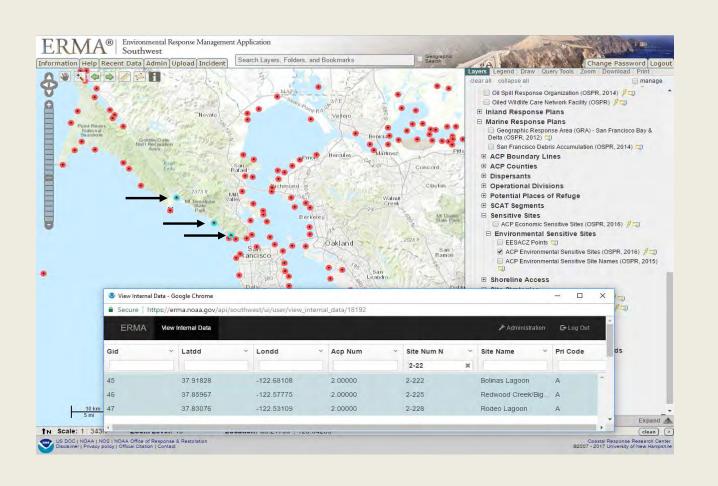
New ERMA Developments - Select Records

- Allows interactive selection
 - –Data View
 - Identify Window map to dataview selection
 - Polygons can be used for overlay queries of other layers



NOAA National Ocean Service Office of Response and Restoration

New ERMA Developments - Select Records



New ERMA Developments - Web Cam

- Feature based web cams
 - Uses Iframe to take advantage of the native viewer provided by the feed.
 - Can authenticate to password protected feeds.

- Example: Okeanos Explorer
 - Ocean exploration cruise Deepwater near
 American Samoa and Samoa

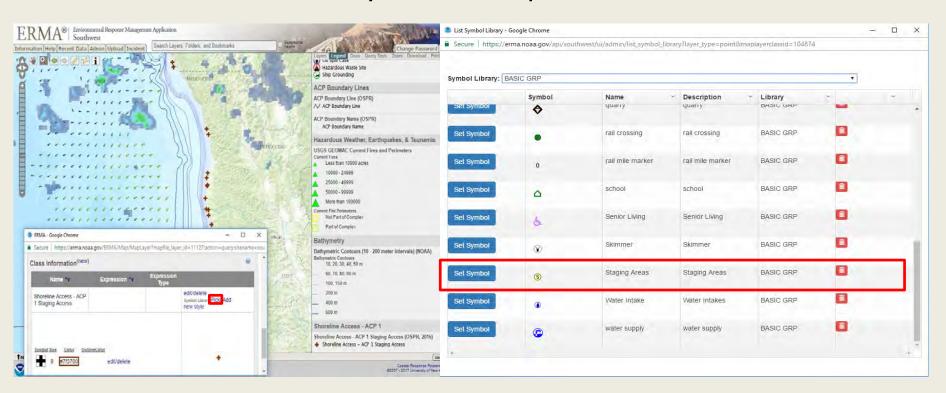
GRP Work - BSEE/EPA Contingency Plan Support Contracts

- 2015 BSEE and EPA contract funding to inventory, ingest, and deliver current GRP data via ERMA
- Develop recommendations on GRP creation and visualization for ERMA and other GIS systems
- Create tools to support creation of new GRP data (ERMA Draw) and enhanced ESI queries and reporting (ICS 232/RAR)

NOAA National Ocean Service Office of Response and Restoration

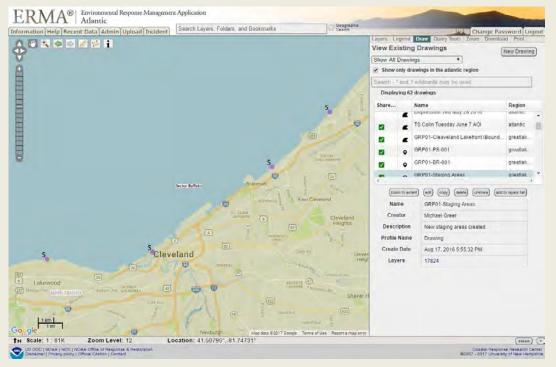
New GRP Tools in ERMA - Symbol Library

• Standardized sets of symbols for uploader to choose from.



New GRP Tools in ERMA - Draw Tool

 Allows draft GRP plans and edits to be shared with many for review and then added to ERMA table of contents when finalized.

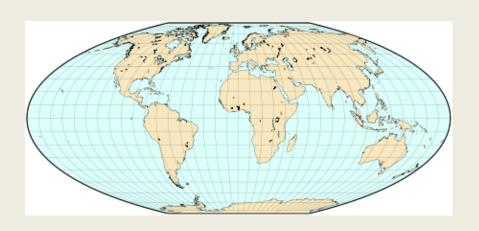


ERMA Near Future

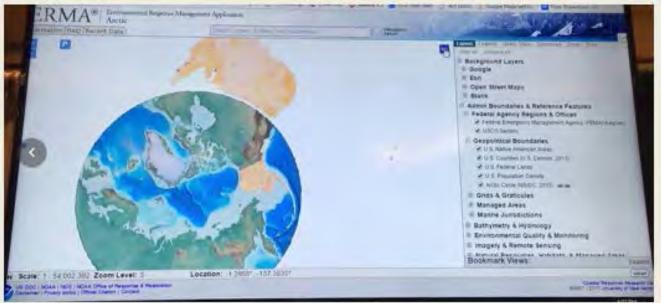
- Migration to Openlayers 3
 - Client-side vector rendering (quicker reaction/drawing)
 - Better support for:
 - Web Feature Services
 - Image Services
 - Opens the door to optimizing ERMA for use on mobile devices
- Polar Projections
 - Arctic Priority Region
- Continued Security Assessment and testing

NOAA | National Ocean Service | Office of Response and Restoration

Polar Projections







Overview

DIVER

(Data Integration, Visualization, Exploration, and Reporting)

DIVER is a data warehouse and query application. The DIVER approach integrates and standardizes datasets so users can query across data holdings and download information and results.



DIVER: Key Capabilities





File Collections (Field Data)

Ingest and manage data from many sources; structured and unstructured

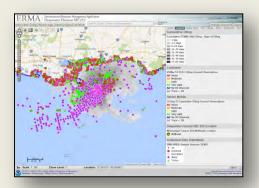
Data Warehouse (ETL)

Integrate and standardize data from multiple sources (e.g. fieldcollected data, laboratory data, analysis)

Samples Ocean Data **Observations Photos Projects**

Query and Export Tools (Structured/Formatted Data)

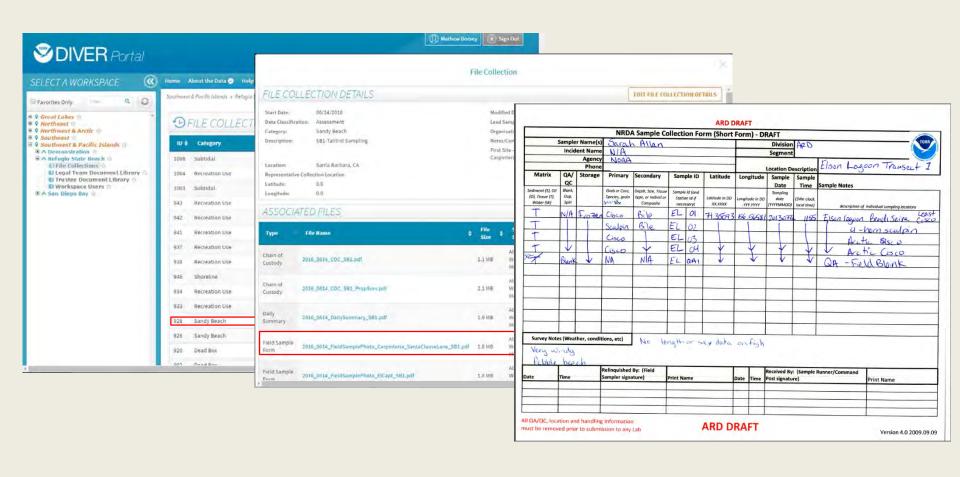






NOAA | National Ocean Service | Office of Response and Restoration

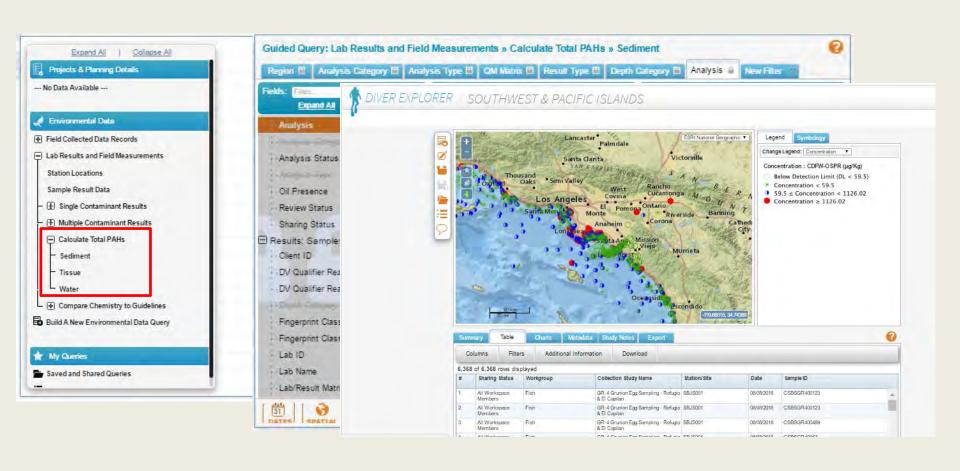
DIVER File Collections: Southwest





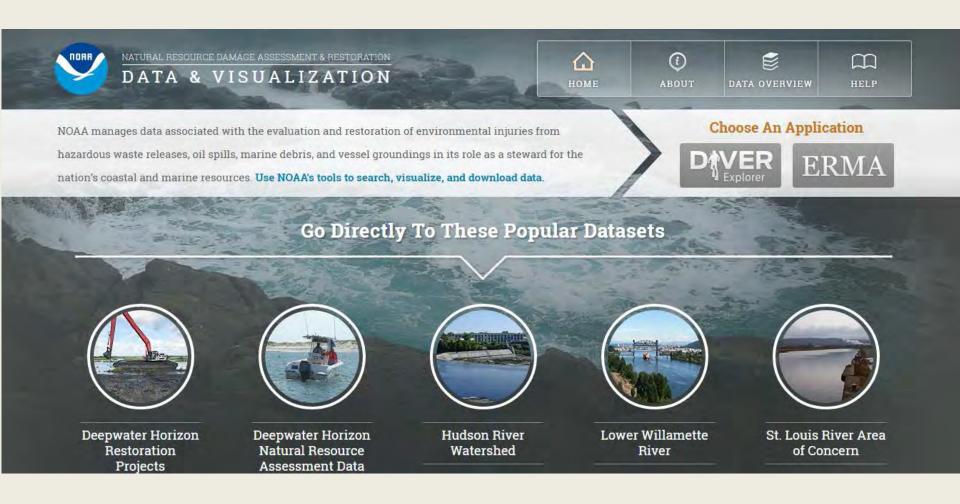
NOAA National Ocean Service Office of Response and Restoration

DIVER Explorer: Southwest



NOAA National Ocean Service Office of Response and Restoration

Public DIVER



https://www.diver.orr.noaa.gov

Questions?

Southwest ERMA URL

https://erma.noaa.gov/southwest

National DIVER Portal URL

https://www.diver.orr.noaa.gov