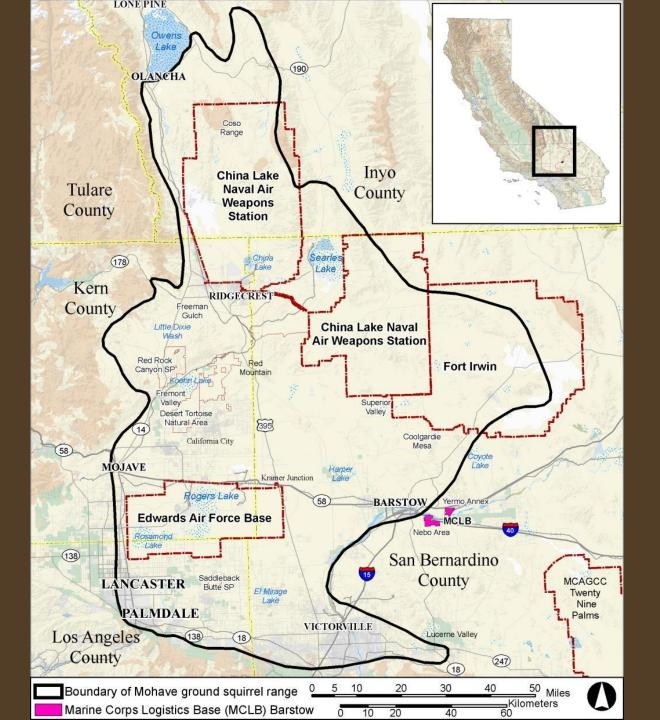
MOHAVE GROUND SQUIRREL SURVEYS AT MARINE CORPS LOGISTICS BASE BARSTOW

Phil Leitner

CSU Stanislaus

Endangered Species Recovery Program

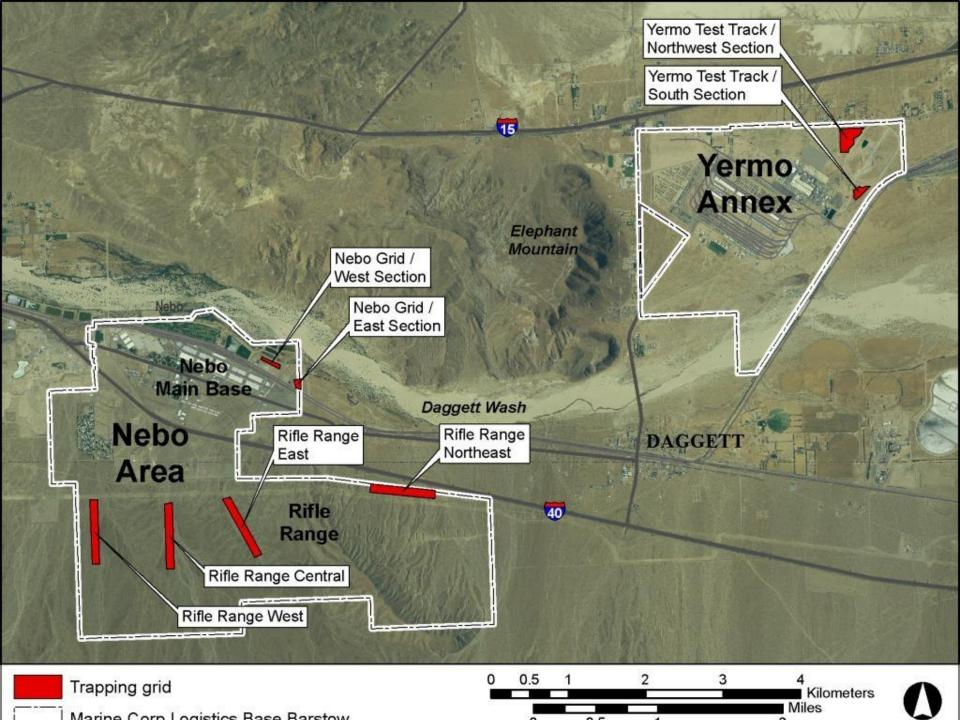


MARINE CORPS LOGISTIC BASE BARSTOW

- Located several miles east of Barstow
- 3 land parcels totaling 5405 acres
- Warehouses, repair shops, military housing concentrated at Nebo and Yermo
- Rifle Range is 2438 acres of desert scrub habitat
- Smaller patches of desert habitat at Nebo and Yermo

MOHAVE GROUND SQUIRREL SURVEY 2009

- It has been suggested that Mohave ground squirrels could occur at MCLB
- CNDDB has historic records in Barstow and near Daggett
- Six study sites were selected
 - One at Nebo property
 - One at Yermo Test Track
 - Four on the Rifle Range



Grid name	Type of trap	Number of traps	Trapping effort (trap-days)
Rifle Range West	Pymatuning	100	500
Rifle Range Central	Pymatuning	100	500
Rifle Range East	Sherman	100	500
Rifle Range Northeast	Sherman	100	500
Nebo Main Base			
West Section	Pymatuning	15	75
East Section	Pymatuning	15	75
Yermo Test Track			
Northwest Section	Pymatuning	67	335
South Section	Pymatuning	26	130

April 2009 Trapping Results

Grid	Trapping dates	Mohave ground squirrel			White-tailed antelope squirrel		
		Adult			Adult		
		Male	Female	Juvenile	Male	Female	Juvenile
Rifle Range West	April 16-20	0	0	0	3	3	1
Rifle Range Central	April 16-20	0	0	0	1	6	0
Rifle Range East	April 17-21	0	0	0	2	6	0
Totals		0	0	0	6	15	1

May 2009 Trapping Results

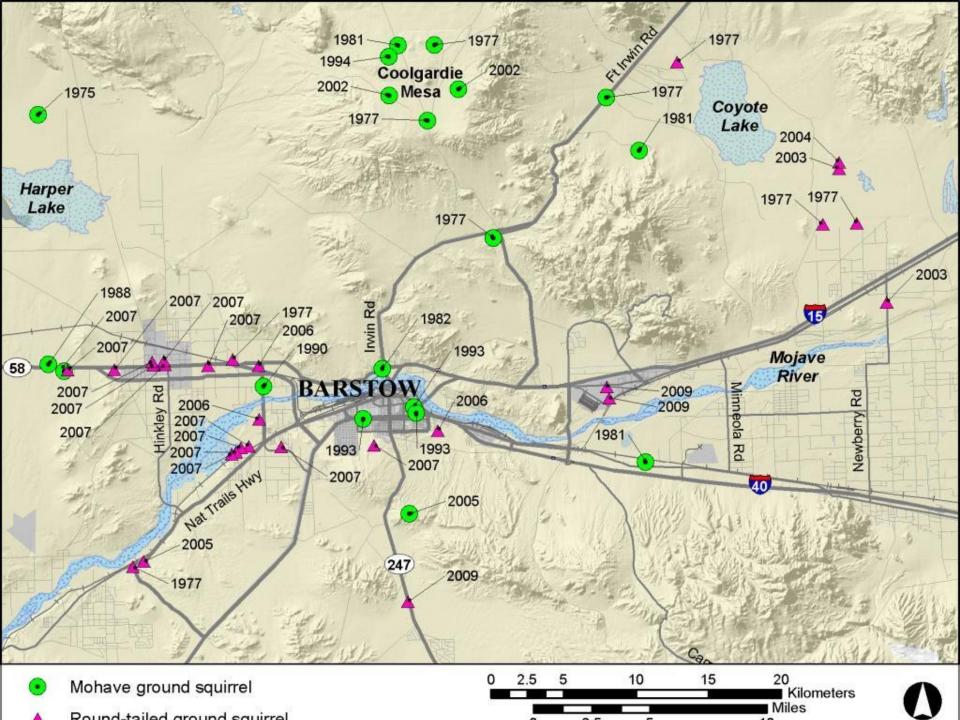
Grid	Trapping dates	Round-tailed ground squirrel			White-tailed antelope squirrel		
		Adult			Adult		
		Male	Female	Juvenile	Male	Female	Juvenile
Rifle Range Northeast	May 10-14	0	0	0	4	4	14
Nebo Main Base	May 10-14	0	0	0	2	3	2
Yermo Test Track	May 11-15	0	4	0	0	0	0
Totals		0	4	0	6	7	16

Summary

- No MGS detected at any trapping site
- Adult female RTGS at Yermo Test Track
 - Sandy creosote bush habitat near Mojave
 River Wash
 - No juvenile RTGS trapped or seen
 - Adult females were post-lactating
- AGS at all grids in Rifle Range and Nebo
 - No AGS detected at Yermo

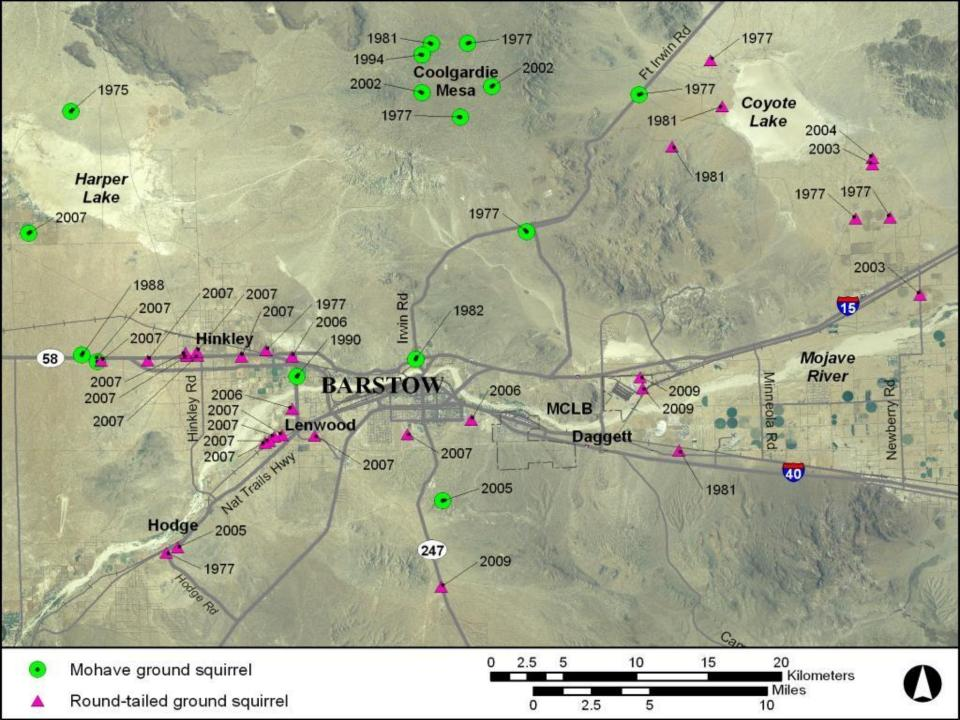
MGS Status in Barstow Region

- CNDDB records show MGS east of MCLB near Daggett
- Several MGS occurrences to west in Barstow
- Visual detection in 2005 near Barstow landfill
- Also a number of RTGS records in Barstow region



CNDDB Corrections

- 1981 records near Daggett and west of Coyote Dry Lake were RTGS
- 1993 records in Barstow are being removed from CNDDB
 - They were based on auditory or visual detections
 - The species identity is now considered uncertain



Current Picture

- Clear recent evidence for MGS presence at Coolgardie Mesa, Harper Lake, and west of Hinkley
- Barstow landfill sighting is only recent evidence S and E of Mojave River and Fort Irwin Road
- Area around landfill should be surveyed to clear up status here