Mohave Ground Squirrel Research in the Olancha-Cartago Area

2001-2014

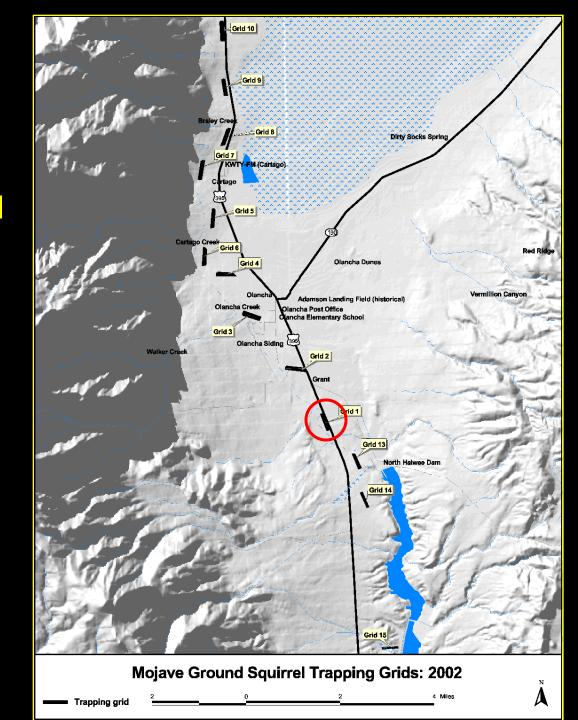
Patrick Kelly
CSU Stanislaus
Endangered Species
Recovery Program



Mohave Ground Squirrel Research in the Olancha -Cartago area, 2001-2014.

13 grids trapped overall since 2001.

Today: 1 grid



Olancha MGS Captures 2001-2004

GRID # (N > S)	Mar/May 2001	Mar 2002	May 2002	April 2003	April 2004
2*	0	4 (1M, 3F)	3 (OM, 3F)	0	-
1*	0	6 (4M, 2F)	3 (3M, 0F)	0	3 (3M, 0F)
13	-	4 (2M, 2F)	-	-	-
14	-	3 (1M, 2F)	-	-	-

^{*} Grids 1 & 2 were trapped for one week in both March & May of 2001 & 2002, and for one week in April 2003 & 2004

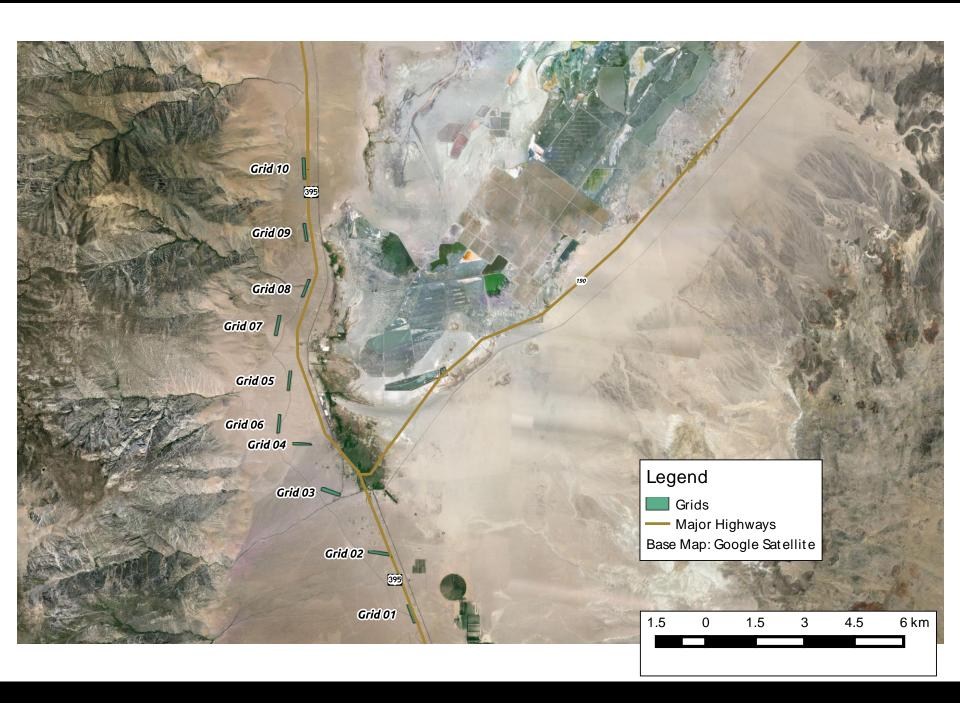
Olancha MGS Captures 2005-2007

GRID # Mar April 2005 2006 2007

2 (1m, 1F) 2 (2F)

No Trapping


































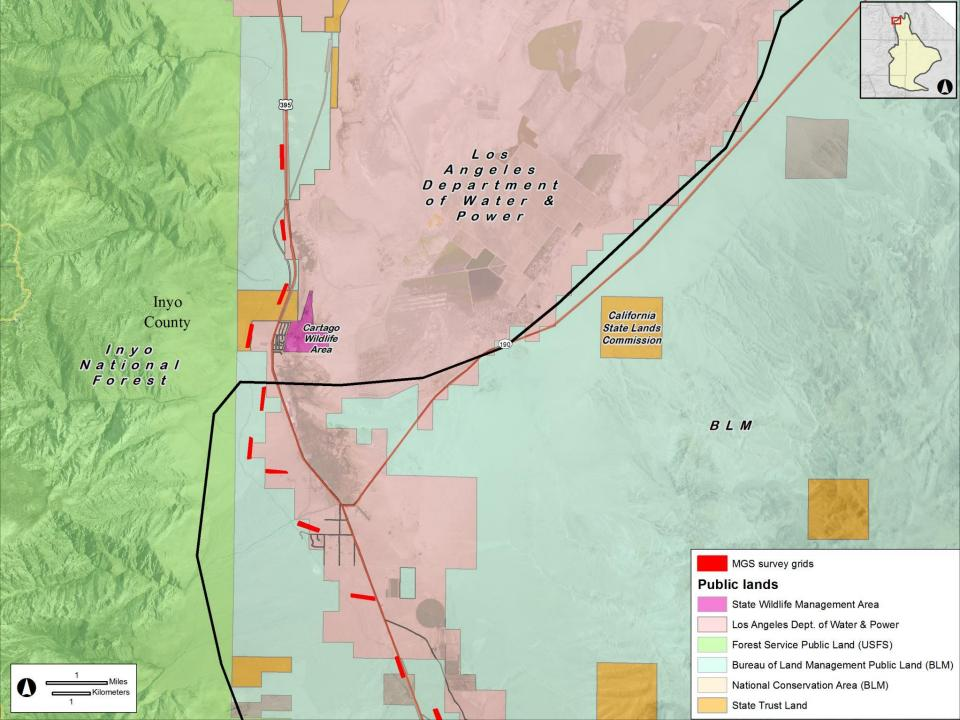




Olancha MGS Captures 2005-2014

GRID#	Mar 2005	2006	April 2007	2008- 2013	April* 2014	
1	2 (1m, 1F)		2 (2F)		0	
		No Trapping		No Trapping		

^{*} In April 2014, only about half of Grid 1 was trapped (every other station on BLM part of the grid.





Acknowledgements

This work was conducted with the support of:

California Department of Transportation
California Department of Fish and Wildlife
US Bureau of Land Management
Private Land Owners
California State University, Stanislaus
and the Staff of the CSU Stanislaus,
Endangered Species Recovery Program.