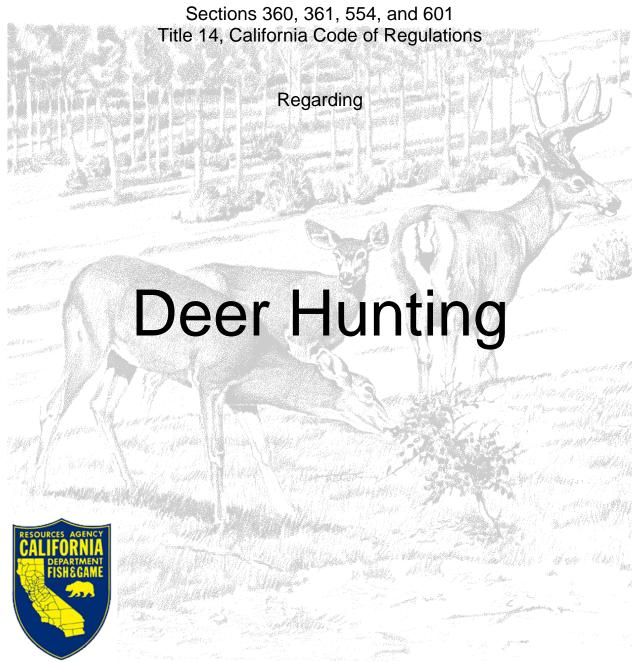
FINAL ENVIRONMENTAL DOCUMENT



April 10, 2007

STATE OF CALIFORNIA THE RESOURCES AGENCY DEPARTMENT OF FISH AND GAME

TABLE OF CONTENTS

LIST OF TABLES	ii
LIST OF FIGURES	
LIST OF APPENDICES	iv
CHAPTER 1. SUMMARY	1
PROPOSED PROJECT AND ALTERNATIVES	اا
SUMMARY OF IMPACTS AND MITIGATION	
AREAS OF CONTROVERSY	
ISSUES TO BE RESOLVED	
FUNCTIONAL EQUIVALENCY	3
OLIABTED A THE PROPOSED ACTION	
CHAPTER 2. THE PROPOSED ACTION	4
BACKGROUND AND EXISTING CONDITION	
POLICY CONSIDERATIONS	
POTENTIAL FOR SIGNIFICANT EFFECT	74
CHAPTER 3. ALTERNATIVES	/ /
NO PROJECT	77
ALTERNATIVE 2 - HIGH KILL	
ALTERNATIVE 3 - LOW KILL	77
CHARTER 4 DECRONGED TO COMMENTO DECARRING THE PROPOSER	
CHAPTER 4. RESPONSES TO COMMENTS REGARDING THE PROPOSED	70
PROJECT	/8

LIST OF TABLES

Table 1.	Impact Summary	2
Table 2.	Current Regulations and Proposed Modifications	74
	·	
Table 3.	Impacts of Proposed Regulation Modification	75

LIST OF FIGURES

Figure 1.	Alternative Evaluation Process	. 5
Figure 2.	Tag and Season Allocation Process	. 6

LIST OF APPENDICES

APPENDIX 1. REGULATORY LANGUAGE FOR PROPOSED PROJECT	A-1
APPENDIX 2. ZONE SPECIFIC HUNT ALTERNATIVE TABLES	A-30
A Zone Hunt Alternatives	
Appendix 2-1. A Zone Hunt Alternatives	
B Zone Hunt Alternatives	
Appendix 2-2. B Zones Hunt Alternatives	A-32
C Zone Hunt Alternatives	
Appendix 2-3. C Zones Hunt Alternatives	
D Zone Hunt Alternatives	
Appendix 2-4. Zones D3, D-4, and D-5 Hunt Alternatives	
Appendix 2-5. Zone D-6 Hunt Alternatives	
Appendix 2-6. Zone D-7 Hunt Alternatives	
Appendix 2-7. Zone D-8 Hunt Alternatives	
Appendix 2-8. Zone D-9 Hunt Alternatives	
Appendix 2-9. Zone D-10 Hunt Alternatives	
Appendix 2-10. Zones D-11, D-13 and D-15 Hunt Alternatives	
Appendix 2-11. Zone D-12 Hunt Alternatives	
Appendix 2-12. Zone D-14 Hunt Alternatives	
Appendix 2-13. Zone D-16 Hunt Alternatives	
Appendix 2-14. Zone D-17 Hunt Alternatives	
Appendix 2-15. Zone D-19 Hunt Alternatives	
X Zone Hunt Alternatives	
Appendix 2-16. Zone X-1 Hunt Alternatives	
Appendix 2-17. Zone X-2 Hunt Alternatives	
Appendix 2-18. Zone X-3a Hunt Alternatives	
Appendix 2-19. Zone X-3b Hunt Alternatives	
Appendix 2-20. Zone X-4 Hunt Alternatives	
Appendix 2-21. Zone X-5a Hunt Alternatives	
Appendix 2-22. Zone X-5b Hunt Alternatives	
Appendix 2-23. Zone X-6a Hunt Alternatives	
Appendix 2-24. Zone X-6b Hunt Alternatives	
Appendix 2-25. Zone X-7a Hunt Alternatives	
Appendix 2-26. Zone X-7b Hunt Alternatives	A-46
Appendix 2-27. Zone X-8 Hunt Alternatives	A-46
Appendix 2-28. Zone X-9a Hunt Alternatives	A-47
Appendix 2-29. Zone X-9b Hunt Alternatives	A-47
Appendix 2-30. Zone X-9c Hunt Alternatives	A-47
Appendix 2-31. Zone X-10 Hunt Alternatives	A-48
Appendix 2-32. Zone X-12 Hunt Alternatives	A-48
APPENDIX 3. POPULATION ANALYSIS TABLES	A-49
Appendix 3-1. A Zone Population Analysis	
Appendix 3-2. Zone B-1 Population Analysis	
Appendix 3-3. Zone B-2 Population Analysis	
Appendix 3-4. Zone B-3 Population Analysis	

Appendix 3-5. Zone B-4 Population Analysis	
Appendix 3-6. Zone B-5 Population Analysis	
Appendix 3-7. Zone B-6 Population Analysis	
Appendix 3-8. Zone C-1 Population Analysis	
Appendix 3-9. Zone C-2 Population Analysis	
Appendix 3-10. Zone C-3 Population Analysis	
Appendix 3-11. Zone C-4 Population Analysis	
Appendix 3-12. Zone D-3 Population Analysis	
Appendix 3-13. Zone D-4 Population Analysis	
Appendix 3-14. Zone D-5 Population Analysis	
Appendix 3-15. Zone D-6 Population Analysis	
Appendix 3-16. Zone D-7 Population Analysis	
Appendix 3-17. Zone D-8 Population Analysis	
Appendix 3-18. Zone D-9 Population Analysis	
Appendix 3-19. Zone D-10 Population Analysis	
Appendix 3-20. Zone D-11 Population Analysis	
Appendix 3-21. Zone D-12 Population Analysis	
Appendix 3-22. Zone D-13 Population Analysis	
Appendix 3-23. Zone D-14 Population Analysis	
Appendix 3-24. Zone D-15 Population Analysis	
Appendix 3-25. Zone D-16 Population Analysis	
Appendix 3-26. Zone D-17 Population Analysis	
Appendix 3-27. Zone D-19 Population Analysis	
Appendix 3-28. Zone X-1 Population Analysis	
Appendix 3-29. Zone X-2 Population Analysis	
Appendix 3-30. Zone X-3a Population Analysis	
Appendix 3-31. Zone X-3b Population Analysis	
Appendix 3-32. Zone X-4 Population Analysis	
Appendix 3-33. Zone X-5a Population Analysis	
Appendix 3-34. Zone X-5b Population Analysis	A-66
Appendix 3-35. Zone X-6a Population Analysis	
Appendix 3-36. Zone X-6b Population Analysis	A-67
Appendix 3-37. Zone X-7a Population Analysis	
Appendix 3-38. Zone X-7b Population Analysis	A-68
Appendix 3-39. Zone X-8 Population Analysis	
Appendix 3-40. Zone X-9a Population Analysis	A-69
Appendix 3-41. Zone X-9b Population Analysis	A-70
Appendix 3-42. Zone X-9c Population Analysis	A-70
Appendix 3-43. Zone X-10 Population Analysis	A-71
Appendix 3-44. Zone X-12 Population Analysis	A-71
Appendix 3-45. Statewide Population Analysis	A-72
APPENDIX 4. 2007 HARVEST AND POPULATION ESTIMATES	A-73
Appendix 4-1. 2007 Harvest and Population Estimates	A-74
•	
APPENDIX 5. 2006 Deer Harvest Tables	A-78
Appendix 5-1. Summary of 2006 Zone, Hunt and Statewide Reported ar	
Estimated Deer Harvest and Hunter Success	

	Reported Private Lands Management Area (PLM) deelA	
Appendix 5-3. 2006	Reported Deer Kill Rolled-up by Hunt Type and Zone o	of
	Estimated Deer Kill Rolled-up by Hunt Type and Zone	

CHAPTER 1 – SUMMARY

PROPOSED PROJECT AND ALTERNATIVES

The project under consideration consists of adjustments to tag quotas for each deer hunting zone and additional hunts, modifications to existing seasons, creation of new seasons, and modifications of regulation for clarity. The Department is recommending that the Commission adopt regulations that will provide for limited public hunting of buck, antlerless and either-sex deer in a total of 44 hunting zones, 28 area-specific archery hunts, 43 additional hunts, 75 Private Lands Wildlife Habitat Enhancement and Management (PLM) Area Program hunts (PLM areas are licensed in May through September), and 10 fund-raising license tags. Hunter guotas are determined using annual deer herd survey data and deer population modeling techniques. Primary input to these models includes the results of annual deer herd surveys, herd objectives contained in approved deer herd management plans, and both hunting and non-hunting mortality. Because final hunter quotas cannot be established until late March when over-winter fawn survival is determined, the Commission is provided with a range of proposed hunting tag guotas. Upon completion of spring herd composition surveys. consultation with the Interstate Deer Committee and final population modeling, the Department will determine and recommend to the Commission final hunting tag guotas.

The Proposed Project represents management options (elements) within a particular hunt zone that will achieve a desired kill (DK) from the herd(s). DK refers to a harvest strategy that provides for a harvest of animals with a safety margin to protect against over harvesting the herd(s). This safety margin is usually in the form of reduced tag quotas and/or seasons. Alternative 2 represents management options (elements) within a particular hunt zone that will achieve a high kill (HK) from the herd(s). Alternative 3 represents management options (elements) within a particular hunt zone that will produce a relatively small harvest.

The Commission may select a combination of elements within the Proposed Project and Alternatives 2 and 3 for any particular zone because the effects of a combined project will fall within the analysis of the High kill project (Alternative 2) and the Low kill project (Alternative 3). The Commission may also select a reduced (in terms of kill) project or no-change (no project) option for any element within the Proposed Project and Alternatives 2 and 3 because the effects of such an action would fall somewhere within the analysis provided.

SUMMARY OF IMPACTS AND MITIGATION

Table 1. Impact Summary

Alternative	Significant Impact	Nature of Impact	Mitigation Available	Nature of Mitigation
Proposed Project	No	None	N/A	N/A
1. No Change	No	None	N/A	N/A
2. High Kill	No	None	N/A	N/A
3. Low Kill	No	None	N/A	N/A

The removal of individual animals through hunting, together with other natural mortality, from any of the deer herds, should not significantly reduce herd size over the annual cycle. The proposed action is expected to result in maintaining the herd ratio objectives around the approved management plan objectives. The production and survival of young animals within each herd should replace the animals removed by hunting. Therefore, the proposed action of harvesting deer by hunting should not have a significant adverse impact on either local populations or the statewide population of deer beyond the annual cycle.

Mitigation

The project has been designed to limit pain and suffering by the specification of prescribed methods of take. These method restrictions are designed to make the hunting equipment highly lethal to the target animal. Methods for taking deer are regulated during the general season under the provisions of Sections 353 and 354, Title 14, California Code of Regulations.

AREAS OF CONTROVERSY

A public scoping session regarding the preparation of environmental documents for hunting big game species was held on October 11, 2006 at the Wildlife Branch office located at 1812 Ninth Street, Sacramento. At that meeting, the use of lead ammunition to take big game animals in California (primarily within the range of the California condor) and the impact of mountain lion predation on the deer population were identified as areas of controversy.

ISSUES TO BE RESOLVED

Issues to be resolved relate to the decisions regarding how to provide public hunting of deer as an element of deer management. Specific issues to be resolved include the establishment of specific hunt areas, season dates, bag and possession limits, hunter quotas, special conditions and methods of take. Additionally, the issue of whether to adopt the proposed project or an alternative needs to be resolved.

FUNCTIONAL EQUIVALENCY

CEQA review of the proposed project will be conducted in accordance with the Commission's certified regulatory program (CRP) approved by the Secretary for the California Resources Agency pursuant to Public Resources Code section 21080.5 (See generally Cal. Code Regs., tit. 14, §§ 781.5, and 15251, subd. (b).). The California Environmental Quality Act (CEQA) requires all public agencies in the State to evaluate the environmental impacts of projects they approve, including regulations, which may have a potential to significantly affect the environment. The Department has prepared this Environmental Document (ED), which is the functional equivalent of an Environmental Impact Report, on behalf of the Commission in compliance with this requirement. The ED provides the Commission, other agencies, and the general public with an objective assessment of the potential effects.

CHAPTER 2 – THE PROPOSED ACTION

Each alternative and the Proposed Project was analyzed using KILLVARY, a computer simulation model developed to estimate deer population size and analyze the effects of various harvest strategies on deer populations. Inputs to run the model include herd composition data (Appendix 4) and prior year harvest (Appendix 5). The results for the Proposed Project and Alternatives 2 and 3 are described for each hunting zone (Appendix 3) and are accompanied by a table (Appendix 4) to aid the reader in understanding the possible effects of the hunting alternatives. Specifically, the effects of the alternative on total kill, the proportion of bucks in the herd (buck ratio) and the population size are presented. Thus, each alternative receives an equal level of consideration and analysis.

The specific process for developing the elements of the Proposed Project and Alternatives 2 and 3 for each of the zones is depicted in Figures 1 and 2. The KILLVARY Model produces a number of bucks and does that can be harvested to meet the goal/criteria for each element of the Proposed Project and Alternatives 2 and 3. In addition, a harvest buffer is developed and evaluated for each alternative by hunt zone. The harvest buffer is an additional number of deer (unallocated) that could be harvested within the hunt zone that would not have a significant adverse effect on the deer population. Additionally, the number of bucks and does expected to be killed on PLMs and by archery only hunters are subtracted from the harvest allocation (Figure 2). The remaining number of bucks and does are then allocated to the hunts listed under each alternative based on the desired harvest and on past and expected hunter caused mortality rates for each hunt. New hunt tag quotas are based on estimated hunter caused mortality rates of similar existing hunts either in the same or similar zone.

Figure 1. Alternative Evaluation Process

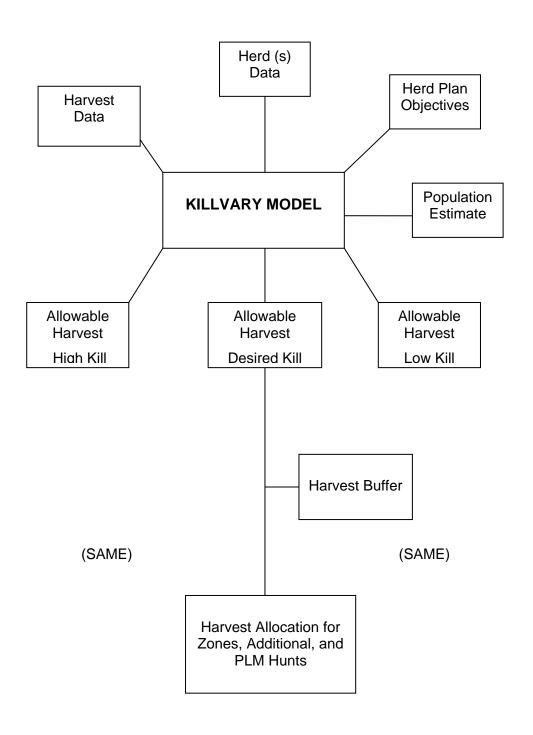
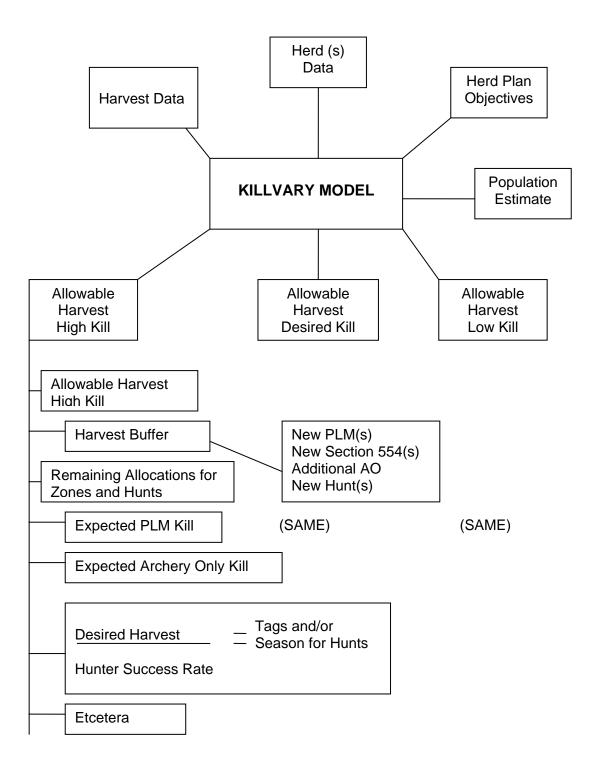


Figure 2. Tag and Season Allocation Process



This process results in the tag range and/or hunt season listed for each of the hunts under the Proposed Project and Alternatives 2 and 3.

The harvest buffer allocation is to allow for small adjustments in tag quotas or hunts, new PLMs, new Section 554 areas, and new hunts that might be proposed by the public during the Commission meetings. The buffers have been developed such that whether or not any part of the buffers are eventually allocated, the hunts will have no significant adverse effect on the deer resource or the ability of the project to achieve its goals.

Section 360(a) – A, B, C, and D Zone Hunts

1. Number of Tags

Existing regulations provide for the number of hunting tags for the A, B, C, and D zones. The proposal changes the number of tags for all existing zones to a series of ranges (See Appendix 1).

The proposal provides a range of tag numbers for each zone from which a final number will be determined, based on the post-winter status of each deer herd. These ranges are necessary, as the final number of tags cannot be determined until spring herd data are collected in March/April.

In early spring, surveys of deer herds are conducted to determine the proportion of fawns that have survived the winter. This information is used in conjunction with the prior year harvest and fall herd composition data to estimate overall herd size, sex and age ratios, and the predicted number of bucks available next season. The number of bucks and does needs to be estimated prior to the hunting season to determine how many surplus bucks will exist over and above the number required to maintain the desired buck ratio objectives stated in the approved deer herd management plans.

The actual tag numbers for each affected zone will be selected and authorized by the Fish and Game Commission from the range of values provided by this proposal. The number of tags is intended to allow the appropriate level of hunting opportunity and harvest of bucks in the population, while achieving or maintaining the buck ratios at, or near, objective levels set forth in the approved deer herd management plans. These final values for the license tag numbers will be based upon findings from the annual harvest and herd composition counts. However, under circumstances where severe winter conditions adversely effect herd recruitment and over-winter adult survival, final tag quotas may fall below the proposed tag range

Section 360(b) – X Zone Hunts

1. Number of Tags

Existing regulations provide for the number of hunting tags for the X zones. The proposal changes the number of tags for all existing zones to a series of ranges (See Appendix 1).

The proposal provides a range of tag numbers for each zone from which a final number will be determined, based on the post-winter status of each deer herd. These ranges are necessary, as the final number of tags cannot be determined until spring herd data are collected in March/April.

In early spring, surveys of deer herds are conducted to determine the proportion of fawns that have survived the winter. This information is used in conjunction with the prior year harvest and fall herd composition data to estimate overall herd size, sex and age ratios, and the predicted number of bucks available next season. The number of bucks and does needs to be estimated prior to the hunting season to determine how many surplus bucks will exist over and above the number required to maintain the desired buck ratio objectives stated in the approved deer herd management plans.

The actual tag numbers for each affected zone will be selected and authorized by the Fish and Game Commission from the range of values provided by this proposal. The number of tags is intended to allow the appropriate level of hunting opportunity and harvest of bucks in the population, while achieving or maintaining the buck ratios at, or near, objective levels set forth in the approved deer herd management plans. These final values for the license tag numbers will be based upon findings from the annual harvest and herd composition counts. However, under circumstances where severe winter conditions adversely effect herd recruitment and over-winter adult survival, final tag quotas may fall below the proposed tag range.

Section 360(c and d) – Additional Hunts

1. Number of Tags

Existing regulations provide for the number of hunting tags in the Additional Hunts. The proposal changes the number of tags for all existing hunts to a series of ranges (See Appendix 1).

The proposal provides a range of tag numbers for each hunt from which a final number will be determined, based on the post-winter status of each deer herd. These ranges are necessary, as the final number of tags cannot be determined until spring herd data are collected in March/April.

In early spring, surveys of deer herds are conducted to determine the proportion of fawns that have survived the winter. This information is used in conjunction with the prior year harvest and fall herd composition data to estimate overall herd size, sex and age ratios,

and the predicted number of bucks available next season. The number of bucks and does needs to be estimated prior to the hunting season to determine how many surplus bucks will exist over and above the number required to maintain the desired buck ratio objectives stated in the approved deer herd management plans.

The actual tag numbers for each affected hunt will be selected and authorized by the Fish and Game Commission from the range of values provided by this proposal. The number of tags is intended to allow the appropriate level of hunting opportunity and harvest of bucks in the population, while achieving or maintaining the buck ratios at, or near, objective levels set forth in the approved deer herd management plans. These final values for the license tag numbers will be based upon findings from the annual harvest and herd composition counts. However, under circumstances where severe winter conditions adversely effect herd recruitment and over-winter adult survival, final tag quotas may fall below the proposed tag range.

2. Modify Season for Additional Hunt G-8

Existing regulations for Additional Hunt G-8 (Fort Hunter Liggett Antlerless Deer Hunt) provide for hunting on Saturdays, Sundays, and the Columbus Day holiday only beginning the first Saturday in October and extending for two consecutive weekends. The Base has specifically requested the season be modified to begin on the Thursday preceding the Columbus Day weekend and run for five consecutive days to accommodate Base operations and other hunt opportunities.

The proposal would modify the season by consolidating a hunt season consisting of two weekends and a holiday into a five consecutive day season in order to accommodate other hunts and Base operations. No loss of hunter opportunity would result from this action and the proposal is consistent with existing deer herd management plan recommendations.

3. Modify Season and Special Conditions for Additional Hunt G-10

Existing regulations for Additional Hunt G-10 (Camp Pendleton Either-Sex Deer Hunt) provide for hunting on Saturdays, Sundays, Columbus and Veteran's Day, and the day after Thanksgiving, beginning the third Saturday in September and continuing through the Thanksgiving Day weekend. Certain federal holidays occur on weekdays when the Base is normally closed and additional hunter opportunity has been lost. The Base has specifically requested: the season be lengthened by adding two weeks to the beginning of the season; one week to the end of the season; include all holidays and the day after Thanksgiving, in order to provide additional hunter opportunity. In addition, the Base has requested that additional weekdays be included at the discretion of the Commanding Officer for those days when military operations have been suspended or reduced.

The proposal would modify the season to begin on the first Saturday in September and extend through the first Sunday in December; specifically include all holidays; and allow the Commanding Officer discretion, with Department concurrence, to provide additional hunt days on weekdays during the season should military operations be suspended. Special conditions are also adjusted to account for the additional three weeks added to the season. These actions would provide an increase in hunter opportunity as requested by the Base, while maintaining consistency with existing deer herd management plan recommendations.

4. Modify Season for Additional Hunt J-10

Existing regulations for Additional Hunt J-10 (Fort Hunter Liggett Junior Either-Sex Deer Hunt) provide for hunting on Saturdays, Sundays, and the Columbus Day holiday only beginning the first Saturday in October and extending for two consecutive weekends. The Base has specifically requested the season be modified by adding two days to the beginning of the season in order to provide additional junior hunting opportunity.

The proposal would modify the season by adding two days to the beginning of the season (Thursday and Friday). These actions would result in increased hunter opportunity, and are consistent with existing deer herd management plan recommendations.

Section 361 - Archery Deer Hunting

1. Number of Tags

Existing regulations provide for the number of hunting tags in the Additional Hunts. The proposal changes the number of tags for all existing hunts to a series of ranges (See Appendix 1).

The proposal provides a range of tag numbers for each hunt from which a final number will be determined, based on the post-winter status of each deer herd. These ranges are necessary, as the final number of tags cannot be determined until spring herd data are collected in March/April.

In early spring, surveys of deer herds are conducted to determine the proportion of fawns that have survived the winter. This information is used in conjunction with the prior year harvest and fall herd composition data to estimate overall herd size, sex and age ratios, and the predicted number of bucks available next season. The number of bucks and does needs to be estimated prior to the hunting season to determine how many surplus bucks will exist over and above the number required to maintain the desired buck ratio objectives stated in the approved deer herd management plans.

The actual tag numbers for each affected hunt will be selected and authorized by the Fish and Game Commission from the range of values provided by this proposal. The number of tags is intended to allow the appropriate level of hunting opportunity and harvest of bucks in the population, while achieving or maintaining the buck ratios at, or near, objective levels set forth in the approved deer herd management plans. These final values for the license tag numbers will be based upon findings from the annual harvest and herd composition counts. However, under circumstances where severe winter conditions adversely effect herd recruitment and over-winter adult survival, final tag quotas may fall below the proposed tag range.

2. Establish New Area-Specific Archery Hunt A-33

Existing regulations provide deer hunting area descriptions, seasons, bag and possession limits, and number of tags for Zone A. The zone currently provides limited late season archery deer hunting opportunities in the zone, Hunt A-32 (Ventura/Los Angeles Late Season Archery Either-Sex Deer Hunt). In an effort to increase opportunity for archery method hunters, provide a higher expectation of success, and meet public demand for increased hunter opportunity while meeting approved deer herd plan objectives, the proposal would establish a new late season archery hunt opportunity in Zone A on the Fort Hunter Liggett Military Base.

The proposal creates a new Area-Specific Archery Hunt, A-33 (Fort Hunter Liggett Late Season Archery Either-Sex Deer Hunt). The area would include that portion of Monterey County lying within the exterior boundaries of the Hunter Liggett Military Reservation, except as restricted by the Commanding Officer. The season would be open on Saturdays, Sundays and holidays only beginning the first Saturday in October and continuing through the Veteran's Day holiday in November, except if rescheduled by the Base Commander between the season opener and December 31 with Department concurrence. The bag and possession limit would be one, either-sex deer with a recommended tag quota range of 20-100 tags to be split between military only personnel, distributed by the Base; and the general public, distributed through Department drawing. Special conditions would include a tag refund exchange policy in case of hunt cancellation by the Commanding Officer. This proposal would meet an expressed public demand for increased late season and archery hunting opportunity, maintain appropriate harvest levels within the Hunter Liggett Military Reservation and Zone A deer herds, and be consistent with existing deer herd management plan recommendations.

The actual tag numbers for each affected hunt will be selected and authorized by the Fish and Game Commission from the range of values provided by this proposal. The number of tags is intended to allow the appropriate level of hunting opportunity and harvest of bucks in the population, while achieving or maintaining the buck ratios at, or near, objective levels set forth in the approved deer herd management plans. These

final values for the license tag numbers will be based upon findings from the annual harvest and herd composition counts. However, under circumstances where severe winter conditions adversely effect herd recruitment and over-winter adult survival, final tag quotas may fall below the proposed tag range.

BACKGROUND AND EXISTING CONDITION

Background

Deer management in California is guided by State law and policies of the Commission and the Department. The goals of deer management are to encourage the conservation, restoration, maintenance and utilization of California's wild deer populations. Deer herd management plans were developed to: (1) assure that conservation of deer is in accordance with maintaining sufficient deer populations and habitat to provide for the beneficial use and enjoyment of wildlife by all citizens of the State; (2) perpetuate deer for their intrinsic and ecological values, as well as for their direct benefits to man; and (3) provide for aesthetic, educational and nonappropriative uses of deer. The objectives of the plans are to restore and maintain healthy deer herds in the wild state and to provide for high-quality and diversified use of deer in California.

As specified in the Fish and Game Code (sections 450-460), deer are managed on a unit basis, where a unit consists of an individual deer herd or group of similar herds. Individual deer herd management objectives are contained in 80 plans, which were prepared by the Department in conjunction with land management agencies, private landowners and the general public. The actions recommended in the herd plans include programs to: obtain information needed about deer; maintain and increase the quality of deer habitat statewide, including the identification, maintenance and management of critical deer habitat; reduce natural mortalities; decrease the illegal taking of deer through modern law enforcement; and provide for both hunting and nonhunting uses of deer, consistent with the inherent productivity of individual deer herds.

The project discussed in this document is deer hunting, a portion of the utilization element of each deer herd management plan. Deer hunting is conducted via a "management by objectives" approach. As such, the deer population in each management unit is monitored, and the status is compared to objectives for each unit. When the status of the deer in each unit changes from the objective, recommendations are made to the Commission to modify the deer hunting regulations for that unit. Deer hunting strategies in individual units are commonly changed by modifying the timing or length of the hunting season, modifying the number of hunters, changing the method of take, changing the type of deer (buck, antlerless or both) to be harvested or by adding or removing an additional hunt to a portion of the unit. The best management strategy for hunting in a given unit is dictated by the current status of the deer in the unit, the deer

herd management plan objectives, Department field biologist recommendations, local conditions and public input.

In 1977, legislation (Assembly Bill 1521, Chapter 839) was introduced by Assemblyman Perino which became the backbone of modern deer management in California. The laws, sections 450 through 460, Fish and Game Code, specify the policy of the Legislature, define general deer hunting, provide direction to the Department about managing deer, specify the content of the annual report to the Legislature and direct the Department regarding hunting regulations.

Section 450 declares that it is the policy of the Legislature to encourage the conservation, restoration, maintenance and utilization of California's wild deer populations. Such conservation shall be in accordance with the principles of wildlife resources conservation set forth in Section 1801, Fish and Game Code, and in accordance with the objectives and elements stated in *A Plan for California Deer* (California Department of Fish and Game, 1976). The objectives stated in *A Plan for California Deer* are to restore and maintain healthy deer herds in the wild state and to provide for high-quality and diversified use of deer in California. The objective of the proposed project, therefore, is to implement the Plan's direction to provide high quality and diversified use of deer through public deer hunting.

Section 451 defines the "general deer hunting season" as the annual season for the area in question, as set by the Commission under its general regulatory powers, or as set by statute, for the taking of male deer.

Section 452 directs the Department to designate deer herd management units and a manager for each unit. The units are to be single deer herds or groups of deer herds having similar management and habitat requirements and characteristics. Boundaries of such units need not follow county boundary lines.

Sections 453 through 455 direct the Department to develop plans for deer herd management units. The objectives of such plans shall be the restoration and maintenance of healthy deer herds in the wild state and to provide for high-quality and diversified use of deer in California. The management plans are to contain programs to: obtain information needed about deer; maintain and increase the quality of deer habitat statewide, including the identification, maintenance and management of critical deer habitat; reduce natural mortalities; decrease the illegal taking of deer through modern law enforcement; and provide for both hunting and non-hunting uses of deer, consistent with the basic individual deer herd management unit capabilities. Specifically, the plans discuss the past history of each deer herd and document existing information for each herd. Current problems are listed, and solutions are identified as recommended actions in each of seven elements of deer management: (1) inventory and investigation; (2) habitat; (3) mortality; (4) utilization; (5) law enforcement; (6) communication of

information; and (7) review and update. The plans are to be reviewed annually and shall be the basis for Department's recommendations to the Commission.

Section 456 directs the Department to produce a biennial report to the Legislature and to the Commission on the progress that is being made toward the restoration and maintenance of California's deer herds. Details of the content of the report are discussed in this Chapter under "Reports to the Legislature and Fish and Game Commission". Additionally, the Department shall not recommend to the Commission any deer management program or any modification of the Commission's deer hunting regulations unless they are consistent with deer herd management plans.

Sections 457 through 459 direct the Department to notify the Commission and specified county boards of supervisors of its intent to recommend the taking of antlerless and either-sex deer prior to the Commission's regulation-setting process. Boards of supervisors of 37 of the 58 counties have the authority to modify or veto any Department recommendations for harvesting antlerless and/or either-sex deer, based upon testimony presented at a hearing of the board and the submission of a resolution by the board to the Commission.

Section 460 requires the Department to notify the Commission prior to its regulation-setting process of deer herd units to be placed under a general season and whether any antierless deer should be taken. If the Department believes that current hunter numbers would adversely affect the deer herd, impair the hunting experience or endanger the public safety, the Department shall also recommend restrictions on hunter numbers. The Department shall inform the Commission of the condition of each deer herd unit, and the Commission shall make the information known to the public.

In addition to sections 450 through 460, other State laws provide for management of wildlife, including deer, on private and military lands for control of depredation due to deer, increased access to the public, and protection and enhancement of habitats.

Sections 3400 through 3408 of the Fish and Game Code provide for the management of fish and wildlife on private lands, and Section 3409 of the Fish and Game Code requires the Department to report every three years to the Speaker of the Assembly, the Chairman of the Senate Committee on Rules, and the chairmen of the policy committees of each house on the participants of the PLM Program, the wildlife management activities undertaken, the wildlife species managed and the harvest data.

Statutes similar to those for management of fish and wildlife on private lands are in sections 3450 through 3453 of the Fish and Game Code for management on military lands.

Section 4181.5 of the Fish and Game Code provides for the taking of deer by a landowner with property which is damaged or in immediate danger of being damaged. This Section directs the Department to issue a permit for taking depredating deer when evidence indicates that damage or the threat of damage has occurred. In lieu of these permits, with the consent of the landowner, the Commission may issue permits to licensed hunters to take deer to stop the damage or threatened damage to private property (Section 4188, Fish and Game Code).

Section 4334 of the Fish and Game Code provides authority for the Fish and Game Commission to direct the Department to authorize the sale of not more than ten fundraising deer license tags. Since the 1996 deer hunting season, the Fish and Game Commission has directed the Department to authorize the sale of ten fund-raising deer license tags annually. These tags were offered for sale by nonprofit organizations selected by the Department through the Invitation For Bid process. Pursuant to Section 4334, all funds derived from the sale of these tags are continuously appropriated for use by the Deer Herd Management Plan Implementation Program. These funds will augment, not supplement, any other funds appropriated by the Department to implement this program.

Section 4370 of the Fish and Game code requires that an archery season be authorized in each zone with a general open season. The season for each area shall be as the Commission prescribes, except that a minimum interposing interval of three days immediately preceding the general open season must occur.

Existing Conditions

1. Zone A

- A. General Season: The season in Zone A-South Unit 110 and Zone A-North Unit 160 shall open on the second Saturday in August and extend for 44 consecutive days.
- B. Archery Season: The archery deer season in Zone A-South Unit 110 and Zone A-North Unit 160 shall open on the second Saturday in July and extend for 23 consecutive days.
- C. Bag and Possession Limit: One buck, forked horn (see subsection 351(a), Title 14, CCR) or better, per tag.
- D. Number of Tags: 65,000. Zone A tags are valid in Zone A-South Unit 110 and Zone A-North Unit 160.
- E. Legal boundary description of the project area:

Shall include all of Zone A-South Unit 110 and Zone A-North Unit 160 (see subsections 360(a)(1)(A)1. through 2.).

1. South Unit 110. In those portions of Alameda, Contra Costa, Fresno, Kern, Kings,

Los Angeles, Monterey, San Benito, San Joaquin, San Luis Obispo, San Mateo, Santa Barbara, Santa Clara, Santa Cruz, Stanislaus and Ventura counties within a line beginning at the intersection of Highway 99 and the San Joaquin-Sacramento county line at Dry Creek; south on Highway 99 to Highway 166 in Kern County; west on Highway 166 to Highway 33; south on Highway 33 to Sespe Creek; east and south along Sespe Creek to Highway 126; east on Highway 126 to Interstate 5; south on Interstate 5 and 405 to Interstate 10; west on Interstate 10 to the Pacific Ocean; north on the Pacific Ocean coastline to the San Mateo-San Francisco county line; east on the San Mateo-San Francisco county line to the Alameda county line; north on the Alameda-San Francisco county line to the Contra Costa-San Francisco county line: northwest on Contra Costa-San Francisco county line to the Contra Costa-Marin county line; northeast on the Contra Costa-Marin county line to the Contra Costa-Solano county line in San Pablo Bay; east on the Contra Costa-Solano county line and the Sacramento River to the confluence of the San Joaquin River and Sacramento-Contra Costa county line; east on the Sacramento-Contra Costa county line and San Joaquin River to the confluence of the Mokelumne River and San Joaquin-Sacramento county line; northeast on the San Joaquin-Sacramento county line and Mokelumne River to the confluence of Dry Creek; east on the San Joaquin-Sacramento county line and Dry Creek to the point of beginning at Highway 99.

2. North Unit 160. In those portions of Colusa, Glenn, Lake, Marin, Mendocino, Napa, Sacramento, Solano, Sonoma and Yolo within a line beginning at the junction of the mouth of Hardy Creek (Mendocino County) and the Pacific Ocean; east along Hardy Creek to Highway 1; north along Highway 1 to Highway 101; south along Highway 101 to Commercial Avenue in the town of Willits; east on Commercial Avenue to the Hearst-Willits Road (County Road 306); north and east on the Hearst-Willits Road to the Main Eel River; southeast on the Main Eel River to Lake Pillsbury at Scott Dam; southeast along the west shore of Lake Pillsbury and the Rice Fork of the Eel River to Forest Service Road M-10; east on Forest Service Road M-10 to Forest Service Road 17N16; east on Forest Service Road 17N16 to Forest Service Road M-10; east on Forest Service Road M-10 to Letts Valley-Fouts Spring Road; east on the Letts Valley-Fouts Spring Road to the Elk Creek-Stonyford Road (County Road 306); north on the Elk Creek-Stonyford Road to the Glenn-Colusa county line; east along the Glenn-Colusa County line to Interstate 5; Interstate 5 south to Highway 99 in the City of Sacramento; Highway 99 south to the Sacramento/San Joaquin County line at Dry Creek, west along the Sacramento/San Joaquin County line and Dry Creek to the confluence with the Mokelumne River, southwest on the Sacramento/San Joaquin County line and Mokelumne River to the confluence with the San Joaquin River and Sacramento/Contra Costa County line, west on the Sacramento/Contra Costa County line and San Joaquin River to the confluence of the Sacramento River and Solano/Contra Costa County line. west on the Sacramento River and Solano/Contra Costa County line to the Marin County line in San Pablo Bay, southwest on the Marin/Contra Costa and Marin/San Francisco county lines to the North Peninsula shoreline near the Golden Gate Bridge.

west on the shoreline to the Pacific Ocean coastline, northwest on the Pacific Ocean coastline to the point of beginning.

Deer Herds: Adelaida, Avenal, Clear Lake, Mendocino, Monticello, Mount Diablo, Mount Hamilton, Pacheco-Merced, Pacheco-Stanislaus, Pozo, San Benito, Santa Barbara, Santa Cruz, Santa Lucia, Santa Rosa, Shandon.

- 2. B Zones (includes zones B-1, B-2, B-3, B-4, B-5, and B-6)
- a. Bag and Possession Limit: One buck, forked horn (see subsection 351(a), Title 14, CCR) or better, per tag.
- b. Number of Tags: 55,000

A. Zone B-1

- a. General Season: The season shall open on the third Saturday in September and extend for 37 consecutive days.
- b. Archery Season: The season shall open on the third Saturday in August and extend for 23 consecutive days.
- c. Legal boundary description of the project area:

In the County of Del Norte and those portions of Glenn, Humboldt, Lake, Mendocino, Siskiyou and Trinity counties within a line: Beginning at the California-Oregon state line and the Pacific Ocean; east along the state line to the point where Cook-Green Pass Road (Forest Service Road 48N20) intersects the California-Oregon state line; south on the Cook-Green Pass Road to Highway 96 near Seiad Valley; west and south along Highway 96 to Highway 299 at Willow Creek; southeast along Highway 299 to the South Fork of the Trinity River; southeast along the South Fork of the Trinity River to the boundary of the Yolla Bolly-Middle Eel Wilderness Area; southwest along the boundary of the Yolla Bolly-Middle Eel Wilderness Area to the Four Corners Rock-Washington Rock Trail; south and east on the Four Corners Rock-Washington Rock Trail to the North Fork of Middle Fork Eel River; south on the North Fork of Middle Fork Eel River to Middle Fork Eel River; east on Middle Fork Eel River to confluence with Balm of Gilead Creek; north and east on Balm of Gilead Creek to confluence with Minnie Creek; east and south on Minnie Creek to Soldier Ridge Trail; north on Soldier Ridge Trail to Summit Trail; south on Summit Trail to Green Springs Trail head at Pacific Crest Road (U.S. Forest Service Road M-2); south on the Mendocino Pass Road to the intersection of Forest Highway 7; west on Forest Highway 7 to the Middle Fork of the Eel River near Eel River Work Center; southwest on the Middle Fork of the Eel River to the Black Butte River; southeast along the Black Butte River to the Glenn-Mendocino County line; south along the Glenn-Mendocino and Lake-Mendocino county lines to the northern boundary of State Game Refuge 2-A; east and south along the northern and eastern boundaries of State Game Refuge 2-A to the Glenn-Lake County line near Sheetiron Mountain; south along the Glenn-Lake and Colusa-Lake county lines to Forest Service Road

17N16; west on Forest Service Road 17N16 to Forest Service Road M-10; west on Forest Service Road M-10 to the Rice Fork of the Eel River; northwest along the Rice Fork of the Eel River and the shore of Lake Pillsbury to the Main Eel River at Scott Dam; west and north along the Main Eel River to the Hearst-Willits Road; southwest on the Hearst-Willits Road to Commercial Avenue; west on Commercial Avenue to Highway 101; north on Highway 101 to Highway 1 at Leggett; west on Highway 1 to its intersection with the South Fork of the Eel River; north and west along the South Fork of the Eel River to the main Eel River; west and north along the main Eel River to mouth of the Eel River and north along the Pacific coastline to the point of beginning.

Deer Herds: Clear Lake, Mad River, Mendocino, Redwood Creek, Ruth, Smith River

B. Zone B-2

- a. General Season: The season shall open on the third Saturday in September and extend for 37 consecutive days.
- b. Archery Season: The season shall open on the third Saturday in August and extend for 23 consecutive days.
- c. Legal boundary description of the project area:

In those portions of Humboldt, Shasta, Siskiyou, Tehama, and Trinity counties within a line beginning at the intersection of Interstate 5 and Highway 299 in Redding; west on Highway 299 to the Bully Choop Mountain Road at the Shasta-Trinity County line and Buckhorn Summit; south on the Bully Choop Mountain Road to a point where this road leaves the Shasta-Trinity County line at Mud Springs; southwest along the Shasta-Trinity County line to the Browns Creek-Harrison Gulch Road; south on the Browns Creek-Harrison Gulch Road to Highway 36; east on Highway 36 (200 yards) to Forest Service Arterial Road 41; south on Forest Service Arterial Road 41 to Stuart Gap at the Tehama-Trinity County line; south on the Tehama-Trinity County line to the north boundary of the Yolla Bolly-Middle Eel Wilderness Area; west and south on the Yolla Bolly-Middle Eel Wilderness boundary to the South Fork of the Trinity River; north and west along the South Fork of the Trinity River to Highway 299; west and north on Highway 299 to Highway 96 at Willow Creek; north on Highway 96 to the Cecilville-Salmon River Road (Forest Service Road 93) at Somes Bar; east along the Cecilville-Salmon River Road to Highway 3 at Callahan; east along Highway 3 to the Gazelle-Callahan Road (Forest Service Road 1219); east along the Gazelle-Callahan Road to Highway 99; north along Highway 99 to Louie Road; east along Louie Road to Interstate 5; south along Interstate 5 to the point of beginning.

Deer Herds: Happy Camp, Hayfork, Klamath, Redwood Creek, Weaverville

C. Zone B-3

- a. General Season: The season shall open on the third Saturday in September and extend for 37 consecutive days.
- b. Archery Season: The season shall open on the third Saturday in August and extend for 23 consecutive days.
- c. Legal boundary description of the project area:

In those portions of Colusa, Glenn, Lake, Mendocino, and Tehama counties within a line beginning at the intersection of Interstate 5 and Black Butte Reservoir Road; south on Interstate 5 to the Glenn-Colusa County line; west along the Glenn-Colusa County line to the Elk Creek-Stonyford Road (County Road 306); south on the Elk Creek-Stonyford Road to the Letts Valley-Fouts Spring Road; west on the Letts Valley-Fouts Spring Road through Fouts Spring to Forest Service Road M-10; west on Forest Service Road M-10 to the Colusa-Lake County line; north along the Colusa-Lake and Glenn-Lake county lines to the eastern boundary of State Game Refuge 2-A, near Sheetiron Mountain; north and west along the eastern and northern boundaries of State Game Refuge 2-A to the Lake-Mendocino County line; north on the Lake-Mendocino and Glenn-Mendocino County lines to the Black Butte River; northwest along the Black Butte River to the Middle Fork of the Eel River; east and north along the Middle Fork of the Eel River to Forest Highway 7 near the Eel River Work Center; east on Forest Highway 7 to the Low Gap-Government Flat Road; north on the Low Gap-Government Flat Road to the Round Valley-Paskenta Road at Government Flat; east on the Round Valley-Paskenta Road to the Black Butte Lake-Newville Road; south and east on the Black Butte Lake-Newville Road to Interstate 5 at the point of beginning.

Deer Herds: Alder Springs, Capay/East Park, Clear Lake, Mendocino, Yolla Bolly

D. Zone B-4

- a. General Season: The season shall open on the fourth Saturday in August and extend for 37 consecutive days.
- b. Archery Season: The season shall open on the fourth Saturday in July and extend for 23 consecutive days.
- c. Legal boundary description of the project area:

In those portions of Mendocino and Humboldt counties within a line beginning at the mouth of Hardy Creek and the Pacific Ocean; north along the Pacific coastline to the mouth of the Eel River; east and south along the main Eel River to the South Fork of the Eel River; south along the South Fork of the Eel River to State Highway 1 at Leggett; west on State Highway 1 to Hardy Creek; west along Hardy Creek to the point of beginning.

Deer Herd: Mattole River

E. Zone B-5

- a. General Season: The season shall open on the third Saturday in September and extend for 37 consecutive days.
- b. Archery Season: The season shall open on the third Saturday in August and extend for 23 consecutive days.
- c. Legal boundary description of the project area follows:

In those portions of Glenn, Mendocino, Shasta, Tehama, and Trinity counties within a line beginning at the intersection of Highway 299 and Interstate 5 in Redding; south along Interstate 5 to the Black Butte Lake-Newville Road near Orland; west and north on the Black Butte Lake-Newville Road to the Round Valley-Paskenta Road; west on the Round Valley-Paskenta Road to the Pacific Crest Road (U.S. Forest Service Road M-2) near Government Flat: north on the Pacific Crest Road to the Summit Trailhead at Green Springs; north along Summit Trail to Soldier Ridge Trail; south and west along Soldier Ridge Trail to Minnie Creek; north and west on Minnie Creek to Balm of Gilead Creek; west on Balm of Gilead Creek to the Middle Fork of the Eel River; west on the Middle Fork of the Eel River to the North Fork of the Middle Fork of the Eel River: north on the North Fork of the Middle Fork of the Eel River to the Four Corners Rock-Washington Rock Trail: north and west on the Four Corners Rock-Washington Rock Trail to the boundary of the Yolla Bolly-Middle Eel Wilderness Area; north along the boundary of the Yolla Bolly-Middle Eel Wilderness Area to the Tehama-Trinity County line; north on the Tehama-Trinity County line to Forest Service Arterial Road 41 at Stuart Gap; north on Forest Service Arterial Road 41 to Highway 36; west on Highway 36 (200 yards) to the Browns Creek-Harrison Gulch Road; north on the Browns Creek-Harrison Gulch Road to the Shasta-Trinity County line; northeast along the Shasta-Trinity County line to Mud Springs, where the Bully Choop Mountain Road joins the Shasta-Trinity County line; north on the Bully Choop Mountain Road to Highway 299 at Buckhorn Summit and the Shasta-Trinity County line; east on Highway 299 to Interstate 5 in Redding.

Deer Herds: Capay/East Park, Mendocino, Ruth, Yolla Bolly

F. Zone B-6

- a. General Season: The season shall open on the third Saturday in September and extend for 30 consecutive days.
- b. Archery Season: The season shall open on the third Saturday in August and extend for 23 consecutive days.
- c. Legal boundary description of the project area:

In that portion of Siskiyou County within a line beginning at the California-Oregon state line and its intersection with Interstate 5; south on Interstate 5 to Louie Road near

Gazelle; west on Louie Road to Highway 99; south on Highway 99 to the Gazelle-Callahan Road at Gazelle; west on the Gazelle-Callahan Road to Highway 3; west on Highway 3 to the Cecilville-Salmon River Road (Forest Service Road 93) at Callahan; west on the Cecilville-Salmon River Road to Highway 96 at Somes Bar; north on Highway 96 to the Cook-Green Pass Road at Seiad Valley; north on the Cook-Green Pass Road to the California-Oregon state line; east along the California-Oregon state line to Interstate 5.

Deer Herds: Happy Camp, Klamath

- 3. C Zones (includes zones C-1, C-2, C-3, and C-4)
- a. Bag and Possession Limit: One buck, forked horn (see subsection 351(a), Title 14, CCR) or better, per tag.
- b. Number of Tags: 9,025
- A. Zone C-1
- a. General Season: The season in Zone C-1 shall open on the third Saturday in September and extend for 30 consecutive days.
- b. Legal boundary description of the project area:

In that portion of Siskiyou County within a line beginning at the California-Oregon state line and its intersection with Interstate 5; south on Interstate 5 to Highway 97 at Weed; north and east on Highway 97 to the intersection with the California-Oregon state line; west on the California-Oregon state line to the point of beginning.

Deer Herds: McCloud Flats, Klamath

- B. Zone C-2
- a. General Season: The season in Zone C-2 shall open on the third Saturday in September and extend for 37 consecutive days.
- b. Legal boundary description of the project area::

In those portions of Shasta and Siskiyou counties within a line beginning at the junction of Interstate 5 and Highway 89 south of the town of Mt. Shasta; east and south on Highway 89 to the Pit River at Lake Britton; west and south along the Pit River to Interstate 5 at Shasta Lake; north on Interstate 5 to the point of beginning.

Deer Herd: McCloud Flats

C. Zone C-3

- a. General Season: The season in Zone C-3 shall open on the third Saturday in September and extend for 37 consecutive days.
- b. Legal boundary description of the project area:

In that portion of Shasta County within a line beginning at the intersection of Cottonwood Creek and Interstate 5 at Cottonwood; north on Interstate 5 to the Pit River at Shasta Lake; east and north on the Pit River to Highway 89 at Lake Britton; south on Highway 89 to Highway 44 at Old Station; south and west on Highway 44 to the North Fork of Battle Creek; southwest on the North Fork of Battle Creek to Battle Creek; west on Battle Creek to the Sacramento River; north on the Sacramento River to the mouth of Cottonwood Creek; west on Cottonwood Creek to the point of beginning.

Deer Herd: Cow Creek

D. Zone C-4

- a. General Season: The season in Zone C-4 shall open on the third Saturday in September and extend for 16 consecutive days.
- b. Legal boundary description of the project area:

In those portions of Butte, Glenn, Lassen, Plumas, Shasta, and Tehama counties within a line beginning at the junction of Interstate 5 and Cottonwood Creek at Cottonwood; east on Cottonwood Creek to the Sacramento River; south on the Sacramento River to Battle Creek; east on Battle Creek to the North Fork of Battle Creek; northeast on the North Fork of Battle Creek to Highway 44; east on Highway 44 to Highway 89 at the north entrance of Lassen Volcanic National Park; north and east on Highway 89 and 44 to the junction of Highway 44 at Old Station; south and east on Highway 44 to Highway 36 west of Susanville; west on Highway 36 to Highway 147 near Westwood; south on Highway 147 to Highway 89; south on Highway 89 to Highway 70; southwest on Highway 70 to Highway 162 at Oroville; west on Highway 162 to Interstate 5; north on Interstate 5 to Cottonwood Creek to the point of beginning.

Deer Herds: East Tehama, Mother Lode

4. D-3-5 Zone

- a. General Season: The season in Zones D-3, D-4, and D-5 shall open on the fourth Saturday in September and extend for 37 consecutive days.
- b. Archery Season: The archery season shall open on the third Saturday in August and extend for 23 consecutive days.
- c. Bag and Possession Limit: One buck, forked horn (see subsection 351(a), Title 14, CCR) or better, per tag.

- d. Number of Tags: 33,000
- e. Legal boundary description of the project area is as follows:

Zone D-3

In those portions of Butte, Colusa, Glenn, Nevada, Placer, Plumas, Sierra, Sutter, and Yuba counties within a line beginning at the junction of Interstate 5 and Highway 162 at Willows; east on Highway 162 to Highway 70 at Oroville; northeast on Highway 70 to Highway 89; south on Highway 89 to the new Gold Lake Road (near Graeagle); south on the new Gold Lake Road to Highway 49 at Bassetts; east on Highway 49 to Yuba Pass; south on the Yuba Pass-Webber Lake Road (main haul road) through Bonta Saddle to the Jackson Meadows Highway (Fiberboard Road); west on the Jackson Meadows Highway for two miles to the White Rock Lake Road; south on the White Rock Lake Road to the new road to White Rock Lake (below Bear Valley); south and east on the new White Rock Lake Road to the Pacific Crest Trail (one mile west of White Rock Lake in Section 21, T18N, R14E, M.D.B.M.); south and east on the Pacific Crest Trail to Interstate 80 near the Castle Peak-Boreal Ridge Summit; west on Interstate 80 to Highway 20; west on Highway 20 to the Bear River in Bear Valley; west along the Bear River to Highway 65 near Wheatland; north on Highway 65 to Highway 70; north on Highway 70 to Highway 20 in Marysville; west on Highway 20 to Interstate 5 at Williams; north on Interstate 5 to the point of beginning.

Deer Herds: Blue Canyon, Bucks Mountain/Mooretown, Downieville/Nevada City, Mother Lode

Zone D-4

In those portions of Colusa, Nevada, Placer, Sacramento, Sutter, Yolo and Yuba counties within a line beginning at the junction of Interstate 5 and Highway 20 at Williams; east on Highway 20 to Highway 70 in Marysville; south on Highway 70 to Highway 65; south on Highway 65 to the Bear River (south of Wheatland); east along the Bear River to Highway 20; east on Highway 20 to Interstate 80; east on Interstate 80 to the Pacific Crest Trail near the Castle Peak-Boreal Ridge Summit; south on the Pacific Crest Trail to Forest Route 03 at Barker Pass; east and north along Forest Route 03 to Blackwood Canyon Road; east along Blackwood Canyon Road to Highway 89 at Lake Tahoe near Idlewild; south on Highway 89 to Blackwood Creek; east on Blackwood Creek to the Lake Tahoe shoreline; south along the shore of Lake Tahoe to the mouth of Miller Creek and the common boundary between the Eldorado and Tahoe National Forests; west along Miller Creek to the Rubicon River; west along the Rubicon River through Hell Hole Reservoir to the Middle Fork of the American River; west along the Middle Fork of the American River to Interstate 5; north on Interstate 5 to the point of beginning.

Deer Herds: Blue Canyon, Mother Lode, Nevada City

Zone D-5

In the counties of Amador and Calaveras and those portions of Alpine, El Dorado, Placer, Sacramento, San Joaquin, Stanislaus and Tuolumne counties within a line beginning at the junction of Interstate 5 and the American River in Sacramento; east along the American River to the Middle Fork of the American River; northeast along the Middle Fork of the American River to the Rubicon River; east along the Rubicon River through Hell Hole Reservoir to its confluence with Miller Creek; east along Miller Creek to its junction with the new (marked) USFS Pacific Crest Trail; north on the Pacific Crest Trail one-quarter mile to a junction with the McKinney-Rubicon Springs Road (Miller Lake Road); east along the McKinney-Rubicon Springs Road to McKinney Creek (NE 1/4, section 23, T14N, R16E, M.D.B.M.); east along McKinney Creek to the west shoreline of Lake Tahoe near Chambers Lodge; south along the shore of Lake Tahoe to the California-Nevada state line; southeast along the California-Nevada state line to Highway 50; southwest on Highway 50 to the Pacific Crest Trail at Echo Summit; south along the Pacific Crest Trail to the township line between Townships 7 and 8 North near Wolf Creek Pass; due west on that township line to the road connecting Lower and Upper Highland Lakes at Lower Highland Lake; west along that road to Highland Creek; southwest along Highland Creek to the North Fork of the Stanislaus River; west along the North Fork of the Stanislaus River to the Stanislaus River; west along the Stanislaus River to Highway 99; north along Highway 99 to Interstate 80; west on Interstate 80 to Interstate 5; north on Interstate 5 to the point of beginning.

Deer Herds: Carson River, Grizzly Flat, Mother Lode, Pacific, Railroad Flat, Salt Springs

5. Zone D-6

- a. General Season: The season in Zone D-6 shall open on the third Saturday in September and extend for 44 consecutive days.
- b. Archery Season: The archery season shall open on the third Saturday in August and extend for 23 consecutive days.
- c. Bag and Possession Limit: One buck, forked horn (see subsection 351(a), Title 14, CCR) or better, per tag.
- d. Number of Tags: 10,000
- e. Legal boundary description of the project area:

In those portions of Alpine, Madera, Mariposa, Merced, Stanislaus and Tuolumne counties within a line beginning at the intersection of Highway 99 and the Stanislaus River at Ripon; east along the Stanislaus River and following the North Fork of the Stanislaus River to Highland Creek; east up Highland Creek to the road connecting

Lower and Upper Highland Lakes at Upper Highland Lake; east along that road to the township line between Townships 7 and 8 North; east on that township line to the Sierra crest near Wolf Creek Pass; south along the Sierra crest to the Yosemite National Park boundary near Rodger Peak; along the eastern Yosemite National Park boundary to Highway 41; south along Highway 41 to the Madera-Mariposa County line south of Westfall Station; along the Madera-Mariposa and the Madera-Merced county lines to Highway 99; north along Highway 99 to the point of beginning.

Deer Herds: Mother Lode, Stanislaus, Tuolumne, Yosemite

6. Zone D-7

- a. General Season: The season in Zone D-7 shall open on the third Saturday in September and extend for 44 consecutive days.
- b. Archery Season: The archery season shall open on the third Saturday in August and extend for 23 consecutive days.
- c. Bag and Possession Limit: One buck, forked horn (see subsection 351(a), Title 14, CCR) or better, per tag.
- d. Number of Tags: 9,000
- e. Legal boundary description of the project area:

In those portions of Fresno, Madera, Mariposa and Tulare counties within a line beginning at the intersection of Highway 99 and the Madera-Merced County line; northeast along the Madera-Merced and Madera-Mariposa county lines to Highway 41 south of Westfall Station; north along Highway 41 to Yosemite National Park boundary; east along the park boundary to the Mono-Madera County line near Rodger Peak; south along the Inyo National Forest boundary (crest of the Ritter Range) to the junction of the Inyo National Forest boundary and Ashley Creek; east to Ashley Lake; northeast along Ashley Creek to the junction of King Creek; southeast along King Creek to its junction with the middle fork of the San Joaquin River; south and west along the middle fork of the San Joaquin River to the junction of the Inyo National Forest boundary; east along Fish Creek to its confluence with Deer Creek; north and east along Deer Creek to the upper crossing of the Deer Creek trail; north and east along the Deer Creek trail to the Inyo National Forest Boundary (the Sierra Crest); south along the Sierra crest and the Inyo National Forest boundary to Bishop Pass; west along the Dusy Basin Trail to the Middle Fork of the Kings River; southwest and downstream along the Middle Fork of the Kings River to the junction of the Middle Fork and South Fork of the Kings River; southwest along the Kings River through Pine Flat Reservoir, Piedra and Reedley to Highway 99; north along Highway 99 to the point of beginning.

Deer Herds: Huntington, North Kings, Oakhurst, San Joaquin, South Sierra Foothill

7. Zone D-8

- a. General Season: The season in Zone D-8 shall open on the fourth Saturday in September and extend for 30 consecutive days.
- b. Archery Season: The archery season shall open on the third Saturday in August and extend for 23 consecutive days.
- c. Bag and Possession Limit: One buck, forked horn (see subsection 351(a), Title 14, CCR) or better, per tag.
- d. Number of Tags: 8,000
- e. Legal boundary description of the project area:

In those portions of Fresno, Kern and Tulare counties within a line beginning at the intersection of Highway 99 and the Kings River; upstream and northeast along the Kings River through Reedley, Piedra and Pine Flat Reservoir to the junction of the Middle and South Forks of the Kings River; northeast along the Middle Fork Kings River to the Dusy Basin Trail; east along this trail to the Kings Canyon National Park boundary at Bishop Pass; south along the Kings Canyon and Sequoia National Park boundaries to the Main Kern River; southeast along the Main Kern River and the common boundary between the Inyo and Sequoia National Forests to the end of the Chimney Meadow-Blackrock Station Road (Forest Road 21S03) near Blackrock Mountain; southeast along the Chimney Meadow-Blackrock Station Road through Troy Meadows to the South Fork of the Kern River; south along the South Fork of the Kern River to the Doyle Ranch Road; south along the Doyle Ranch Road to Highway 178 in the town of Onyx; southwest along Highway 178 to Highway 99 at Bakersfield; north along Highway 99 to the point of beginning.

Deer Herds: Greenhorn, Hume, Kaweah, Kern River, South Sierra Foothill and Tule River.

8. Zone D-9

- a. General Season: The season in Zone D-9 shall open on the fourth Saturday in September and extend for 30 consecutive days.
- b. Archery Season: The archery season shall open on the third Saturday in August and extend for 23 consecutive days.
- c. Bag and Possession Limit: One buck, forked horn (see subsection 351(a), Title 14, CCR) or better, per tag.
- d. Number of Tags: 2,000
- e. The legal boundary description of the project area is as follows:

In that portion of Kern County within a line beginning at the intersection of Highways 99 and 178; northeast along Highway 178 along Lake Isabella and through Walker Pass to Highway 14; southwest along Highway 14 to Highway 58; northwest along Highway 58 to Highway 99; north along Highway 99 to the point of beginning.

Deer Herd: Piute Deer Herd

9. Zone D-10

- a. General Season: The season in Zone D-10 shall open on the fourth Saturday in September and extend for 30 consecutive days.
- b. Archery Season: The archery season shall open on the third Saturday in August and extend for 23 consecutive days.
- c. Bag and Possession Limit: One buck, forked horn (see subsection 351(a), Title 14, CCR) or better, per tag.
- d. Number of Tags: 700
- e. Legal boundary description of the project area:

In those portions of Kern and Los Angeles counties within a line beginning at the intersection of Highways 99 and 58; southeast along Highway 58 to Highway 14; south along Highway 14 to Highway 138; west along Highway 138 to Interstate 5; north on Interstate 5 to Highway 99; north on Highway 99 to the point of beginning.

Deer Herd: Tejon

10. Zone D-11

- a. General Season: The season in Zone D-11 shall open on the second Saturday in October and extend for 30 consecutive days.
- b. Archery Season: The archery season shall open on the first Saturday in September and extend for 23 consecutive days.
- c. Bag and Possession Limit: One buck, forked horn (see subsection 351(a), Title 14, CCR) or better, per tag.
- d. Number of Tags: 5,500
- e. Special Conditions: Hunters that possess a D-11 deer tag may also hunt in zones D-13 and D-15 as described in subsections 360(a)(12)(A)(B)(C) and 360(a)(14)(A)(B)(C), respectively.
- f. Legal boundary description of the project area is as follows:

Those portions of Los Angeles and San Bernardino counties, within a line beginning at the intersection of Interstate 5 and Highway 138, south of Gorman; east on Highway 138 to Highway 14; south on Highway 14 to Palmdale and Highway 138; east on Highways 138 and 18 to Interstate 15; south on interstates 15 and 15E to Interstate 10; west on Interstate 10 to Interstate 405; north on Interstates 405 and 5 to the point of beginning.

Deer Herd: Los Angeles

11. Zone D-12

- a. General Season: The season in Zone D-12 shall open on the first Saturday in November and extend for 23 consecutive days.
- b. Archery Season: The archery season shall open on the first Saturday in October and extend for 23 consecutive days.
- c. Bag and Possession Limit: One buck, forked horn (see subsection 351(a), Title 14, CCR) or better, per tag.
- d. Number of Tags: 950
- e. The legal boundary description of the project area is as follows:

Those portions of Imperial, Riverside and San Bernardino counties within a line beginning at Highway 62 and the Twentynine Palms-Amboy Road in Twentynine Palms; east along Highway 62 to Highway 95 at Vidal Junction; north on Highway 95 to Interstate 40; east on Interstate 40 to the California-Arizona state line; south along this state line to the U.S.-Mexican border; west along the U.S.-Mexican border to Highway 111 in Calexico; north on Highway 111 to Interstate 10; north and west on Interstate 10 to Highway 62; north and east on Highway 62 to the point of beginning.

Deer Herd: Burro

12. Zone D-13

- a. General Season: The season in Zone D-13 shall open on the second Saturday in October and extend for 30 consecutive days.
- b. Archery Season: The archery season shall open on the first Saturday in September and extend for 23 consecutive days.
- c. Bag and Possession Limit: One buck, forked horn (see subsection 351(a), Title 14, CCR) or better, per tag.
- d. Number of Tags: 4,000
- e. Special Conditions: Hunters that possess a D-13 deer tag may also hunt in zones D-11 and D-15 as described in subsections 360(a)(10)(A)(B)(C) and 360(a)(14)(A)(B)(C), respectively.
- f. Legal boundary description of the project area:

In those portions of Kern, Los Angeles, San Luis Obispo, Santa Barbara, and Ventura counties within a line beginning at the intersection of Highways 99 and 166 at Mettler; south on Highway 99 and Interstate 5 to Highway 126; west on Highway 126 to the crossing of Sespe Creek; north and then west along Sespe Creek to Highway 33; north on Highway 33 to Highway 166; north and east on Highway 166 to the point of beginning.

Deer Herds: Mount Pinos, Santa Barbara/Ventura

13. Zone D-14

- a. General Season: The season in Zone D-14 shall open on the second Saturday in October and extend for 30 consecutive days.
- b. Archery Season: The archery season shall open on the first Saturday in September and extend for 23 consecutive days.
- c. Bag and Possession Limit: One buck, forked horn (see subsection 351(a), Title 14, CCR) or better, per tag.
- d. Number of Tags: 3,000
- e. Legal boundary description of the project area:

In those portions of Riverside and San Bernardino counties within a line beginning at the junction of Interstates 10 and 15E; northwest on Interstates 15E and 15 through Cajon Pass to Bear Valley Cutoff Road; east on Bear Valley Cutoff Road to Highway 18; east along Highway 18 to Highway 247; southeast on Highway 247 to Highway 62; southwest on Highway 62 to Interstate 10; west on Interstate 10 to the point of beginning.

Deer Herd: San Bernardino Mountains

14. Zone D-15

- a. General Season: The season in Zone D-15 shall open on the second Saturday in October and extend for 30 consecutive days.
- b. Archery Season: The archery season shall open on the first Saturday in September and extend for 23 consecutive days.
- c. Bag and Possession Limit: One buck, forked horn (see subsection 351(a), Title 14, CCR) or better, per tag.
- d. Number of Tags: 1,500
- e. Special Conditions: Hunters that possess a D-15 deer tag may also hunt in zones D-11 and D-13 as described in subsections 360(a)(10)(A)(B)(C) and 360(a)(12)(A)(B)(C), respectively.
- f. The legal boundary description of the project area is as follows:

Including Santa Catalina Island, those portions of Los Angeles, Orange, Riverside, San Bernardino and San Diego counties within a line beginning at the Pacific Ocean and Interstate 10 in Santa Monica; east on Interstate 10 to Highway 79 at Beaumont; south on Highway 79 to Hemet; south on County Road R-3 through Sage to Highway 79; west on Highway 79 to Interstate 15; south on Interstate 15 to Highway 76; west on Highway 76 to the Pacific Ocean; north along the shoreline to the point of beginning.

Deer Herd: Santa Ana Mountains

15. Zone D-16

- a. General Season: The season in Zone D-16 shall open on the fourth Saturday in October and extend for 30 consecutive days.
- b. Archery Season: The archery season shall open on the first Saturday in September and extend for 23 consecutive days.
- c. Bag and Possession Limit: One buck, forked horn (see subsection 351(a), Title 14, CCR) or better, per tag.
- d. Number of Tags: 3,000
- e. Legal boundary description of the project area:

Those portions of Riverside, Imperial and San Diego counties within the line beginning at the Pacific Ocean and Highway 76; east on Highway 76 to Interstate 15; north on Interstate 15 to Highway 79; east on Highway 79 to the San Diego-Riverside County line; east along the San Diego-Riverside County line to the Anza-Borrego State Park boundary; south along the Anza-Borrego State Park boundary to Highway 78; east on Highway 78 to Highway 111; south on Highway 111 to the U.S.-Mexican border; west along the U.S.-Mexican border to the Pacific Ocean; north along the shoreline to the point of beginning.

Deer Herds: San Diego, San Jacinto/Santa Rosa Mountains

16. Zone D-17

- a. General Season: The season in Zone D-17 shall open on the second Saturday in October and extend for 23 consecutive days.
- b. Archery Season: The archery season shall open on the first Saturday in September and extend for 23 consecutive days.
- c. Bag and Possession Limit: One buck, forked horn (see subsection 351(a), Title 14, CCR) or better, per tag.
- d. Number of Tags: 500
- e. Legal boundary description of the project area:

Those portions of Inyo, Kern, Los Angeles and San Bernardino counties within a line beginning at Highway 395 and the Kern-Inyo County line; east along the Kern-Inyo County line to the San Bernardino-Inyo County line to Highway 127; north along Highway 127 to the California-Nevada state line; south along the California-Nevada state line to the California-Arizona state line; south along the California-Arizona state line to Interstate 40; Interstate 40 north to Needles; Highway 95 south to Highway 62; west on Highway 62 to Highway 247; northwest on Highway 247 to Highway 18; west on Highway 18 to Bear Valley Cutoff Road; west on Bear Valley Cutoff Road to Interstate 15; north on Interstate 15 to

Highway 18; west on Highways 18 and 138 to Highway 14; north on Highways 14 and 395 to the point of beginning.

Deer Herd: Eastern Mojave Desert

17. Zone D-19

- a. General Season: The season in Zone D-19 shall open on the first Saturday in October and extend for 30 consecutive days.
- b. Archery Season: The archery season shall open on the first Saturday in September and extend for 23 consecutive days.
- c. Bag and Possession Limit: One buck, forked horn (see subsection 351(a), Title 14, CCR) or better, per tag.
- d. Number of Tags: 1,500
- e. Legal boundary description of the project area:

Those portions of Imperial, Riverside and San Diego counties within a line beginning at the junction of Interstate 10 and Highway 79; south on Highway 79 to Hemet; south on County Road R-3 to Highway 79; south on Highway 79 to the Riverside-San Diego County line; east on the Riverside-San Diego County line to the Anza-Borrego State Park boundary; south on the Anza-Borrego State Park boundary to Highway 78; east on Highway 78 to Highway 111; north on Highway 111 to the junction of Interstate 10 in Indio; west on Interstate 10 to the point of beginning.

Deer Herd: San Jacinto/Santa Rosa Mountains

18. Zone X-1

- a. General Season: The season in Zone X-1 shall open on the first Saturday in October and extend for 16 consecutive days.
- b. Bag and Possession Limit: One buck, forked horn (see subsection 351(a), Title 14, CCR) or better, per tag.
- c. Number of Tags: 2,325
- d. Legal boundary description of the project area:

In those portions of Lassen, Modoc, Shasta and Siskiyou counties within a line beginning at the California-Oregon state line and its intersection with Highway 139; south on Highway 139 to the Lookout-Hackamore Road; south on the Lookout-Hackamore Road to Highway 299; west on Highway 299 to the Pit River near Bieber; south and west on the Pit River to Highway 89 at Lake Britton; northwest on Highway 89 to Interstate 5 at Mt. Shasta; north on Interstate 5 to the junction of Highway 97 at Weed; north and east on Highway 97 to the California-Oregon state line; east on the California-Oregon state line to the point of beginning.

Deer Herd: McCloud Flats

19. Zone X-2

- a. General Season: The season in Zone X-2 shall open on the first Saturday in October and extend for 16 consecutive days.
- b. Bag and Possession Limit: One buck, forked horn (see subsection 351(a), Title 14, CCR) or better, per tag.
- c. Number of Tags: 180
- d. Legal boundary description of the project area:

In those portions of Modoc and Siskiyou counties within a line beginning at the intersection of Highway 139 and the California-Oregon state line near Tulelake; east along the California-Oregon state line to the eastern shoreline of Goose Lake; southwest along the eastern shoreline of Goose Lake to Westside Road (Modoc County 48); southeast along the Westside Road to Highway 395 in Davis Creek; south along Highway 395 to Highway 299 in Alturas; west along Highway 299 to Highway 139 near Canby; northwest along Highway 139 to the Oregon-California state line and the point of beginning.

Deer Herd: Devil's Garden/Interstate

20. Zone X-3a

- a. General Season: The season in Zone X-3a shall open on the first Saturday in October and extend for 16 consecutive days.
- b. Bag and Possession Limit: One buck, forked horn (see subsection 351(a), Title 14, CCR) or better, per tag.
- c. Number of Tags: 295
- d. Legal boundary description of the project area:

In those portions of Lassen and Modoc counties within a line beginning at the intersection of the Lookout-Hackamore Road and Highway 139; southeast on Highway 139 to Highway 299; east on Highway 299 to Highway 395 in Alturas; south on Highway 395 to the Termo-Grasshopper Road (Lassen County 513); west on the Termo-Grasshopper Road to Highway 139; south on Highway 139 to the Cleghorn Road (Lassen County 521); west and north on the Cleghorn Road to Lassen County Road 519 near Coulthurst Flat; west on Lassen County Road 519 to U.S. Forest Service Designated Through Route 22 near Gooch Mountain; west and north on U.S. Forest Service Designated Through Route 22 to the Little Valley Road (Lassen County 404); north on the Little Valley Road to the Western Pacific Railroad; northeast on the Western Pacific Railroad to Horse Creek; northwest on Horse Creek to the Pit River;

north on the Pit River to Highway 299 at Bieber; northeast on Highway 299 to the Bieber-Lookout-Hackamore Road; north along the Bieber-Lookout-Hackamore Road to the point of beginning.

Deer Herds: Adin, West Lassen

21. Zone X-3b

- a. General Season: The season in Zone X-3b shall open on the first Saturday in October and extend for 16 consecutive days.
- b. Bag and Possession Limit: One buck, forked horn (see subsection 351(a), Title 14, CCR) or better, per tag.
- c. Number of Tags: 840
- d. Legal boundary description of the project area:

In those portions of Lassen and Modoc counties within a line beginning at the east shoreline of Goose Lake and the California-Oregon state line; east along this state line to the California-Nevada state line; south along the California-Nevada state line to the Clarks Valley-Red Rock-Tuledad Road (Lassen County Roads 512, 510 and 506); west along the Tuledad Red Rock-Clarks Valley Road to Highway 395 at Madeline; north on Highway 395 to Westside Road (Modoc County 48) in Davis Creek; west and north along Westside Road to the south shoreline of Goose Lake; east and north along the south and east shoreline of Goose Lake to the point of beginning.

Deer Herd: Warner Mountains

22. Zone X-4

- a. General Season: The season in Zone X-4 shall open on the first Saturday in October and extend for 16 consecutive days.
- b. Bag and Possession Limit: One buck, forked horn (see subsection 351(a), Title 14, CCR) or better, per tag.
- c. Number of Tags: 435
- d. Legal boundary description of the project area:

In those portions of Lassen and Shasta counties within a line beginning at the junction of highways 89 and 44 at Old Station; north on Highway 89 to the intersection with the Pit River at Lake Britton; east and south on the Pit River to Horse Creek; southeast on Horse Creek to the Burlington Northern Railroad; southwest on the Burlington Northern Railroad to the Little Valley Road (Lassen County 404); south on the Little Valley Road to U.S. Forest Service Designated Through Route 22; south and east on U.S. Forest Service Designated Through Route 22 to Lassen County 519 near Gooch Mountain; east on Lassen County 519 to Cleghorn Road (Lassen County 521) near Coulthurst

Flat; east on Cleghorn Road to Highway 139; south on Highway 139 to its crossing of Willow Creek in the Willow Creek Valley; south (downstream) on Willow Creek to its crossing of Conservation Center Road (Lassen County A-27); west on Conservation Center Road to Highway 36; northwest on Highway 36 to the intersection with Highway 44; north and west on Highway 44 to the point of beginning.

Deer Herds: Cow Creek, West Lassen, East Lassen

23. Zone X-5a

- a. General Season: The season shall open on the first Saturday in October and extend for 16 consecutive days.
- b. Bag and Possession Limit: One buck, forked horn (see subsection 351(a), Title 14, CCR) or better, per tag.
- c. Number of Tags: 70
- d. Legal boundary description of the project area:

In that portion of Lassen County within a line beginning at the junction of Highway 395 and Conservation Center Road (Lassen County A-27) in the town of Litchfield; west on Conservation Center Road to its crossing of Willow Creek; northwest (upstream) on Willow Creek to its crossing of Highway 139 in the Willow Creek Valley; north along Highway 139 to the Termo-Grasshopper Road; east on the Termo-Grasshopper Road to Highway 395; south along Highway 395 to the point of beginning.

Deer Herd: East Lassen

24. Zone X-5b

- a. General Season: The season shall open on the first Saturday in October and extend for 16 consecutive days.
- b. Bag and Possession Limit: One buck, forked horn (see subsection 351(a), Title 14, CCR) or better, per tag.
- c. Number of Tags: 155
- d. Legal boundary description of the project area:

That portion of Lassen County lying within the following line: Beginning at the junction of Highway 395 and the Clarks Valley-Red Rock-Tuledad Road (Lassen County Roads 506, 510 and 512); east on the Clarks Valley-Red Rock-Tuledad Road to the California-Nevada state line; south on the California-Nevada state line to the Pyramid Lake Road (Lassen County 320); west on the Pyramid Lake Road to Highway 395; north on Highway 395 to the point of beginning.

Deer Herd: East Lassen

25. Zone X-6a

- a. General Season: The season in Zone X-6a shall open on the first Saturday in October and extend for 16 consecutive days.
- b. Bag and Possession Limit: One buck, forked horn (see subsection 351(a), Title 14, CCR) or better, per tag.
- c. Number of Tags: 325
- d. Legal boundary description of the project area:

In those portions of Lassen and Plumas counties within a line beginning at the junction of Highway 147 and Highway 36 near Westwood; east on Highway 36 to Conservation Center Road at Susanville (County Road A-27); east on Conservation Center Road to Highway 395 at the town of Litchfield; east on Highway 395 to the Wendel-Pyramid Lake Road (County Road 320); east on the Wendel-Pyramid Lake Road to the Nevada-California state line; south on the Nevada-California state line to the UP-WP railroad line near Herlong; west on the UP-WP railroad line to the Herlong Access Road (County Road A-25) at Herlong; west on the Herlong Access Road to Highway 395; north on Highway 395 to County Road 336 at Milford; southwest on County Road 336 to U.S. Forest Service Road 26N16 near the Plumas-Lassen County line; west on Forest Service Road 26N16 to Forest Service Road 28N03 at Doyle Crossing; west on Forest Service Road 28N03 to Forest Service Road 29N43 near Antelope Lake; south on Forest Service Road 29N43 to County Road 111 at Flournoy Bridge; south on County Road 111 to Forest Service Road 24N08; south on Forest Service Road 24N08 to County Road 112 at Lake Davis; south on County Road 112 to Highway 70; west on Highway 70 to the Highway 89 junction at Blairsden; west on Highway 89/70 to the Greenville "Y" west of Quincy; northwest on Highway 89 to Highway 147 at Canyon Dam; north on Highway 147 to the point of beginning.

Deer Herds: Doyle, Sloat

26. Zone X-6b

- a. General Season: The season in Zone X-6b shall open on the first Saturday in October and extend for 16 consecutive days.
- b. Bag and Possession Limit: One buck, forked horn (see subsection 351(a), Title 14, CCR) or better, per tag.
- c. Number of Tags: 415
- d. Legal boundary description of the project area:

In those portions of Lassen and Plumas counties within a line beginning at the junction of County Road 336 and Highway 395 at Milford; south on Highway 395 to the junction of Highway 395 and the Herlong Access Road (County Road A-25); east on the Herlong

Access Road to its junction with the UP-WP railroad line at Herlong; east on the UP-WP railroad line to the Nevada-California state line; south on the Nevada-California state line to the junction of the Nevada-California state line and Highway 395 at Bordertown; northwest on Highway 395 to its junction with Highway 70; west on Highway 70 to its junction with County Road 112; north on County Road 112 to its junction with U.S. Forest Service Road 24N08 at Lake Davis; north on Forest Service Road 24N08 to its junction with County Road 111; northwest on County Road 111 to its junction with Forest Service Road 29N43 at Flournoy Bridge; north on Forest Service Road 29N43 to Forest Service Road 28N03 near Antelope Lake; southeast on Forest Service Road 28N03 to Forest Service Road 26N16 at Doyle Crossing; east on Forest Service Road 26N16 to County Road 336 near the Plumas-Lassen county line; north on County Road 336 to the point of beginning.

Deer Herd: Doyle

27. Zone X-7a

- a. General Season: The season in Zone X-7a shall open on the first Saturday in October and extend for 16 consecutive days.
- b. Bag and Possession Limit: One buck, forked horn (see subsection 351(a), Title 14, CCR) or better, per tag.
- c. Number of Tags: 220
- d. Legal boundary description of the project area:

In those portions of Lassen, Nevada, Plumas and Sierra counties lying within a line beginning at the junction of Highway 395 and the California-Nevada state line at Bordertown; south along the Long Valley Road (County Road S570) to its intersection with the Henness Pass Road (County Road S860); west on Henness Pass Road over Summit 2 to the intersection with County Road S450 (near the Davies Creek Campground at Stampede Reservoir); west on County Road S450 (the Henness Pass Road) through Kyburz Flat to its intersection with Highway 89; south on Highway 89 to its intersection with Interstate 80 at Truckee; west on Interstate 80 to the Pacific Crest Trail near the Castle Peak-Boreal Ridge Summit; north on the Pacific Crest Trail to the new road to White Rock Lake (one mile west of White Rock Lake in Section 21, T18N, R14E, M.D.B.M.); north on the new White Rock Lake Road below Bear Valley to the White Rock Lake Road; north on the White Rock Lake Road to the Jackson Meadows Highway (Fiberboard Road); east two miles on the Jackson Meadows Highway to the Yuba Pass Road at Webber Lake; north on the Yuba Pass Road (main haul road) through Bonta Saddle to Highway 49 at Yuba Pass; west on Highway 49 to the new Gold Lake Road at Bassetts: north on the new Gold Lake Road to Highway 89 near Graeagle; north on Highway 89 to Highway 70; east on Highway 70 to Highway 395 at Hallelujah Junction; south on Highway 395 to the point of beginning.

Deer Herd: Loyalton/Truckee

28. Zone X-7b

- a. General Season: The season in Zone X-7b shall open on the first Saturday in October and extend for 16 consecutive days.
- b. Bag and Possession Limit: One buck, forked horn (see subsection 351(a), Title 14, CCR) or better, per tag.
- c. Number of Tags: 100
- d. Legal boundary description of the project area:

In those portions of Nevada, Placer and Sierra counties lying within a line beginning at the junction of Highway 395 and the California-Nevada state line at Bordertown; south along the California-Nevada state line to the shore of Lake Tahoe; west and south along the shore of Lake Tahoe to the mouth of Blackwood Creek near Idlewild; west on Blackwood Creek to Highway 89; north on Highway 89 to Blackwood Canyon Road; Blackwood Canyon Road near Idlewild; west along Blackwood Canyon Road to Forest Route 03; west and south along Forest Route 03 to the Pacific Crest Trail at Barker Pass; north on the Pacific Crest Trail to its intersection with Interstate 80 near the Castle Peak-Boreal Ridge Summit; east on Interstate 80 to its intersection with Highway 89 at Truckee; north on Highway 89 to County Road S450 (the Henness Pass Road, a.k.a. the Kyburz Flat Road); east on County Road S450 to its intersection with County Road S860 (continuation of Henness Pass Road) near the Davies Creek Campground at Stampede Reservoir; east on County Road S860, over Summit 2 to the junction with County Road S570 (the Long Valley Road); north on County Road S570 to Bordertown at the point of beginning.

Deer Herd: Loyalton/Truckee

29. Zone X-8

- a. General Season: The season in Zone X-8 shall open on the fourth Saturday in September and extend for 16 consecutive days.
- b. Bag and Possession Limit: One buck, forked horn (see subsection 351(a), Title 14, CCR) or better, per tag.
- c. Number of Tags: 300
- d. Legal boundary description of the project area:

In those portions of Alpine and El Dorado counties within a line beginning at the junction of the California-Nevada state line and Highway 50; southeast along the California-Nevada state line to the Indian Springs Road, south to the Alpine-Mono County line; south along the Alpine-Mono county line to the Sierra crest; northwest along the Sierra crest to the intersection with the Pacific Crest Trail near Wolf Creek Pass; northwest

along the Pacific Crest Trail to Highway 50 at Echo Summit; northeast on Highway 50 to the point of beginning.

Deer Herd: Carson River

30. Zone X-9a

- a. General Season: The season in Zone X-9a shall open on the third Saturday in September and extend for 24 consecutive days.
- b. Bag and Possession Limit: One buck, forked horn (see subsection 351 (a), Title 14, CCR) or better, per tag.
- c. Number of Tags: 750
- d. Legal boundary description of the project area:

In those portions of Fresno, Inyo, Madera and Mono counties within a line beginning at the intersection of Highway 6 and the California-Nevada state line; south along Highway 6 to its junction with Highway 395; south along Highway 395 to its junction with Highway 168; west and south along Highway 168 to the North Lake Road turnoff; west along the North Lake Road and the Piute Pass Trail to the Sierra Crest (Inyo National Forest Boundary); north along the Inyo National Forest Boundary to the Deer Creek Trail; south and west along the Deer Creek Trail to the upper crossing of Deer Creek; west and south along Deer Creek to its confluence with Fish Creek; west along Fish Creek to its confluence with the middle fork of the San Joaquin River; north along the middle fork of the San Joaquin River to the junction of King Creek; west along King Creek to the junction of Ashley Creek; west along Ashley Creek to Ashley Lake; continue west along Ashley Creek to the junction of the Inyo National Forest boundary; north along the Inyo National Forest Boundary (the crest of the Ritter Range) to the Mono-Tuolumne county line; north on the Mono-Tuolumne County line to the Virginia Lakes Trail (Entry Trail D-11); east along Virginia Lakes Trail to Virginia Lakes Road; east along Virginia Lakes Road to Highway 395; south along Highway 395 to Highway 167; east on Highway 167 to the California-Nevada state line; southeast on the California-Nevada state line to the point of beginning.

Deer Herds: Casa Diablo, Sherwin Grade, Buttermilk

31. Zone X-9b

- a. General Season: The season in Zone X-9b shall open on the third Saturday in September and extend for 24 consecutive days.
- b. Bag and Possession Limit: One buck, forked horn (see subsection 351(a), Title 14, CCR) or better, per tag.
- c. Number of Tags: 325
- d. Legal boundary description of the project area:

That portion of Inyo County within a line beginning at the intersection of Highway 395 and Cottonwood Creek; northwest along Cottonwood Creek to the Horseshoe Meadow Road; south along the Horseshoe Meadow Road to the Cottonwood Pass Trail; west along the Cottonwood Pass Trail through Horseshoe Meadow to the Inyo-Tulare County line at Cottonwood Pass; north on the Inyo-Tulare and the Inyo-Fresno county lines to the Piute Pass Trail; east along the Piute Pass Trail to the North Lake Road; east and south on the North Lake Road to Highway 168; north and east on Highway 168 to Highway 395; south on Highway 395 to the point of beginning.

Deer Herds: Goodale

32. Zone X-9c

- a. General Season: The season in Zone X-9c shall open on the third Saturday in October and extend for 23 consecutive days.
- b. Bag and Possession Limit: One buck, forked horn (see subsection 351(a), Title 14, CCR) or better, per tag.
- c. Number of Tags: 325
- d. Legal boundary description of the project area is as follows:

In those portions of Inyo and Mono counties within a line beginning at Highway 395 and the Kern-Inyo County line; north along Highway 395 to Highway 6; north on Highway 6 to the California-Nevada state line; southeast along the California-Nevada state line to Highway 127; south along Highway 127 to the Inyo-San Bernardino County line; west along the Inyo-San Bernardino County line to the Kern-Inyo County line; west along the Kern-Inyo County line to the point of beginning.

Deer Herd: Inyo/White Mountains

33. Zone X-10

- a. General Season: The season in Zone X-10 shall open on the last Saturday in September and extend for 16 consecutive days.
- b. Bag and Possession Limit: One buck, forked horn (see subsection 351(a), Title 14, CCR) or better, per tag.
- c. Number of Tags: 400
- d. Legal boundary description of the project area:

In those portions of Kern, Tulare and Inyo counties within a line beginning at the intersection of Highway 178 and the Doyle Ranch Road in the town of Onyx; north along the Doyle Ranch Road to the South Fork of the Kern River; north along the South Fork of the Kern River to the Chimney Meadow-Blackrock Station Road (Forest Road

21S03); northwest along the Chimney Meadow-Blackrock Station Road through Troy Meadows to the road's end at the Inyo and Sequoia National Forest boundary near Blackrock Mountain; northwest along the Inyo and Sequoia National Forest boundary to the main Kern River; northwest along the main Kern River to the Sequoia National Park boundary; northeast along the Sequoia National Park boundary to the Inyo-Tulare County line; southeast along the Inyo-Tulare County line to the Cottonwood Pass Trail at Cottonwood Pass; east along the Cottonwood Pass Trail through Horseshoe Meadow to the Horseshoe Meadow Road; north along the Horseshoe Meadow Road to Cottonwood Creek; southeast along Cottonwood Creek to Highway 395; south along Highway 395 to Highway 14; south along Highway 14 to Highway 178; north and west along Highway 178 to the point of beginning.

Deer Herd: Monache

34. Zone X-12

- a. General Season: The season in Zone X-12 shall open on the third Saturday in September and extend for 24 consecutive days.
- b. Bag and Possession Limit: One buck, forked horn (see subsection 351(a), Title 14, CCR) or better, per tag.
- c. Number of Tags: 805
- d. Legal boundary description of the project area:

That portion of Mono County within a line beginning at the junction of the California-Nevada state line and Highway 167 (Pole Line Road); west on Highway 167 to Highway 395; north on Highway 395 to Virginia Lakes Road; west on Virginia Lakes Road to the Virginia Lakes Trail (Entry Trail D11); northwest on the Virginia Lakes Trail to the Mono-Tuolumne County line; north along the Mono-Tuolumne County line to the Mono-Alpine County line; northeast along the Mono-Alpine County line to the Indian Springs Road; northeast on Indian Springs Road to the California-Nevada state line; southeast on the California-Nevada state line to the point of beginning.

Deer Herds: East Walker, West Walker, Mono Lake

AREA-SPECIFIC ARCHERY HUNTS

Archery Hunting With Area-specific Archery Tags. Deer may be taken only with archery equipment specified in Section 354, only during the archery seasons as follows:

35. A-1 (C Zones Archery Only Hunt)

a. Season:

- 1. Zone C-1. The archery season for Zone C-1 shall open on the third Saturday in August and extend for 16 consecutive days.
- 2. Zone C-2. The archery season for Zone C-2 shall open on the third Saturday in August and extend for 23 consecutive days.
- 3. Zone C-3. The archery season for Zone C-3 shall open on the third Saturday in August and extend for 23 consecutive days.
- 4. Zone C-4. The archery season for Zone C-4 shall open on the third Saturday in August and extend for 16 consecutive days.
- b. Bag and Possession Limit: One buck, forked horn (see subsection 351(a), Title 14, CCR) or better, per tag.
- c. Number of Tags: 2,045. A-1 (C Zones Archery Only Hunt) tags are valid in Zones C-1, C-2, C-3, and C-4 only during the archery season as specified above in subsections 361(b)(1)(B)1 through 4.
- d. Legal boundary description of the project area:

Shall include all of Zones C-1, C-2, C-3, and C-4 as described in subsections 360(a)(3)(A)1. through 4.

Deer Herds: See Zones C-1 through C-4.

36. A-3 Hunt (Zone X-1 Archery Hunt)

- a. Season: The archery season for hunt A-3 (Zone X-1 Archery Hunt) shall open on the third Saturday in August and extend for 23 consecutive days.
- b. Bag and Possession Limit: One buck, forked horn (see subsection 351(a), Title 14, CCR) or better, per tag.
- c. Number of Tags: 265
- d. Legal boundary description of the project area:

See Zone X-1.

Deer Herds: See Zone X-1.

- 37. A-4 Hunt (Zone X-2 Archery Hunt)
- a. Season: The archery season for hunt A-4 (Zone X-2 Archery Hunt) shall open on the third Saturday in August and extend for 23 consecutive days.
- b. Bag and Possession Limit: One buck, forked horn (see subsection 351(a), Title 14, CCR) or better, per tag.
- c. Number of Tags: 10
- d. Legal boundary description of the project area:

See Zone X-2.

Deer Herds: See Zone X-2.

38. A-5 Hunt (Zone X-3a Archery Hunt)

- a. Season: The archery season for hunt A-5 (Zone X-3a Archery Hunt) shall open on the third Saturday in August and extend for 23 consecutive days.
- b. Bag and Possession Limit: One buck, forked horn (see subsection 351(a), Title 14, CCR) or better, per tag.
- c. Number of Tags: 35
- d. Legal boundary description of the project area:

See Zone X-3a.

Deer Herds: See Zone X-3a.

39. A-6 Hunt (Zone X-3b Archery Hunt)

- a. Season: The archery season for hunt A-6 (Zone X-3b Archery Hunt) shall open on the third Saturday in August and extend for 23 consecutive days.
- b. Bag and Possession Limit: One buck, forked horn (see subsection 351(a), Title 14, CCR) or better, per tag.
- c. Number of Tags: 90
- d. Legal boundary description of the project area:

See Zone X-3b.

Deer Herds: See Zone X-3b.

40. A-7 Hunt (Zone X-4 Archery Hunt)

- a. Season: The archery season for hunt A-7 (Zone X-4 Archery Hunt) shall open on the third Saturday in August and extend for 23 consecutive days.
- b. Bag and Possession Limit: One buck, forked horn (see subsection 351(a), Title 14, CCR) or better, per tag.
- c. Number of Tags: 105
- d. Legal boundary description of the project area:

See Zone X-4.

Deer Herds: See Zone X-4.

41. A-8 Hunt (Zone X-5a Archery Hunt)

- a. Season: The archery season for hunt A-8 (Zone X-5a Archery Hunt) shall open on the third Saturday in August and extend for 23 consecutive days.
- b. Bag and Possession Limit: One buck, forked horn (see subsection 351(a), Title 14, CCR) or better, per tag.
- c. Number of Tags: 20
- d. Legal boundary description of the project area:

See Zone X-5a.

Deer Herds: See Zone X-5a.

42. A-9 Hunt (Zone X-5b Archery Hunt)

- a. Season: The archery season for hunt A-9 (Zone X-5b Archery Hunt) shall open on the third Saturday in August and extend for 23 consecutive days.
- b. Bag and Possession Limit: One buck, forked horn (see subsection 351(a), Title 14, CCR) or better, per tag.
- c. Number of Tags: 5
- d. Legal boundary description of the project area:

See Zone X-5b.

Deer Herds: See Zone X-5b.

- 43. A-11 Hunt (Zone X-6a Archery Hunt)
- a. Season: The archery season for hunt A-11 (Zone X-6a Archery Hunt) shall open on the third Saturday in August and extend for 23 consecutive days.
- b. Bag and Possession Limit: One buck, forked horn (see subsection 351(a), Title 14, CCR) or better, per tag.
- c. Number of Tags: 55
- d. Legal boundary description of the project area:

See Zone X-6a.

Deer Herds: See Zone X-6a.

- 44. A-12 Hunt (Zone X-6b Archery Hunt)
- a. Season: The archery season for hunt A-12 (Zone X-6b Archery Hunt) shall open on the third Saturday in August and extend for 23 consecutive days.

- b. Bag and Possession Limit: One buck, forked horn (see subsection 351(a), Title 14, CCR) or better, per tag.
- c. Number of Tags: 175
- d. Legal boundary description of the project area:

See Zone X-6b.

Deer Herds: See Zone X-6b.

45. A-13 Hunt (Zone X-7a Archery Hunt)

- a. Season: The archery season for hunt A-13 (Zone X-7a Archery Hunt) shall open on the third Saturday in August and extend for 23 consecutive days.
- b. Bag and Possession Limit: One buck, forked horn (see subsection 351(a), Title 14, CCR) or better, per tag.
- c. Number of Tags: 30
- d. Legal boundary description of the project area:

See Zone X-7a.

Deer Herds: See Zone X-7a.

46. A-14 Hunt (Zone X-7b Archery Hunt)

- a. Season: The archery season for hunt A-14 (Zone X-7b Archery Hunt) shall open on the third Saturday in August and extend for 23 consecutive days.
- b. Bag and Possession Limit: One buck, forked horn (see subsection 351(a), Title 14, CCR) or better, per tag.
- c. Number of Tags: 20
- d. Legal boundary description of the project area:

See Zone X-7b.

Deer Herds: See Zone X-7b.

- 47. A-15 Hunt (Zone X-8 Archery Hunt)
- a. Season: The archery season for hunt A-15 (Zone X-8 Archery Hunt) shall open on the third Saturday in August and extend for 23 consecutive days.
- b. Bag and Possession Limit: One buck, forked horn (see subsection 351(a), Title 14, CCR) or better, per tag.
- c. Number of Tags: 25
- d. Legal boundary description of the project area:

See Zone X-8.

Deer Herds: See Zone X-8.

48. A-16 Hunt (Zone X-9a Archery Hunt)

- a. Season: The archery season for hunt A-16 (Zone X-9a Archery Hunt) shall open on the third Saturday in August and extend for 23 consecutive days.
- b. Bag and Possession Limit: One buck, forked horn (see subsection 351(a), Title 14, CCR) or better, per tag.
- c. Number of Tags: 130
- d. Legal boundary description of the project area:

See Zone X9a.

Deer Herds: See Zone X-9a.

49. A-17 Hunt (Zone X-9b Archery Hunt)

- a. Season: The archery season for hunt A-17 (Zone X-9b Archery Hunt) shall open on the third Saturday in August and extend for 23 consecutive days.
- b. Bag and Possession Limit: One buck, forked horn (see subsection 351(a), Title 14, CCR) or better, per tag.
- c. Number of Tags: 300
- d. Legal boundary description of the project area:

See Zone X-9b.

Deer Herds: See Zone X-9b.

50. A-18 Hunt (Zone X-9c Archery Hunt)

- a. Season: The archery season for hunt A-18 (Zone X-9c Archery Hunt) shall open on the third Saturday in August and extend for 23 consecutive days.
- b. Bag and Possession Limit: One buck, forked horn (see subsection 351(a), Title 14, CCR) or better, per tag.
- c. Number of Tags: 350
- d. Legal boundary description of the project area:

See Zone X9c.

Deer Herds: See Zone X-9c.

51. A-19 Hunt (Zone X-10 Archery Hunt)

- a. Season: The archery season for hunt A-19 (Zone X-10 Archery Hunt) shall open on the third Saturday in August and extend for 16 consecutive days.
- b. Bag and Possession Limit: One buck, forked horn (see subsection 351(a), Title 14, CCR) or better, per tag.
- c. Number of Tags: 120
- d. Legal boundary description of the project area:

See Zone X-10.

Deer Herds: See Zone X-10.

52. A-20 Hunt (Zone X-12 Archery Hunt)

- a. Season: The archery season for hunt A-20 (Zone X-12 Archery Hunt) shall open on the third Saturday in August and extend for 23 consecutive days.
- b. Bag and Possession Limit: One buck, forked horn (see subsection 351(a), Title 14, CCR) or better, per tag.
- c. Number of Tags: 115
- d. Legal boundary description of the project area:

See Zone X-12.

Deer Herds: See Zone X-12.

53. A-21 Hunt

- a. Season: The season for hunt A-21 (Anderson Flat Archery Buck Hunt) shall open on the second Saturday in November and extend for 14 consecutive days.
- b. Bag and Possession Limit: One buck, forked horn (see subsection 351(a), Title 14, CCR) or better, per tag.
- c. Number of Tags: 25
- d. Legal boundary description of the project area:

In that portion of hunt Zone D-6 in Mariposa and Tuolumne counties lying within a line beginning at the intersection of Highway 140 and Bull Creek Road at Briceburg; north on Bull Creek Road (U.S. Forest Service Road 2S05) to Greeley Hill Road; west on Greeley Hill Road to Smith Station Road (County Route J20); north on Smith Station Road to Highway 120 (near Burch Meadow); east on Highway 120 to the Yosemite National Park Boundary (near Big Oak-Flat Ranger Station); southeast along the Yosemite National Park Boundary to Highway 140; west on Highway 140 to the

Yosemite National Park Boundary; northwest along the Yosemite National Park Boundary to Highway 140 (at Redbud Campground); west on Highway 140 to the point of beginning.

Deer Herd: Yosemite

54. A-22 Hunt

- a. Season: The season for hunt A-22 (San Diego Archery Either-Sex Deer Hunt) shall open on the first Saturday in September and extend for 44 consecutive days, and reopen on the third Saturday in November and extend through December 31.
- b. Bag and Possession Limit: One either-sex deer (see subsection 351(c), Title 14, CCR) per tag.
- c. Number of Tags: 1,000
- d. Legal boundary description of the project area:

That portion of San Diego County within Zone D-16 (see subsection 360(a)(15)(A)).

Deer Herd: San Diego

55. A-24 Hunt

- a. Season: The season for hunt A-24 (Monterey Archery Either-Sex Deer Hunt) shall open on the second Saturday in October and extend for 30 consecutive days.
- b. Bag and Possession Limit: One either-sex deer (see subsection 351(c), Title 14, CCR) per tag.
- c. Number of Tags: 100
- d. Legal boundary description of the project area:

All of Monterey County, except Fort Ord Military Reservation.

Deer Herd: Santa Lucia

56. A-25 Hunt

- a. Season: The season for hunt A-25 (Lake Sonoma Either-Sex Deer Hunt) is for Saturdays, Sundays and Mondays only, beginning on the first Saturday in October and extending for 24 consecutive days.
- b. Bag and Possession Limit: One either-sex deer (see subsection 351(c), Title 14, CCR) per tag.
- c. Number of Tags: 35
- d. Special Conditions:
- 1. The use of dogs is prohibited.

- 2. Boats are required for all areas west of Cherry Creek (some 2/3 0f the hunt area). Only cartop boats are allowed to launch from the Yorty Creek access.
- e. Legal boundary description of the project area:

That portion of Sonoma County within the boundaries of the Lake Sonoma Area, U.S. Army Corps of Engineers (COE) property described as follows: Beginning at the intersection of Hot Springs Road and the COE boundary; east and south along the boundary line to the intersection with Brush Creek; west along the north bank of Brush Creek (shoreline) to the Dry Creek arm of Lake Sonoma; south along the shoreline of Dry Creek arm; to Smittle Creek; north along the COE property line to Dry Creek; east along the COE boundary across Cherry Creek, Skunk Creek, and Yorty Creek to the point of beginning.

Deer Herd: Santa Rosa

57. A-26 Hunt

- a. Season: The season for hunt A-26 (Bass Hill Archery Buck Deer Hunt) shall open on the third Saturday in November and extend for 23 consecutive days.
- b. Bag and Possession Limit: One buck, forked horn (see subsection 351(a), Title 14, CCR) or better, per tag.
- c. Number of Tags: 30
- d. Legal boundary description of the project area:

That portion of Lassen County within the area described as Zone X-6a (see subsection 360(b)(8)(A)).

Deer Herd: Doyle

58. A-27 Hunt

- a. Season: The season for hunt A-27 (Devil's Garden Archery Buck Hunt) shall open on the fourth Saturday in October and extend for 16 consecutive days.
- b. Bag and Possession Limit: One buck, forked horn (see subsection 351(a), Title 14, CCR) or better, per tag.
- c. Number of Tags: 10
- d. Legal boundary description of the project area:

That portion of Modoc County within a line beginning at the intersection of the Malin Road (Modoc County 114) and the California/Oregon state line; east along the state line to the Crowder Flat Road; south along the Crowder Flat Road to the Blue Mountain Road (Modoc County 136); west on the Blue Mountain Road to the Blue Mountain-Mowitz Butte-Ambrose Road; south on the Blue Mountain-Mowitz Butte-Ambrose Road

to Highway 139; north on Highway 139 to the Malin Road; north on the Malin Road to the point of beginning.

Deer Herds: Devil's Garden/Interstate

59. A-30 Hunt

- a. Season: The season for hunt A-30 (Covelo Archery Buck Hunt) shall open on the second Saturday of November and extend for 16 consecutive days.
- b. Bag and Possession Limit: One buck, forked horn (see subsection 351(a), Title 14, CCR) or better, per tag.
- c. Number of Tags: 40
- d. Legal boundary description of the project area:

That portion of Mendocino County within a line beginning at the intersection of Highway 101 and the Humboldt-Mendocino county line; east along the Humboldt-Mendocino county line to the Trinity-Mendocino county line; east along the Trinity-Mendocino county line to the Mendocino-Tehama county line; south on the Mendocino-Tehama county line to the Mendocino-Glenn county line; south on the Mendocino-Glenn county line to the Mendocino-Lake county line; west and south on the Mendocino-Lake county line to the Main Eel River; west and north on the Main Eel River to the Hearst-Willits Road; southwest on the Hearst-Willits Road to Commercial Avenue; west on Commercial Avenue to Highway 101; north on Highway 101 to the point of beginning.

Deer Herd: Mendocino

60. A-31 Hunt

- a. Season: The season for hunt A-31 (Los Angeles Archery Either-Sex Deer Hunt) shall open on the fourth Saturday in September and extend through December 31.
- b. Bag and Possession Limit: One either-sex deer (see subsection 351(c), Title 14, CCR) per tag.
- c. Number of Tags: 1,500
- d. Legal boundary description of the project area:

That portion of Los Angeles County within Zone D-11 (see subsection 360(a)(10)(A)).

Deer Herd: Los Angeles

61. A-32 Hunt

- a. Season: The season for hunt A-32 (Ventura/Los Angeles Late Season Archery Either-Sex Deer Hunt) shall open on the second Saturday in November and extend for 23 consecutive days.
- b. Bag and Possession Limit: One either-sex deer (see subsection 351(c), Title 14, CCR) per tag.
- c. Number of Tags: 250
- d. Legal boundary description of the project area:

In those portions of Los Angeles and Ventura counties within the area described as the A Zone (see subsection 360(a)(1)(A)).

Deer Herd: Santa Barbara

GENERAL ARCHERY ONLY TAG HUNTS

- 62. Archery Hunting with Archery Only Tags
- a. Season: The archery season and general seasons are provided in subsection 361(a) above and in subsections 360(a) and (c).
- b. Bag and Possession Limit: All bag and possession limits per zone are the same as those described in subsections 360(a) and (c).
- c. Number of Tags: Number of Archery Only Tags Permitted. A person may obtain an archery only tag using a one-deer tag application and a second archery only tag using a second deer tag application.
- d. Special Conditions: Deer may be taken only with archery equipment specified in Section 354, during the archery seasons and general seasons. Archers not in possession of an archery only tag may hunt only in the zone, zones, or areas for which they have a general tag or an area-specific archery tag. (Refer to subsection 361(c)(2) for zones in which archery only tags are valid).
- e. Legal boundary description of the project area:

Zones in Which Archery Only Tags are Valid. An archery only tag is valid for hunt G-10, and during the archery season and general season in all zones except C-1 through C-4 and X-1 through X-12.

Deer Herds: See Zones A, B-1 through B-6, D-3 through D-19

ADDITIONAL HUNTS

63. G-1 Hunt

- a. Season: The season for additional hunt G-1 (Late Season Buck Hunt for Zone C-4) shall open on the fourth Saturday in October and extend for 9 consecutive days.
- b. Bag and Possession Limit: One buck, forked horn (see subsection 351(a), Title 14, CCR) or better, per tag.
- c. Number of Tags: 2,850
- d. Legal boundary description of the project area:

Those portions of Butte, Glenn, Lassen, Plumas, Shasta, and Tehama counties within the area described as Zone C-4 (see subsection 360(a)(3)(A)4.).

Deer Herds: East Tehama, Mother Lode

64. G-3 Hunt

- a. Season: The season for additional hunt G-3 (Goodale Buck Hunt) shall open on the first Saturday in December and extend for 16 consecutive days.
- b. Bag and Possession Limit: One buck, forked horn (see subsection 351(a), Title 14, CCR) or better, per tag.
- c. Number of Tags: 35
- d. Legal boundary description of the project area is as follows:

In that portion of Inyo County within a line beginning at the intersection of Highway 395 and Lone Pine Creek; west along Lone Pine Creek to the Inyo-Tulare County line; northwest along the Inyo-Tulare and Inyo-Fresno county lines to Taboose Creek; east along Taboose Creek to Highway 395; south along Highway 395 to the point of beginning.

Deer Herd: Goodale

65. G-6 Hunt

- a. Season: The season for additional hunt G-6 (Kern River Deer Herd Buck Hunt) shall open on the first Saturday in December and extend for nine consecutive days.
- b. Bag and Possession Limit: One buck, forked horn (see subsection 351(a), Title 14, CCR) or better, per tag.
- c. Number of Tags: 50
- d. Legal boundary description of the project area:

In those portions of Kern and Tulare counties lying within a line beginning at the intersection of County Road 521 and County Road 495 at Kernville; south on County Road 495 to the intersection of Highway 155 at Wofford Heights; west on Highway 155 to the intersection of U.S. Forest Service Road 24S15 at Greenhorn Summit; north on U.S. Forest Service Road 24S15 to the intersection of U.S. Forest Service Road 23S16

(near Portuguese Pass); northeast on U.S. Forest Service Road 23S16 to County Road SM50; west on County Road SM50 to the intersection of the Western Divide Highway (County Road SM107); north on County Road SM107 to the junction of U.S. Forest Service Road 21S50 (near Quaking Aspen Campground); north on U.S. Forest Service Road 21S50 to the junction of U.S. Forest Service Road 20S79; northeast on U.S. Forest Service Road 20S79 to the junction of U.S. Forest Service Road 20S53; northeast on U.S. Forest Service Road 20S53 to the Golden Trout Wilderness boundary (at Lewis Camp Trail Head); east on the Golden Trout Wilderness Boundary to Rattlesnake Creek; southeast on Rattlesnake Creek to U.S. Forest Service Road 22S05; south on U.S. Forest Service Road 22S05 to the Dome Land Wilderness Boundary; southwest on the Dome Land Wilderness Boundary to the intersection of the South Fork of the Kern River; south along the South Fork of the Kern River to the intersection of County Road 521; west on County Road 521 to the point of beginning.

Deer Herd: Kern River

66. G-7 Hunt

- a. Season: The season for additional hunt G-7 (Beale Either-Sex Deer Hunt) shall open on the third Saturday in August and extend for 79 consecutive days, except if rescheduled by the Commanding Officer with Department concurrence between the season opener and December 31.
- b. Bag and Possession Limit: One either-sex deer (see subsection 351(c), Title 14, CCR) per tag.
- c. Number of Tags: 20 (military only)
- d. Special Conditions:
- 1. Only shotguns with single slugs or muzzleloading rifles, crossbows, and archery equipment as specified in sections 353 and 354 may be used.
- 2. In the event the Commanding Officer cancels the hunt, G-7 tagholders will only have the option of exchanging the unused tag for any remaining deer tag or receiving a refund.
- e. Legal boundary description of the project area:

That portion of Yuba County lying within the exterior boundaries of Beale Air Force Base.

Deer Herd: Mother Lode

67. G-8 Hunt

a. Season: The season for additional hunt G-8 (Fort Hunter Liggett Antlerless Deer Hunt) shall be open Saturdays, Sundays, and the Columbus Day holiday only beginning the first Saturday in October and extend for two consecutive weekends, except if

rescheduled by the Commanding Officer with Department concurrence between the season opener and December 31.

- b. Bag and Possession Limit: One antlerless deer (see subsection 351(b), Title 14, CCR) per tag.
- c. Number of Tags: 20 (10 military and 10 general public)
- d. Special Conditions: In the event the Commanding Officer cancels the hunt, G-8 tagholders will only have the option of exchanging the unused tag for any remaining deer tag or receiving a refund.
- e. Legal boundary description of the project area:

That portion of Monterey County lying within the exterior boundaries of the Hunter Liggett Military Reservation, except as restricted by the Commanding Officer.

Deer Herd: Santa Lucia

68. G-9 Hunt

- a. Season: The season for additional hunt G-9 (Camp Roberts Antlerless Deer Hunt) shall open the last Monday in August and extend for 8 consecutive days, except if b. rescheduled by the Commanding Officer with Department concurrence between the season opener and December 31.
- c. Bag and Possession Limit: One antlerless deer (see subsection 351(b), Title 14, CCR) per tag.
- d. Number of Tags: 30 (15 military and 15 general public)
- e. Special Conditions: In the event the Commanding Officer cancels the hunt, G-9 tagholders will only have the option of exchanging the unused tag for any remaining deer tag or receiving a refund.
- f. Legal boundary description of the project area:

That portion of San Luis Obispo County lying within the exterior boundaries of Camp Roberts, except as restricted by the Commanding Officer.

Deer Herd: Adelaida

69. G-10 Hunt

a. Season: The season for additional hunt G-10 (Camp Pendleton Either-Sex Deer Hunt) shall be open on Saturdays, Sundays, the Columbus and Veterans Day Holidays and the day after Thanksgiving only beginning the third Saturday in September and extend through the Sunday following the Thanksgiving Day holiday, except if rescheduled by the Commanding Officer with Department concurrence between the season opener and December 31.

- b. Bag and Possession Limit: One either-sex deer (see subsection 351(c), Title 14, CCR) per tag.
- c. Number of Tags: 300 (military only)
- d. Special Conditions:
- 1. Only archery equipment is permitted during the first four weekends of the season.
- 2. Hunting with firearms is permitted beginning on the fifth weekend through the end of season.
- 3. A permit fee and method of take registration with the Base are required.
- 4. In the event the Commanding Officer cancels the hunt, G-10 tagholders will only have the option of exchanging the unused tag for any remaining deer tag or receiving a refund.
- e, Legal boundary description of the project area:

That portion of San Diego County lying within the exterior boundaries of the U.S. Marine Corps Base, Camp Joseph Pendleton.

Deer Herd: Santa Ana Mountains

70. G-11 Hunt

- a. Season: The season for additional hunt G-11 (Vandenberg Either-Sex Deer Hunt) shall open on the last Monday in August and extend through December 31.
- b. Bag and Possession Limit: One either-sex deer (see subsection 351(c), Title 14, CCR) per tag.
- c. Number of Tags: 500 (military and Department of Defense employees only)
- d. Special Conditions: In the event the Commanding Officer cancels the hunt, G-11 tagholders will only have the option of exchanging the unused tag for any remaining deer tag or receiving a refund.
- e. Legal boundary description of the project area:

That portion of Santa Barbara County lying within the exterior boundaries of Vandenberg Air Force Base.

Deer Herd: Santa Barbara

71. G-12 Hunt

- a. Season: The season for additional hunt G-12 (Gray Lodge Shotgun Either-Sex Deer Hunt) shall open on the third Saturday in September and extend for nine consecutive days.
- b. Bag and Possession Limit: One either-sex deer (see subsection 351(c), Title 14, CCR) per tag.

- c. Number of Tags: 30
- d. Special Conditions: Only shotguns and ammunition, as specified in Section 353, Title 14, CCR, may be used.
- e. Legal boundary description of the project area:

Those portions of Butte and Sutter counties within the exterior boundaries of the Gray Lodge State Wildlife Area.

Deer Herd: Mother Lode

72. G-13 Hunt

- a. Season: The season for additional hunt G-13 (San Diego Antlerless Deer Hunt) shall open on the fourth Saturday in October and extend for 23 consecutive days.
- b. Bag and Possession Limit: One antlerless deer (see subsection 351(b), Title 14, CCR) per tag.
- c. Number of Tags: 300
- d. Legal boundary description of the project area:

That portion of San Diego County within Zone D-16 (see subsection 360(a)(15)(A)).

Deer Herd: San Diego

73. G-19 Hunt

- a. Season: The season for additional hunt G-19 (Sutter-Yuba Wildlife Areas Either-Sex Deer Hunt) shall open on the fourth Saturday in September and extend through December 31.
- b. Bag and Possession Limit: One either-sex deer (see subsection 351(c), Title 14, CCR) per tag.
- c. Number of Tags: 25
- d. Special Conditions: Only archery equipment and crossbows (as specified in Section 354) and shotguns and ammunition (as specified in Section 353) may be used.
- e. Legal boundary description of the project area:

Those portions of Yuba and Sutter counties within the exterior boundaries of: (1) the Feather River Wildlife Area, and (2) the Sutter Bypass Wildlife Area (as defined in Section 550, Title 14, CCR).

Deer Herd: Mother Lode

74. G-21 Hunt

- a. Season: The season for additional hunt G-21 (Ventana Wilderness Buck Hunt) shall open on the second Saturday in November and extend for 23 consecutive days.
- b. Bag and Possession Limit: One buck, forked horn (see subsection 351(a), Title 14 CCR) or better, per tag.
- c. Number of Tags: 25
- d. Legal boundary description of the project area:

That portion of Monterey County and the Los Padres National Forest within the exterior boundaries of the Ventana Wilderness Area.

Deer Herd: Santa Lucia

75. G-37 Hunt

- a. Season: The season for additional hunt G-37 (Anderson Flat Buck Hunt) shall open on the fourth Saturday in November and extend for nine consecutive days.
- b. Bag and Possession Limit: One buck, forked horn (see subsection 351(a), Title 14, CCR) or better, per tag.
- c. Number of Tags: 25
- d. Legal boundary description of the project area:

In that portion of hunt Zone D-6 in Mariposa and Tuolumne counties lying within a line beginning at the intersection of Highway 140 and Bull Creek Road at Briceburg; north on Bull Creek Road (U.S. Forest Service Road 2S05) to Greeley Hill Road; west on Greeley Hill Road to Smith Station Road (County Route J20); north on Smith Station Road to Highway 120 (near Burch Meadow); east on Highway 120 to the Yosemite National Park Boundary (near Big Oak-Flat Ranger Station); southeast along the Yosemite National Park Boundary to Highway 140; west on Highway 140 to the Yosemite National Park Boundary; northwest along the Yosemite National Park Boundary to Highway 140 (at Redbud Campground); west on Highway 140 to the point of beginning.

Deer Herd: Yosemite

76. G-38 Hunt

- a. Season: The season for additional hunt G-38 (X-10 Late Season Buck Hunt) shall open on the third Saturday in October and extend for 16 consecutive days.
- b. Bag and Possession Limit: One buck, forked horn (see subsection 351(a), Title 14, CCR) or better, per tag.
- c. Number of Tags: 300
- d. Legal boundary description of the project area:

In those portions of Kern, Tulare and Inyo counties within a line beginning at the intersection of Highway 178 and the Doyle Ranch Road in the town of Onyx; north along the Doyle Ranch Road to the South Fork of the Kern River; north along the South Fork of the Kern River to the Chimney Meadow-Blackrock Station Road (Forest Road 21S03); northwest along the Chimney Meadow-Blackrock Station Road through Troy Meadows to the road's end at the Inyo and Sequoia National Forest boundary near Blackrock Mountain; northwest along the Inyo and Sequoia National Forest boundary to the main Kern River; northwest along the main Kern River to the Sequoia National Park boundary; northeast along the Sequoia National Park boundary to the Inyo-Tulare County line; southeast along the Inyo-Tulare County line to the Cottonwood Pass Trail at Cottonwood Pass; east along the Cottonwood Pass Trail through Horseshoe Meadow to the Horseshoe Meadow Road; north along the Horseshoe Meadow Road to Cottonwood Creek; southeast along Cottonwood Creek to Highway 395; south along Highway 395 to Highway 14; south along Highway 14 to Highway 178; north and west along Highway 178 to the point of beginning.

Deer Herd: Monache

77. G-39 Hunt

- a. Season: The season for additional hunt G-39 (Round Valley Late Season Buck Hunt) shall open on the fourth Saturday in October and extend for 16 consecutive days.
- b. Bag and Possession Limit: One buck, forked horn (see subsection 351(a), Title 14, CCR) or better, per tag.
- c. Number of Tags: 5
- d. Legal boundary description of the project area:

In that portion of Inyo and Mono counties within a line beginning at the intersection of U.S. Highway 395 and California Highway 168; west and south along Highway 168 to the North Lake Road turnoff; west along the North Lake Road and the Piute Pass Trail to the Inyo-Fresno county line; north along the Inyo-Fresno county line to the Mono-Fresno county line; north along the Mono-Fresno and Mono-Madera county lines to the junction of the Mono-Madera county line and California Highway 203 at Minaret Summit; southeast along Highway 203 to its junction with Highway 395; south along Highway 395 to the point of beginning.

Deer Herd: Buttermilk, Sherwin Grade

78. M-3 Hunt

a. Season: The season for additional hunt M-3 (Doyle Muzzleloading Rifle Buck Hunt) shall open on the third Saturday in November and extend for nine consecutive days.

- b. Bag and Possession Limit: One buck, forked horn (see subsection 351(a), Title 14, CCR) or better, per tag.
- c. Number of Tags: 20
- d. Special Conditions: Only muzzleloading rifles as specified in Section 353, Title 14, CCR, may be used.
- e. Legal boundary description of the project area:

That portion of Lassen County within the area described as X-6b (see subsection 360(b)(9)(A)).

Deer Herd: Doyle

79. M-4 Hunt

- a. Season: The season for additional hunt M-4 (Horse Lake Muzzleloading Rifle Buck Hunt) shall open on the fourth Saturday in October and extend for nine consecutive days.
- b. Bag and Possession Limit: One buck, forked horn (see subsection 351(a), Title 14, CCR) or better, per tag.
- c. Number of Tags: 5
- d. Special Conditions: Only muzzleloading rifles as specified in Section 353, Title 14, CCR, may be used.
- e. Legal boundary description of the project area:

That portion of Lassen County within the area described as X-5a (see subsection 360(b)(6)(A)).

Deer Herd: East Lassen

80. M-5 Hunt

- a. Season: The season for additional hunt M-5 (East Lassen Muzzleloading Rifle Buck Hunt) shall open on the fourth Saturday in October and extend for nine consecutive days.
- b. Bag and Possession Limit: One buck, forked horn (see subsection 351(a), Title 14, CCR) or better, per tag.
- c. Number of Tags: 15
- d. Special Conditions: Only muzzleloading rifles as specified in Section 353, Title 14, CCR, may be used.
- e. Legal boundary description of the project area:

That portion of Lassen County within the area described as Zone X-5b (see subsection 360(b)(7)(A).

Deer Herd: East Lassen

81. M-6 Hunt

- a. Season: The season for additional hunt M-6 (San Diego Muzzleloading Rifle Either-Sex Deer Hunt) shall open on the third Saturday in December and extend through December 31.
- b. Bag and Possession Limit: One either-sex deer (see subsection 351(c), Title 14, CCR) per tag.
- c. Number of Tags: 80
- d. Special Conditions: Only muzzleloading rifles as specified in Section 353, Title 14, CCR, may be used.
- e. Legal boundary description of the project area:

That portion of San Diego County within Zone D-16 (see subsection 360(a)(15)(A)).

Deer Herd: San Diego

82. M-7 Hunt

- a. Season: The season for additional hunt M-7 (Ventura Muzzleloading Rifle Either-Sex Deer Hunt) shall open on the last Saturday in November and extend for 16 consecutive days.
- b. Bag and Possession Limit: One either-sex deer (see subsection 351(c), Title 14, CCR) per tag.
- c. Number of Tags: 150
- d. Special Conditions: Only muzzleloading rifles as specified in Section 353, Title 14, CCR, may be used.
- e. Legal boundary description of the project area:

All of Ventura County.

Deer Herd: Santa Barbara

83. M-8 Hunt

- a. Season: The season for additional hunt M-8 (Bass Hill Muzzleloading Rifle Buck Deer Hunt) shall open on the fourth Saturday in October and extend for nine consecutive days.
- b. Bag and Possession Limit: One buck, forked horn (see subsection 351(a), Title 14, CCR) or better, per tag.
- c. Number of Tags: 20

- d. Special Conditions: Only muzzleloading rifles as specified in Section 353, Title 14, CCR, may be used.
- e. Legal boundary description of the project area:

That portion of Lassen County within the area described as Zone X-6a (see subsection 360(b)(8)(A)).

Deer Herd: Doyle

84. M-9 Hunt

- a. Season: The season for additional hunt M-9 (Devil's Garden Muzzleloading Rifle Buck Hunt) shall open on the fourth Saturday in October and extend for 16 consecutive days.
- b. Bag and Possession Limit: One buck, forked horn (see subsection 351(a), Title 14, CCR) or better, per tag.
- c. Number of Tags: 15
- d. Special Conditions: Only muzzleloading rifles as specified in Section 353 may be used.
- e. Legal boundary description of the project area:

That portion of Modoc County within a line beginning at the intersection of the Malin Road (Modoc County 114) and the California/Oregon state line; east along the state line to the Crowder Flat Road; south along the Crowder Flat Road to the Blue Mountain Road (Modoc County 136); west on the Blue Mountain Road to the Blue Mountain-Moitz Butte-Ambrose Road; south on the Blue Mountain-Mowitz Butte-Ambrose Road to Highway 139; north on Highway 139 to the Malin Road; north on the Malin Road to the point of beginning.

Deer Herd: Devil's Garden/Interstate

85 M-11 Hunt

- a. Season: The season for additional hunt M-11 (Northwestern California Muzzleloading Rifle Buck Hunt) shall open on the second Saturday in November and extend for 16 consecutive days.
- b. Bag and Possession Limit: One buck, forked horn (see subsection 351(a), Title 14, CCR) or better, per tag.
- c. Number of Tags: 20
- d. Special Conditions: Only muzzleloading rifles as specified in Section 353 may be used.
- e. Legal boundary description of the project area:

Those portions of Del Norte, Glenn, Humboldt, Lake, Mendocino, Siskiyou, and Trinity counties within the area described as Zone B-1 (see subsection 360(a)(2)(A)1).

Deer Herd: Mendocino, Clear Lake, Mad River, Redwood Creek, Ruth, Smith River

86. MA-1 Hunt

- a. Season: The season for additional hunt MA-1 (San Luis Obispo Muzzleloading Rifle/Archery Either-Sex Deer Hunt) shall open the last Saturday in November and extend for 16 consecutive days.
- b. Bag and Possession Limit: One either-sex deer (see subsection 351(c), Title 14, CCR) per tag.
- c. Number of Tags: 150
- d. Special Conditions: Only archery equipment as specified in Section 354 or muzzleloading rifles as specified in Section 353 may be used.
- e. Legal boundary description of the project area:

That portion of San Luis Obispo County lying within the Los Padres National Forest.

Deer Herds: Adelaida, Pozo

87. MA-3 Hunt

- a. Season: The season for additional hunt MA-3 (Santa Barbara Muzzleloading Rifle/Archery Buck Hunt) shall open on the last Saturday in November and extend for 16 consecutive days.
- b. Bag and Possession Limit: One buck, forked horn (see subsection 351(a), Title 14, CCR) or better, per tag.
- c. Number of Tags: 150
- d. Special Conditions: Only muzzleloading rifles as specified in Section 353 and archery equipment as specified in Section354 may be used.
- e. Legal boundary description of the project area:

All of Santa Barbara County.

Deer Herd: Santa Barbara

88. J-1 Hunt

a. Season: The season for additional hunt J-1 (Lake Sonoma Junior Either-sex Deer Hunt) shall open on the first Saturday in November and extend for two consecutive days.

- b. Bag and Possession Limit: One either-sex deer (see subsection 351(c), Title 14, CCR) per tag.
- c. Number of Tags: 25
- d. Special Conditions:
- 1. Only junior license holders shall apply (see subsection 708(a)(2)).
- 2. Tagholders shall be accompanied by an adult chaperon 18 years of age or older while hunting.
- 3. Tagholders shall attend an orientation meeting the day before the opening day of the season.
- 4. The use of dogs is prohibited.
- 5. Boats are required for all areas west of Cherry Creek (some 2/3 of the hunt area). Only cartop boats are allowed to launch from the Yorty Creek access.
- e. Legal boundary description of the project area:

That portion of Sonoma County within the boundaries of the Lake Sonoma Area, U.S. Army Corps of Engineers (COE) property described as follows: Beginning at the intersection of Hot Springs Road and the COE boundary; east and south along the boundary line to the intersection with Brush Creek; west along the north bank of Brush Creek (shoreline) to the Dry Creek arm of Lake Sonoma; south along the shoreline of the Dry Creek arm to Smittle Creek; north along the COE property line to Dry Creek; east along the COE boundary across Cherry Creek, Skunk Creek, and Yorty Creek to the point of beginning.

Deer Herd: Santa Rosa

89. J-3 Hunt

- a. Season: The season for additional hunt J-3 (Tehama Wildlife Area Junior Buck Hunt) shall begin on the last Saturday in November and extend for two consecutive days.
- b. Bag and Possession Limit: One buck, forked horn (see subsection 351(a), Title 14, CCR) or better, per tag.
- c. Number of Tags: 15
- d. Special Conditions:
- 1. Only junior license holders shall apply (see subsection 708(a)(2)).
- 2. Tagholders shall be accompanied by an adult chaperon 18 years of age or older while hunting.
- 3. Tagholders shall attend an orientation meeting the day before the opening day of the season.
- e. Legal boundary description of the project area:

That portion of Tehama County within the boundaries of the Tehama Wildlife Area.

Deer Herd: Tehama

90. J-4 Hunt

- a. Season: The season for additional hunt J-4 (Shasta-Trinity Junior Buck Hunt) shall open on the fourth Saturday in November and extend for nine consecutive days.
- b. Bag and Possession Limit: One buck, forked horn (see subsection 351(a), Title 14, CCR) or better, per tag.
- c. Number of Tags: 15
- d. Special Conditions:
- 1. Only junior license holders shall apply (see subsection 708(a)(2)).
- 2. Tagholders shall be accompanied by an adult chaperon 18 years of age or older while hunting.
- e. Legal boundary description of the project area:

In those portions of Shasta and Trinity counties beginning at the junction of Highway 3 and Highway 299 in Weaverville; north on Highway 3 to the East Side Road at the north end of Trinity Lake; east on the East Side Road to Dog Creek Road; east on Dog Creek Road to Interstate 5 at Vollmers; south on Interstate 5 to Shasta Lake; south along the west shore of Shasta Lake to Shasta Dam; south along Shasta Dam along the Sacramento River to Keswick Dam Road; west on Keswick Dam Road to Rock Creek Road; south on Rock Creek Road to Highway 299; west on Highway 299 to the point of beginning.

Deer Herd: Weaverville

91. J-7 Hunt

- a. Season: The season for additional hunt J-7 (Carson River Junior Either-Sex Deer Hunt) shall open on the first Saturday following the closure of the X-8 general season (see subsection 360(b)(12)(B), Title 14, CCR) and extend for nine consecutive days.
- b. Bag and Possession Limit: One either-sex deer (see subsection 351(c), Title 14, CCR) per tag.
- c. Number of Tags: 15
- d. Special Conditions:
- 1. Only junior license holders shall apply (see subsection 708(a)(2)).
- 2. Tagholders shall be accompanied by an adult chaperon 18 years of age or older while hunting.
- e. Legal boundary description of the project area:

That portion of Alpine County within the area described as Zone X-8 (see subsection 360(b)(12)(A)).

Deer Herd: Carson River

92. J-8 Hunt

- a. Season: The season for additional hunt J-8 (Daugherty Hill Wildlife Area Junior Either-Sex Deer Hunt) shall open on the first Saturday in December and extend through December 31.
- b. Bag and Possession Limit: One either-sex deer (see subsection 351(c), Title 14, CCR) per tag.
- c. Number of Tags: 15
- d. Special Conditions:
- 1. Only junior license holders shall apply (see subsection 708(a)(2)).
- 2. Tagholders shall be accompanied by an adult chaperon 18 years of age or older while hunting.
- 3. Tag holders shall attend an orientation meeting the day before the opening day of the season.
- e. Legal boundary description of the project area:

That portion of Yuba County within the exterior boundaries of the Daugherty Hill Wildlife Area (as defined in Section 550, Title 14, CCR).

Deer Herd: Mooretown

93. J-9 Hunt

- a. Season: The season for additional hunt J-9 (Little Dry Creek Junior Shotgun Either-Sex Deer Hunt) shall open on the third Saturday in September and extending for 9 consecutive days.
- b. Bag and Possession Limit: One either-sex deer (see subsection 351(c), Title 14, CCR) per tag.
- c. Number of Tags: 5
- d. Special Conditions:
- 1. Only junior license holders shall apply (see subsection 708(a)(2)).
- 2. Tagholders shall be accompanied by an adult chaperon 18 years of age or older while hunting.
- 3. Tag holders shall attend an orientation meeting the day before the opening day of the season.
- 4. Only shotguns and ammunition as specified in Section 353 may be used.
- e. Legal boundary description of the project area:

That portion of Butte County within the exterior boundaries of the Little Dry Creek Unit Upper Butt Basin Wildlife Area (as defined in Section 550, Title 14, CCR).

Deer Herd: Mother Lode

94. J-10 Hunt

- a. Season: The season for additional hunt J-10 (Fort Hunter Liggett Junior Either-Sex Deer Hunt) shall be open Saturdays, Sundays, and the Columbus Day holiday only beginning the first Saturday in October and extend for two consecutive weekends, except if rescheduled by the Commanding Officer with Department concurrence between the season opener and December 31.
- b. Bag and Possession Limit: One either-sex deer (see subsection 351(c), Title 14, CCR) per tag.
- c. Number of Tags: 60 (10 military and 50 general public)
- d. Special Conditions:
- 1. Only junior license holders shall apply (see subsection 708(a)(2)).
- 2. Tagholders shall be accompanied by an adult chaperon 18 years of age or older while hunting.
- 3. Tagholders shall attend an orientation meeting the day before the opening day of the season.
- 4. In the event the Commanding Officer cancels the hunt, J-10 tagholders will only have the option of exchanging the unused tag for any remaining deer tag or receiving a refund
- e. Legal boundary description of the project area:

That portion of Monterey County lying within the exterior boundaries of the Fort Hunter Liggett Military Reservation, except as restricted by the Commanding Officer.

Deer Herd: Santa Lucia

95. J-11 Hunt

- a. Season: The season for additional hunt J-11 (San Bernardino Junior Either-Sex Deer Hunt) shall open on the third Saturday in November and extend for 9 consecutive days.
- b. Bag and Possession Limit: One either-sex deer (see subsection 351(c), Title 14, CCR) per tag.
- c. Number of Tags: 40
- d. Special Conditions:
- 1. Only junior license holders shall apply (see subsection 708(a)(2)).
- 2. Tagholders shall be accompanied by an adult chaperon 18 years of age or older while hunting.
- e. Legal boundary description of the project area:

In those portions of D-14 (as described in subsection 360(a)(13)(A)) within San Bernardino County.

Deer Herd: San Bernardino Mountains

96. J-12 Hunt

- a. Season: The season for additional hunt J-12 (Round Valley Junior Buck Hunt) shall open on the first Saturday in December and extend for 16 consecutive days.
- b. Bag and Possession Limit: One buck, forked horn (see subsection 351(a), Title 14, CCR) or better, per tag.
- c. Number of Tags: 10
- d. Special Conditions:
- 1. Only junior license holders shall apply (see subsection 708(a)(2)).
- 2. Tagholders shall be accompanied by an adult chaperon 18 years of age or older while hunting.
- e. Legal boundary description of the project area:

In that portion of Inyo and Mono counties within a line beginning at the intersection of U.S. Highway 395 and California Highway 168; west and south along Highway 168 to the North Lake Road turnoff; west along the North Lake Road and the Piute Pass Trail to the Inyo-Fresno county line; north along the Inyo-Fresno county line to the Mono-Fresno county line; north along the Mono-Fresno and Mono-Madera county lines to the junction of the Mono-Madera county line and California Highway 203 at Minaret Summit; southeast along Highway 203 to its junction with Highway 395; south along Highway 395 to the point of beginning.

Deer Herd: Buttermilk, Sherwin Grade

97. J-13 Hunt

- a. Season: The season for additional hunt J-13 (Los Angeles Junior Either-Sex Deer Hunt) shall open on the third Saturday in November and extend for 9 consecutive days.
- b. Bag and Possession Limit: One either-sex deer (see subsection 351(c), Title 14, CCR) per tag.
- c. Number of Tags: 40
- d. Special Conditions:
- 1. Only junior license holders shall apply (see subsection 708(a)(2)).
- 2. Tagholders shall be accompanied by an adult chaperon 18 years of age or older while hunting.
- e. Legal boundary description of the project area:

In that portion of Los Angeles County within Zone D-11 (see subsection 360(a)(10)(A)).

Deer Herd: Los Angeles

98. J-14 Hunt

- a. Season: The season for additional hunt J-14 (Riverside Junior Either-Sex Deer Hunt) shall open on the third Saturday in November and extend for 9 consecutive days.
- b. Bag and Possession Limit: One either-sex deer (see subsection 351(c), Title 14, CCR) per tag.
- c. Number of Tags: 30
- d. Special Conditions:
- 1. Only junior license holders shall apply (see subsection 708(a)(2)).
- 2. Tagholders shall be accompanied by an adult chaperon 18 years of age or older while hunting.
- e. Legal boundary description of the project area:

In that portion of Riverside County within Zone D-19 (see subsection 360(a)(17)(A)).

Deer Herd: San Jacinto/Santa Rosa Mountains

99. J-15 Hunt

- a. Season: The season for additional hunt J-15 (Anderson Flat Junior Buck Hunt) shall open on the fourth Saturday in November and extend for 9 consecutive days.
- b. Bag and Possession Limit: One buck, forked horn (see subsection 351(a), Title 14, CCR) or better, per tag.
- c. Number of Tags: 10
- d. Special Conditions:
- 1. Only junior license holders shall apply (see subsection 708(a)(2)).
- 2. Tagholders shall be accompanied by an adult chaperon 18 years of age or older while hunting.
- e. Legal boundary description of the project area:

In that portion of hunt Zone D-6 in Mariposa and Tuolumne counties lying within a line beginning at the intersection of Highway 140 and Bull Creek Road at Briceburg; north on Bull Creek Road (U.S. Forest Service Road 2S05) to Greeley Hill Road; west on Greeley Hill Road to Smith Station Road (County Route J20); north on Smith Station Road to Highway 120 (near Burch Meadow); east on Highway 120 to the Yosemite National Park Boundary (near Big Oak-Flat Ranger Station); southeast along the Yosemite National Park Boundary to Highway 140; west on Highway 140 to the Yosemite National Park Boundary; northwest along the Yosemite National Park Boundary to Highway 140 (at Redbud Campground); west on Highway 140 to the point of beginning.

Deer Herds: Stanislaus, Tuolumne, Yosemite

100. J-16 Hunt

- a. Season: The season for additional hunt J-16 (Bucks Mountain-Blue Canyon Junior Either-Sex Deer Hunt) shall be concurrent with the zone D-3 general season as defined in subsection 360(a)(4)(B).
- b. Bag and Possession Limit: One either-sex deer (see subsection 351(c)) per tag.
- c. Number of Tags: 75
- d. Special Conditions:
- 1. Only junior license holders shall apply (see subsection 708(a)(2)).
- 2. Tagholders shall be accompanied by an adult chaperon 18 years of age or older while hunting.
- e. Legal boundary description of the project area:

Excluding Glenn County, in those portions of Butte, Colusa, Nevada, Placer, Plumas, Sierra, Sutter and Yuba Counties within the area described as zone D-3 (see subsection 360(a)(4)(A)1).

Deer Herds: Blue Canyon, Bucks Mountain/Mooretown, Downieville/Nevada City, Mother Lode

101. J-17 Hunt

- a. Season: The season for additional hunt J-17 (Zone D-4 Junior Either-Sex Deer Hunt) shall be concurrent with the zone D-4 general season as defined in subsection 360(a)(4)(B).
- b. Bag and Possession Limit: One either-sex deer (see subsection 351(c)) per tag.
- c. Number of Tags: 25.
- d. Special Conditions:
- 1. Only junior license holders shall apply (see subsection 708(a)(2)).
- 2. Tagholders shall be accompanied by an adult chaperon 18 years of age or older while hunting.
- e. Legal boundary description of the project area:

In those portions of Colusa, Nevada, Placer, Sacramento, Sutter, Yolo and Yuba Counties within the area described as zone D-4 (see subsection 360(a)(4)(A)2).

Deer Herds: Blue Canyon, Mother Lode, Nevada City

102. J-18 Hunt

- a. Season: The season for additional hunt J-18 (Pacific-Railroad Flat Junior Either-Sex Deer Hunt) shall be concurrent with the zone D-5 general season as defined in subsection 360(a)(4)(B).
- b. Bag and Possession Limit: One either-sex deer (see subsection 351(c)) per tag.
- c. Number of Tags: 75.
- d. Special Conditions:
- 1. Only junior license holders shall apply (see subsection 708(a)(2)).
- 2. Tagholders shall be accompanied by an adult chaperon 18 years of age or older while hunting.
- e. Legal boundary description of the project area:

Excluding Tuolumne County, in those portions of Alpine, Amador, Calaveras, El Dorado, Placer, Sacramento, San Joaquin, and Stanislaus counties within the area described as zone D-5 (see subsection 360(a)(4)(A)3).

Deer Herds: Carson River, Grizzly Flat, Mother Lode, Pacific, Railroad Flat, Salt Springs

103. J-19 Hunt

- a. Season: The season for additional hunt J-19 (Zone X-7a Junior Either-Sex Deer Hunt) shall be concurrent with the zone X-7a general season as defined in subsection 360(b)(10)(B).
- b. Bag and Possession Limit: One either-sex deer (see subsection 351(c)) per tag.
- c. Number of Tags: 25
- d. Special Conditions:
- 1. Only junior license holders shall apply (see subsection 708(a)(2)).
- 2. Tagholders shall be accompanied by an adult chaperon 18 years of age or older while hunting.
- e. Legal boundary description of the project area:

In those portions of Lassen, Nevada, Plumas and Sierra Counties within the area described as zone X-7a (see subsection 360(b)(10)(A)).

Deer Herds: Loyalton/Truckee

104. J-20 Hunt

- a. Season: The season for additional hunt J-20 (Zone X-7b Junior Either-Sex Deer Hunt) shall be concurrent with the zone X-7b general season as described in subsection 360(b)(11)(B).
- b. Bag and Possession Limit: One either-sex deer (see subsection 351(c)) per tag.
- c. Number of Tags: 20.
- d. Special Conditions:

- 1. Only junior license holders shall apply (see subsection 708(a)(2)).
- 2. Tagholders shall be accompanied by an adult chaperon 18 years of age or older while hunting.
- e. Legal boundary description of the project area:

In those portions of Nevada, Placer and Sierra Counties within the area described as zone X-7b (see subsection 360(b)(11)(A)).

Deer Herds: Loyalton/Truckee

105. J-21 Hunt

- a. Season: The season for additional hunt J-21 (East Tehama Junior Either-Sex Deer Hunt) shall open on the third Saturday in September and extend for 44 consecutive days.
- b. Bag and Possession Limit: One either-sex deer (see subsection 351(c)) per tag.
- c. Number of Tags: 50
- d. Special Conditions:
- 1. Only junior license holders shall apply (see subsection 708(a)(2)).
- 2. Tagholders shall be accompanied by an adult chaperon 18 years of age or older while hunting.
- e. Legal boundary description of the project area:

In that portion of Tehama County within the area described as zone C-4 (see subsection 360(a)(3)(A)4.).

Deer Herds: East Tehama

FUND-RAISING HUNTS

106. Golden Opportunity Fund-raising Tag

- a. Season: Golden Opportunity tags shall be valid beginning on the second Saturday in July and extend through December 31.
- b. Bag and Possession Limit: One buck, forked horn (see subsection 351(a), Title 14, CCR) or better, per tag.
- c. Number of Tags: 5
- d. Special Conditions:
- 1. The holder of a Golden Opportunity tag may take deer using all methods authorized as described in sections 353 and 354, Title 14, CCR.
- 2. Fund-raising license tagholders who receive a deer tag pursuant to Section 708(a)(2), Title 14, CCR, shall be allowed to exchange that tag under the provisions of subsection 708(a)(2)(F), Title 14, CCR. Tagholders shall not be entitled to obtain more than two (2) deer tags as described in subsection 708(a)(2), Title 14, CCR.

- 3. Tagholders shall report to the Regional Patrol Chief at the appropriate Department of Fish and Game Regional Headquarters prior to hunting to inform law enforcement officials of the time and area they intend to hunt.
- e. Legal boundary description of the project area:

Golden Opportunity tags shall be valid statewide on lands legally open for deer hunting.

107. Open Zone Fund-raising Tag

- a. Season: Open Zone tags shall be valid during the authorized seasons described for the general deer zones, additional deer hunts and area-specific archery hunts in subsections 360(a), (b), (c) and subsections 361(a) and (b), Title 14, CCR.
- b. Bag and Possession Limit: One buck, forked horn (see subsection 351(a), Title 14, CCR) or better, per tag.
- c. Number of Tags: 5
- d. Special Conditions:
- 1. The holder of an Open Zone tag shall meet any special conditions and take deer using the method of take authorized for the general deer zone, additional deer hunt, or area-specific archery hunt as described in subsections 360(a), (b), (c) and subsections 361(a) and (b), Title 14, CCR.
- 2. Fund-raising license tagholders who receive a deer tag pursuant to Section 708(a)(2), Title 14, CCR, shall be allowed to exchange that tag under the provisions of Section 708(a)(2)(F), Title 14, CCR. Tagholders shall not be entitled to obtain more than two (2) deer tags as described in subsection 708(a)(2), Title 14, CCR.
- 3. Tagholders shall report to the Regional Patrol Chief at the appropriate Department of Fish and Game Regional Headquarters prior to hunting to inform law enforcement officials of the time and area they intend to hunt.
- e. Legal boundary description of the project area:

Open Zone tags shall be valid in the general deer zones, additional deer hunts, and area-specific archery hunts as described in subsections 360(a), (b), (c) and subsections 361(a) and (b), Title 14, CCR.

108. Cooperative Deer Hunting Area hunts (Section 554, Title 14, CCR).

In 2006, a total of 182 tags were issued through the Section 554 - Cooperative Deer Hunting Area Program.

- a. Season: Section 554 Cooperative Deer Hunting Area seasons correspond to the general season for the X zone in which they are issued.
- b. Bag and Possession Limit: One buck, forked horn (see subsection 351(a), Title 14, CCR) or better per tag.
- c. Number of Tags: Buck Tags: 0-1,000
- d. Special Conditions:
- 1. Section 554 Cooperative Deer Hunting Area may consist of private land under the control of one or more owners, at least 640 acres in size, within, or adjacent to 5,000

acres of critical deer habitat in deer quota zones (see Section 360) which require public drawing for the distribution of deer tags (see Section 708).

- 2. Applicants for Section 554 Cooperative Deer Hunting Area permits shall be the owner of said land.
- 3. No individual may submit more than one Section 554 Cooperative Deer Hunting Area application or deer tag application per deer season, nor may there be more than two cooperative deer hunting area applicants for a given parcel of land.
- 4. To obtain a Section 554 Cooperative Deer Hunting Area deer tag, applicants must submit a 2007 First Deer Tag Application for exchange with their area application.
- 5. Deer tags issued pursuant to a Section 554 Cooperative Deer Hunting Area permit are valid only during the season for the deer zone specified and may only be used on private lands specified in the landowner's application.
- e. Legal boundary description of the project area:

Private lands, properly posted, as identified within the approved Section 554 - Cooperative Deer Hunting Area application.

109. Private Lands Wildlife Habitat Enhancement and Management (PLM) Area Program hunts (Section 601, Title 14, CCR).

In 2006, 90 PLMs encompassing 895,640 acres statewide were licensed in the program. Seventy-five of these areas included deer hunting as part of their management program.

- a. Season: PLM seasons vary depending upon the location of the area, the number of deer to be harvested, and the length of time the area has been in the program (no variation from the general season for the zone in which the PLM is located is permitted during a PLM's initial year).
- b. Bag and Possession Limit: One buck, forked horn (see subsection 351(a), Title 14, CCR) or better, or one antlerless deer (see subsection 351(b), Title 14, CCR) per tag. Buck, antlerless, and either-sex deer tags are options for PLM areas.
- c. Number of Tags: Buck Tags: 100-1,200

Antlerless Tags: 100-1,200 Either-Sex Tags: 100-1,200

- d. Special Conditions:
- 1. In order to purchase a PLM tag, hunters must exchange a valid 2007 California deer tag application, or a valid, unfilled 2007 California deer tag with the PLM area they wish to hunt.
- 2. No person shall take more than one buck deer in the X zones, as defined in subsection 360(b).
- e. Legal boundary description of the project areas:

Private lands, properly posted, as identified within the individual PLM management plans.

Policy Considerations

The Legislature formulates laws and policies regulating the management of fish and wildlife in California. The general wildlife conservation policy of the State is to encourage the conservation and maintenance of wildlife resources under the jurisdiction and influence of the State (Section 1801, Fish and Game Code). The policy includes several objectives, as follows:

- 1. To provide for the beneficial use and enjoyment of wildlife by all citizens of the State;
- 2. To perpetuate all species of wildlife for their intrinsic and ecological values, as well as for their direct benefits to man;
- 3. To provide for aesthetic, educational, and non-appropriative uses of the various wildlife species;
- 4. To maintain diversified recreational uses of wildlife, including hunting, as proper uses of certain designated species of wildlife, subject to regulations consistent with the maintenance of healthy, viable wildlife resources, the public safety, and a quality outdoor experience;
- 5. To provide for economic contributions to the citizens of the State through the recognition that wildlife is a renewable resource of the land by which economic return can accrue to the citizens of the State, individually and collectively, through regulated management. Such management shall be consistent with the maintenance of healthy and thriving wildlife resources and the public ownership status of the wildlife resource;
- 6. To alleviate economic losses or public health and safety problems caused by wildlife; and
- 7. To maintain sufficient populations of all species of wildlife and the habitat necessary to achieve the above-stated objectives.

The Legislature has delegated authority to regulate the take and possession of wildlife to the commission, whose members are appointed by the Governor. With respect to deer, the Legislature has established the State's policy regarding hunting in Sections 450 - 460 of the Fish and Game Code, which provides that the department shall recommend to the commission those deer herd units to be placed under a general deer hunting season; include the number, if any, of antlerless deer that should be taken in deer herd units; and recommend the establishment of any hunter-restricted quota units, if needed. Additionally, Section 4334 of the Fish and Game Code specifies that the Department shall authorize not more than 10 deer tags for the purpose of raising funds for programs and projects to benefit deer. These fund-raising tags are not subject to the fees prescribed by Section 4332. All funds derived from the sale of these tags are appropriated to the department to be used for the Deer Herd Management Plan Implementation Program.

Potential for Significant Effects

Table 2 describes the modifications from the 2006 deer hunting regulations the Department is proposing to incorporate in the 2007 deer hunting regulations. One (1) new hunt and modifications to three (3) existing hunts are proposed. Modifications from the 2006 deer hunting season consist of 175 additional tags and an additional twenty-three hunt days.

Table 2 – Current Regulations and Proposed Modifications

Zone/Hunt	Current 2006 Tag Quota	Current 2006 Season	Proposed 2007 Tag Quota	Proposed 2007 Season	Proposed Change In Tag Quota	Proposed Change In Season Length
G-8 (Fort Hunter Liggett Antlerless Deer Hunt)	10 Military 10 Public	Two Weekends and 1 Holiday (5 Hunt Days)	10 Military 10 Public	Five Consecutive Hunt Days	No Change	No Change
G-10 (Camp Pendleton Either-sex Deer Hunt)	300 Military Only	Weekends & holidays beginning 3 rd Saturday in Sept. through Thanksgiving Day weekend	400 Military Only	Weekends & holidays beginning 1 st Saturday in Sept through 1 st weekend in Dec	100 Tag Increase	Seven (7) Additional Hunt Days (Three Additional Weekends, Holidays)
J-10 (Fort Hunter Liggett Either-Sex Deer Hunt)	10 Military 50 Public	Two Weekends and 1 Holiday (5 Hunt Days)	10 Military 75 Public	Two weekends, 1 Holiday & Thurs/Fri preceding weekend #1 (7 Hunt Days)	25 Public Tag Increase	Two (2) Additional Hunt Days
A-33 (Fort Hunter Liggett Late Season Archery Either-Sex Deer Hunt	N/A (New Hunt Proposal)	N/A	25 Military 25 Public	Weekends & Holidays beginning 1 st Sat. in Oct. through Veteran's Day Holiday	25 Military, 25 Public Tag Increase	Fourteen (14) Additional Hunt Days

Table 3 describes the impacts these modifications will have on the twenty-one (21) factors examined in each of the prior sixteen (16) environmental documents (1989 through 2004 – Department files) certified by the Fish and Game Commission regarding deer hunting. The modifications proposed are to increase hunter opportunity on the military installations specified, and the tag quota's and season (timing and length) have been established to have no effect on the State's deer population.

Table 3 – Impacts of Proposed Regulation Modification

(n		NEW OR MODIFIED DEER HUNTS					
EFFECTS	FACTORS ANALYZED	G-8 (Fort Hunter Liggett Antlerless Deer Hunt)	G-10 (Camp Pendleton Either-Sex Deer Hunt)	J-10 (Fort Hunter Liggett Antlerless Deer Hunt)	A-33 (Fort Hunter Liggett Late Season Archery Either- Sex Deer Hunt)		
EFFECTS OF	Hunting on Individual Deer Herds or Groups of Herds	Not Significant	Not Significant	Not Significant	Not Significant		
	Hunting on Condition and Sex Ratios of Deer	Not Significant	Not Significant	Not Significant	Not Significant		
	Hunting on Genetics of California Deer	Not Significant	Not Significant	Not Significant	Not Significant		
	Hunting on Social Structure of California Deer	Not Significant	Not Significant	Not Significant	Not Significant		
	Hunting on Natural Mortality	Not Significant	Not Significant	Not Significant	Not Significant		
	Off-Highway Vehicles and other Human Disturbance	Not Significant	Not Significant	Not Significant	Not Significant		
	The use of Dogs	Not Significant	Not Significant	Not Significant	Not Significant		
	Cooperative Deer Hunt Area Program (Section 554)	Not Significant	Not Significant	Not Significant	Not Significant		
	Private Lands Wildlife Habitat Enhancement and Management Area Program (PLM; Section 601)	Not Significant	Not Significant	Not Significant	Not Significant		
	Depredation Take	Not Significant	Not Significant	Not Significant	Not Significant		
	Changes in Hunting Regulations by Adjoining States	Not Significant	Not Significant	Not Significant	Not Significant		
	Cumulative Impacts	Not Significant	Not Significant	Not Significant	Not Significant		
EFFECTS ON	Predators and Scavengers	Not Significant	Not Significant	Not Significant	Not Significant		
	Listed Species	Not Significant	Not Significant	Not Significant	Not Significant		
	Other Recreational Opportunities	Not Significant	Not Significant	Not Significant	Not Significant		
	Economics	Not Significant	Not Significant	Not Significant	Not Significant		
	Public Safety	Not Significant	Not Significant	Not Significant	Not Significant		
	Welfare of the Individual Animal	Not Significant	Not Significant	Not Significant	Not Significant		
CUMULATIVE IMPACTS	Growth Inducing Impacts of Proposed Action	Not Significant	Not Significant	Not Significant	Not Significant		
	Short-term uses and Long-term Productivity	Not Significant	Not Significant	Not Significant	Not Significant		
	Significant Irreversible Environmental Changes	Not Significant	Not Significant	Not Significant	Not Significant		

Sport hunting is a controversial issue. A segment of the public has contended that the loss of a single animal by hunting is a significant impact by virtue of the mortality of the individual. Because the activity of hunting deer will result in the death of individual animals, specific safeguards are included in the proposed action. These safeguards include limited quotas, specified seasons, bag and possession limits, authorized lethal methods, and herd monitoring, which should result in removing deer at a level that is consistent with individual herd performance. Therefore, the proposed actions have been designed to avoid significant adverse effects on the environment.

The removal of individual animals through hunting, together with other natural mortality, from any of the deer herds, should not significantly reduce herd size over the annual cycle. The proposed action is expected to result in maintaining the herd ratio objectives around the approved management plan objectives. The production and survival of young animals within each herd should replace the animals removed by hunting. Therefore, the proposed action of harvesting deer by hunting should not have a significant adverse impact on either local populations or the statewide population of deer beyond the annual cycle.

CHAPTER 3 - ALTERNATIVES

No Project

Other than annual tag quota modifications proposed in response to herd productivity, implementation of the No Project alternative would result in no change from the 2006 deer hunting regulations described in the "Existing Condition" section of Chapter 2.

Alternative 2 - High Kill

Alternative 2 represents management options (elements) within a particular hunt zone that will achieve a high kill (HK) from the herd(s). HK refers to a harvest strategy that maximizes the number of animals that can be harvested from a population, commensurate with the goals and objectives stated in the herd plans, for at least the next year. A potential problem with a HK management strategy is the risk of overharvesting. If, under a HK program, an overharvest occurred, more conservative management strategies would have to be implemented the following year to correct the situation.

Appendix 2 contains specific zone and hunt HK alternatives; Appendix 3 contains results of the population modeling analysis for the HK alternative.

Alternative 3 - Low Kill

Alternative 3 represents management options (elements) within a particular hunt zone that will produce a relatively small harvest. This low kill (LK) is a harvest strategy that provides hunting opportunities at reduced levels from those proposed under either HK or desired kill (DK) strategies.

Appendix 2 contains specific zone and hunt LK alternatives; Appendix 3 contains results of the population modeling analysis for the LK alternative.

CHAPTER 4 – RESPONSES TO COMMENTS REGARDING THE PROPOSED PROJECT

In accordance with CEQA, public input and agency consultation were encouraged during the environmental review process. A Notice of Preparation was provided to the State Clearinghouse, land management agencies having a key role in deer management, and all individuals and organizations which expressed an interest in deer management. No comments were received as a result of the Notice of Preparation circulation.

The Department prepared a draft environmental document (DED) regarding deer hunting (sections 360, 361, 554, and 601, Title 14, CCR). The DED was made available for public review on February 3, 2007. It was mailed to 57 libraries as well as 20 individuals and organizations who expressed interest in this issue. Additionally, notice of availability of the DED for public review was provided to the State Clearinghouse, which provided notice of availability to interested organizations, including all county governments in California. The DED was also made available on the Department's website, and in the Department's regional and satellite offices. During the 45-day notice period the draft environmental document was available for public review and one e-mail comment was received regarding the document.

The draft environmental document examined a variety of alternatives. The proposed project was recommended by the Department because it provided the public with the widest range of recreational opportunities related to deer populations, either statewide or locally. Every effort was made to avoid a biased analysis of issues. In general, the Department attempted to make the draft environmental document understandable to the public and to objectively summarize a large amount of technical information.

The following is the comment and the Department's response.

Comment from Mr. David J. Valle

Comment: "Double the proposed tag range allocation for Hunt J16 from 10-75 tags to 20-150 tags in Alternative 1. And if spring census data for this zone is supportive, increase the tag allocation to the upper portion of this new range (100-150 tags issued)."

Response: The A, B, and D zone complexes are managed to maximize the hunter's opportunity to go hunting without any overall impact to the population size. This is accomplished by maintaining high tag quota's and adjusting them accordingly based on an index of hunter success, fall composition counts, and population trends. Population data which indicates an increase in any one year is not a trend and must be analyzed in conjunction with the other factors identified to justify any tag increases in these zones.

The harvest buffer is established to account for unpredictable mortality factors such as favorable hunting weather (early weather causes deer to be more susceptible to hunting loss) disease, accidental death (including road kill), and wounding/crippling loss. Although the harvest buffer on occasion may be utilized to account for higher than predicted mortality (due to hunting and/or the other factors identified above) it should not be relied upon for permanent increases in tag quotas. Reducing the harvest buffer increases the chances for over-shooting the population.

The Department agrees it is important to provide junior hunting opportunity. Juniors are currently able to receive tags to hunt the general season in all of these zones in addition to J16. Increasing the number of tags available for this hunt would cause decreases in bucks available to other general season hunters in opposition to the management strategy for this zone. The Department appreciates the Plumas Fish and Game Commissioners assurances that any approval necessary from the Plumas County Board of Supervisors will be received. However, since this is an either-sex hunt increasing the number of tags available to the level suggested will likely result in an increase in bucks taken that may lead to a reduction in general hunter opportunity.

E-MAIL RECEIVED FROM DAVID VALLE

From: David Valle

To: <wildlifestrategy@dfg.ca.gov>

Date: 3/6/2007 10:59:06 PM

Subject: Public Comment on Proposed Envir Doc for Deer Hunting

Date: March 6, 2007

To: California Department of Fish and Game, Wildlife Branch California Department of Fish and Game Commission

The following are my comments on the proposed Environmental Document for California Deer Hunting (Feb 3 2007):

1. Double the proposed tag range allocation for Hunt J16 from 10 - 75 tags to 20 - 150 tags in Alternative 1. And if spring census data for this zone is supportive, increase the tag allocation to the upper portion of this new range (100 - 150 tags issued).

Justification/Comments:

- a. Preseason population estimates (See Appendix 4-1) for 2007 are up by ~300 animals. Using the kill percentage from 2006 for J16 hunters of ~ 19% as a guide (Appendix 5), doubling the take will have an insignificant impact on the herd population, but offer a significant (100% opportunity improvement) increase in the participation of Junior Hunters in this zone.
- b. Referring to Appendix 3-12, there is a substantial Buffer Population of does and bucks to support an increased tag allocation.
- c. If approval of the county board of supervisors is required to increase tag allocation, I am confident as a member of the Plumas County Fish and Game Commission that such approval will be granted in Plumas County.

Please seriously consider my request to increase the tag allocation for Hunt J16. The more opportunity we offer the youth hunters, the more likely they will develop an affinity for wildlife and become the stewards that we desperately need for California wildlife.

Please confirm your receipt of my comments.

Respectfully,

David J. Valle Portola High School Teacher Plumas County Fish & Game Commissioner Portola, CA 96122

APPENDIX 1

REGULATORY LANGUAGE FOR PROPOSED PROJECT

Appendix 1 contains the proposed project regulatory language for Sections 360 and 361, Title 14, California Code of Regulations. Recommended changes are provided in strikeout/underline format and highlighted.

§ 360. Deer.

Except as otherwise provided in this Title 14, deer may be taken only as follows:

(a) A, B, C, and D Zone Hunts.

- (1) Zone A.
- (A) Area: Shall include all of Zone A-South Unit 110 and Zone A-North Unit 160 (see subsections 360(a)(1)(A)1. through 2.).
- 1. South Unit 110. In those portions of Alameda, Contra Costa, Fresno, Kern, Kings, Los Angeles, Monterey, San Benito, San Joaquin, San Luis Obispo, San Mateo, Santa Barbara, Santa Clara, Santa Cruz, Stanislaus and Ventura counties within a line beginning at the intersection of Highway 99 and the San Joaquin-Sacramento county line at Dry Creek; south on Highway 99 to Highway 166 in Kern County; west on Highway 166 to Highway 33; south on Highway 33 to Sespe Creek; east and south along Sespe Creek to Highway 126; east on Highway 126 to Interstate 5; south on Interstate 5 and 405 to Interstate 10; west on Interstate 10 to the Pacific Ocean; north on the Pacific Ocean coastline to the San Mateo-San Francisco county line; east on the San Mateo-San Francisco county line to the Alameda county line; north on the Alameda-San Francisco county line to the Contra Costa-San Francisco county line; northwest on Contra Costa-San Francisco county line to the Contra Costa-Marin county line; northeast on the Contra Costa-Marin county line to the Contra Costa-Solano county line in San Pablo Bay; east on the Contra Costa-Solano county line and the Sacramento River to the confluence of the San Joaquin River and Sacramento-Contra Costa county line; east on the Sacramento-Contra Costa county line and San Joaquin River to the confluence of the Mokelumne River and San Joaquin-Sacramento county line; northeast on the San Joaquin-Sacramento county line and Mokelumne River to the confluence of Dry Creek; east on the San Joaquin-Sacramento county line and Dry Creek to the point of beginning at Highway 99.
- 2. North Unit 160. In those portions of Colusa, Glenn, Lake, Marin, Mendocino, Napa, Sacramento, Solano, Sonoma and Yolo within a line beginning at the junction of the mouth of Hardy Creek (Mendocino County) and the Pacific Ocean; east along Hardy Creek to Highway 1; north along Highway 1 to Highway 101; south along Highway 101 to Commercial Avenue in the town of Willits; east on Commercial Avenue to the Hearst-Willits Road (County Road 306); north and east on the Hearst-Willits Road to the Main Eel River; southeast on the Main Eel River to Lake Pillsbury at Scott Dam; southeast along the west shore of Lake Pillsbury and the Rice Fork of the Eel River to Forest Service Road M-10; east on Forest Service Road M-10 to Forest Service Road 17N16; east on Forest Service Road 17N16 to Forest Service Road M-10; east on Forest Service Road M-10 to Letts Valley-Fouts Spring Road; east on the Letts Valley-Fouts Spring Road to the Elk Creek-Stonyford Road (County Road 306); north on the Elk Creek-Stonyford Road to the Glenn-Colusa county line; east along the Glenn-Colusa County line to Interstate 5: Interstate 5 south to Highway 99 in the City of Sacramento; Highway 99 south to the Sacramento/San Joaquin County line at Dry Creek, west along the Sacramento/San Joaquin County line and Dry Creek to the confluence with the Mokelumne River, southwest on the Sacramento/San Joaquin County line and Mokelumne River to the confluence with the San Joaquin River and Sacramento/Contra Costa County line, west on the Sacramento/Contra Costa County line and San Joaquin River to the confluence of the Sacramento River and Solano/Contra Costa County line, west on the Sacramento River and Solano/Contra Costa County line to the Marin County line in San Pablo Bay, southwest on the Marin/Contra Costa and Marin/San Francisco county lines to the North Peninsula shoreline near the Golden Gate Bridge, west on the shoreline to the Pacific Ocean coastline, northwest on the Pacific Ocean coastline to the point of beginning.
- (B) Season: The season in Zone A-South Unit 110 and Zone A-North Unit 160 shall open on the second Saturday in August and extend for 44 consecutive days.
 - (C) Bag and Possession Limit: One buck, forked horn (see subsection 351(a)) or better, per tag.
- (D) Number of Tags: 65,00030,000-65,000. Zone A tags are valid in Zone A-South Unit 110 and Zone A-North Unit 160.
 - (2) Zone B.
- (A) Area: Shall include all of Zones B-1, B-2, B-3, B-4, B-5 and B-6 (see subsections 360(a)(2)(A) 1-6).
 - 1. Zone B-1.

In the County of Del Norte and those portions of Glenn, Humboldt, Lake, Mendocino, Siskiyou and Trinity counties within a line: Beginning at the California-Oregon state line and the Pacific Ocean; east along the state line to the point where Cook-Green Pass Road (Forest Service Road 48N20) intersects the California-Oregon state line; south on the Cook-Green Pass Road to Highway 96 near Seiad Valley; west and south along Highway 96 to Highway 299 at Willow Creek; southeast along Highway 299 to the South Fork of the Trinity River; southeast along the South Fork of the Trinity River to the boundary of the Yolla Bolly-Middle Eel Wilderness Area: southwest along the boundary of the Yolla Bolly-Middle Eel Wilderness Area to the Four Corners Rock-Washington Rock Trail; south and east on the Four Corners Rock-Washington Rock Trail to the North Fork of Middle Fork Eel River; south on the North Fork of Middle Fork Eel River to Middle Fork Eel River; east on Middle Fork Eel River to confluence with Balm of Gilead Creek; north and east on Balm of Gilead Creek to confluence with Minnie Creek; east and south on Minnie Creek to Soldier Ridge Trail; north on Soldier Ridge Trail to Summit Trail; south on Summit Trail to Green Springs Trail head at Pacific Crest Road (U.S. Forest Service Road M-2); south on the Mendocino Pass Road to the intersection of Forest Highway 7; west on Forest Highway 7 to the Middle Fork of the Eel River near Eel River Work Center; southwest on the Middle Fork of the Eel River to the Black Butte River; Black Butte River to the Glenn-Mendocino county line; south along the Glenn-Mendocino and Lake-Mendocino county lines to the northern boundary of State Game Refuge 2-A; east and south along the northern and eastern boundaries of State Game Refuge 2-A to the Glenn-Lake near Sheetiron Mountain; south along the Glenn-Lake and Colusa-Lake county lines to Forest Service Road 17N16; west on Forest Service Road 17N16 to Forest Service Road M-10; west on Forest Service Road M-10 to the Rice Fork of the Eel River; northwest along the Rice Fork of the Eel River and the shore of Lake Pillsbury to the Main Eel River at Scott Dam; west and north along the Main Eel River to the Hearst-Willits Road; southwest on the Hearst-Willits Road to Commercial Avenue; west on Commercial Avenue to Highway 101; north on Highway 101 to Highway 1 at Leggett; west on Highway 1 to its intersection with the South Fork of the Eel River; north and west along the South Fork of the Eel River to the main Eel River; west and north along the main Eel River to mouth of the Eel River and north along the Pacific coastline to the point of beginning.

2. Zone B-2.

In those portions of Humboldt, Shasta, Siskiyou, Tehama, and Trinity counties within a line beginning at the intersection of Interstate 5 and Highway 299 in Redding; west on Highway 299 to the Bully Choop Mountain Road at the Shasta-Trinity county line and Buckhorn Summit; south on the Bully Choop Mountain Road to a point where this road leaves the Shasta-Trinity county line at Mud Springs; southwest along the Shasta-Trinity county line to the Browns Creek-Harrison Gulch Road; south on the Browns Creek-Harrison Gulch Road to Highway 36; east on Highway 36 (200 yards) to Forest Service Arterial Road 41; south on Forest Service Arterial Road 41 to Stuart Gap at the Tehama-Trinity county line; south on the Tehama-Trinity county line to the north boundary of the Yolla Bolly-Middle Eel Wilderness Area; west and south on the Yolla Bolly-Middle Eel Wilderness boundary to the South Fork of the Trinity River; north and west along the South Fork of the Trinity River to Highway 299; west and north on Highway 299 to Highway 96 at Willow Creek; north on Highway 96 to the Cecilville-Salmon River Road (Forest Service Road 93) at Somes Bar; east along the Cecilville-Salmon River Road to Highway 3 at Callahan; east along Highway 3 to the Gazelle-Callahan Road (Forest Service Road 1219); east along the Gazelle-Callahan Road to Highway 99; north along Highway 99 to Louie Road; east along Louie Road to Interstate 5; south along Interstate 5 to the point of beginning.

3. Zone B-3.

In those portions of Colusa, Glenn, Lake, Mendocino, and Tehama counties within a line beginning at the intersection of Interstate 5 and Black Butte Reservoir Road; south on Interstate 5 to the Glenn-Colusa county line; west along the Glenn-Colusa county line to the Elk Creek-Stonyford Road (County Road 306); south on the Elk Creek-Stonyford Road to the Letts Valley-Fouts Spring Road; west on the Letts Valley-Fouts Spring Road through Fouts Spring to Forest Service Road M-10; west on Forest Service Road M-10 to the Colusa-Lake county line; north along the Colusa-Lake and Glenn-Lake county lines to the eastern boundary of State Game Refuge 2-A, near Sheetiron Mountain; north and west along the eastern and northern boundaries of State Game Refuge 2-A to the Lake-Mendocino county line; north on the Lake-Mendocino and Glenn-Mendocino county lines to the Black Butte River; northwest along the Black Butte River to the Middle Fork of the Eel River; east and north along the Middle Fork of the Eel River Work Center; east on Forest Highway 7 to the Low Gap-Government Flat Road; north on the Low Gap-Government Flat Road to the Round Valley-Paskenta

Road at Government Flat; east on the Round Valley-Paskenta Road to the Black Butte Lake-Newville Road; south and east on the Black Butte Lake-Newville Road to Interstate 5 at the point of beginning.

4. Zone B-4.

In those portions of Mendocino and Humboldt counties within a line beginning at the mouth of Hardy Creek and the Pacific Ocean; north along the Pacific coastline to the mouth of the Eel River; east and south along the main Eel River to the South Fork of the Eel River; south along the South Fork of the Eel River to state Highway 1 at Leggett; west on state Highway 1 to Hardy Creek; west along Hardy Creek to the point of beginning.

5. Zone B-5.

In those portions of Glenn, Mendocino, Shasta, Tehama and Trinity counties within a line beginning at the intersection of Highway 299 and Interstate 5 in Redding; south along Interstate 5 to the Black Butte Lake-Newville Road near Orland; west and north on the Black Butte Lake-Newville Road to the Round Valley-Paskenta Road: west on the Round Valley-Paskenta Road to the Pacific Crest Road (U.S. Forest Service Road M-2) near Government Flat; north on the Pacific Crest Road to the Summit Trailhead at Green Springs; north along Summit Trail to Soldier Ridge Trail; south and west along Soldier Ridge Trail to Minnie Creek; north and west on Minnie Creek to Balm of Gilead Creek; west on Balm of Gilead Creek to the Middle Fork of the Eel River; west on the Middle Fork of the Eel River to the North Fork of the Middle Fork of the Eel River; north on the North Fork of the Middle Fork of the Eel River to the Four Corners Rock-Washington Rock Trail; north and west on the Four Corners Rock-Washington Rock Trail to the boundary of the Yolla Bolly-Middle Eel Wilderness Area; north along the boundary of the Yolla Bolly-Middle Eel Wilderness Area to the Tehama-Trinity county line; north on the Tehama-Trinity county line to Forest Service Arterial Road 41 at Stuart Gap; north on Forest Service Arterial Road 41 to Highway 36; west on Highway 36 (200 yards) to the Browns Creek-Harrison Gulch Road; north on the Browns Creek-Harrison Gulch Road to the Shasta-Trinity county line; northeast along the Shasta-Trinity county line to Mud Springs, where the Bully Choop Mountain Road joins the Shasta-Trinity county line; north on the Bully Choop Mountain Road to Highway 299 at Buckhorn Summit and the Shasta-Trinity county line; east on Highway 299 to Interstate 5 in Redding.

6. Zone B-6.

In that portion of Siskiyou County within a line beginning at the California-Oregon state line and its intersection with Interstate 5; south on Interstate 5 to Louie Road near Gazelle; west on Louie Road to Highway 99; south on Highway 99 to the Gazelle-Callahan Road at Gazelle; west on the Gazelle-Callahan Road to Highway 3; west on Highway 3 to the Cecilville-Salmon River Road (Forest Service Road 93) at Callahan; west on the Cecilville-Salmon River Road to Highway 96 at Somes Bar; north on Highway 96 to the Cook-Green Pass Road at Seiad Valley; north on the Cook-Green Pass Road to the California-Oregon state line; east along the California-Oregon state line to Interstate 5.

(B) Season: The seasons for the B Zone shall be those specified for the areas described as B-1, B-2, B-3, B-4, B-5 and B-6 (see subsections 360(a)(2)(B)1-6).

1. Zone B-1.

The season in Zone B-1 shall open on the third Saturday in September and extend for 37 consecutive days.

2. Zone B-2.

The season in Zone B-2 shall open on the third Saturday in September and extend for 37 consecutive days.

3. Zone B-3.

The season in Zone B-3 shall open on the third Saturday in September and extend for 37 consecutive days.

4. Zone B-4.

The season in Zone B-4 shall open on the fourth Saturday in August and extend for 37 consecutive days.

5. Zone B-5.

The season in Zone B-5 shall open on the third Saturday in September and extend for 37 consecutive days.

6. Zone B-6.

The season in Zone B-6 shall open on the third Saturday in September and extend for 30 consecutive days.

(C) Bag and Possession Limit: One buck, forked horn (see subsection 351(a)) or better, per tag.

- (D) Number of Tags: <u>55,50035,000-65,000</u>. Zone B tags are valid in Zones B-1, B-2, B-3, B-4, B-5 and B-6
 - (3) Zone C.
- (A) Area: Shall include all of Zones C-1, C-2, C-3, and C-4 (see subsections 360(a)(3)(A)1. through 4.).
 - 1. Zone C-1.

In that portion of Siskiyou County within a line beginning at the California-Oregon state line and its intersection with Interstate 5; south on Interstate 5 to Highway 97 at Weed; north and east on Highway 97 to the intersection with the California-Oregon state line; west on the California-Oregon state line to the point of beginning.

2. Zone C-2.

In those portions of Shasta and Siskiyou counties within a line beginning at the junction of Interstate 5 and Highway 89 south of the town of Mt. Shasta; east and south on Highway 89 to the Pit River at Lake Britton; west and south along the Pit River to Interstate 5 at Shasta Lake; north on Interstate 5 to the point of beginning.

3. Zone C-3.

In that portion of Shasta County within a line beginning at the intersection of Cottonwood Creek and Interstate 5 at Cottonwood; north on Interstate 5 to the Pit River at Shasta Lake; east and north on the Pit River to Highway 89 at Lake Britton; south on Highway 89 to Highway 44 at Old Station; south and west on Highway 44 to the North Fork of Battle Creek; southwest on the North Fork of Battle Creek to Battle Creek; west on Battle Creek to the Sacramento River; north on the Sacramento River to the mouth of Cottonwood Creek; west on Cottonwood Creek to the point of beginning.

4. Zone C-4.

In those portions of Butte, Glenn, Lassen, Plumas, Shasta, and Tehama counties within a line beginning at the junction of Interstate 5 and Cottonwood Creek at Cottonwood; east on Cottonwood Creek to the Sacramento River; south on the Sacramento River to Battle Creek; east on Battle Creek to the North Fork of Battle Creek; northeast on the North Fork of Battle Creek to Highway 44; east on Highway 44 to Highway 89 at the north entrance of Lassen Volcanic National Park; north and east on Highway 89 and 44 to the junction of Highway 44 at Old Station; south and east on Highway 44 to Highway 36 west of Susanville; west on Highway 36 to Highway 147 near Westwood; south on Highway 147 to Highway 89; south on Highway 89 to Highway 70; southwest on Highway 70 to Highway 162 at Oroville; west on Highway 162 to Interstate 5; north on Interstate 5 to Cottonwood Creek to the point of beginning.

- (B) Season: The seasons for the C Zone shall be those specified for the areas described as C-1, C-2, C-3, and C-4 (see subsections 360(a)(3)(B)1. through 4.).
 - 1. Zone C-1.

The season in Zone C-1 shall open on the third Saturday in September and extend for 30 consecutive days.

2. Zone C-2.

The season in Zone C-2 shall open on the third Saturday in September and extend for 37 consecutive days.

3. Zone C-3.

The season in Zone C-3 shall open on the third Saturday in September and extend for 37 consecutive days.

4. Zone C-4.

The season in Zone C-4 shall open on the third Saturday in September and extend for 16 consecutive days.

- (C) Bag and Possession Limit: One buck, forked horn (see subsection 351(a)) or better, per tag.
- (D) Number of Tags: 9,0255,000-15,000. Zone C tags are valid in Zones C-1, C-2, C-3, and C-4during the general season only as described above in subsections 360(a)(3)(B)1. through 4.
 - (4) Zone D-3-5.
 - (A) Area: Shall include all of zones D-3, D-4, and D-5 (see subsections 360(a)(4)(A)1. through 3.). 1. Zone D-3.

In those portions of Butte, Colusa, Glenn, Nevada, Placer, Plumas, Sierra, Sutter and Yuba counties within a line beginning at the junction of Interstate 5 and Highway 162 at Willows; east on Highway 162 to Highway 70 at Oroville; northeast on Highway 70 to Highway 89; south on Highway 89 to

the new Gold Lake Road (near Graeagle); south on the new Gold Lake Road to Highway 49 at Bassetts; east on Highway 49 to Yuba Pass; south on the Yuba Pass-Webber Lake Road (main haul road) through Bonta Saddle to the Jackson Meadows Highway (Fiberboard Road); west on the Jackson Meadows Highway for two miles to the White Rock Lake Road; south on the White Rock Lake Road to the new road to White Rock Lake (below Bear Valley); south and east on the new White Rock Lake Road to the Pacific Crest Trail (one mile west of White Rock Lake in section 21, T18N, R14E, M.D.B.M.); south and east on the Pacific Crest Trail to Interstate 80 near the Castle Peak-Boreal Ridge Summit; west on Interstate 80 to Highway 20; west on Highway 20 to the Bear River in Bear Valley; west along the Bear River to Highway 65 near Wheatland; north on Highway 65 to Highway 70; north on Highway 70 to Highway 20 in Marysville; west on Highway 20 to Interstate 5 at Williams; north on Interstate 5 to the point of beginning.

2. Zone D-4.

In those portions of Colusa, Nevada, Placer, Sacramento, Sutter, Yolo and Yuba counties within a line beginning at the junction of Interstate 5 and Highway 20 at Williams; east on Highway 20 to Highway 70 in Marysville; south on Highway 70 to Highway 65; south on Highway 65 to the Bear River (south of Wheatland); east along the Bear River to Highway 20; east on Highway 20 to Interstate 80; east on Interstate 80 to the Pacific Crest Trail near the Castle Peak-Boreal Ridge Summit; south on the Pacific Crest Trail toForest Route 03 at Barker Pass; east and north along Forest Route 03 to Blackwood Canyon Road; east along Blackwood Canyon Road to Highway 89 at Lake Tahoe near Idlewild; south on Highway 89 to Blackwood Creek; east on Blackwood Creek to the Lake Tahoe shoreline; south along the shore of Lake Tahoe to the mouth of Miller Creek and the common boundary between the Eldorado and Tahoe National Forests; west along Miller Creek to the Rubicon River; west along the Rubicon River through Hell Hole Reservoir to the Middle Fork of the American River; west along the Middle Fork of the American River to Interstate 5; north on Interstate 5 to the point of beginning.

3. Zone D-5.

In the counties of Amador and Calaveras and those portions of Alpine, El Dorado, Placer, Sacramento, San Joaquin, Stanislaus and Tuolumne counties within a line beginning at the junction of Interstate 5 and the American River in Sacramento; east along the American River to the Middle Fork of the American River; northeast along the Middle Fork of the American River to the Rubicon River; east along the Rubicon River through Hell Hole Reservoir to its confluence with Miller Creek; east along Miller Creek to its junction with the new (marked) USFS Pacific Crest Trail; north on the Pacific Crest Trail onequarter mile to a junction with the McKinney-Rubicon Springs Road (Miller Lake Road); east along the McKinney-Rubicon Springs Road to McKinney Creek (NE 1/4, section 23, T14N, R16E, M.D.B.M.); east along McKinney Creek to the west shoreline of Lake Tahoe near Chambers Lodge; south along the shore of Lake Tahoe to the California-Nevada state line; southeast along the California-Nevada state line to Highway 50: southwest on Highway 50 to the Pacific Crest Trail at Echo Summit: south along the Pacific Crest Trail to the township line between Townships 7 and 8 North near Wolf Creek Pass; due west on that township line to the road connecting Lower and Upper Highland Lakes at Lower Highland Lake; west along that road to Highland Creek; southwest along Highland Creek to the North Fork of the Stanislaus River; west along the North Fork of the Stanislaus River to the Stanislaus River; west along the Stanislaus River to Highway 99; north along Highway 99 to Interstate 80; west on Interstate 80 to Interstate 5: north on Interstate 5 to the point of beginning.

- (B) Season: The season for zones for D-3 through D-5 shall open on the fourth Saturday in September and extend for 37 consecutive days.
 - (C) Bag and Possession Limit: One buck, forked horn (See subsection 351(a)) or better, per tag.
- (D) Number of Tags: <u>33,00030,000-40,000</u>. The Zone D-3-5 tag is valid in zones D-3, D-4, and D-5.
 - (5) Zone D-6.
- (A) Area: In those portions of Alpine, Madera, Mariposa, Merced, Stanislaus and Tuolumne counties within a line beginning at the intersection of Highway 99 and the Stanislaus River at Ripon; east along the Stanislaus River and following the North Fork of the Stanislaus River to Highland Creek; east up Highland Creek to the road connecting Lower and Upper Highland Lakes at Upper Highland Lake; east along that road to the township line between Townships 7 and 8 North; east on that township line to the Sierra crest near Wolf Creek Pass; south along the Sierra crest to the Yosemite National Park boundary near Rodger Peak; along the eastern Yosemite National Park boundary to Highway 41; south along Highway 41 to the Madera-Mariposa county line south of Westfall Station; along the Madera-

Mariposa and the Madera-Merced county lines to Highway 99; north along Highway 99 to the point of beginning.

- (B) Season: The season in Zone D-6 shall open on the third Saturday in September and extend for 44 consecutive days.
 - (C) Bag and Possession Limit: One buck, forked horn (See subsection 351(a)) or better, per tag.
 - (D) Number of Tags: 10,0006,000-16,000.
 - (6) Zone D-7.
- (A) Area: In those portions of Fresno, Madera, Mariposa and Tulare counties within a line beginning at the intersection of Highway 99 and the Madera-Merced county line; northeast along the Madera-Merced and Madera-Mariposa county lines to Highway 41 south of Westfall Station; north along Highway 41 to Yosemite National Park boundary; east along the park boundary to the Mono-Madera county line near Rodger Peak; south along the Inyo National Forest boundary (crest of the Ritter Range) to the junction of the Inyo National Forest boundary and Ashley Creek; east to Ashley Lake; northeast along Ashley Creek to the junction of King Creek; southeast along King Creek to its junction with the middle fork of the San Joaquin River; south and west along the middle fork of the San Joaquin River to the junction of the Inyo National Forest boundary; east along Fish Creek to its confluence with Deer Creek; north and east along Deer Creek to the upper crossing of the Deer Creek trail; north and east along the Deer Creek trail to the Inyo National Forest Boundary (the Sierra Crest); south along the Sierra crest and the Inyo National Forest boundary to Bishop Pass; west along the Dusy Basin Trail to the Middle Fork of the Kings River; southwest and downstream along the Middle Fork of the Kings River to the junction of the Middle Fork and South Fork of the Kings River; southwest along the Kings River through Pine Flat Reservoir, Piedra and Reedley to Highway 99; north along Highway 99 to the point of beginning.
- (B) Season: The season in Zone D-7 shall open on the third Saturday in September and extend for 44 consecutive days.
 - (C) Bag and Possession Limit: One buck, forked horn (See subsection 351(a)) or better, per tag.
 - (D) Number of Tags: 9,0004,000-10,000.
 - (7) Zone D-8.
- (A) Area: In those portions of Fresno, Kern and Tulare counties within a line beginning at the intersection of Highway 99 and the Kings River; upstream and northeast along the Kings River through Reedley, Piedra and Pine Flat Reservoir to the junction of the Middle and South Forks of the Kings River; northeast along the Middle Fork Kings River to the Dusy Basin Trail; east along this trail to the Kings Canyon National Park boundary at Bishop Pass; south along the Kings Canyon and Sequoia National Park boundaries to the Main Kern River; southeast along the Main Kern River and the common boundary between the Inyo and Sequoia National Forests to the end of the Chimney Meadow-Blackrock Station Road (Forest Road 21S03) near Blackrock Mountain; southeast along the Chimney Meadow-Blackrock Station Road through Troy Meadows to the South Fork of the Kern River; south along the South Fork of the Kern River to the Doyle Ranch Road; south along the Doyle Ranch Road to Highway 178 in the town of Onyx; southwest along Highway 178 to Highway 99 at Bakersfield; north along Highway 99 to the point of beginning.
- (B) Season: The season in Zone D-8 shall open on the fourth Saturday in September and extend for 30 consecutive days.
 - (C) Bag and Possession Limit: One buck, forked horn (See subsection 351(a)) or better, per tag.
 - (D) Number of Tags: 8,0005,000-10,000.
 - (8) Zone D-9
- (A) Area: In that portion of Kern County within a line beginning at the intersection of Highways 99 and 178; northeast along Highway 178 along Lake Isabella and through Walker Pass to Highway 14; southwest along Highway 14 to Highway 58; northwest along Highway 58 to Highway 99; north along Highway 99 to the point of beginning.
- (B) Season: The season in Zone D-9 shall open on the fourth Saturday in September and extend for 30 consecutive days.
 - (C) Bag and Possession Limit: One buck, forked horn (See subsection 351(a)) or better, per tag.
 - (D) Number of Tags: 2,0001,000-2,500.
 - (9) Zone D-10.
- (A) Area: In those portions of Kern and Los Angeles counties within a line beginning at the intersection of Highways 99 and 58; southeast along Highway 58 to Highway 14; south along Highway 14

to Highway 138; west along Highway 138 to Interstate 5; north on Interstate 5 to Highway 99; north on Highway 99 to the point of beginning.

- (B) Season: The season in Zone D-10 shall open on the fourth Saturday in September and extend for 30 consecutive days.
 - (C) Bag and Possession Limit: One buck, forked horn (See subsection 351(a)) or better, per tag.
 - (D) Number of Tags: 700400-800.
 - (10) Zone D-11.
- (A) Area: Those portions of Los Angeles and San Bernardino counties, within a line beginning at the intersection of Interstate 5 and Highway 138, south of Gorman; east on Highway 138 to Highway 14; south on Highway 14 to Palmdale and Highway 138; east on Highways 138 and 18 to Interstate 15; south on interstates 15 and 15E to Interstate 10; west on Interstate 10 to Interstate 405; north on Interstates 405 and 5 to the point of beginning.
- (B) Season: The season in Zone D-11 shall open on the second Saturday in October and extend for 30 consecutive days.
 - (C) Bag and Possession Limit: One buck, forked horn (See subsection 351(a)) or better, per tag.
 - (D) Number of Tags: 5,5002,500-6,000.
- (E) Special Conditions: Hunters that possess a D-11 deer tag may also hunt in zones D-13 and D-15 as described in subsections 360(a)(12)(A), (B) and (C), and subsections 360(a)(14)(A), (B) and (C). (11) Zone D-12.
- (A) Area: Those portions of Imperial, Riverside and San Bernardino counties within a line beginning at Highway 62 and the Twentynine Palms-Amboy Road in Twentynine Palms; east along Highway 62 to Highway 95 at Vidal Junction; north on Highway 95 to Interstate 40; east on Interstate 40 to the California-Arizona state line; south along this state line to the U.S.-Mexican border; west along the U.S.-Mexican border to Highway 111 in Calexico; north on Highway 111 to Interstate 10; north and west on Interstate 10 to Highway 62; north and east on Highway 62 to the point of beginning.
- (B) Season: The season in Zone D-12 shall open on the first Saturday in November and extend for 23 consecutive days.
 - (C) Bag and Possession Limit: One buck, forked horn (See subsection 351(a)) or better, per tag.
 - (D) Number of Tags: 950100-1,500.
 - (12) Zone D-13.
- (A) Area: In those portions of Kern, Los Angeles, San Luis Obispo, Santa Barbara, and Ventura counties within a line beginning at the intersection of Highways 99 and 166 at Mettler; south on Highway 99 and Interstate 5 to Highway 126; west on Highway 126 to the crossing of Sespe Creek; north and then west along Sespe Creek to Highway 33; north on Highway 33 to Highway 166; north and east on Highway 166 to the point of beginning.
- (B) Season: The season in Zone D-13 shall open on the second Saturday in October and extend for 30 consecutive days.
 - (C) Bag and Possession Limit: One buck, forked horn (See subsection 351(a)) or better, per tag.
 - (D) Number of Tags: 4.0002.000-5.000.
- (E) Special Conditions: Hunters that possess a D-13 deer tag may also hunt in zones D-11 and D-15 as described in subsections 360(a)(10)(A), (B) and (C), and subsections 360(a)(14)(A), (B) and (C).
 - (13) Zone D-14.
- (A) Area: In those portions of Riverside and San Bernardino counties within a line beginning at the junction of Interstates 10 and 15E; northwest on Interstates 15E and 15 through Cajon Pass to Bear Valley Cutoff Road; east on Bear Valley Cutoff Road to Highway 18; east along Highway 18 to Highway 247; southeast on Highway 247 to Highway 62; southwest on Highway 62 to Interstate 10; west on Interstate 10 to the point of beginning.
- (B) Seasons: The season in Zone D-14 shall open on the second Saturday in October and extend for 30 consecutive days.
 - (C) Bag and Possession Limit: One buck, forked horn (See subsection 351(a)) or better, per tag.
 - (D) Number of Tags: 3,0002,000-3,500.
 - (14) Zone D-15.
- (A) Area: Including Santa Catalina Island, those portions of Los Angeles, Orange, Riverside, San Bernardino and San Diego counties within a line beginning at the Pacific Ocean and Interstate 10 in Santa Monica; east on Interstate 10 to Highway 79 at Beaumont; south on Highway 79 to Hemet; south on County Road R-3 through Sage to Highway 79; west on Highway 79 to Interstate 15; south on

Interstate 15 to Highway 76; west on Highway 76 to the Pacific Ocean; north along the shoreline to the point of beginning.

- (B) Season: The season in Zone D-15 shall open on the second Saturday in October and extend for 30 consecutive days.
 - (C) Bag and Possession Limit: one buck, forked horn (See subsection 351(a)) or better, per tag.
 - (D) Number of Tags: 1,500500-2,000.
- (E) Special Conditions: Hunters that possess a D-15 deer tag may also hunt in zones D-11 and D-13 as described in subsections 360(a)(10)(A), (B) and (C), and subsections 360(a)(12)(A), (B) and (C). (15) Zone D-16.
- (A) Area: Those portions of Imperial, Riverside and San Diego counties within the line beginning at the Pacific Ocean and Highway 76; east on Highway 76 to Interstate 15; north on Interstate 15 to Highway 79; east on Highway 79 to the San Diego-Riverside county line; east along the San Diego-Riverside county line to the Anza-Borrego State Park boundary; south along the Anza-Borrego State Park boundary to Highway 78; east on Highway 78 to Highway 111; south on Highway 111 to the U.S.-Mexican border; west along the U.S.-Mexican border to the Pacific Ocean; north along the shoreline to the point of beginning.
- (B) Season: The season in Zone D-16 shall open on the fourth Saturday in October and extend for 30 consecutive days.
 - (C) Bag and Possession Limit: One buck, forked horn (See subsection 351(a)) or better per tag.
 - (D) Number of Tags: 3,0001,000-3,500.
 - (16) Zone D-17.
- (A) Area: Those portions of Inyo, Kern, Los Angeles and San Bernardino counties within a line beginning at Highway 395 and the Kern-Inyo county line; east along the Kern-Inyo county line to the San Bernardino-Inyo county line; east along the San Bernardino-Inyo county line to Highway 127; north along Highway 127 to the California-Nevada state line; south along the California-Nevada state line to the California-Arizona state line; south along the California-Arizona state line to Interstate 40; Interstate 40 north to Needles; Highway 95 south to Highway 62; west on Highway 62 to Highway 247; northwest on Highway 247 to Highway 18; west on Highway 18 to Bear Valley Cutoff Road; west on Bear Valley Cutoff Road to Interstate 15; north on Interstate 15 to Highway 18; west on Highways 18 and 138 to Highway 14; north on Highways 14 and 395 to the point of beginning.
- (B) Season: The season in Zone D-17 shall open on the second Saturday in October and extend for 23 consecutive days.
 - (C) Bag and Possession Limit: One buck, forked horn (See subsection 351(a)) or better per tag.
 - (D) Number of Tags: 500100-800.
 - (17) Zone D-19.
- (A) Area: Those portions of Imperial, Riverside and San Diego counties within a line beginning at the junction of Interstate 10 and Highway 79; south on Highway 79 to Hemet; south on County Road R-3 to Highway 79; south on Highway 79 to the Riverside-San Diego county line; east on the Riverside-San Diego county line to the Anza-Borrego State Park boundary; south on the Anza-Borrego State Park boundary to Highway 78; east on Highway 78 to Highway 111; north on Highway 111 to the junction of Interstate 10 in Indio; west on Interstate 10 to the point of beginning.
- (B) Season: The season in D-19 shall open the first Saturday in October and extend for 30 consecutive days.
 - (C) Bag and Possession Limit: One buck, forked horn (see subsection 351(a)) or better, per tag.
 - (D) Number of Tags: 1,500,500-2,000.

Note: Authority: Sections 200, 202, 203, 220, 460, 3452, 3453 and 4334, Fish and Game Code. Reference: Sections 200, 202, 203, 203.1, 207, 458, 459, 460, 3452, 3453 and 4334, Fish and Game Code.

(b) X-Zone Hunts.

- (1) Zone X-1.
- (A) Area: In those portions of Lassen, Modoc, Shasta and Siskiyou counties within a line beginning at the California-Oregon state line and its intersection with Highway 139; south on Highway 139 to the Lookout-Hackamore Road; south on the Lookout-Hackamore Road to Highway 299; west on Highway 299 to the Pit River near Bieber; south and west on the Pit River to Highway 89 at Lake Britton; northwest on Highway 89 to Interstate 5 at Mt. Shasta; north on Interstate 5 to the junction of Highway 97 at Weed; north and east on Highway 97 to the California-Oregon state line; east on the California-Oregon state line to the point of beginning.
- (B) Season: The season in Zone X-1 shall open on the first Saturday in October and extend for 16 consecutive days.
 - (C) Bag and Possession Limit: One buck, forked horn (See subsection 351(a)) or better, per tag.
 - (D) Number of Tags: 2,3251,000-6,000.
 - (2) Zone X-2.
- (A) Area: In those portions of Modoc and Siskiyou counties within a line beginning at the intersection of Highway 139 and the California-Oregon state line near Tulelake; east along the California-Oregon state line to the eastern shoreline of Goose Lake; southwest along the eastern shoreline of Goose Lake to Westside Road (Modoc County 48); southeast along the Westside Road to Highway 395 in Davis Creek; south along Highway 395 to Highway 299 in Alturas; west along Highway 299 to Highway 139 near Canby; northwest along Highway 139 to the Oregon-California state line and the point of beginning.
- (B) Season: The season in Zone X-2 shall open on the first Saturday in October and extend for 16 consecutive days.
 - (C) Bag and Possession Limit: One buck, forked horn (See subsection 351(a)) or better, per tag.
 - (D) Number of Tags: 480<u>50-500</u>.
 - (3) Zone X-3a.
- (A) Area: In those portions of Lassen and Modoc counties within a line beginning at the intersection of the Lookout-Hackamore Road and Highway 139; southeast on Highway 139 to Highway 299; east on Highway 299 to Highway 395 in Alturas; south on Highway 395 to the Termo-Grasshopper Road (Lassen County 513); west on the Termo-Grasshopper Road to Highway 139; south on Highway 139 to the Cleghorn Road (Lassen County 521); west and north on the Cleghorn Road to Lassen County Road 519 near Coulthurst Flat; west on Lassen County Road 519 to U.S. Forest Service Designated Through Route 22 near Gooch Mountain; west and north on U.S. Forest Service Designated Through Route 22 to the Little Valley Road (Lassen County 404); north on the Little Valley Road to the Western Pacific Railroad; northeast on the Western Pacific Railroad to Horse Creek; northwest on Horse Creek to the Pit River; north on the Pit River to Highway 299 at Bieber; northeast on Highway 299 to the Bieber-Lookout-Hackamore Road; north along the Bieber-Lookout-Hackamore Road to the point of beginning.
- (B) Season: The season in Zone X-3a shall open on the first Saturday in October and extend for 16 consecutive days.
 - (C) Bag and Possession Limit: One buck, forked horn (See subsection 351(a)) or better, per tag.
 - (D) Number of Tags: 295100-1,200.
 - (4) Zone X-3b.
- (A) Area: In those portions of Lassen and Modoc counties within a line beginning at the east shoreline of Goose Lake and the California-Oregon state line; east along this state line to the California-Nevada state line; south along the California-Nevada state line to the Clarks Valley-Red Rock-Tuledad Road (Lassen County Roads 512, 510 and 506); west along the Tuledad Red Rock- Clarks Valley Road to Highway 395 at Madeline; north on Highway 395 to Westside Road (Modoc County 48) in Davis Creek; west and north along Westside Road to the south shoreline of Goose Lake; east and north along the south and east shoreline of Goose Lake to the point of beginning.
- (B) Season: The season in Zone X-3b shall open on the first Saturday in October and extend for 16 consecutive days.
 - (C) Bag and Possession Limit: One buck, forked horn (see subsection 351(a)) or better, per tag.
 - (D) Number of Tags: 840200-3,000.
 - (5) Zone X-4.

- (A) Area: In those portions of Lassen and Shasta counties within a line beginning at the junction of Highways 89 and 44 at Old Station; north on Highway 89 to the intersection with the Pit River at Lake Britton; east and south on the Pit River to Horse Creek; southeast on Horse Creek to the Burlington Northern Railroad; southwest on the Burlington Northern Railroad to the Little Valley Road (Lassen County 404); south on the Little Valley Road to U.S. Forest Service Designated Through Route 22; south and east on U.S. Forest Service Designated Through Route 22 to Lassen County 519 near Gooch Mountain; east on Lassen County 519 to Cleghorn Road (Lassen County 521) near Coulthurst Flat; east on Cleghorn Road to Highway 139; south on Highway 139 to its crossing of Willow Creek in the Willow Creek Valley; south (downstream) on Willow Creek to its crossing of Conservation Center Road (Lassen County A-27); west on Conservation Center Road to Highway 36; northwest on Highway 36 to the intersection with Highway 44; north and west on Highway 44 to the point of beginning.
- (B) Season: The season in Zone X-4 shall open on the first Saturday in October and extend for 16 consecutive days.
 - (C) Bag and Possession Limit: One buck, forked horn (See subsection 351(a)) or better, per tag.
 - (D) Number of Tags: 435100-1,200.
 - (6) Zone X-5a.
- (A) Area: In that portion of Lassen County within a line beginning at the junction of Highway 395 and Conservation Center Road (Lassen County A-27) in the town of Litchfield; west on Conservation Center Road to its crossing of Willow Creek; northwest (upstream) on Willow Creek to its crossing of Highway 139 in the Willow Creek Valley; north along Highway 139 to the Termo-Grasshopper Road; east on the Termo-Grasshopper Road to Highway 395; south along Highway 395 to the point of beginning.
 - (B) Season:

The season in Zone X-5a shall open on the first Saturday in October and extend for 16 consecutive days.

- (C) Bag and Possession Limit: One buck, forked horn (See subsection 351(a)) or better, per tag.
- (D) Number of Tags: 7025-200.
- (7) Zone X-5b.
- (A) Area: That portion of Lassen County lying within the following line: Beginning at the junction of Highway 395 and the Clarks Valley-Red Rock-Tuledad Road (Lassen County Roads 506, 510 and 512); east on the Clarks Valley-Red Rock-Tuledad Road to the California-Nevada state line; south on the California-Nevada state line to the Pyramid Lake Road (Lassen County 320); west on the Pyramid Lake Road to Highway 395; north on Highway 395 to the point of beginning.
 - (B) Season:

The season in Zone X-5b shall open on the first Saturday in October and extend for 16 consecutive days.

- (C) Bag and Possession Limit: One buck, forked horn (See subsection 351(a)) or better, per tag.
- (D) Number of Tags: 4550-500.
- (8) Zone X-6a.
- (A) Area: In those portions of Lassen and Plumas counties within a line beginning at the junction of Highway 147 and Highway 36 near Westwood; east on Highway 36 to Conservation Center Road at Susanville (County Road A-27); east on Conservation Center Road to Highway 395 at the town of Litchfield; east on Highway 395 to the Wendel-Pyramid Lake Road (County Road 320); east on the Wendel-Pyramid Lake Road to the Nevada-California state line; south on the Nevada-California state line to the UP-WP railroad line near Herlong; west on the UP-WP railroad line to the Herlong Access Road (County Road A- 25) at Herlong; west on the Herlong Access Road to Highway 395; north on Highway 395 to County Road 336 at Milford; southwest on County Road 336 to U.S. Forest Service Road 26N16 near the Plumas-Lassen county line; west on Forest Service Road 26N16 to Forest Service Road 28N03 at Doyle Crossing; west on Forest Services Road 28N03 to Forest Service Road 29N43 near Antelope Lake; south on Forest Service Road 29N43 to County Road 111 at Flournoy Bridge; south on County Road 111 to Forest Service Road 24N08; south on Forest Service Road 24N08 to County Road 112 at Lake Davis; south on County Road 112 to Highway 70; west on Highway 70 to the Highway 89 junction at Blairsden; west on Highway 89/70 to the Greenville Y west of Quincy; northwest on Highway 89 to Highway 147 at Canyon Dam; north on Highway 147 to the point of beginning.
- (B) Seasons: The season in Zone X-6a shall open on the first Saturday in October and extend for 16 consecutive days.
 - (C) Bag and Possession Limit: One buck, forked horn (See subsection 351(a)) or better, per tag.

- (D) Number of Tags: 325100-1,200.
- (9) Zone X-6b.
- (A) Area: In those portions of Lassen and Plumas counties within a line beginning at the junction of County Road 336 and Highway 395 at Milford; south on Highway 395 to the junction of Highway 395 and the Herlong Access Road (County Road A-25); east on the Herlong Access Road to its junction with the UP-WP railroad line at Herlong; east on the UP-WP railroad line to the Nevada-California state line; south on the Nevada-California state line to the junction of the Nevada-California state line and Highway 395 at Bordertown; northwest on Highway 395 to its junction at Highway 70; west on Highway 70 to its junction with County Road 112; north on County Road 112 to its junction with U.S. Forest Service Road 24N08 at Lake Davis; north on Forest Service Road 24N08 to its junction with County Road 111; northwest on County Road 111 to its junction with Forest Service Road 29N43 at Flournoy Bridge; north on Forest Service Road 29N43 to Forest Service Road 28N03 near Antelope Lake; southeast on Forest Service Road 28N03 to Forest Service Road 26N16 at Doyle Crossing; east on Forest Service Road 26N16 to County Road 336 near the Plumas-Lassen county line; north on County Road 336 to the point of beginning.
- (B) Season: The season in Zone X-6b shall open on the first Saturday in October and extend for 16 consecutive days.
 - (C) Bag and Possession Limit: One buck, forked horn (see subsection 351(a)) or better, per tag.
 - (D) Number of Tags: 415100-1,200.
 - (10) Zone X-7a.
- (A) Area: In those portions of Lassen, Nevada, Plumas and Sierra counties lying within a line beginning at the junction of Highway 395 and the California-Nevada state line at Bordertown; south along the Long Valley Road (County Road S570) to its intersection with the Henness Pass Road (County Road S860); west on Henness Pass Road over Summit 2 to the intersection with County Road S450 (near the Davies Creek Campground at Stampede Reservoir); west on County Road S450 (the Henness Pass Road) through Kyburz Flat to its intersection with Highway 89; south on Highway 89 to its intersection with Interstate 80 at Truckee; west on Interstate 80 to the Pacific Crest Trail near the Castle Peak-Boreal Ridge Summit; north on the Pacific Crest Trail to the new road to White Rock Lake (one mile west of White Rock Lake in section 21, T18N, R14E, M.D.B.M.); north on the new White Rock Lake Road below Bear Valley to the White Rock Lake Road; north on the White Rock Lake Road to the Jackson Meadows Highway (Fiberboard Road); east two miles on the Jackson Meadows Highway to the Yuba Pass Road at Webber Lake; north on the Yuba Pass Road (main haul road) through Bonta Saddle to Highway 49 at Yuba Pass; west on Highway 49 to the new Gold Lake Road at Bassetts; north on the new Gold Lake Road to Highway 89 near Graeagle; north on Highway 89 to Highway 70; east on Highway 70 to Highway 395 at Hallelujah Junction; south on Highway 395 to the point of beginning.
- (B) Season: The season in Zone X-7a shall open on the first Saturday in October and extend for 16 consecutive days.
 - (C) Bag and Possession Limit: One buck, forked horn (See subsection 351(a)) or better, per tag.
 - (D) Number of Tags: 22050-500.
 - (11) Zone X-7b.
- (A) Area: In those portions of Nevada, Placer and Sierra counties lying within a line beginning at the junction of Highway 395 and the California-Nevada state line at Bordertown; south along the California-Nevada state line to the shore of Lake Tahoe; west and south along the shore of Lake Tahoe to the mouth ofBlackwood Creek near Idlewild; west on Blackwood Creek to Highway 89; north on Highway 89 to Blackwood Canyon Road; Blackwood Canyon Road near Idlewild; west along Blackwood Canyon Road to Forest Route 03; west and south along Forest Route 03 to the Pacific Crest Trail at Barker Pass; north on the Pacific Crest Trail to its intersection with Interstate 80 near the Castle Peak-Boreal Ridge Summit; east on Interstate 80 to its intersection with Highway 89 at Truckee; north on Highway 89 to County Road S450 (the Henness Pass Road, a.k.a. the Kyburz Flat Road); east on County Road S450 to its intersection with County Road S860 (continuation of Henness Pass Road) near the Davies Creek Campground at Stampede Reservoir; east on County Road S860, over Summit 2 to the junction with County Road S570 (the Long Valley Road); north on County Road S570 to Bordertown at the point of beginning.
- (B) Season: The season in Zone X-7b shall open on the first Saturday in October and extend for 16 consecutive days.
 - (C) Bag and Possession Limit: One buck, forked horn (see subsection 351(a)) or better, per tag.

- (D) Number of Tags: 10025-200.
- (12) Zone X-8.
- (A) Area: In those portions of Alpine and El Dorado counties within a line beginning at the junction of the California-Nevada state line and Highway 50; southeast along the California-Nevada state line to the Indian Springs Road, south to the Alpine-Mono County line; south along the Alpine-Mono county line to the Sierra crest;northwest along the Sierra crest to the intersection with the Pacific Crest Trail near Wolf Creek Pass;northwest along the Pacific Crest Trail to Highway 50 at Echo Summit; northeast on Highway 50 to the point of beginning.
- (B) Season: The season in Zone X-8 shall open on the fourth Saturday in September and extend for 16 consecutive days.
 - (C) Bag and Possession Limit: One buck, forked horn (See subsection 351(a)) or better, per tag.
 - (D) Number of Tags: 300100-750.
 - (13) Zone X-9a.
- (A) Area: In those portions of Fresno, Inyo, Madera and Mono counties within a line beginning at the intersection of Highway 6 and the California-Nevada state line; south along Highway 6 to its junction with Highway 395; south along Highway 395 to its junction with Highway 168; west and south along Highway 168 to the North Lake Road turnoff; west along the North Lake Road and the Piute Pass Trail to the Sierra Crest (Inyo National Forest Boundary); north along the Inyo National Forest Boundary to the Deer Creek Trail; south and west along the Deer Creek Trail to the upper crossing of Deer Creek; west and south along Deer Creek to its confluence with Fish Creek; west along Fish Creek to its confluence with the middle fork of the San Joaquin River; north along the middle fork of the San Joaquin River to the junction of King Creek; west along King Creek to the junction of Ashley Creek; west along Ashley Creek to Ashley Lake; continue west along Ashley Creek to the junction of the Inyo National Forest boundary; north along the Inyo National Forest Boundary (the crest of the Ritter Range) to the Mono-Madera county line; north along the Mono-Madera county line to Mono-Tuolumne county line; north on the Mono-Tuolumne county line to the Virginia Lakes Trail (Entry Trail D-11); east along Virginia Lakes Trail to Virginia Lakes Road; east along Virginia Lakes Road to Highway 395; south along Highway 395 to Highway 167; east on Highway 167 to the California-Nevada state line; southeast on the California-Nevada state line to the point of beginning.
- (B) Season: The season in Zone X-9a shall open on the third Saturday in September and extend for 24 consecutive days.
 - (C) Bag and Possession Limit: One buck, forked horn (See subsection 351(a)) or better, per tag.
 - (D) Number of Tags: 750100-1,200.
 - (14) Zone X-9b.
- (A) Area: That portion of Inyo County within a line beginning at the intersection of Highway 395 and Cottonwood Creek; northwest along Cottonwood Creek to the Horseshoe Meadow Road; south along the Horseshoe Meadow Road to the Cottonwood Pass Trail; west along the Cottonwood Pass Trail through Horseshoe Meadow to the Inyo-Tulare county line at Cottonwood Pass; north on the Inyo-Tulare and the Inyo-Fresno county lines to the Piute Pass Trail; east along the Piute Pass Trail to the North Lake Road; east and south on the North Lake Road to Highway 168; north and east on Highway 168 to Highway 395; south on Highway 395 to the point of beginning.
- (B) Season: The season in Zone X-9b shall open on the third Saturday in September and extend for 24 consecutive days.
 - (C) Bag and Possession Limit: One buck, forked horn (see subsection 351(a)) or better per tag.
 - (D) Number of Tags: 325100-600.
 - (15) Zone X-9c.
- (A) Area: In those portions of Inyo and Mono counties within a line beginning at Highway 395 and the Kern-Inyo county line; north along Highway 395 to Highway 6; north on Highway 6 to the California-Nevada state line; southeast along the California-Nevada state line to Highway 127; south along Highway 127 to the Inyo-San Bernardino county line; west along the Inyo-San Bernardino county line to the Kern-Inyo county line; west along the Kern-Inyo county line to the point of beginning.
- (B) Season: The season in Zone X-9c shall open on the third Saturday in October and extend for 23 consecutive days.
 - (C) Bag and Possession Limit: One buck, forked horn (see subsection 351(a)) or better, per tag.
 - (D) Number of Tags: 325100-600.
 - (16) Zone X-10.

- (A) Area: In those portions of Kern, Tulare and Inyo counties within a line beginning at the intersection of Highway 178 and the Doyle Ranch Road in the town of Onyx; north along the Doyle Ranch Road to the South Fork of the Kern River; north along the South Fork of the Kern River to the Chimney Meadow-Blackrock Station Road (Forest Road 21S03); northwest along the Chimney Meadow-Blackrock Station Road through Troy Meadows to the road's end at the Inyo and Sequoia National Forest boundary near Blackrock Mountain; northwest along the Inyo and Sequoia National Forest boundary to the main Kern River; northwest along the main Kern River to the Sequoia National Park boundary; northeast along the Sequoia National Park boundary to the Inyo-Tulare county line; southeast along the Inyo-Tulare county line to the Cottonwood Pass Trail at Cottonwood Pass; east along the Cottonwood Pass Trail through Horseshoe Meadow to the Horseshoe Meadow Road; north along the Horseshoe Meadow Road to Cottonwood Creek; southeast along Cottonwood Creek to Highway 395; south along Highway 395 to Highway 14; south along Highway 14 to Highway 178; north and west along Highway 178 to the point of beginning.
 - (B) Season:

The season in Zone X-10 shall open on the last Saturday in September and extend for 16 consecutive days.

(C) Bag and Possession Limit:

One buck, forked horn (See subsection 351(a)) or better, per tag.

- (D) Number of Tags: 400100-600.
- (17) Zone X-12.
- (A) Area: That portion of Mono County within a line beginning at the junction of the California-Nevada state line and Highway 167 (Pole Line Road); west on Highway 167 to Highway 395; north on Highway 395 to Virginia Lakes Road; west on Virginia Lakes Road to the Virginia Lakes Trail (Entry Trail D11); northwest on the Virginia Lakes Trail to the Mono-Tuolumne county line; north along the Mono-Tuolumne county line to the Mono-Alpine county line; northeast along the Mono-Alpine county line to Indian Springs Road; northeast on Indian Springs Road to the California-Nevada state line; southeast on the California-Nevada state line to the point of beginning.
- (B) Season: The season in Zone X-12 shall open on the third Saturday in September and extend for 24 consecutive days.
 - (C) Bag and Possession Limit: One buck, forked horn (see subsection 351 (a)) or better, per tag.
 - (D) Number of Tags: 805100-1,200.

Note: Authority: Sections 200, 202, 203, 220, 460, 3452, 3453 and 4334, Fish and Game Code. Reference: Sections 200, 202, 203, 203.1, 207, 458, 459, 460, 3452, 3453 and 4334, Fish and Game Code.

(c) Additional Hunts.

- (1) G-1 (Late Season Buck Hunt for Zone C-4).
- (A) Area: Those portions of Butte, Glenn, Lassen, Plumas, Shasta, and Tehama counties within the area described as Zone C-4 (see subsection 360(a)(3)(A)4.).
- (B) Season: The season for additional hunt G-1 (Late Season Buck Hunt for Zone C-4) shall open on the fourth Saturday in October and extend for 9 consecutive days.
 - (C) Bag and Possession Limit: One buck, forked horn (see subsection 351(a)) or better, per tag.
 - (D) Number of Tags: 2,850500-5,000.
 - (2) G-3 (Goodale Buck Hunt).
- (A) Area: In that portion of Inyo County within a line beginning at the intersection of Highway 395 and Lone Pine Creek; west along Lone Pine Creek to the Inyo-Tulare county line; northwest along the Inyo-Tulare and Inyo-Fresno county lines to Taboose Creek; east along Taboose Creek to Highway 395; south along Highway 395 to the point of beginning.
- (B) Season: The season for additional hunt G-3 (Goodale Buck Hunt) shall open on the first Saturday in December and extend for 16 consecutive days.
 - (C) Bag and Possession Limit: One buck, forked horn (see subsection 351(a)) or better, per tag.
 - (D) Number of Permits: 355-50.
 - (3) G-6 (Kern River Deer Herd Buck Hunt).
- (A) Area: In those portions of Kern and Tulare counties lying within a line beginning at the intersection of County Road 521 and County Road 495 at Kernville; south on County Road 495 to the

intersection of Highway 155 at Wofford Heights; west on Highway 155 to the intersection of U.S. Forest Service Road 24S15 at Greenhorn Summit; north on U.S. Forest Service Road 24S15 to the intersection of U.S. Forest Service Road 23S16 (near Portuguese Pass); northeast on U.S. Forest Service Road 23S16 to County Road SM50; west on County Road SM50 to the intersection of the Western Divide Highway (County Road SM107); north on County Road SM107 to the junction of U.S. Forest Service Road 21S50 (near Quaking Aspen Campground); north on U.S. Forest Service Road 21S50 to the junction of U.S. Forest Service Road 20S79; northeast on U.S. Forest Service Road 20S79 to the junction of U.S. Forest Service Road 20S53; northeast on U.S. Forest Service Road 20S53 to the Golden Trout Wilderness boundary (at Lewis Camp Trail Head); east on the Golden Trout Wilderness Boundary to Rattlesnake Creek; southeast on Rattlesnake Creek to U.S. Forest Service Road 22S05; south on U.S. Forest Service Road 22S05 to the Dome Land Wilderness Boundary; southwest on the Dome Land Wilderness Boundary to the intersection of the South Fork of the Kern River; south along the South Fork of the Kern River to the intersection of County Road 521; west on County Road 521 to the point of beginning.

- (B) Season: The season for additional hunt G-6 (Kern River Deer Herd Buck Hunt) shall open on the first Saturday in December and extend for 9 consecutive days.
 - (C) Bag and Possession Limit: One buck, forked horn (see subsection 351(a)) or better, per tag.
 - (D) Number of Tags: 5025-100.
 - (4) G-7 (Beale Either-Sex Deer Hunt).
- (A) Area: That portion of Yuba County lying within the exterior boundaries of Beale Air Force Base.
- (B) Season: The season for additional hunt G-7 (Beale Either-Sex Deer Hunt) shall open on the third Saturday in August and extend for 79 consecutive days, except if rescheduled by the Commanding Officer with Department concurrence between the season opener and December 31.
 - (C) Bag and Possession Limit: One either-sex deer (see subsection 351(c)) per tag.
 - (D) Number of Tags: 20 (military only).
 - (E) Special Conditions:
- 1. Only shotguns with single slugs or muzzleloading rifles, crossbows, and archery equipment as specified in sections 353 and 354 may be used.
- 2. In the event the Commanding Officer cancels the hunt, G-7 tagholders will only have the option of exchanging the unused tag for any remaining deer tag or receiving a refund.
 - (5) G-8 (Fort Hunter Liggett Antlerless Deer Hunt).
- (A) Area: That portion of Monterey County lying within the exterior boundaries of the Hunter Liggett Military Reservation, except as restricted by the Commanding Officer.
- (B) Season: The season for additional hunt G-8 (Fort Hunter Liggett Antlerless Deer Hunt) shall be open Saturdays, Sundays, and the Columbus Day holiday only beginning the first Saturday in October on October 4 and extend for twofive consecutive weekendsdays, except if rescheduled by the Commanding Officer with Department concurrence between the season opener and December 31.
 - (C) Bag and Possession Limit: One antlerless deer (see subsection 351(b)) per tag.
 - (D) Number of Tags: 20 (10 military and 10 general public).
- (E) Special Conditions: In the event the Commanding Officer cancels the hunt, G-8 tagholders will only have the option of exchanging the unused tag for any remaining deer tag or receiving a refund.
 - (6) G-9 (Camp Roberts Antlerless Deer Hunt).
- (A) Area: That portion of San Luis Obispo County lying within the exterior boundaries of Camp Roberts, except as restricted by the Commanding Officer.
- (B) Season: The season for additional hunt G-9 (Camp Roberts Antlerless Deer Hunt) shall open the last Monday in August and extend for 8 consecutive days, except if rescheduled bythe Commanding Officer with Department concurrence between the season opener and December 31.
 - (C) Bag and Possession Limit: One antlerless deer (see subsection 351(b)) per tag.
 - (D) Number of Tags: 30 (15 military and 15 general public).
- (E) Special Conditions: In the event the Commanding Officer cancels the hunt, G-9 tagholders will only have the option of exchanging the unused tag for any remaining deer tag or receiving a refund.
 - (7) G-10 (Camp Pendleton Either-Sex Deer Hunt).
- (A) Area: That portion of San Diego County lying within the exterior boundaries of the U.S. Marine Corps Base, Camp Joseph Pendleton.

- (B) Season: The season for additional hunt G-10 (Camp Pendleton Either-Sex Deer Hunt) shall be open on Saturdays, Sundays, the Columbus and Veterans Day Holidays and the day after Thanksgiving Day Holidays and the day after Thanksgiving beginning the thirdfirst Saturday in September and extend through the first Sunday in December. following the Thanksgiving Day holiday, except if rescheduled by the Commanding Officer with Department concurrence between the season opener and December 31. Season dates may be subject to further restriction, or additional hunt days scheduled with concurrence from the Department, between the season opener and December 31 by the Commanding Officer due to military operations.
 - (C) Bag and Possession Limit: One either-sex deer (see subsection 351(c)) per tag.
 - (D) Number of Tags: 300400 (military only).
 - (E) Special Conditions:
 - 1. Only archery equipment is permitted during the first foursix weekendsweeks of the season.
- 2. Hunting with firearms is permitted beginning on the fifthseventh weekend through the end of season.
 - 3. A permit fee and method of take registration with the Base are may be required.
- 4. In the event the Commanding Officer cancels the hunt, G-10 tagholders will only have the option of exchanging the unused tag for any remaining deer tag or receiving a refund.
 - (8) G-11 (Vandenberg Either-Sex Deer Hunt).
- (A) Area: That portion of Santa Barbara County lying within the exterior boundaries of Vandenberg Air Force Base.
- (B) Season: The season for additional hunt G-11 (Vandenberg Either-Sex Deer Hunt) shall open on the last Monday in August and extend through December 31.
 - (C) Bag and Possession Limit: One either-sex deer (see subsection 351(c)) per tag.
 - (D) Number of Tags: 500 (military and Department of Defense employees only).
- (E) Special Conditions: In the event the Commanding Officer cancels the hunt, G-11 tagholders will only have the option of exchanging the unused tag for any remaining deer tag or receiving a refund.
 - (9) G-12 (Gray Lodge Shotgun Either-Sex Deer Hunt).
- (A) Area: Those portions of Butte and Sutter counties within the exterior boundaries of the Gray Lodge State Wildlife Area.
- (B) Season: The season for additional hunt G-12 (Gray Lodge Shotgun Either-Sex Deer Hunt) shall open on the third Saturday in September and extend for nine consecutive days.
 - (C) Bag and Possession Limit: One either-sex deer (see subsection 351(c)) per tag.
 - (D) Number of Tags: 3010-50.
 - (E) Special Conditions: Only shotguns and ammunition as specified in Section 353 may be used.
 - (10) G-13 (San Diego Antlerless Deer Hunt).
 - (A) Area: That portion of San Diego County within Zone D-16 (see subsection 360(a)(15)(A)).
- (B) Season: The season for additional hunt G-13 (San Diego Antlerless Deer Hunt) shall open on the fourth Saturday in October and extend for 23 consecutive days.
 - (C) Bag and Possession Limit: One antlerless deer (see subsection 351(b)) per tag.
 - (D) Number of Tags: 50-300.
 - (11) G-19 (Sutter-Yuba Wildlife Areas Either-Sex Deer Hunt).
- (A) Area: Those portions of Yuba and Sutter counties within the exterior boundaries of: (1) the Feather River Wildlife Area, and (2) the Sutter Bypass Wildlife Area (as defined in Section 550, Title 14, CCR).
- (B) Season: The season for additional hunt G-19 (Sutter-Yuba Wildlife Areas Either-Sex Deer Hunt) shall open on the fourth Saturday in September and extend through December 31.
 - (C) Bag and Possession Limit: One either-sex deer (see subsection 351(c)) per tag.
 - (D) Number of Tags: 2510-50.
- (E) Special Conditions: Only archery equipment and crossbows (as specified in Section 354) and shotguns and ammunition (as specified in Section 353) may be used.
 - (12) G-21 (Ventana Wilderness Buck Hunt).
- (A) Area: That portion of Monterey County and the Los Padres National Forest within the exterior boundaries of the Ventana Wilderness Area.
- (B) Season: The season for additional hunt G-21 (Ventana Wilderness Buck Hunt) shall open on the second Saturday in November and extend for 23 consecutive days.
 - (C) Bag and Possession Limit: One buck, forked horn (see subsection 351(a)) or better, per tag.

- (D) Number of Tags: 25-100.
- (13) G-37 (Anderson Flat Buck Hunt).
- (A) Area: In that portion of hunt Zone D-6 in Mariposa and Tuolumne counties lying within a line beginning at the intersection of Highway 140 and Bull Creek Road at Briceburg; north on Bull Creek Road (U.S. Forest Service Road 2S05) to Greeley Hill Road; west on Greeley Hill Road to Smith Station Road (County Route J20); north on Smith Station Road to Highway 120 (near Burch Meadow); east on Highway 120 to the Yosemite National Park Boundary (near Big Oak-Flat Ranger Station); southeast along the Yosemite National Park Boundary; northwest along the Yosemite National Park Boundary to Highway 140 (at Redbud Campground); west on Highway 140 to the point of beginning.
- (B) Season: The season for additional hunt G-37 (Anderson Flat Buck Hunt) shall open on the fourth Saturday in November and extend for nine consecutive days.
 - (C) Bag and Possession Limit: One buck, forked horn (see subsection 351(a)) or better, per tag.
 - (D) Number of Tags: 25-50.
 - (14) G-38 (X-10 Late Season Buck Hunt).
- (A) Area: In those portions of Kern, Tulare, and Inyo counties within a line beginning at the intersection of Highway 178 and the Doyle Ranch Road in the town of Onyx; north along the Doyle Ranch Road to the South Fork of the Kern River; north along the South Fork of the Kern River to the Chimney Meadow-Blackrock Station Road (Forest Road 21S03); northwest along the Chimney Meadow-Blackrock Station Road through Troy Meadows to the road's end at the Inyo and Sequoia National Forest boundary near Blackrock Mountain; northwest along the Inyo and Sequoia National Forest boundary to the main Kern River; northwest along the main Kern River to the Sequoia National Park boundary; northeast along the Sequoia National Park boundary to the Inyo-Tulare county line; southeast along the Inyo-Tulare county line to the Cottonwood Pass Trail at Cottonwood Pass; east along the Cottonwood Pass Trail through Horseshoe Meadow to the Horseshoe Meadow Road; north along the Horseshoe Meadow Road to Cottonwood Creek; southeast along Cottonwood Creek to Highway 395; south along Highway 395 to Highway 14; south along Highway 14 to Highway 178; north and west along Highway 178 to the point of beginning.
- (B) Season: The season for additional hunt G-38 (X-10 Late Season Buck Hunt) shall open on the third Saturday in October and extend for 16 consecutive days.
 - (C) Bag and Possession Limit: One buck, forked horn (see subsection 351(a)) or better, per tag.
 - (D) Number of Tags: 50-300.
 - (15) G-39 (Round Valley Late Season Buck Hunt).
- (A) Area: In that portion of Inyo and Mono counties within a line beginning at the intersection of U.S. Highway 395 and California Highway 168; west and south along Highway 168 to the North Lake Road turnoff; west along the North Lake Road and the Piute Pass Trail to the Inyo-Fresno county line; north along the Inyo-Fresno county line to the Mono-Fresno county line; north along the Mono-Fresno and Mono-Madera county lines to the junction of the Mono-Madera county line and California Highway 203 at Minaret Summit; southeast along Highway 203 to its junction with Highway 395; south along Highway 395 to the point of beginning.
- (B) Season: The season for additional hunt G-39 (Round Valley Late Season Buck Hunt) shall open on the fourth Saturday in October and extend for 16 consecutive days.
 - (C) Bag and Possession Limit: One buck, forked horn (see subsection 351(a)) or better, per tag.
 - (D) Number of Tags: 5-150.
 - (16) M-3 (Doyle Muzzleloading Rifle Buck Hunt).
- (A) Area: That portion of Lassen County within the area described as X-6b (see subsection 360(b)(9)(A)).
- (B) Season: The season for additional hunt M-3 (Doyle Muzzleloading Rifle Buck Hunt) shall open on the third Saturday in November and extend for nine consecutive days.
 - (C) Bag and Possession Limit: One buck, forked horn (see subsection 351(a)) or better, per tag.
 - (D) Number of Tags: 2010-75.
 - (E) Special Conditions: Only muzzleloading rifles as specified in Section 353 may be used.
 - (17) M-4 (Horse Lake Muzzleloading Rifle Buck Hunt).
- (A) Area: That portion of Lassen County within the area described as X5a (see subsection 360(b)(6)(A)).

- (B) Season: The season for additional hunt M-4 (Horse Lake Muzzleloading Rifle Buck Hunt) shall open on the fourth Saturday in October and extend for nine consecutive days.
 - (C) Bag and Possession Limit: One buck, forked horn (see subsection 351(a)) or better, per tag.
 - (D) Number of Tags: 5<u>-50</u>.
 - (E) Special Conditions: Only muzzleloading rifles as specified in Section 353 may be used.
 - (18) M-5 (East Lassen Muzzleloading Rifle Buck Hunt).
- (A) Area: That portion of Lassen County within the area described as X-5b (see subsection 360(b)(7)(A)).
- (B) Season: The season for additional hunt M-5 (East Lassen Muzzleloading Rifle Buck Hunt) shall open on the fourth Saturday in October and extend for nine consecutive days.
 - (C) Bag and Possession Limit: One buck, forked horn (see subsection 351(a)) or better, per tag.
 - (D) Number of Tags: 455-50.
 - (E) Special Conditions: Only muzzleloading rifles as specified in Section 353 may be used.
 - (19) M-6 (San Diego Muzzleloading Rifle Either-Sex Deer Hunt).
 - (A) Area: That portion of San Diego County within Zone D-16 (see subsection 360(a)(15)(A)).
- (B) Season: The season for additional hunt M-6 (San Diego Muzzleloading Rifle Either-Sex Deer Hunt) shall open on the third Saturday in December and extend through December 31.
 - (C) Bag and Possession Limit: One either-sex deer (see subsection 351(c)) per tag.
 - (D) Number of Tags: 8025-100.
 - (E) Special Conditions: Only muzzleloading rifles as specified in Section 353 may be used.
 - (20) M-7 (Ventura Muzzleloading Rifle Either-Sex Deer Hunt).
 - (A) Area: All of Ventura County.
- (B) Season: The season for additional hunt M-7 (Ventura Muzzleloading Rifle Either-Sex Deer Hunt) shall open on the last Saturday in November and extend for 16 consecutive days.
 - (C) Bag and Possession Limit: One either-sex deer (see subsection 351(c)) per tag.
 - (D) Number of Tags: 50-150.
 - (E) Special Conditions: Only muzzleloading rifles as specified in Section 353 may be used.
 - (21) M-8 (Bass Hill Muzzleloading Rifle Buck Hunt).
- (A) Area: That portion of Lassen County within the area described as Zone X-6a (see subsection 360(b)(8)(A)).
- (B) Season: The season for additional hunt M-8 (Bass Hill Muzzleloading Rifle Buck) shall open on the fourth Saturday in October and extend for 9 consecutive days.
 - (C) Bag and Possession Limit: One buck, forked horn (see subsection 351(a)) or better, per tag.
 - (D) Number of Tags: 205-50.
 - (E) Special Conditions: Only muzzleloading rifles as specified in Section 353 may be used.
 - (22) M-9 (Devil's Garden Muzzleloading Rifle Buck Hunt).
- (A) Area: That portion of Modoc County within a line beginning at the intersection of the Malin Road (Modoc County 114) and the California/Oregon state line; east along the state line to the Crowder Flat Road; south along the Crowder Flat Road to the Blue Mountain Road (Modoc County 136); west on the Blue Mountain Road to the Blue Mountain-Mowitz Butte-Ambrose Road; south on the Blue Mountain-Mowitz Butte-Ambrose Road to Highway 139; north on Highway 139 to the Malin Road; north on the Malin Road to the point of beginning.
- (B) Season: The season for additional hunt M-9 (Devil's Garden Muzzleloading Rifle Buck Hunt) shall open on the fourth Saturday in October and extend for 16 consecutive days.
 - (C) Bag and Possession Limit: One buck, forked horn (see subsection 351(a)) or better, per tag.
 - (D) Number of Tags: 155-100.
 - (E) Special Conditions: Only muzzleloading rifles as specified in Section 353 may be used.
 - (23) M-11 (Northwestern California Muzzleloading Rifle Buck Hunt).
- (A) Area: Those portions of Del Norte, Glenn, Humbolt, Lake, Mendocino, Siskiyou, and Trinity counties within the area described as Zone B-1 (see subsection 360(a)(2)(A)1.
- (B) Season: The season for additional hunt M-11 (Northwestern California Muzzleloading Rifle Buck Hunt) shall open on the second Saturday in November and extend for 16 consecutive days.
 - (C) Bag and Possession Limit: One buck, forked horn (see subsection 351(a)) or better, per tag.
 - (D) Number of Tags: 20-200.
 - (E) Special Conditions: Only muzzleloading rifles as specified in Section 353 may be used.
 - (24) MA-1 (San Luis Obispo Muzzleloading Rifle/Archery Either-Sex Deer Hunt).

- (A) Area: That portion of San Luis Obispo County lying within the Los Padres National Forest.
- (B) Season: The season for additional hunt MA-1 (San Luis Obispo Muzzleloading Rifle/Archery Either-Sex Deer Hunt) shall open the last Saturday in November and extend for 16 consecutive days.
 - (C) Bag and Possession Limit: One either-sex deer (see subsection 351(c)) per tag.
 - (D) Number of Tags: 20-150.
- (E) Special Conditions: Only archery equipment as specified in Section 354 or muzzleloading rifles as specified in Section 353 may be used.
 - (25) MA-3 (Santa Barbara Muzzleloading Rifle/Archery Buck Hunt).
 - (A) Area: All of Santa Barbara County.
- (B) Season: The season for additional hunt MA-3 (Santa Barbara Muzzleloading Rifle/Archery Buck Hunt) shall open on the last Saturday in November and extend for 16 consecutive days.
 - (C) Bag and Possession Limit: One buck, forked horn (see subsection 351(a)) or better, per tag.
 - (D) Number of Tags: 20-150.
- (E) Special Conditions: Only muzzleloading rifles as specified in Section 353 and archery equipment as specified in Section 354 may be used.
 - (26) J-1 (Lake Sonoma Junior Either-Sex Deer Hunt).
- (A) Area: That portion of Sonoma County within the boundaries of the Lake Sonoma Area, U.S. Army Corps of Engineers (COE) property described as follows: Beginning at the intersection of Hot Springs Road and the COE boundary; east and south along the boundary line to the intersection with Brush Creek; west along the north bank of Brush Creek (shoreline) to the Dry Creek arm of Lake Sonoma; south along the shoreline of the Dry Creek arm to Smittle Creek; north along the COE property line to Dry Creek; east along the COE boundary across Cherry Creek, Skunk Creek, and Yorty Creek to the point of beginning.
- (B) Season: The season for additional hunt J-1 (Lake Sonoma Junior Either-Sex Deer Hunt) shall open on the first Saturday in November and extend for two consecutive days.
 - (C) Bag and Possession Limit: One either-sex deer (see subsection 351(c)) per tag.
 - (D) Number of Tags: 10-25.
 - (E) Special Conditions:
 - 1. Only junior license holders shall apply (see subsection 708(a)(2)).
 - 2. Tagholders shall be accompanied by an adult chaperon 18 years of age or older while hunting.
 - 3. Tagholders shall attend an orientation meeting the day before the opening day of the season.
 - 4. The use of dogs is prohibited.
- 5. Boats are required for all areas west of Cherry Creek (2/3 of the hunt area). Only cartop boats are allowed to launch from the Yorty Creek access.
 - (27) J-3 (Tehama Wildlife Area Junior Buck Hunt).
 - (A) Area: That portion of Tehama County within the boundaries of the Tehama Wildlife Area.
- (B) Season: The season for additional hunt J-3 (Tehama Wildlife Area Junior Buck Hunt) shall open on the last Saturday in November and extend for 2 consecutive days.
 - (C) Bag and Possession Limit: One buck, forked horn (see subsection 351(a)) or better, per tag.
 - (D) Number of Tags: 15-30.
 - (E) Special Conditions:
 - 1. Only junior license holders shall apply (see subsection 708(a)(2)).
 - 2. Tagholders shall be accompanied by an adult chaperon 18 years of age or older while hunting.
 - 3. Tagholders shall attend an orientation meeting the day before the opening day of the season.
 - (28) J-4 (Shasta-Trinity Junior Buck Hunt).
- (A) Area: In those portions of Shasta and Trinity counties beginning at the junction of Highway 3 and Highway 299 in Weaverville; north on Highway 3 to the East Side Road at the north end of Trinity Lake; east on the East Side Road to Dog Creek Road; east on Dog Creek Road to Interstate 5 at Vollmers; south on Interstate 5 to Shasta Lake; south along the west shore of Shasta Lake to Shasta Dam; south along Shasta Dam along the Sacramento River to Keswick Dam Road; west on Keswick Dam Road to Rock Creek Road; south on Rock Creek Road to Highway 299; west on Highway 299 to the point of beginning.
- (B) Season: The season for additional hunt J-4 (Shasta-Trinity Junior Buck Hunt) shall open on the fourth Saturday in November and extend for nine consecutive days.
 - (C) Bag and Possession Limit: One buck, forked horn (see subsection 351(a)) or better, per tag.
 - (D) Number of Tags: 15-50.

- (E) Special Conditions:
- 1. Only junior license holders shall apply (see subsection 708(a)(2)).
- 2. Tagholders shall be accompanied by an adult chaperon 18 years of age or older while hunting. (29) J-7 (Carson River Junior Either-Sex Deer Hunt).
- (A) Area: That portion of Alpine County within the area described as Zone X-8 (see subsection 360(b)(12)(A)).
- (B) Season: The season for additional hunt J-7 (Carson River Junior Either-Sex Deer Hunt) shall open on the first Saturday following the closure of the X-8 general season (see subsection 360(b)(12)(B)) and extend for 9 consecutive days.
 - (C) Bag and Possession limit: One either-sex deer (see subsection 351(c)) per tag.
 - (D) Number of Tags: 4510-50.
 - (E) Special Conditions:
 - 1. Only junior license holders shall apply (see subsection 708(a)(2)).
 - 2. Tagholders shall be accompanied by an adult chaperon 18 years of age or older while hunting. (30) J-8 (Daugherty Hill Wildlife Area Junior Either-Sex Deer Hunt).
- (A) Area: That portion of Yuba County within the exterior boundaries of the Daugherty Hill Wildlife Area (as defined in Section 550, Title 14, CCR).
- (B) Season: The season for additional hunt J-8 (Daugherty Hill Wildlife Area Junior Either-Sex Deer Hunt) shall open on the first Saturday in December and extend through December 31.
 - (C) Bag and Possession Limit: One either-sex deer (see subsection 351(c)) per tag.
 - (D) Number of Tags: 4510-20.
 - (E) Special Conditions:
 - 1. Only junior license holders shall apply (see subsection 708(a)(2)).
 - 2. Tagholders shall be accompanied by an adult chaperon 18 years of age or older while hunting.
 - 3. Tagholders shall attend an orientation meeting the day before the opening day of the season.
 - (31) J-9 (Little Dry Creek Junior Shotgun Either-Sex Deer Hunt).
- (A) Area: That portion of Butte County within the exterior boundaries of the Little Dry Creek Unit Upper Butte Basin Wildlife Area (as defined in Section 550).
- (B) Season: The season for additional hunt J-9 (Little Dry Creek Junior Shotgun Either-Sex Deer Hunt) shall open on the third Saturday in September and extend for 9 consecutive days.
 - (C) Bag and Possession Limit: One either-sex deer (see subsection 351(c)), per tag.
 - (D) Number of Tags: 5-10.
 - (E) Special Conditions:
 - 1. Only junior license holders shall apply (see subsection 708(a)(2)).
 - 2. Tagholders shall be accompanied by an adult chaperon 18 years of age or older while hunting.
 - 3. Tagholders shall attend an orientation meeting the day before the opening day of the season.
 - 4. Only shotguns and ammunition as specified in Section 353 may be used.
 - (32) J-10 (Fort Hunter Liggett Junior Either-Sex Deer Hunt).
- (A) Area: That portion of Monterey County lying within the exterior boundaries of the Fort Hunter Liggett Military Reservation, except as restricted by the Commanding Officer.
- (B) Season: The season for additional hunt J-10 (Fort Hunter Liggett Junior Either-Sex Deer Hunt) shall be open Saturdays, Sundays, and the Columbus Day holiday only beginning the first Saturday in October 4 and extend for twofive consecutive weekends days and reopen October 13 and extend for two consecutive days, except if rescheduled by the Commanding Officer with Department concurrence between the season opener and December 31.
 - (C) Bag and Possession Limit: One either-sex deer (see subsection 351(c)) per tag.
 - (D) Number of Tags: 6085 (10 military and 5075 general public).
 - (E) Special Conditions:
 - 1. Only junior license holders shall apply (see subsection 708(a)(2)).
 - 2. Tagholders shall be accompanied by an adult chaperon 18 years of age or older while hunting.
 - 3. Tagholders shall attend an orientation meeting the day before the opening day of the season.
- 4. In the event the Commanding Officer cancels the hunt, J-10 tagholders will only have the option of exchanging the unused tag for any remaining deer tag or receiving a refund.
 - (33) J-11 (San Bernardino Junior Either-Sex Deer Hunt).
- (A) Area: In those portions of Zone D-14 within San Bernardino County (see subsection 360(a)(13)(A).

- (B) Season: The season for additional hunt J-11 (San Bernardino Junior Either-Sex Deer Hunt) shall open on the third Saturday in November and extend for 9 consecutive days.
 - (C) Bag and Possession Limit: One either-sex deer (see subsection 351(c)) per tag.
 - (D) Number of Tags: 4010-50.
 - (E) Special Conditions:
 - 1. Only junior license holders shall apply (see subsection 708(a)(2)).
 - 2. Tagholders shall be accompanied by an adult chaperon 18 years of age or older while hunting. (34) J-12 (Round Valley Junior Buck Hunt).
- (A) Area: In that portion of Inyo and Mono counties within a line beginning at the intersection of U.S. Highway 395 and California Highway 168; west and south along Highway 168 to the North Lake Road turnoff; west along the North Lake Road and the Paiute Pass Trail to the Inyo-Fresno county line; north along the Inyo-Fresno county line to the Mono-Fresno county line; north along the Mono-Fresno and Mono-Madera county lines to the junction of the Mono-Madera county line and California Highway 203 at Minaret Summit; southeast along Highway 203 to its junction with Highway 395; south along Highway 395 to the point of beginning.
- (B) Season: The season for additional hunt J-12 (Round Valley Junior Buck Hunt) shall open on the first Saturday in December and extend for 16 consecutive days.
 - (C) Bag and Possession Limit: One buck, forked horn (see subsection 351(a)) or better, per tag.
 - (D) Number of Tags: 10<u>-20</u>.
 - (E) Special Conditions:
 - 1. Only junior license holders shall apply (see subsection 708(a)(2)).
 - 2. Tagholders shall be accompanied by an adult chaperon 18 years of age or older while hunting. (35) J-13 (Los Angeles Junior Either-Sex Deer Hunt).
 - (A) Area: In that portion of Los Angeles County within Zone D-11 (see subsection 360(a)(10)(A)).
- (B) Season: The season for additional hunt J-13 (Los Angeles Junior Either-Sex Deer Hunt) shall open on the third Saturday in November and extend for 9 consecutive days.
 - (C) Bag and Possession Limit: One either-sex deer (see subsection 351(c)) per tag.
 - (D) Number of Tags: 4025-100.
 - (E) Special Conditions:
 - 1. Only junior license holders shall apply (see subsection 708(a)(2)).
 - 2. Tagholders shall be accompanied by an adult chaperon 18 years of age or older while hunting. (36) J-14 (Riverside Junior Either-Sex Deer Hunt).
 - (A) Area: In that portion of Riverside County within Zone D-19 (see subsection 360(a)(17)(A)).
- (B) Season: The season for additional hunt J-14 (Riverside Junior Either-Sex Deer Hunt) shall open on the third Saturday in November and extend for 9 consecutive days.
 - (C) Bag and Possession Limit: One either-sex deer (see subsection 351(c)) per tag.
 - (D) Number of Tags: 3015-75.
 - (E) Special Conditions:
 - 1. Only junior license holders shall apply (see subsection 708(a)(2)).
 - 2. Tagholders shall be accompanied by an adult chaperon 18 years of age or older while hunting.
 - (37) J-15 (Anderson Flat Junior Buck Hunt).
- (A) Area: In that portion of Zone D-6 in Mariposa and Tuolumne counties lying within a line beginning at the intersection of Highway 140 and Bull Creek Road at Briceburg; north on Bull Creek Road (U.S. Forest Service Road 2S05) to Greeley Hill Road; west on Greeley Hill Road to Smith Station Road (County Route J20); north on Smith Station Road to Highway 120 (near Burch Meadow); east on Highway 120 to the Yosemite National Park Boundary (near Big Oak-Flat Ranger Station); southeast along the Yosemite National Park Boundary; northwest along the Yosemite National Park Boundary to Highway 140 (at Redbud Campground); west on Highway 140 to the point of beginning.
- (B) Season: The season for additional hunt J-15 (Anderson Flat Junior Buck Hunt) shall open on the fourth Saturday in November and extend for nine consecutive days.
 - (C) Bag and Possession Limit: One buck, forked horn (see subsection 351(a)) or better, per tag.
 - (D) Number of Tags: 405-30.
 - (E) Special Conditions:
 - 1. Only junior license holders shall apply (see subsection 708(a)(2)).
 - 2. Tagholders shall be accompanied by an adult chaperon 18 years of age or older while hunting.

- (38) J-16 (Bucks Mountain-Nevada City Junior Either-Sex Deer Hunt).
- (A) Area: Excluding Butte, Colusa and Glenn Counties, in those portions of Nevada, Placer, Plumas, Sierra, Sutter and Yuba Counties within the area described as zone D-3 (see subsection 360(a)(4)(A)1).
- (B) Season: The season for additional hunt J-16 (Bucks Mountain-Nevada City Junior Either-Sex Deer Hunt) shall be concurrent with the zone D-3 general season as defined in subsection 360(a)(4)(B).
 - (C) Bag and Possession Limit: One either-sex deer (see subsection 351(c)) per tag.
 - (D) Number of Tags: 10-75.
 - (E) Special Conditions:
 - 1. Only junior license holders shall apply (see subsection 708(a)(2)).
 - 2. Tagholders shall be accompanied by an adult chaperon 18 years of age or older while hunting. (39) J-17 (Blue Canyon Junior Either-Sex Deer Hunt).
- (A) Area: Excluding Colusa County, in those portions of Nevada, Placer, Sacramento, Sutter, Yolo and Yuba Counties within the area described as zone D-4 (see subsection 360(a)(4)(A)2).
- (B) Season: The season for additional hunt J-17 (Blue Canyon Junior Either-Sex Deer Hunt) shall be concurrent with the zone D-4 general season as defined in subsection 360(a)(4)(B).
 - (C) Bag and Possession Limit: One either-sex deer (see subsection 351(c)) per tag.
 - (D) Number of Tags: 5-25.
 - (E) Special Conditions:
 - 1. Only junior license holders shall apply (see subsection 708(a)(2)).
 - 2. Tagholders shall be accompanied by an adult chaperon 18 years of age or older while hunting. (40) J-18 (Pacific-Grizzly Flat Junior Either-Sex Deer Hunt).
- (A) Area: Excluding Amador, Calaveras and Tuolumne Counties, in those portions of Alpine, El Dorado, Placer, Sacramento, San Joaquin, and Stanislaus counties within the area described as zone D-5 (see subsection 360(a)(4)(A)3).
- (B) Season: The season for additional hunt J-18 (Pacific-Grizzly Flat Junior Either-Sex Deer Hunt) shall be concurrent with the zone D-5 general season as defined in subsection 360(a)(4)(B).
 - (C) Bag and Possession Limit: One either-sex deer (see subsection 351(c)) per tag.
 - (D) Number of Tags: 10-75.
 - (E) Special Conditions:
 - 1. Only junior license holders shall apply (see subsection 708(a)(2)).
 - 2. Tagholders shall be accompanied by an adult chaperon 18 years of age or older while hunting.
 - (41) J-19 (Zone X-7a Junior Either-Sex Deer Hunt).
- (A) Area: In those portions of Lassen, Nevada, Plumas and Sierra Counties within the area described as zone X-7a (see subsection 360(b)(10)(A)).
- (B) Season: The season for additional hunt J-19 (Zone X-7a Junior Either-Sex Deer Hunt) shall be concurrent with the zone X-7a general season as defined in subsection 360(b)(10)(B).
 - (C) Bag and Possession Limit: One either-sex deer (see subsection 351(c)) per tag.
 - (D) Number of Tags: 2510-40.
 - (E) Special Conditions:
 - 1. Only junior license holders shall apply (see subsection 708(a)(2)).
 - 2. Tagholders shall be accompanied by an adult chaperon 18 years of age or older while hunting. (42) J-20 (Zone X-7b Junior Either-Sex Deer Hunt).
- (A) Area: In those portions of Nevada, Placer and Sierra Counties within the area described as zone X-7b (see subsection 360(b)(11)(A)).
- (B) Season: The season for additional hunt J-20 (Zone X-7b Junior Either-Sex Deer Hunt) shall be concurrent with the zone X-7b general season as described in subsection 360(b)(11)(B).
 - (C) Bag and Possession Limit: One either-sex deer (see subsection 351(c)) per tag.
 - (D) Number of Tags: <u>5-</u>20.
 - (E) Special Conditions:
 - 1. Only junior license holders shall apply (see subsection 708(a)(2)).
 - 2. Tagholders shall be accompanied by an adult chaperon 18 years of age or older while hunting. (43) J-21 (East Tehama Junior Either-Sex Deer Hunt).
- (A) Area: In that portion of Tehama County within the area described as zone C-4 (see subsection 360(a)(3)(A)4.).

- (B) Season: The season for additional hunt J-21 (East Tehama Junior Either-Sex Deer Hunt) shall open on the third Saturday in September and extend for 44 consecutive days.
 - (C) Bag and Possession Limit: One either-sex deer (see subsection 351(c)) per tag.
 - (D) Number of Tags: 50<u>20-80</u>.
 - (E) Special Conditions:
 - 1. Only junior license holder shall apply (see subsection 708(a)(2)).
 - 2. Tagholders shall be accompanied by an adult chaperon 18 years of age or older while hunting. (44) Conditions for Special Hunts.
- (A) When hunting on military reservations or private lands, hunters shall have in their possession a written permit signed by the landowner, which may specify where and when the permittee may hunt.
 - (B) When required, tagholders shall check in and check out of designated check stations.

(d) Fund-raising License Tags.

Fund-raising license tags (Golden Opportunity and Open Zone) for the taking of buck deer (as defined in subsection 351(a)) shall be offered for sale to raise funds for the management of deer through the Deer Herd Management Plan Implementation Program. Any resident or nonresident is eligible to purchase a fund-raising license tag. The sale price of a fund-raising license tag includes the fees for deer tag applications and for processing and issuing a hunting license. The purchaser shall be issued a hunting license and fund-raising license tag only after meeting the hunter education requirements for a hunting license.

- (1) Golden Opportunity Tag.
- (A) Area: Golden Opportunity tags shall be valid statewide.
- (B) Season: Golden Opportunity tags shall be valid beginning on the second Saturday in July and extend through December 31.
 - (C) Bag and Possession Limit: One buck, forked horn (see subsection 351(a)) or better, per tag.
 - (D) Number of Tags: 5.
 - (E) Special Conditions:
- 1. The holder of a Golden Opportunity tag may take deer using methods authorized in sections 353 and 354.
- 2. Fund-raising license tagholders who receive a deer tag pursuant to Section 708(a)(2) shall be allowed to exchange that tag under the provisions of subsection 708(a)(2)(F). Tagholders shall not be entitled to obtain more than two (2) deer tags as described in subsection 708(a)(2).
- 3. Tagholders shall report to the Regional Patrol Chief at the appropriate Department of Fish and Game Regional Headquarters prior to hunting as to the time and area they intend to hunt.
 - (2) Open Zone Tag.
 - (A) Area: Open Zone tags shall be valid in the areas as described in sections 360 and 361.
- (B) Season: Open Zone tags shall be valid during the authorized seasons described in sections 360 and 361.
 - (C) Bag and Possession Limit: One buck, forked horn (see subsection 351(a)) or better, per tag.
 - (D) Number of Tags: 5.
 - (E) Special Conditions:
- 1. The holder of an Open Zone tag shall meet any special conditions and take deer using the method of take described in sections 360 and 361.
- 2. Fund-raising license tagholders who receive a deer tag pursuant to Section 708(a)(2) shall be allowed to exchange that tag under the provisions of subsection 708(a)(2)(F). Tagholders shall not be entitled to obtain more than two (2) deer tags as described in subsection 708(a)(2).
- 3. Tagholders shall report to the Regional Patrol Chief at the appropriate Department of Fish and Game Regional Headquarters prior to hunting as to the time and area they intend to hunt.

Note: Authority: Sections 200, 202, 203, 220, 460, 3452, 3453 and 4334, Fish and Game Code. Reference: Sections 200, 202, 203, 203.1, 207, 458, 459, 460, 3452, 3453 and 4334, Fish and Game Code.

§ 361. Archery Deer Hunting.

- (a) Archery Hunting With General Deer Zone Tags. Deer may be taken during the archery season only with archery equipment specified in Section 354 as follows:
 - (1) Zone A.
 - (A) Area: As described in subsection 360(a)(1)(A)1. through 2.
- (B) Season: The archery deer season in Zone A-South Unit 110 and Zone A-North Unit 160 shall open on the second Saturday in July and extend for 23 consecutive days.
 - (C) Bag and Possession Limit: One buck, forked horn (see subsection 351(a)) or better per tag.
 - (2) B Zones.
 - (A) Zones B-1 through B-3, B-5 and B-6.
 - 1. Area: As described in subsection 360(a)(2)(A).
- 2. Season: The archery deer season in Zones B-1 through B-3, B-5 and B-6 shall open on the third Saturday in August and extend for 23 consecutive days.
 - 3. Bag and Possession Limit: One buck, forked horn (see subsection 351(a)) or better per tag.
 - (B) Zone B-4.
 - 1. Area: As described in subsection 360(a)(2)(A)4.
- 2. Season: The archery deer season in Zone B-4 shall open on the fourth Saturday in July and extend for 23 consecutive days.
- (3) C Zones (Note: see subsection 361(b) below for area-specific archery hunt A-1 (C Zones Archery Only Hunt)).
 - (4) D Zones.

5.

- (A) Zones D-3 through D-5.
- 1. Area: As described in subsection 360(a)(4)(A)1. through 3.
- 2. Season: The archery season in Zones D-3, D-4, and D-5 shall open on the third Saturday in August and extend for 23 days.
 - 3. Bag and Possession Limit: One buck, forked horn (see subsection 351(a)) or better per tag.
 - 4. Special Conditions: Hunters that possess a Zone D-3-5 tag may hunt in zones D-3, D-4, and D-
 - (B) Zones D-6 through D-10.
 - 1. Area: As described in subsection 360(a)(5)(A) through (9)(A).
- 2. Season: The archery season in zones D-6 through D-10 shall open on the third Saturday in August and extend for 23 days.
 - 3. Bag and Possession Limit: One buck, forked horn (see subsection 351(a)) or better per tag.
 - (C) Zones D-11, D-13 and D-15.
 - 1. Area: As described in subsection 360(a)(10)(A), (12)(A) and (14)(A), respectively.
- 2. Season: The archery season in Zones D-11, D-13 and D-15 shall open on the first Saturday in September and extend for 23 days.
 - 3. Bag and Possession Limit: One buck, forked horn (see subsection 351(a)) or better per tag.
- 4. Special Conditions: Hunters that possess a D-11, D-13, or D-15 tag may hunt in any, or all three of those zones.
 - (D) Zone D-12.
 - 1. Area: As described in subsection 360(a)(11)(A).
- 2. Season: The archery season in Zone D-12 shall open on the first Saturday in October and extend for 23 consecutive days.
 - 3. Bag and Possession Limit: One buck, forked horn (see subsection 351(a)) or better per tag.
 - (E) Zones D-14, D-16, D-17 and D-19.
 - 1. Area: As described in subsection 360(a)(13)(A), (15)(A), (16)(A) and (17)(A), respectively.
- 2. Season: The archery season in zones D-14, D-16, D-17 and D-19 shall open on the first Saturday in September and extend for 23 consecutive days.
- 3. Bag and Possession Limit: One buck, forked horn (see subsection 351(a)) or better per tag. (b) Archery Hunting With Area-specific Archery Tags. Deer may be taken only with archery equipment specified in Section 354, only during the archery seasons as follows:
 - (1) A-1 (C Zones Archery Only Hunt).

- (A) Area: Shall include all of Zones C-1, C-2, C-3, and C-4 as described in subsections 360(a)(3)(A)1 through 4.
 - (B) Season:
- 1. Zone C-1. The archery season for Zone C-1 shall open on the third Saturday in August and extend for 16 consecutive days.
- 2. Zone C-2. The archery season for Zone C-2 shall open on the third Saturday in August and extend for 23 consecutive days.
- 3. Zone C-3. The archery season for Zone C-3 shall open on the third Saturday in August and extend for 23 consecutive days.
- 4. Zone C-4. The archery season for Zone C-4 shall open on the third Saturday in August and extend for 16 consecutive days.
 - (C) Bag and Possession Limit: One buck, forked horn (see subsection 351(a)) or better per tag.
- (D) Number of Tags: 2,045150-3,000 A-1 (C Zones Archery Only Hunt) tags are valid in Zones C-1, C-2, C-3, and C-4 only during the archery season as specified above in subsections 361(b)(1)(B)1 through 4.
 - (2) A-3 (Zone X-1 Archery Hunt)
 - (A) Area: As described in subsection 360(b)(1)(A).
- (B) Season: The archery season for hunt A-3 (Zone X-1 Archery Hunt) shall open on the third Saturday in August and extend for 23 consecutive days.
 - (C) Bag and Possession Limit: One buck, forked horn (see subsection 351(a)) or better per tag.
 - (D) Number of Tags: 26550-1,000.
 - (3) A-4 (Zone X-2 Archery Hunt)
 - (A) Area: As described in subsection 360(b)(2)(A).
- (B) Season: The archery season for hunt A-4 (Zone X-2 Archery Hunt) shall open on the third Saturday in August and extend for 23 consecutive days.
 - (C) Bag and Possession Limit: One buck, forked horn (see subsection 351(a)) or better per tag.
 - (D) Number of Tags: 105-100.
 - (4) A-5 (Zone X-3a Archery Hunt).
 - (A) Area: As described in subsection 360(b)(3)(A).
- (B) Season: The archery season for hunt A-5 (Zone X-3a Archery Hunt) shall open on the third Saturday in August and extend for 23 consecutive days.
 - (C) Bag and Possession Limit: One buck, forked horn (see subsection 351(a)) or better per tag.
 - (D) Number of Tags: 3510-300.
 - (5) A-6 (Zone X-3b Archery Hunt).
 - (A) Area: As described in subsection 360(b)(4)(A).
- (B) Season: The archery season for hunt A-6 (Zone X-3b Archery Hunt) shall open on the third Saturday in August and extend for 23 consecutive days.
 - (C) Bag and Possession Limit: One buck, forked horn (see subsection 351(a)) or better per tag.
 - (D) Number of Tags: 9025-400.
 - (6) A-7 (Zone X-4 Archery Hunt).
 - (A) Area: As described in subsection 360(b)(5)(A).
- (B) Season: The archery season for hunt A-7 (Zone X-4 Archery Hunt) shall open on the third Saturday in August and extend for 23 consecutive days.
 - (C) Bag and Possession Limit: One buck, forked horn (see subsection 351(a)) or better per tag.
 - (D) Number of Tags: 40525-400.
 - (7) A-8 (Zone X-5a Archery Hunt).
 - (A) Area: As described in subsection 360(b)(6)(A).
- (B) Season: The archery season for hunt A-8 (Zone X-5a Archery Hunt) shall open on the third Saturday in August and extend for 23 consecutive days.
 - (C) Bag and Possession Limit: One buck, forked horn (see subsection 351(a)) or better per tag.
 - (D) Number of Tags: 2015-100.
 - (8) A-9 (Zone X-5b Archery Hunt).
 - (A) Area: As described in subsection 360(b)(7)(A).
- (B) Season: The archery season for hunt A-9 (Zone X-5b Archery Hunt) shall open on the third Saturday in August and extend for 23 consecutive days.
 - (C) Bag and Possession Limit: One buck, forked horn (see subsection 351(a)) or better per tag.

- (D) Number of Tags: 5-100.
- (9) A-11 (Zone X-6a Archery Hunt).
- (A) Area: As described in subsection 360(b)(8)(A).
- (B) Season: The archery season for hunt A-11 (Zone X-6a Archery Hunt) shall open on the third Saturday in August and extend for 23 consecutive days.
 - (C) Bag and Possession Limit: One buck, forked horn (see subsection 351(a)) or better per tag.
 - (D) Number of Tags: 5510-200.
 - (10) A-12 (Zone X-6b Archery Hunt).
 - (A) Area: As described in subsection 360(b)(9)(A).
- (B) Season: The archery season for hunt A-12 (Zone X-6b Archery Hunt) shall open on the third Saturday in August and extend for 23 consecutive days.
 - (C) Bag and Possession Limit: One buck, forked horn (see subsection 351(a)) or better per tag.
 - (D) Number of Tags: <u>17510-300</u>.
 - (11) A-13 (Zone X-7a Archery Hunt).
 - (A) Area: As described in subsection 360(b)(10)(A).
- (B) Season: The archery season for hunt A-13 (Zone X-7a Archery Hunt) shall open on the third Saturday in August and extend for 23 consecutive days.
 - (C) Bag and Possession Limit: One buck, forked horn (see subsection 351(a)) or better per tag.
 - (D) Number of Tags: 3010-200.
 - (12) A-14 (Zone X-7b Archery Hunt).
 - (A) Area: As described in subsection 360(b)(11)(A).
- (B) Season: The archery season for hunt A-14 (Zone X-7b Archery Hunt) shall open on the third Saturday in August and extend for 23 consecutive days.
 - (C) Bag and Possession Limit: One buck, forked horn (see subsection 351(a)) or better per tag.
 - (D) Number of Tags: 205-100.
 - (13) A-15 (Zone X-8 Archery Hunt).
 - (A) Area: As described in subsection 360(b)(12)(A).
- (B) Season: The archery season for hunt A-15 (Zone X-8 Archery Hunt) shall open on the third Saturday in August and extend for 23 consecutive days.
 - (C) Bag and Possession Limit: One buck, forked horn (see subsection 351(a)) or better per tag.
 - (D) Number of Tags: 255-100.
 - (14)A-16 (Zone X-9a Archery Hunt).
 - (A) Area: As described in subsection 360(b)(13)(A).
- (B) Season: The archery season for hunt A-16 (Zone X-9a Archery Hunt) shall open on the third Saturday in August and extend for 23 consecutive days.
 - (C) Bag and Possession Limit: One buck, forked horn (see subsection 351(a)) or better per tag.
 - (D) Number of Tags: 43050-500.
 - (15)A-17 (Zone X-9b Archery Hunt).
 - (A) Area: As described in subsection 360(b)(14)(A).
- (B) Season: The archery season for hunt A-17 (Zone X-9b Archery Hunt) shall open on the third Saturday in August and extend for 23 consecutive days.
 - (C) Bag and Possession Limit: One buck, forked horn (see subsection 351(a)) or better per tag.
 - (D) Number of Tags: 30050-500.
 - (16) A-18 (Zone X-9c Archery Hunt).
 - (A) Area: As described in subsection 360(b)(15)(A).
- (B) Season: The archery season forhunt A-18 (Zone X-9cArchery Hunt)shall open on the third Saturday in August and extend for 23 consecutive days.
 - (C) Bag and Possession Limit: One buck, forked horn (see subsection 351(a)) or better per tag.
 - (D) Number of Tags: 35050-500.
 - (17) A-19 (Zone X-10 Archery Hunt).
 - (A) Area: As described in subsection 360(b)(16)(A).
- (B) Season: The archery season forhunt A-19 (Zone X-10Archery Hunt)shall open on the third Saturday in August and extend for 16 consecutive days.
 - (C) Bag and Possession Limit: One buck, forked horn (see subsection 351(a)) or better per tag.
 - (D) Number of Tags: 12025-200.
 - (18) A-20 (Zone X-12 Archery Hunt).

- (A) Area: As described in subsection 360(b)(17)(A).
- (B) Season: The archery season forhunt A-20 (Zone X-12Archery Hunt)shall open on the third Saturday in August and extend for 23 consecutive days.
 - (C) Bag and Possession Limit: One buck, forked horn (see subsection 351(a)) or better per tag.
 - (D) Number of Tags: 1150-500.
 - (19) A-21 (Anderson Flat Archery Buck Hunt).
- (A) Area: In that portion of hunt Zone D-6 in Mariposa and Tuolumne counties lying within a line beginning at the intersection of Highway 140 and Bull Creek Road at Briceburg; north on Bull Creek Road (U.S. Forest Service Road 2S05) to Greeley Hill Road; west on Greeley Hill Road to Smith Station Road (County Route J20); north on Smith Station Road to Highway 120 (near Burch Meadow); east on Highway 120 to the Yosemite National Park Boundary (near Big Oak-Flat Ranger Station); southeast along the Yosemite National Park Boundary; northwest along the Yosemite National Park Boundary to Highway 140 (at Redbud Campground); west on Highway 140 to the point of beginning.
- (B) Season: The season for hunt A-21 (Anderson Flat Archery Buck Hunt) shall open on the second Saturday in November and extend for 14 consecutive days.
 - (C) Bag and Possession Limit: One buck, forked horn (see subsection 351(a)) or better, per tag.
 - (D) Number of Tags: 25-100.
 - (20) A-22 (San Diego Archery Either-Sex Deer Hunt).
 - (A) Area: That portion of San Diego County within Zone D-16 (see subsection 360(a)(15)(A)).
- (B) Season: The season for hunt A-22 (San Diego Archery Either-Sex Deer Hunt) shall open on the first Saturday in September and extend for 44 consecutive days, and reopen on the third Saturday in November and extend through December 31.
 - (C) Bag and Possession Limit: One either-sex deer (see subsection 351(c)) per tag.
 - (D) Number of Tags: 1,000200-1,500
 - (21) A-24 (Monterey Archery Either-Sex Deer Hunt).
 - (A) Area: All of Monterey County, except Fort Ord Military Reservation.
- (B) Season: The season for hunt A-24 (Monterey Archery Either-Sex Deer Hunt) shall open on the second Saturday in October and extend for 30 consecutive days.
 - (C) Bag and Possession Limit: One either-sex deer (see subsection 351(c)) per tag.
 - (D) Number of Tags: 10025-200.
 - (22)A-25 (Lake Sonoma Archery Either-Sex Deer Hunt).
- (A) Area: That portion of Sonoma County within the boundaries of the Lake Sonoma Area, U.S. Army Corps of Engineers (COE) property described as follows: Beginning at the intersection of Hot Springs Road and the COE boundary; east and south along the boundary line to the intersection with Brush Creek; west along the north bank of Brush Creek (shoreline) to the Dry Creek arm of Lake Sonoma; south along the shoreline of the Dry Creek arm to Smittle Creek; north along the COE property line to Dry Creek; east along the COE boundary across Cherry Creek, Skunk Creek, and Yorty Creek to the point of beginning.
- (B) Season: The season for hunt A-25 (Lake Sonoma Archery Either-Sex Deer Hunt) shall be open on Saturdays, Sundays and Mondays only, beginning on the first Saturday in October and extending for 24 consecutive days.
 - (C) Bag and Possession Limit: One either-sex deer (see subsection 351(c)) per tag.
 - (D) Number of Tags: 3520-75.
 - (E) Special Conditions:
 - 1. The use of dogs is prohibited.
- 2. Boats are required for all areas west of Cherry Creek (some 2/3 of the hunt area). Only cartop boats are allowed to launch from the Yorty Creek access.
 - (23)A-26 (Bass Hill Archery Buck Hunt).
- (A) Area: That portion of Lassen County within the area described as Zone X-6a (see subsection 360(b)(8)(A)).
- (B) Season: The season for hunt A-26 (Bass Hill Archery Buck Hunt) shall open on the third Saturday in November and extend for 23 consecutive days.
 - (C) Bag and Possession Limit: One buck, forked horn (see subsection 351(a)) or better, per tag.
 - (D) Number of Tags: 3010-100.
 - (24)A-27 (Devil's Garden Archery Buck Hunt).

- (A) Area: That portion of Modoc County within a line beginning at the intersection of the Malin Road (Modoc County 114) and the California/Oregon state line; east along the state line to the Crowder Flat Road; south along the Crowder Flat Road to the Blue Mountain Road (Modoc County 136); west on the Blue Mountain Road to the Blue Mountain-Mowitz Butte-Ambrose Road; south on the Blue Mountain-Mowitz Butte-Ambrose Road to Highway 139; north on Highway 139 to the Malin Road; north on the Malin Road to the point of beginning.
- (B) Season: The season for hunt A-27 (Devil's Garden Archery Buck Hunt) shall open on the fourth Saturday in October and extend for 16 consecutive days.
 - (C) Bag and Possession Limit: One buck, forked horn (see subsection 351(a)) or better, per tag.
 - (D) Number of Tags: 405-75.
 - (25)A-30 (Covelo Archery Buck Hunt).
- (A) Area: That portion of Mendocino County within a line beginning at the intersection of Highway 101 and the Humbolt-Mendocino county line; east along the Humbolt-Mendocino county line to the Trinity-Mendocino county line; east along Trinity-Mendocino county line to the Mendocino-Tehama county line; south on the Mendocino-Tehama county line to the Mendocino-Glenn county line; south on the Mendocino-Lake county line; west and south on the Mendocino-Lake county line to the Main Eel River; west and north on the Main Eel River to the Hearst-Willits Road; southwest on the Hearst-Willits Road to Commercial Avenue; west on Commercial Avenue to Highway 101; north on Highway 101 to the point of beginning.
- (B) Season: The season for hunt A-30 (Covelo Archery Buck Hunt) shall open on the second Saturday in November and extend for sixteen consecutive days.
 - (C) Bag and Possession Limit: One buck, forked horn (see subsection 351(a)) or better, per tag.
 - (D) Number of Tags: 4020-100.
 - (26)A-31 (Los Angeles Archery Either-Sex Deer Hunt).
 - (A) Area: That portion of Los Angeles County within Zone D-11 (see subsection 360(a)(10)(A)).
- (B) Season: The season for hunt A-31 (Los Angeles Archery Either-Sex Deer Hunt) shall open on the fourth Saturday in September and extend through December 31.
 - (C) Bag and Possession Limit: One either-sex deer (see subsection 351(b)) per tag.
 - (D) Number of Tags: 1,000200-1,500.
 - (27) A-32 (Ventura/Los Angeles Late Season Archery Either-Sex Deer Hunt).
- (A) Area: In those portions of Los Angeles and Ventura counties within the area described as the A Zone (see subsection 360(a)(1)(A)).
- (B) Season: The season for hunt A-32 (Ventura/Los Angeles Late Season Archery Either-Sex Deer Hunt) shall open on the second Saturday in November and extend for 23 consecutive days.
 - (C) Bag and Possession Limit: One either-sex deer (see subsection 351(bc)) per tag.
 - (D) Number of Tags: 25050-300.
 - (28) A-33 (Fort Hunter Liggett Late Season Archery Either-Sex Deer Hunt).
- (A) Area: That portion of Monterey County lying within the exterior boundaries of the Hunter Liggett Military Reservation, except as restricted by the Commanding Officer.
- (B) Season: The season for hunt A-33 (Fort Hunter Liggett Late Season Archery Either-Sex Deer Hunt) shall be open on Saturdays, Sundays and holidays only beginning the first Saturday in October and continuing through the Veteran's Day holiday, except if rescheduled by the Commanding Officer with Department concurrence between the season opener and December 31.
 - (C) Bag and Possession Limit: One either-sex deer (see subsection 351(c)) per tag.
 - (D) Number of Tags: 50 (25 military and 25 general public).
- (E) Special Conditions: In the event the Commanding Officer cancels the hunt, A-33 tagholders will only have the option of exchanging the unused tag for any remaining deer tag or receiving a refund.

 (c) Archery Hunting with Archery Only Tags. Deer may be taken only with archery equipment specified in Section 354, during the archery seasons and general seasons as follows:
- (1) Number of Archery Only Tags Permitted. A person may obtain an archery only tag using a one-deer tag application and a second archery only tag using a second deer tag application.
- (2) Zones in Which Archery Only Tags are Valid. An archery only tag is valid for hunt G-10, and during the archery season and general season in all zones except C-1 through C-4 and X-1 through X-12.
 - (3) Areas: As described in subsections 360(a) and (c).
- (4) Seasons: The archery season and general seasons are provided in subsection 361(a) above and in subsections 360(a) and (c).

- (5) Bag and Possession Limit: All bag and possession limits per zone are the same as those described in subsections 360(a) and (c).
- (d) Hunting Area Limitations. Archers not in possession of an archery only tag may hunt only in the zone, zones, or areas for which they have a general tag or an area-specific archery tag. (Refer to subsection 361(c)(2) for zones in which archery only tags are valid).
- (e) Crossbow Prohibition. Except as provided in subsection 354(j), crossbows may not be used during any archery season or during the general season when using an archery only tag.

Note: Authority cited: Sections 200, 202, 203, 220 and 4370, Fish and Game Code. Reference: Sections 200, 202, 203, 203.1, 207 and 4370, Fish and Game Code.

APPENDIX 2

ZONE SPECIFIC HUNT ALTERNATIVE TABLES

Appendix tables 2-1 through 2-32 include zone specific hunt alternatives for the Proposed Project, High Kill Alternative 2, and Low Kill Alternative 3. In the case of Zones B-1 through B-6; C-1 through C-4; D-3 through D-5; and D-11, D-13 and D-15 they are combined. Each zone/hunt is described in detail in Appendix 1 as the Proposed Project. The overall effect of the Proposed Project, High Kill and Low Kill Alternatives are analyzed and presented in Appendix 3.

A ZONE HUNT ALTERNATIVES

2007	Appendix 2-1 2007 A Zone Hunt Alternatives for Proposed Project, High Kill and Low Kill Alternatives			
Hunts	Proposed Project (Alternative 1)	High Kill (Alternative 2)	Low Kill (Alternative 3)	
Zone A	Tag range 30,000-65,000	Lengthen season to 51 consecutive days	Shorten season to 37 consecutive days	
A-24	Tag range 25-200	Lengthen season to 37 consecutive days	Shorten season to 23 consecutive days	
A-25	Tag range 20-75	Lengthen season to 30 consecutive days	Shorten season to 16 consecutive days	
A-32	Tag range 50-300	Lengthen season to 30 consecutive days	Shorten season to 16 consecutive days	
A-33	Tag quota 50 (25 military and 25 general public)	No change	No change	
G-8	Tag quota 20 (10 military and 10 general public)	No change	No change	
G-9	Tag quota 30 (15 military/ 15 general public)	No change	No change	
G-11	Tag quota 500 (military and Department of Defense employees only)	No change	No change	
G-21	Tag range 25-100	Lengthen season to 30 consecutive days	Shorten season to 16 consecutive days	
J-1	Tag range 10-25 (either-sex)	Lengthen season to 9 consecutive days	Modify bag to antlerless deer	
J-10	Tag quota 85 (10 military and 75 general public)	No change	No change	
MA-1	Tag range 20-150	Lengthen season to 23 consecutive days	Shorten season to 9 consecutive days	
MA-3	Tag range 20-150	Lengthen season to 23 consecutive days	Shorten season to 9 consecutive days	
PLMs	Tag range: 50-150 buck, 5- 100 antlerless, 50-150 either-sex	Tag range: 151-300 buck, 101-300 antlerless, 151-300 either-sex	Tag range: 0-49 buck, 0-5 antlerless, 0-49 either-sex	

B ZONE HUNT ALTERNATIVES

2007 B	Appendix 2-2 2007 B Zones Hunt Alternatives for Proposed Project, High Kill and Low Kill Alternatives			
Hunts	Proposed Project (Alternative 1)	High Kill (Alternative 2)	Low Kill (Alternative 3)	
B Zones	Tag range 35,000-65,000	Tag range 65,001-70,000	Tag range 25,000-34,999	
Zone B-1	Season of 37 consecutive days	Lengthen season to 44 consecutive days	Shorten season to 30 consecutive days	
Zone B-2	Season of 37 consecutive days	Lengthen season to 44 consecutive days	Shorten season to 30 consecutive days	
Zone B-3	Season of 37 consecutive days	Lengthen season to 44 consecutive days	Shorten season to 30 consecutive days	
Zone B-4	Season of 37 consecutive days	Lengthen season to 44 consecutive days	Shorten season to 30 consecutive days	
Zone B-5	Season of 37 consecutive days	Lengthen season to 44 consecutive days	Shorten season to 30 consecutive days	
Zone B-6	Season of 30 consecutive days	Lengthen season to 37 consecutive days	Shorten season to 23 consecutive days	
A-30	Tag range 20-100	Lengthen season to 23 consecutive days	Shorten season to 9 consecutive days	
J-4	Tag range 15-50	Lengthen season to 16 consecutive days	Shorten season to 2 consecutive days	
M-11	Tag range 20-200	Lengthen season to 23 consecutive days	Shorten season to 9 consecutive days	
PLMs	Tag range: 150-350 buck; 50-200 antlerless; 50-200 either-sex	Tag range: 351-500 buck; 201-300 antlerless, 201-300 either-sex	Tag range: 10-149 buck, 10-49 antlerless, 10-49 either-sex	

C ZONE HUNT ALTERNATIVES

Appendix 2-3 2007 C Zones Hunt Alternatives for Proposed Project, High Kill and Low Kill Alternatives			
Hunts	Proposed Project (Alternative 1)	High Kill (Alternative 2)	Low Kill (Alternative 3)
C Zone	Tag range 5,000-15,000	Tag range 15,001-20,000	Tag range 2,000-4,999
Zone C-1	Season beginning third Saturday in September and extending for 30 consecutive days	Lengthen season to 37 consecutive days	Shorten season to 23 consecutive days
Zone C-2	Season beginning third Saturday in September and extending for 37 consecutive days	Lengthen season to 44 consecutive days	Shorten season to 30 consecutive days
Zone C-3	Season beginning third Saturday in September and extending for 37 consecutive days	Lengthen season to 44 consecutive days	Shorten season to 30 consecutive days
Zone C-4	Season beginning third Saturday in September and extending for 16 consecutive days	Lengthen season to 23 consecutive days	Shorten season to 9 consecutive days
A-1	Tag range 150-3,000	Lengthen seasons in zones C-1 and C-4 to 23 consecutive days	Shorten seasons in zones C-1 through C-4 to 9 consecutive days
G-1	Tag range 500-5,000 and 9 consecutive day season	Lengthen season to 16 consecutive days	Move 9 consecutive day season two weeks earlier
J-3	Tag range 15-30	Lengthen season to 9 consecutive days	Tag range 5-14
J-21	Tag range 20-80	Move season beginning two weeks later	Move season beginning two weeks earlier
PLMs	Tag range 50-100 buck, 5-50 antlerless, 5-50 eithersex	Tag range 101-300 buck, 51-100 antlerless, 51-100 either-sex	Tag range 5-49 buck, 0-4 antlerless, 0-4 either-sex

D ZONE HUNT ALTERNATIVES

Appendix 2-4 2007 Zones D3, D-4 and D-5 Hunt Alternatives for Proposed Project, High Kill and Low Kill Alternatives			
Hunts	Proposed Project (Alternative 1)	High Kill (Alternative 2)	Low Kill (Alternative 3)
Zones D-3, D-4, and D-5 Combined	Tag range 30,000-40,000	Tag range 40,001-45,000	Tag range 25,000-29,999
Zone D-3	Season beginning fourth Saturday in September and extending for 37 consecutive days	Lengthen season to 44 consecutive days	Shorten season to 23 consecutive days
Zone D-4	Season beginning fourth Saturday in September and extending for 37 consecutive days	Lengthen season to 44 consecutive days	Shorten season to 23 consecutive days
Zone D-5	Season beginning fourth Saturday in September and extending for 37 consecutive days	Lengthen season to 44 consecutive days	Shorten season to 23 consecutive days
Late Season Archery Hunt in Zone D-3	No hunt	Sixteen consecutive day season beginning the Saturday after the close of general season and tag range of 51-100 tags	Nine consecutive day season beginning the Saturday after the close of general season and tag range of 25-50 tags
Late Season Archery Hunt in Zone D-4	No hunt	Sixteen consecutive day season beginning the Saturday after the close of general season and tag range of 21-50 tags	Nine consecutive day season beginning the Saturday after the close of general season and tag range of 10-20 tags
Late Season Archery Hunt in Zone D-5	No hunt	Sixteen consecutive day season beginning the Saturday after the close of general season and tag range of 51-100 tags	Nine consecutive day season beginning the Saturday after the close of general season and tag range of 25-50 tags
G-7	20 military only tags	No change	No change
G-12	Tag range 10-50	Lengthen season to 16 consecutive days	Shorten season to 2 consecutive days

Appendix 2-4 2007 Zones D3, D-4 and D-5 Hunt Alternatives for Proposed Project, High Kill and Low Kill Alternatives Proposed Project High Kill Low Kill Hunts (Alternative 2) (Alternative 3) (Alternative 1) Move season close date G-19 Tag range 10-50 Tag range 66-100 from December 31 to November 30 Lengthen season to 30 Shorten season to 16 J-8 Tag range 10-20 consecutive days consecutive days Lengthen season to 16 Shorten season to 2 J-9 Tag range 5-10 consecutive days consecutive days Season beginning first Season beginning fourth Tag range 10-75 and Saturday in November and Saturday in September season concurrent with 37 J-16 and extending 23 extending 37 consecutive day general season consecutive days days Season beginning first Season beginning fourth Tag range 5-25 and season Saturday in November and Saturday in September J-17 concurrent with 37 day extending 37 consecutive and extending 23 general season consecutive days days Season beginning first Season beginning fourth Tag range 10-75 and Saturday in November and Saturday in September J-18 season concurrent with 37 extending 37 consecutive and extending 23 day general season days consecutive days Tag range: 10-100 buck, 50-Tag range: 101-200 buck, Tag range: 0-9 buck, 0-49 200 antierless, 25-100 201-300 antlerless, 101-200 **PLMs** antlerless, 0-24 either-sex either-sex either-sex

2007 Zon	Appendix 2-5 2007 Zone D-6 Hunt Alternatives for Proposed Project, High Kill and Low Kill Alternatives			
Hunts	Proposed Project (Alternative 1)	High Kill (Alternative 2)	Low Kill (Alternative 3)	
Zone D-6	Tag range 6,000-16,000	Lengthen season to 51 consecutive days	Shorten season to 37 consecutive days	
A-21	Tag range 25-100	Lengthen season to 23 consecutive days	Shorten season to 9 consecutive days	
G-37	Tag range 25-50	Lengthen season to 16 consecutive days	Shorten season to 2 consecutive days	
J-15	Tag range 5-30	Lengthen season to 16 consecutive days	Shorten season to 2 consecutive days	

Appendix 2-6				
Hunts	2007 Zone D-7 Hunt Alternatives for Proposed Project, High Kill and Low Kill Alternatives Hunts Proposed Project (Alternative 1) High Kill (Alternative 2) (Alternative 3)			
Zone D-7	Tag range 4,000-10,000	Lengthen season to 51 consecutive days	Shorten season to 37 consecutive days	

Appendix 2-7 2007 Zone D-8 Hunt Alternatives for Proposed Project, High Kill and Low Kill Alternatives				
Hunts	Hunts Proposed Project High Kill Low Kill (Alternative 1) (Alternative 2) (Alternative 3)			
Zone D-8	Tag range 5,000-10,000	Lengthen season to 37 consecutive days	Shorten season to 23 consecutive days	
G-6	Tag range 25-100	Lengthen season to 16 consecutive days	Shorten season to 2 consecutive days	

Appendix 2-8				
2007 Zon	2007 Zone D-9 Hunt Alternatives for Proposed Project, High Kill and Low Kill Alternatives			
Hunts	Proposed Project (Alternative 1)	High Kill (Alternative 2)	Low Kill (Alternative 3)	
Zone D-9	Tag range 1,000-2,500	Lengthen season to 37 consecutive days	Shorten season to 23 consecutive days	

Appendix 2-9 2007 Zone D-10 Hunt Alternatives for Proposed Project, High Kill and Low Kill Alternatives				
Hunts	Hunts Proposed Project High Kill Low Kill (Alternative 1) (Alternative 2) (Alternative 3)			
Zone D-10	Tag range 400-800	Lengthen season to 37 consecutive days	Shorten season to 23 consecutive days	
PLMs	Tag range: 100-300 buck, 50-200 antlerless, 100-200 either-sex	Tag range: 301-400 buck, 201-300 antlerless, 201-300 either-sex	Tag range: 10-99 buck, 10-49 antlerless, 10-99 either-sex	

2007 Z	Appendix 2-10 2007 Zone D-11, D-13 and D-15 Hunt Alternatives for Proposed Project, High Kill and Low Kill Alternatives				
Hunts	Proposed Project (Alternative 1)	High Kill (Alternative 2)	Low Kill (Alternative 3)		
D-11	Tag range 2,500-6,000	Tag range 6,001-7,000	Tag range 1,500-2,499		
D-13	Tag range 2,000-5,000	Tag range 5,001-6,000	Tag range 1,500-1,999		
D-15	Tag range 500-2,000	Tag range 2,001-2,500	Tag range 100-499		
D-11	Archery Season - First Saturday in September	Archery Season - Second Saturday in September	Archery Season -First Saturday in August		
D-13	Archery Season - First Saturday in September	Archery Season - Second Saturday in September	Archery Season -First Saturday in August		

2007 Z	Appendix 2-10 2007 Zone D-11, D-13 and D-15 Hunt Alternatives for Proposed Project, High Kill and Low Kill Alternatives				
Hunts	Proposed Project (Alternative 1)	High Kill (Alternative 2)	Low Kill (Alternative 3)		
D-15	Archery Season - First Saturday in September	Archery Season - Second Saturday in September	Archery Season -First Saturday in August		
A-31	Tag range 200-1,500	Tag range 100-199	Tag range 1,501-2,500		
G-10	Tag quota 400 military only	No change	No change		
J-13	Tag range 25-100	Lengthen season to 15 consecutive days	Shorten season to 3 consecutive days		
M-7	Tag range 50-150	Lengthen season to 23 consecutive days	Tag range 10-49		
PLMs	Tag range: 50-100 buck, 50-200 antlerless, 50-300 eithersex	Tag range: 101-200 buck, 201-300 antlerless, 301-400 either-sex	Tag range: 10-49 buck, 10-49 antlerless, 10-49 eithersex		

Appendix 2-11				
2007 Zone D-12 Hunt Alternatives for Proposed Project, High Kill and Low Kill Alternatives				
Hunts	Hunts Proposed Project High Kill Low Kill (Alternative 1) (Alternative 2) (Alternative 3)			
Zone D-12	Tag range 100-1,500	Lengthen season to 30 consecutive days	Shorten season to 16 consecutive days	

Appendix 2-12 2007 Zone D-14 Hunt Alternatives for Proposed Project, High Kill and Low Kill Alternatives				
Hunts	Proposed Project (Alternative 1)	High Kill (Alternative 2)	Low Kill (Alternative 3)	
Zone D-14	Tag range 2,000-3,500	Lengthen season to 37 consecutive days	Shorten season to 23 consecutive days	
J-11	Tag range 10-50	Lengthen season to 16 consecutive days	Shorten season to 2 consecutive days	
PLMs	Tag range 10-20 buck	Tag range 21-30 buck	Tag range 0-9 buck	

2007 Zone	Appendix 2-13 2007 Zone D-16 Hunt Alternatives for Proposed Project, High Kill and Low Kill Alternatives				
Hunts	Proposed Project (Alternative 1)	High Kill (Alternative 2)	Low Kill (Alternative 3)		
Zone D-16	Tag range 1,000-3,500	Lengthen season to 37 consecutive days	Shorten season to 23 consecutive days		
A-22	Tag range 200-1,500	Open the season on the last Saturday in August for 51 consecutive days	Eliminate second half of season		
G-13	Tag range 50-300	Lengthen season to 30 consecutive days	Shorten season to 16 consecutive days		
M-6	Tag range 25-100	Open the season 2 weeks earlier on the first Saturday in December	Open season 1 week later on the fourth Saturday in December		

Appendix 2-14			
2007 Zone D-17 Hunt Alternatives for Proposed Project, High Kill and Low Kill Alternatives			
Hunts	Proposed Project (Alternative 1)	High Kill (Alternative 2)	Low Kill (Alternative 3)
Zone D-17	Tag range 100-800	Lengthen season to 30 consecutive days	Shorten season to 16 consecutive days

Appendix 2 – Continued

Appendix 2-15 2007 Zone D-19 Hunt Alternatives for Proposed Project, High Kill and Low Kill Alternatives			
Hunts	Proposed Project (Alternative 1)	High Kill (Alternative 2)	Low Kill (Alternative 3)
Zone D-19	Tag range 500-2,000	Lengthen season to 37 consecutive days	Shorten season to 23 consecutive days
J-14	Tag range 15-75	Lengthen season to 16 consecutive days	Shorten season to 2 consecutive days

X ZONE HUNT ALTERNATIVES

Appendix 2-16 2007 Zone X-1 Hunt Alternatives for Proposed Project, High Kill and Low Kill Alternatives			
Hunts	Proposed Project (Alternative 1)	High Kill (Alternative 2)	Low Kill (Alternative 3)
Zone X-1	Tag range 1,000-6,000	Move season opener 2 weeks later	Move season opener 2 weeks earlier
Section 554	Tag range 0-100		
A-3	Tag range 50-1,000	Lengthen season to 30 consecutive days	Shorten season to 16 consecutive days
PLMs	Tag range 5-10 buck	Tag range 11-20 buck	Tag range 1-4 buck

Appendix 2-17			
2007 Zon	e X-2 Hunt Alternatives for	Proposed Project, High Kill a	and Low Kill Alternatives
Hunts	Proposed Project (Alternative 1)	High Kill (Alternative 2)	Low Kill (Alternative 3)
Zone X-2	Tag range 50-500	Lengthen season to 23 consecutive days	Shorten season to 9
Section 554	Tag range 0-20		consecutive days
A-4	Tag range 5-100	Lengthen season to 30 consecutive days	Shorten season to 16 consecutive days
A-27	Tag range 5-75	Lengthen season to 23 consecutive days	Shorten season to 9 consecutive days
M-9	Tag range 5-100	Lengthen season to 23 consecutive days	Shorten season to 9 consecutive days
PLMs	Tag range 5-10 buck	Tag range 11-20 buck	Tag range 1-4 buck

2007 Zone	Appendix 2-18 2007 Zone X-3a Hunt Alternatives for Proposed Project, High Kill and Low Kill Alternatives				
Hunts	Proposed Project (Alternative 1)	High Kill (Alternative 2)	Low Kill (Alternative 3)		
Zone X-3a	Tag range 100-1,200	Lengthen season to 23 consecutive days	Shorten season to 9		
Section 554	Tag range 0-50		consecutive days		
A-5	Tag range 10-300	Lengthen season to 30 consecutive days	Shorten season to 16 consecutive days		
PLMs	Tag range: 10-50 buck, 10-100 antlerless	Tag range: 51-75 buck, 101-200 antlerless	Tag range: 1-9 buck, 1-9 antlerless		

Appendix 2-19			
2007 Zone 2	X-3b Hunt Alternatives for	Proposed Project, High Kill a	and Low Kill Alternatives
Hunts	Proposed Project (Alternative 1)	High Kill (Alternative 2)	Low Kill (Alternative 3)
Zone X-3b	Tag range 200-3,000	Lengthen season to 23 consecutive days	Shorten season to 9 consecutive days
Section 554	Tag range 0-50		
A-6	Tag range 25-400	Lengthen season to 30 consecutive days	Shorten season to 16 consecutive days
PLMs	Tag range: 10-50 buck, 10-100 antlerless, 10-100 either-sex	Tag range: 51-75 buck, 101-200 antlerless, 101-200 either-sex	Tag range: 1-9 buck, 1-9 antlerless, 1-9 either-sex

Appendix 2-20 2007 Zone X-4 Hunt Alternatives for Proposed Project, High Kill and Low Kill Alternatives			
Hunts	Proposed Project (Alternative 1)	High Kill (Alternative 2)	Low Kill (Alternative 3)
Zone X-4	Tag range 100-1,200	Lengthen season to 23	Shorten season to 9
Section 554	Tag range 0-50	consecutive days	consecutive days
A-7	Tag range 25-400	Lengthen season to 30 consecutive days	Shorten season to 16 consecutive days
PLMs	Tag range 5-10 buck	Tag range 11-20 buck	Tag range 1-4 buck

Appendix 2-21 2007 Zone X-5a Hunt Alternatives for Proposed Project, High Kill and Low Kill Alternatives			
Hunts	Proposed Project (Alternative 1)	High Kill (Alternative 2)	Low Kill (Alternative 3)
Zone X-5a	Tag range 25-200	Lengthen season to 23 consecutive days	Shorten season to 9 consecutive days
Section 554	Tag range 0-20		
A-8	Tag range 15-100	Lengthen season to 30 consecutive days	Shorten season to 16 consecutive days
M-4	Tag range 5-50	Lengthen season to 16 consecutive days	Shorten season to 2 consecutive days
PLMs	Tag range: 10-50 buck, 10-50 antlerless	Tag range: 51-75 buck, 51- 200 antlerless	Tag range: 0-9 buck, 0-9 antlerless

2007 Zone	Appendix 2-22 2007 Zone X-5b Hunt Alternatives for Proposed Project, High Kill and Low Kill Alternatives			
Hunts	Proposed Project (Alternative 1)	High Kill (Alternative 2)	Low Kill (Alternative 3)	
Zone X-5b	Tag range 50-500	Lengthen season to 23 consecutive days	Shorten season to 9	
Section 554	Tag range 0-20		consecutive days	
A-9	Tag range 5-100	Lengthen season to 30 consecutive days	Shorten season to 16 consecutive days	
M-5	Tag range 5-50	Lengthen season to 16 consecutive days	Shorten season to 2 consecutive days	
PLMs	Tag range: 10-75 buck, 10-100 antlerless	Tag range: 76-100 buck, 101-200 antlerless	Tag range: 0-9 buck, 0-9 antlerless	

Appendix 2-23			
2007 Zone	X-6a Hunt Alternatives for	Proposed Project, High Kill a	nd Low Kill Alternatives
Hunts	Proposed Project (Alternative 1)	High Kill (Alternative 2)	Low Kill (Alternative 3)
Zone X-6a	Tag range 100-1,200	Lengthen season to 23 consecutive days	Shorten season to 9
Section 554	Tag range 0-25		consecutive days
A-11	Tag range 10-200	Lengthen season to 30 consecutive days	Shorten season to 16 consecutive days
A-26	Tag range 10-100	Lengthen season to 30 consecutive days	Shorten season to 16 consecutive days
M-8	Tag range 5-50	Lengthen season to 16 consecutive days	Shorten season to 2 consecutive days

2007 Zone 2	Appendix 2-24 2007 Zone X-6b Hunt Alternatives for Proposed Project, High Kill and Low Kill Alternatives						
Hunts Proposed Project High Kill Low Kill (Alternative 1) (Alternative 2) (Alternative 3)							
Zone X-6b	Tag range 100-1,200	Lengthen season to 23	Shorten season to 9				
Section 554	Tag range 0-25	consecutive days	consecutive days				
A-12	Tag range 10-300	Lengthen season to 30 consecutive days	Shorten season to 16 consecutive days				
M-3	Tag range 10-75	Lengthen season to 16 consecutive days	Shorten season to 2 consecutive days				

Appendix 2-25 2007 Zone X-7a Hunt Alternatives for Proposed Project, High Kill and Low Kill Alternatives						
Hunts	Proposed Project High Kill Low Kill (Alternative 1) (Alternative 2) (Alternative 3)					
Zone X-7a	Tag range 50-500	Lengthen season to 23	Shorten season to 9			
Section 554	Tag range 0-25	consecutive days	consecutive days			
A-13	Tag range 10-200	Lengthen season to 30 consecutive days	Shorten season to 16 consecutive days			
J-19	Tag range 10-40 and season concurrent with 16 day general season	Lengthen season to 23 consecutive days	Shorten season to 9 consecutive days			

2007 Zone	Appendix 2-26 2007 Zone X-7b Hunt Alternatives for Proposed Project, High Kill and Low Kill Alternatives						
Hunts	Proposed Project High Kill Low Kill (Alternative 1) (Alternative 2) (Alternative 3)						
Zone X-7b	Tag range 25-200	Lengthen season to 23	Shorten season to 9				
Section 554	Tag range 0-25	consecutive days	consecutive days				
A-14	Tag range 5-100	Lengthen season to 30 consecutive days	Shorten season to 16 consecutive days				
J-20	Tag range 5-20 and season concurrent with 16 day general season	Lengthen season to 23 consecutive days	Shorten season to 9 consecutive days				

2007 Zone	Appendix 2-27 2007 Zone X-8 Hunt Alternatives for Proposed Project, High Kill and Low Kill Alternatives						
Hunts	Hunts Proposed Project High Kill Low Kill (Alternative 1) (Alternative 2) (Alternative 3)						
Zone X-8	Tag range 100-750	Lengthen season to 23	Shorten season to 9				
Section 554	Tag range 0-50	consecutive days	consecutive days				
A-15	Tag range 5-100	Lengthen season to 30 consecutive days	Shorten season to 16 consecutive days				
J-7	Tag range 10-50	Lengthen season to 16 consecutive days	Shorten season to 2 consecutive days				

	Appendix 2-28						
2007 Zone	2007 Zone X-9a Hunt Alternatives for Proposed Project, High Kill and Low Kill Alternatives						
Hunts	Proposed Project High Kill Low Kill (Alternative 1) (Alternative 2) (Alternative 3)						
Zone X-9a	Tag range 100-1,200	Lengthen season to 30 consecutive days	Shorten season to 16 consecutive days				
A-16	Tag range 50-500 Lengthen season to 30 consecutive days		Shorten season to 16 consecutive days				
G-39	Tag range 5-150 and 16 consecutive day season	Lengthen season to 23 consecutive days	Shorten season to 9 consecutive days				
J-12	Tag range 10-20	Lengthen season to 23 consecutive days	Shorten season to 9 consecutive days				

	Appendix 2-29						
2007 Zone X-9b Hunt Alternatives for Proposed Project, High Kill and Low Kill Alternatives							
Hunts	Hunts Proposed Project High Kill Low Kill (Alternative 1) (Alternative 2) (Alternative 3)						
Zone X-9b	Tag range 100-600	Lengthen season to 30 consecutive days	Shorten season to 16 consecutive days				
A-17	Tag range 50-500	Lengthen season to 30 consecutive days	Shorten season to 16 consecutive days				
G-3	Tag range 5-50	Lengthen season to 23 consecutive days	Shorten season to 9 consecutive days				

	Appendix 2-30						
2007 Zone	2007 Zone X-9c Hunt Alternatives for Proposed Project, High Kill and Low Kill Alternatives						
Hunts	ts Proposed Project High Kill Low Kill (Alternative 1) (Alternative 2) (Alternative 3)						
Zone X-9c	Tag range 100-600	Lengthen season to 30 consecutive days	Shorten season to 16 consecutive days				
A-18	Tag range 50-500	Lengthen season to 30 consecutive days	Shorten season to 16 consecutive days				

Appendix 2-31 2007 Zone X-10 Hunt Alternatives for Proposed Project, High Kill and Low Kill Alternatives					
Hunts Proposed Project High Kill Low Kill (Alternative 1) (Alternative 2) (Alternative 3)					
Zone X-10	Tag range 100-600	Lengthen season to 23 consecutive days	Shorten season to 9 consecutive days		
A-19	Tag range 25-200	Lengthen season to 23 consecutive days	Shorten season to 9 consecutive days		
G-38	Tag range 50-300	Lengthen season to 23 consecutive days	Shorten season to 9 consecutive days		

	Appendix 2-32						
2007 Zone 2	2007 Zone X-12 Hunt Alternatives for Proposed Project, High Kill and Low Kill Alternatives						
Hunts Proposed Project High Kill Low Kill (Alternative 1) (Alternative 2) (Alternative 3)							
Zone X-12	Tag range 100-1,200	Lengthen season to 30 consecutive days	Shorten season to 16 consecutive days				
A-20	Tag range 50-500	Lengthen season to 30 consecutive days	Shorten season to 16 consecutive days				

APPENDIX 3

POPULATION ANALYSIS TABLES

Appendix tables 3-1 through 3-45 contain results of zone specific and statewide population modeling including: 2006 estimated population and harvest and 2007 estimated post-season buck and fawn ratios, population, hunter kill and harvest buffers for 2007 proposed project, and high and low kill alternatives.

Zone A Population Analysis – 2006 Estimated Population and Harvest and 2007 Estimated Post-Season Buck and Fawn Ratios, Population, Hunter Kill and Harvest Buffers for 2007 Proposed Project, and High and Low Kill Alternatives.

	Estimated Post- Season Ratios		Estimated	Estimated Hunter Kill		Harvest Buffer	
	Bucks	Pre-Season		Bucks	Does	Bucks	Does
2006	N/A	N/A	121,660	9304	119	N/A	N/A
Proposed Project	26	52	110,580	9304	119	3052	216
Alternative 2 High Kill (HK)	24	50	110,580	10903	224	1453	111
Alternative 3 Low Kill (LK)	28	48	110,580	8431	28	3925	307

Appendix 3-2

Zone B-1 Population Analysis – 2006 Estimated Population and Harvest and 2007 Estimated Post-Season Buck and Fawn Ratios, Population, Hunter Kill and Harvest Buffers for 2007 Proposed Project, and High and Low Kill Alternatives.

	Estimated Post- Season Ratios		Estimated	Estimated Hunter Kill		Harvest Buffer	
	Bucks	Fawns	Pre-Season Population	Bucks	Does	Bucks	Does
2006	N/A	N/A	40260	3647	31	N/A	N/A
Proposed Project	22	60	37270	3647	31	714	23
Alternative 2 High Kill (HK)	20	58	37270	3965	40	396	14
Alternative 3 Low Kill (LK)	24	62	37270	3291	9	1070	45

Zone B-2 Population Analysis – 2006 Estimated Population and Harvest and 2007 Estimated Post-Season Buck and Fawn Ratios, Population, Hunter Kill and Harvest Buffers for 2007 Proposed Project, and High and Low Kill Alternatives.

	Estimated Post- Season Ratios		Estimated	Estimated Hunter Kill		Harvest Buffer	
	Bucks	Fawns	Pre-Season Population	Bucks	Does	Bucks	Does
2006	N/A	N/A	38290	2972	0	N/A	N/A
Proposed Project	22	37	38910	2972	0	1981	1126
Alternative 2 High Kill (HK)	20	39	38910	3368	20	1585	1106
Alternative 3 Low Kill (LK)	24	36	38910	2526	0	2427	1126

Appendix 3-4

Zone B-3 Population Analysis – 2006 Estimated Population and Harvest and 2007 Estimated Post-Season Buck and Fawn Ratios, Population, Hunter Kill and Harvest Buffers for 2007 Proposed Project, and High and Low Kill Alternatives.

	Estimate Season	ed Post- Ratios	Estimated	Estimated Hunter Kill		Harvest Buffer	
	Bucks	Fawns	Pre-Season Population	Bucks	Does	Bucks	Does
2006	N/A	N/A	8280	853	0	N/A	N/A
Proposed Project	22	46	9790	853	0	307	211
Alternative 2 High Kill (HK)	20	48	9790	951	0	209	211
Alternative 3 Low Kill (LK)	24	44	9790	731	0	429	211

Zone B-4 Population Analysis – 2006 Estimated Population and Harvest and 2007 Estimated Post-Season Buck and Fawn Ratios, Population, Hunter Kill and Harvest Buffers for 2007 Proposed Project, and High and Low Kill Alternatives.

	Estimated Post- Season Ratios				Estimated Hunter Kill		Harvest Buffer	
	Bucks	Fawns	Pre-Season	Bucks	Does	Bucks	Does	
2006	N/A	N/A	6460	510	0	N/A	N/A	
Proposed Project	24	52	5930	510	0	136	15	
Alternative 2 High Kill (HK)	22	50	5930	581	0	65	15	
Alternative 3 Low Kill (LK)	26	50	5930	445	0	201	15	

Appendix 3-6

Zone B-5 Population Analysis – 2006 Estimated Population and Harvest and 2007 Estimated Post-Season Buck and Fawn Ratios, Population, Hunter Kill and Harvest Buffers for 2007 Proposed Project, and High and Low Kill Alternatives.

	Estimated Post- Season Ratios		Estimated	Estimated Hunter Kill		Harvest Buffer	
	Bucks	Fawns	Pre-Season Population	Bucks	Does	Bucks	Does
2006	N/A	N/A	12540	889	1	N/A	N/A
Proposed Project	39	48	14270	889	2	458	136
Alternative 2 High Kill (HK)	37	49	14270	1050	14	297	124
Alternative 3 Low Kill (LK)	41	44	14270	727	1	620	137

Zone B-6 Population Analysis – 2006 Estimated Population and Harvest and 2007 Estimated Post-Season Buck and Fawn Ratios, Population, Hunter Kill and Harvest Buffers for 2007 Proposed Project, and High and Low Kill Alternatives.

	Estimated Post- Season Ratios		Estimated	Estimated Hunter Kill		Harvest Buffer	
	Bucks	Fawns	Pre-Season	Bucks	Does	Bucks	Does
2006	N/A	N/A	17110	1478	0	N/A	N/A
Proposed Project	21	53	15830	1478	0	241	8
Alternative 2 High Kill (HK)	19	50	15830	1667	0	52	8
Alternative 3 Low Kill (LK)	23	49	15830	1323	0	396	8

Appendix 3-8

Zone C-1 Population Analysis – 2006 Estimated Population and Harvest and 2007 Estimated Post-Season Buck and Fawn Ratios, Population, Hunter Kill and Harvest Buffers for 2007 Proposed Project, and High and Low Kill Alternatives.

	Estimated Post- Season Ratios		Estimated	Estimated Hunter Kill		Harvest Buffer	
	Bucks	Fawns	Pre-Season Population	Bucks	Does	Bucks	Does
2006	N/A	N/A	2550	389	0	N/A	N/A
Proposed Project	32	76	4360	389	0	133	11
Alternative 2 High Kill (HK)	30	75	4360	435	0	87	11
Alternative 3 Low Kill (LK)	34	72	4360	348	0	174	11

Zone C-2 Population Analysis – 2006 Estimated Population and Harvest and 2007 Estimated Post-Season Buck and Fawn Ratios, Population, Hunter Kill and Harvest Buffers for 2007 Proposed Project, and High and Low Kill Alternatives.

	Estimated Post- Season Ratios		Estimated		Estimated Hunter Kill		Harvest Buffer	
	Bucks	Fawns	Pre-Season Population	Bucks	Does	Bucks	Does	
2006	N/A	N/A	6520	229	0	N/A	N/A	
Proposed Project	34	50	3140	229	0	188	61	
Alternative 2 High Kill (HK)	32	53	3140	260	0	157	61	
Alternative 3 Low Kill (LK)	36	49	3140	198	0	219	61	

Appendix 3-10

Zone C-3 Population Analysis – 2006 Estimated Population and Harvest and 2007 Estimated Post-Season Buck and Fawn Ratios, Population, Hunter Kill and Harvest Buffers for 2007 Proposed Project, and High and Low Kill Alternatives.

	Estimated Post- Season Ratios		Estimated	Estimated Hunter Kill		Harvest Buffer	
	Bucks	Fawns	Pre-Season Population	Bucks	Does	Bucks	Does
2006	N/A	N/A	5870	473	0	N/A	N/A
Proposed Project	27	35	7110	473	2	626	405
Alternative 2 High Kill (HK)	25	37	7110	572	20	527	387
Alternative 3 Low Kill (LK)	29	32	7110	385	0	714	407

Zone C-4 Population Analysis – 2006 Estimated Population and Harvest and 2007 Estimated Post-Season Buck and Fawn Ratios, Population, Hunter Kill and Harvest Buffers for 2007 Proposed Project, and High and Low Kill Alternatives.

	Estimated Post- Season Ratios		Estimated	Estin Hunte		Harvest Buffer	
	Bucks	Fawns	Pre-Season Population	Bucks	Does	Bucks	Does
2006	N/A	N/A	18850	1540	10	N/A	N/A
Proposed Project	36	44	23570	1540	10	1241	346
Alternative 2 High Kill (HK)	34	47	23570	1754	18	1027	338
Alternative 3 Low Kill (LK)	38	46	23570	1283	6	1498	350

Appendix 3-12

Zone D-3 Population Analysis – 2006 Estimated Population and Harvest and 2007 Estimated Post-Season Buck and Fawn Ratios, Population, Hunter Kill and Harvest Buffers for 2007 Proposed Project, and High and Low Kill Alternatives.

	Estimated Post- Season Ratios		Estimated	Estimated Hunter Kill		Harvest Buffer	
	Bucks	Fawns	Pre-Season Population	Bucks	Does	Bucks	Does
2006	N/A	N/A	13110	1079	31	N/A	N/A
Proposed Project	32	31	19650	1079	31	2518	1093
Alternative 2 High Kill (HK)	30	32	19650	1331	56	2266	1068
Alternative 3 Low Kill (LK)	34	31	19650	1295	11	2302	1113

Zone D-4 Population Analysis – 2006 Estimated Population and Harvest and 2007 Estimated Post-Season Buck and Fawn Ratios, Population, Hunter Kill and Harvest Buffers for 2007 Proposed Project, and High and Low Kill Alternatives.

	Estimated Post- Season Ratios		Estimated	Estimated Hunte		Harvest Buffer	
	Bucks	Fawns	Pre-Season Population	Bucks	Does	Bucks	Does
2006	N/A	N/A	2240	281	10	N/A	N/A
Proposed Project	32	31	4830	281	10	596	237
Alternative 2 High Kill (HK)	30	34	4830	333	19	544	228
Alternative 3 Low Kill (LK)	34	29	4830	219	3	658	244

Appendix 3-14

Zone D-5 Population Analysis – 2006 Estimated Population and Harvest and 2007 Estimated Post-Season Buck and Fawn Ratios, Population, Hunter Kill and Harvest Buffers for 2007 Proposed Project, and High and Low Kill Alternatives.

	Estimated Post- Season Ratios		Estimated	Estimated Hunter Kill		Harvest Buffer	
	Bucks	Fawns	Pre-Season Population	Bucks	Does	Bucks	Does
2006	N/A	N/A	22470	1379	17	N/A	N/A
Proposed Project	32	31	25110	1379	17	2758	1132
Alternative 2 High Kill (HK)	30	33	25110	1747	57	2390	1092
Alternative 3 Low Kill (LK)	34	28	25110	1057	4	3080	1145

Zone D-6 Population Analysis – 2006 Estimated Population and Harvest and 2007 Estimated Post-Season Buck and Fawn Ratios, Population, Hunter Kill and Harvest Buffers for 2007 Proposed Project, and High and Low Kill Alternatives.

	Estimated Post- Season Ratios		Estimated	Estimated Estim		Harvest Buffer	
	Bucks	Pre-Season Fawns Population	Bucks	Does	Bucks	Does	
2006	N/A	N/A	17250	892	0	N/A	N/A
Proposed Project	36	38	15620	892	0	1189	413
Alternative 2 High Kill (HK)	34	40	15620	1130	0	951	413
Alternative 3 Low Kill (LK)	38	35	15620	714	0	1367	413

Appendix 3-16

Zone D-7 Population Analysis – 2006 Estimated Population and Harvest and 2007 Estimated Post-Season Buck and Fawn Ratios, Population, Hunter Kill and Harvest Buffers for 2007 Proposed Project, and High and Low Kill Alternatives.

	Estimated Post- Season Ratios		Estimated	Estimated Hunter Kill		Harvest Buffer	
	Bucks	Fawns	Pre-Season Population	Bucks	Does	Bucks	Does
2006	N/A	N/A	11760	673	0	N/A	N/A
Proposed Project	33	43	10330	673	0	1099	483
Alternative 2 High Kill (HK)	31	43	10330	815	0	957	483
Alternative 3 Low Kill (LK)	35	39	10330	567	0	1205	483

Zone D-8 Population Analysis – 2006 Estimated Population and Harvest and 2007 Estimated Post-Season Buck and Fawn Ratios, Population, Hunter Kill and Harvest Buffers for 2007 Proposed Project, and High and Low Kill Alternatives.

	Estimated Post- Season Ratios		Estimated	Estimated Hunter Kill		Harvest Buffer	
	Bucks	Fawns	Pre-Season Population	Bucks	Does	Bucks	Does
2006	N/A	N/A	10520	748	0	N/A	N/A
Proposed Project	31	50	10080	748	0	343	50
Alternative 2 High Kill (HK)	29	50	10080	888	0	203	50
Alternative 3 Low Kill (LK)	33	46	10080	639	0	452	50

Appendix 3-18

Zone D-9 Population Analysis – 2006 Estimated Population and Harvest and 2007 Estimated Post-Season Buck and Fawn Ratios, Population, Hunter Kill and Harvest Buffers for 2007 Proposed Project, and High and Low Kill Alternatives.

	Estimated Post- Season Ratios		Estimated	Estimated Hunter Kill		Harvest Buffer	
	Bucks	Fawns	Pre-Season Population	Bucks	Does	Bucks	Does
2006	N/A	N/A	3150	301	0	N/A	N/A
Proposed Project	41	40	5570	301	0	790	113
Alternative 2 High Kill (HK)	39	42	5570	370	0	324	113
Alternative 3 Low Kill (LK)	43	37	5570	231	0	463	113

Zone D-10 Population Analysis – 2006 Estimated Population and Harvest and 2007 Estimated Post-Season Buck and Fawn Ratios, Population, Hunter Kill and Harvest Buffers for 2007 Proposed Project, and High and Low Kill Alternatives.

	Estimated Post- Season Ratios		Estimated	Estimated Hunter Kill		Harvest Buffer	
	Bucks	Fawns	Pre-Season Population	Bucks	Does	Bucks	Does
2006	N/A	N/A	1820	184	26	N/A	N/A
Proposed Project	28	55	5570	184	26	59	22
Alternative 2 High Kill (HK)	26	55	5570	208	39	35	9
Alternative 3 Low Kill (LK)	30	52	5570	154	14	89	34

Appendix 3-20

Zone D-11 Population Analysis – 2006 Estimated Population and Harvest and 2007 Estimated Post-Season Buck and Fawn Ratios, Population, Hunter Kill and Harvest Buffers for 2007 Proposed Project, and High and Low Kill Alternatives.

	Estimated Post- Season Ratios		Estimated		Estimated Hunter Kill		Harvest Buffer	
	Bucks	Fawns	Pre-Season Population	Bucks	Does	Bucks	Does	
2006	N/A	N/A	1840	458	36	N/A	N/A	
Proposed Project	31	41	6440	458	36	394	136	
Alternative 2 High Kill (HK)	29	45	6440	532	69	320	103	
Alternative 3 Low Kill (LK)	33	39	6440	383	17	469	165	

Zone D-12 Population Analysis – 2006 Estimated Population and Harvest and 2007 Estimated Post-Season Buck and Fawn Ratios, Population, Hunter Kill and Harvest Buffers for 2007 Proposed Project, and High and Low Kill Alternatives.

	Estimated Post- Season Ratios		Estimated		Estimated Hunter Kill		Harvest Buffer	
	Bucks	Fawns	Pre-Season Population	Bucks	Does	Bucks	Does	
2006	N/A	N/A	1070	137	0	N/A	N/A	
Proposed Project	31	41	1940	137	0	118	41	
Alternative 2 High Kill (HK)	29	44	1940	160	0	95	41	
Alternative 3 Low Kill (LK)	33	40	1940	108	0	147	41	

Appendix 3-22

Zone D-13 Population Analysis – 2006 Estimated Population and Harvest and 2007 Estimated Post-Season Buck and Fawn Ratios, Population, Hunter Kill and Harvest Buffers for 2007 Proposed Project, and High and Low Kill Alternatives.

	Estimated Post- Season Ratios		Estimated	Estimated Hunter Kill		Harvest Buffer	
	Bucks	Fawns	Pre-Season Population	Bucks	Does	Bucks	Does
2006	N/A	N/A	3490	274	14	N/A	N/A
Proposed Project	13	43	2740	274	14	69	50
Alternative 2 High Kill (HK)	11	46	2740	301	24	42	22
Alternative 3 Low Kill (LK)	15	40	2740	235	3	108	61

Zone D-14 Population Analysis – 2006 Estimated Population and Harvest and 2007 Estimated Post-Season Buck and Fawn Ratios, Population, Hunter Kill and Harvest Buffers for 2007 Proposed Project, and High and Low Kill Alternatives.

	Estimated Post- Season Ratios		Estimated	Estimated Hunter Kill		Harvest Buffer	
	Bucks	Fawns	Pre-Season Population	Bucks	Does	Bucks	Does
2006	N/A	N/A	2560	278	3	N/A	N/A
Proposed Project	26	27	4960	278	3	516	303
Alternative 2 High Kill (HK)	24	29	4960	357	15	437	291
Alternative 3 Low Kill (LK)	28	24	4960	214	2	580	304

Appendix 3-24

Zone D-15 Population Analysis – 2006 Estimated Population and Harvest and 2007 Estimated Post-Season Buck and Fawn Ratios, Population, Hunter Kill and Harvest Buffers for 2007 Proposed Project, and High and Low Kill Alternatives.

	Estimated Post- Season Ratios		Estimated	Estimated Hunter Kill		Harvest Buffer	
	Bucks	Fawns	Pre-Season Population	Bucks	Does	Bucks	Does
2006	N/A	N/A	1270	296	206	N/A	N/A
Proposed Project	24	65	2290	296	206	57	34
Alternative 2 High Kill (HK)	22	65	2290	322	229	31	11
Alternative 3 Low Kill (LK)	26	60	2290	230	55	123	185

Zone D-16 Population Analysis – 2006 Estimated Population and Harvest and 2007 Estimated Post-Season Buck and Fawn Ratios, Population, Hunter Kill and Harvest Buffers for 2007 Proposed Project, and High and Low Kill Alternatives.

	Estimated Post- Season Ratios		Estimated	Estimated Hunter Kill		Harvest Buffer	
	Bucks	Fawns	Pre-Season Population	Bucks	Does	Bucks	Does
2006	N/A	N/A	2410	384	102	N/A	N/A
Proposed Project	30	40	4910	384	102	424	221
Alternative 2 High Kill (HK)	28	55	4910	501	296	307	27
Alternative 3 Low Kill (LK)	32	35	4910	323	54	485	269

Appendix 3-26

Zone D-17 Population Analysis – 2006 Estimated Population and Harvest and 2007 Estimated Post-Season Buck and Fawn Ratios, Population, Hunter Kill and Harvest Buffers for 2007 Proposed Project, and High and Low Kill Alternatives.

	Estimated Post- Season Ratios		Estimated	Estimated Hunter Kill		Harvest Buffer	
	Bucks	Fawns	Pre-Season Population	Bucks	Does	Bucks	Does
2006	N/A	N/A	3740	158	0	N/A	N/A
Proposed Project	39	12	7000	158	0	807	450
Alternative 2 High Kill (HK)	37	14	7000	246	0	719	450
Alternative 3 Low Kill (LK)	41	11	7000	88	0	877	450

Zone D-19 Population Analysis – 2006 Estimated Population and Harvest and 2007 Estimated Post-Season Buck and Fawn Ratios, Population, Hunter Kill and Harvest Buffers for 2007 Proposed Project, and High and Low Kill Alternatives.

	Estimated Post- Season Ratios		Estimated	Estimated Hunter Kill		Harvest Buffer	
	Bucks	Fawns	Pre-Season Population	Bucks	Does	Bucks	Does
2006	N/A	N/A	1840	144	4	N/A	N/A
Proposed Project	31	41	2080	144	4	165	51
Alternative 2 High Kill (HK)	29	44	2080	172	11	137	44
Alternative 3 Low Kill (LK)	33	39	2080	120	1	189	54

Appendix 3-28

Zone X-1 Population Analysis – 2006 Estimated Population and Harvest and 2007 Estimated Post-Season Buck and Fawn Ratios, Population, Hunter Kill and Harvest Buffers for 2007 Proposed Project, and High and Low Kill Alternatives.

	Estimated Post- Season Ratios		Estimated	Estimated Hunter Kill		Harvest Buffer	
	Bucks	Fawns	Pre-Season Population	Bucks	Does	Bucks	Does
2006	N/A	N/A	6560	661	0	N/A	N/A
Proposed Project	26	68	6960	661	0	155	16
Alternative 2 High Kill (HK)	24	65	6960	735	0	81	16
Alternative 3 Low Kill (LK)	28	64	6960	596	0	220	16

Zone X-2 Population Analysis – 2006 Estimated Population and Harvest and 2007 Estimated Post-Season Buck and Fawn Ratios, Population, Hunter Kill and Harvest Buffers for 2007 Proposed Project, and High and Low Kill Alternatives.

	Estimated Post- Season Ratios		Estimated		Estimated Hunter Kill		Harvest Buffer	
	Bucks	Fawns	Pre-Season Population	Bucks	Does	Bucks	Does	
2006	N/A	N/A	940	110	0	N/A	N/A	
Proposed Project	12	54	1080	110	0	18	3	
Alternative 2 High Kill (HK)	10	55	1080	121	0	7	3	
Alternative 3 Low Kill (LK)	14	55	1080	102	0	26	3	

Appendix 3-30

Zone X-3a Population Analysis – 2006 Estimated Population and Harvest and 2007 Estimated Post-Season Buck and Fawn Ratios, Population, Hunter Kill and Harvest Buffers for 2007 Proposed Project, and High and Low Kill Alternatives.

	Estimated Post- Season Ratios		Estimated	Estimated Hunter Kill		Harvest Buffer	
	Bucks	Fawns	Pre-Season Population	Bucks	Does	Bucks	Does
2006	N/A	N/A	1930	239	1	N/A	N/A
Proposed Project	27	80	2410	239	1	53	29
Alternative 2 High Kill (HK)	25	80	2410	266	20	26	10
Alternative 3 Low Kill (LK)	29	80	2410	212	0	80	30

Zone X-3b Population Analysis – 2006 Estimated Population and Harvest and 2007 Estimated Post-Season Buck and Fawn Ratios, Population, Hunter Kill and Harvest Buffers for 2007 Proposed Project, and High and Low Kill Alternatives.

	Estimated Post- Season Ratios		Estimated	Estimated Hunter Kill		Harvest Buffer	
	Bucks	Fawns	Pre-Season Population	Bucks	Does	Bucks	Does
2006	N/A	N/A	4560	449	0	N/A	N/A
Proposed Project	31	63	5340	449	6	145	30
Alternative 2 High Kill (HK)	29	65	5340	505	24	89	12
Alternative 3 Low Kill (LK)	33	65	5340	386	0	208	36

Appendix 3-32

Zone X-4 Population Analysis – 2006 Estimated Population and Harvest and 2007 Estimated Post-Season Buck and Fawn Ratios, Population, Hunter Kill and Harvest Buffers for 2007 Proposed Project, and High and Low Kill Alternatives.

	Estimated Post- Season Ratios		Estimated	Estimated Hunter Kill		Harvest Buffer	
	Bucks	Fawns	Pre-Season Population	Bucks	Does	Bucks	Does
2006	N/A	N/A	1930	209	6	N/A	N/A
Proposed Project	20	63	2370	209	6	44	15
Alternative 2 High Kill (HK)	18	65	2370	226	11	27	10
Alternative 3 Low Kill (LK)	22	65	2370	188	1	65	20

Zone X-5a Population Analysis – 2006 Estimated Population and Harvest and 2007 Estimated Post-Season Buck and Fawn Ratios, Population, Hunter Kill and Harvest Buffers for 2007 Proposed Project, and High and Low Kill Alternatives.

	Estimated Post- Season Ratios		Estimated	Estin Hunte		Harvest Buffer	
	Bucks	Fawns	Pre-Season Population	Bucks	Does	Bucks	Does
2006	N/A	N/A	530	53	0	N/A	N/A
Proposed Project	38	76	660	53	0	18	3
Alternative 2 High Kill (HK)	36	75	660	60	0	11	3
Alternative 3 Low Kill (LK)	40	73	660	46	0	25	3

Appendix 3-34

Zone X-5b Population Analysis – 2006 Estimated Population and Harvest and 2007 Estimated Post-Season Buck and Fawn Ratios, Population, Hunter Kill and Harvest Buffers for 2007 Proposed Project, and High and Low Kill Alternatives.

	Estimated Post- Season Ratios		Estimated	Estimated Hunter Kill		Harvest Buffer	
	Bucks	Fawns	Pre-Season Population	Bucks	Does	Bucks	Does
2006	N/A	N/A	990	116	0	N/A	N/A
Proposed Project	47	58	2020	116	4	69	14
Alternative 2 High Kill (HK)	45	55	2020	144	9	41	9
Alternative 3 Low Kill (LK)	49	54	2020	95	2	90	16

Zone X-6a Population Analysis – 2006 Estimated Population and Harvest and 2007 Estimated Post-Season Buck and Fawn Ratios, Population, Hunter Kill and Harvest Buffers for 2007 Proposed Project, and High and Low Kill Alternatives.

	Estimated Post- Season Ratios		Estimated	Estimated Hunter Kill		Harvest Buffer	
	Bucks	Fawns	Pre-Season Population	Bucks	Does	Bucks	Does
2006	N/A	N/A	2280	197	0	N/A	N/A
Proposed Project	11	50	2000	197	0	29	5
Alternative 2 High Kill (HK)	9	50	2000	215	0	11	5
Alternative 3 Low Kill (LK)	13	50	2000	174	0	52	5

Appendix 3-36

Zone X-6b Population Analysis – 2006 Estimated Population and Harvest and 2007 Estimated Post-Season Buck and Fawn Ratios, Population, Hunter Kill and Harvest Buffers for 2007 Proposed Project, and High and Low Kill Alternatives.

	Estimated Post- Season Ratios		Estimated	Estimated Hunter Kill		Harvest Buffer	
	Bucks	Fawns	Pre-Season Population	Bucks	Does	Bucks	Does
2006	N/A	N/A	1310	115	0	N/A	N/A
Proposed Project	17	39	1350	115	0	88	40
Alternative 2 High Kill (HK)	15	40	1350	131	0	72	40
Alternative 3 Low Kill (LK)	19	36	1350	97	0	106	40

Zone X-7a Population Analysis – 2006 Estimated Population and Harvest and 2007 Estimated Post-Season Buck and Fawn Ratios, Population, Hunter Kill and Harvest Buffers for 2007 Proposed Project, and High and Low Kill Alternatives.

	Estimated Post- Season Ratios		Estimated	Estimated Hunter Kill		Harvest Buffer	
	Bucks	Fawns	Pre-Season Population	Bucks	Does	Bucks	Does
2006	N/A	N/A	1230	106	11	N/A	N/A
Proposed Project	22	50	1150	106	11	25	7
Alternative 2 High Kill (HK)	20	50	1150	118	13	13	5
Alternative 3 Low Kill (LK)	24	50	1150	89	4	42	14

Appendix 3-38

Zone X-7b Population Analysis – 2006 Estimated Population and Harvest and 2007 Estimated Post-Season Buck and Fawn Ratios, Population, Hunter Kill and Harvest Buffers for 2007 Proposed Project, and High and Low Kill Alternatives.

	Estimated Post- Season Ratios		Estimated	Estimated Hunter Kill		Harvest Buffer	
	Bucks	Fawns	Pre-Season Population	Bucks	Does	Bucks	Does
2006	N/A	N/A	640	60	2	N/A	N/A
Proposed Project	27	35	860	60	2	73	32
Alternative 2 High Kill (HK)	25	41	860	72	15	61	19
Alternative 3 Low Kill (LK)	29	32	860	46	1	87	33

Zone X-8 Population Analysis – 2006 Estimated Population and Harvest and 2007 Estimated Post-Season Buck and Fawn Ratios, Population, Hunter Kill and Harvest Buffers for 2007 Proposed Project, and High and Low Kill Alternatives.

	Estimated Post- Season Ratios		Estimated	Estimated Hunter Kill		Harvest Buffer	
	Bucks	Fawns	Pre-Season Population	Bucks	Does	Bucks	Does
2006	N/A	N/A	555	72	6	N/A	N/A
Proposed Project	23	48	810	72	6	27	11
Alternative 2 High Kill (HK)	21	50	810	82	13	17	4
Alternative 3 Low Kill (LK)	25	43	810	64	1	35	16

Appendix 3-40

Zone X-9a Population Analysis – 2006 Estimated Population and Harvest and 2007 Estimated Post-Season Buck and Fawn Ratios, Population, Hunter Kill and Harvest Buffers for 2007 Proposed Project, and High and Low Kill Alternatives.

	Estimated Post- Season Ratios		Estimated	Estimated Hunter Kill		Harvest Buffer	
	Bucks	Fawns	Pre-Season Population	Bucks	Does	Bucks	Does
2006	N/A	N/A	3840	421	0	N/A	N/A
Proposed Project	25	36	5880	421	0	421	202
Alternative 2 High Kill (HK)	23	39	5880	505	0	337	202
Alternative 3 Low Kill (LK)	27	35	5880	354	0	488	202

Zone X-9b Population Analysis – 2006 Estimated Population and Harvest and 2007 Estimated Post-Season Buck and Fawn Ratios, Population, Hunter Kill and Harvest Buffers for 2007 Proposed Project, and High and Low Kill Alternatives.

	Estimate Season	ed Post- Ratios	Estimated	Estin Hunte		Harvest Buffer		
	Bucks	Fawns	Pre-Season Population	Bucks	Does	Bucks	Does	
2006	N/A	N/A	2850	181	0	N/A	N/A	
Proposed Project	59	52	4660	181	0	169	10	
Alternative 2 High Kill (HK)	57	50	4660	222	0	128	10	
Alternative 3 Low Kill (LK)	60	50	4660	152	0	188	10	

Appendix 3-42

Zone X-9c Population Analysis – 2006 Estimated Population and Harvest and 2007 Estimated Post-Season Buck and Fawn Ratios, Population, Hunter Kill and Harvest Buffers for 2007 Proposed Project, and High and Low Kill Alternatives.

		ed Post- Ratios	Estimated	Estin Hunte	nated er Kill	Harvest Buffer		
	Bucks	Fawns	Pre-Season Population	Bucks	Does	Bucks	Does	
2006	N/A	N/A	630	88	0	N/A	N/A	
Proposed Project	28	58	1030	88	0	36	10	
Alternative 2 High Kill (HK)	26	59	1030	103	0	21	10	
Alternative 3 Low Kill (LK)	30	55	1030	80	0	44	10	

Zone X-10 Population Analysis – 2006 Estimated Population and Harvest and 2007 Estimated Post-Season Buck and Fawn Ratios, Population, Hunter Kill and Harvest Buffers for 2007 Proposed Project, and High and Low Kill Alternatives.

	Estimate Season	ed Post- Ratios	Estimated	Estin Hunte		Harvest Buffer		
	Bucks	Fawns	Pre-Season Population	Bucks	Does	Bucks	Does	
2006	N/A	N/A	880	85	0	N/A	N/A	
Proposed Project	32	54	1110	85	0	60	16	
Alternative 2 High Kill (HK)	30	55	1110	97	0	48	16	
Alternative 3 Low Kill (LK)	34	51	1110	72	0	73	16	

Appendix 3-44

Zone X-12 Population Analysis – 2006 Estimated Population and Harvest and 2007 Estimated Post-Season Buck and Fawn Ratios, Population, Hunter Kill and Harvest Buffers for 2007 Proposed Project, and High and Low Kill Alternatives.

	Estimate Season	ed Post- Ratios	Estimated	Estin Hunte		Harvest Buffer		
	Bucks	Fawns	Pre-Season Population	Bucks	Does	Bucks	Does	
2006	N/A	N/A	2030	270	0	N/A	N/A	
Proposed Project	17	46	2860	270	0	94	32	
Alternative 2 High Kill (HK)	15	48	2860	302	0	62	32	
Alternative 3 Low Kill (LK)	19	44	2860	229	0	135	32	

Appendix 3-45
Statewide Population Analysis – 2006 Estimated Population and Harvest and 2007
Estimated Post-Season Buck and Fawn Ratios, Population, Hunter Kill and Harvest
Buffers for 2007 Proposed Project, and High and Low Kill Alternatives.

	Estimate Season	ed Post- Ratios	Estimated	Estin Hunte		Harvest Buffer		
	Bucks	Fawns	Pre-Season Population	Bucks	Does	Bucks	Does	
2006	N/A	N/A	419840	33118	628	N/A	N/A	
Proposed Project	30	46	438140	33118	628	17573	3880	
Alternative 2 High Kill (HK)	28	48	438140	37173	676	13518	3832	
Alternative 3 Low Kill (LK)	32	44	438140	27711	113	22980	4395	

APPENDIX 4

2007 HARVEST AND POPULATION ESTIMATES

Appendix 4-1 provides a summary of the 2007 estimated hunter kill, area buck ratio objectives, 2006 post-season buck and fawn ratios, and 2007 population estimates (including three-year average) by zone or hunt.

Appendix 4-1
Summary of the 2007 Estimated Hunter Kill, Area Buck Ratio Objectives, 2006
Post-Season Buck and Fawn Ratios, and 2007 Population Estimates (including three-year average) by Zone or Hunt.

			200 Post-S		Population Estimates			
Area	Estimated 2007 Hunter Kill	Buck Ratio Objective	Fall Buck Ratio	Fall Fawn Ratio	Three-Year Average Population	Estimated 2007 Pre- Season Population		
Α	9060	30	26	52	143970	110580		
B-1	3619	30	22	60	59300	37270		
B-2	2927	30	22	37	41993	38910		
B-3	842	30	22	46	12793	9790		
B-4	504	30	24	52	7240	5930		
B-5	882	30	39	48	12963	14270		
B-6	1459	30	21	53	19470	15830		
C-1	356	20	32	76	3370	4360		
C-2	210	25	34	50	4630	3140		
C-3	433	25	27	35	6620	7110		
C-4	543	20	36	44	19170	23570		
D-3	1068	25	32	31	16560	19650		
D-4	282	30	32	31	3980	4830		
D-5	1363	18	32	31	25637	25110		
D-6	866	30	36	38	22637	15620		
D-7	665	25	33	43	14503	10330		
D-8	722	25	31	50	11867	10080		
D-9	297	25	41	40	4313	5570		
D-10	207	25	28	55	2633	5570		
D-11	458	25	31	46	4153	6440		
D-12	135	20	31	41	1307	1940		
D-13	257	25	13	43	3210	2740		
D-14	268	20	26	27	3453	4960		
D-15	452	25	24	65	1720	2290		
D-16	412	20	30	40	3265	4910		
D-17	156	25	39	12	3710	7000		
D-19	138	20	31	41	1787	2080		
X-1	604	20	26	68	6833	6960		
X-2	99	12	12	54	1080	1080		
X-3a	225	15	27	80	2320	2410		
X-3b	432	20	31	63	5003	5340		
X-4	202	20	20	63	2350	2370		
X-5a	47	25	38	76	637	660		

Appendix 4-1
Summary of the 2007 Estimated Hunter Kill, Area Buck Ratio Objectives, 2006
Post-Season Buck and Fawn Ratios, and 2007 Population Estimates (including three-year average) by Zone or Hunt.

			200 Post-S		Popu Estin			
Area	Estimated 2007 Hunter Kill	Buck Ratio Objective	Fall Buck Ratio	Fall Fawn Ratio	Three-Year Average Population	Estimated 2007 Pre- Season Population		
X-5b	114	25	47	58	1283	2020		
X-6a	166	25	11	50	2527	2000		
X-6b	87	25	17	39	1377	1350		
X-7a	92	20	22	50	1220	1150		
X-7b	33	20	27	35	703	860		
X-8	62	25	23	48	752	810		
X-9a	365	20	25	36	5907	5880		
X-9b	159	20	59	52	3170	4660		
X-9c	86	20	28	58	740	1030		
X-10	67	25	32	54	1103	1110		
X-12	252	20	17	46	2730	2860		
A-1	213	Refer to Zone	s C-1, C-2, C-3 a	and C-4				
A-3	57	Refer to Zone	X-1					
A-4	2	Refer to Zone X-2						
A-5	15	Refer to Zone	Refer to Zone X-3a					
A-6	23	Refer to Zone	X-3b					
A-7	13	Refer to Zone	X-4					
A-8	2	Refer to Zone	X-5a					
A-9	2	Refer to Zone	X-5b					
A-11	12	Refer to Zone	X-6a					
A-12	15	Refer to Zone	X-6b					
A-13	13	Refer to Zone	X-7a					
A-14	18	Refer to Zone	X-7b					
A-15	9	Refer to Zone	X-8					
A-16	28	Refer to Zone	X-9a					
A-17	2	Refer to Zone						
A-18	9	Refer to Zone						
A-19	2	Refer to Zone						
A-20	18	Refer to Zone						
A-21	3	Refer to Zone						
A-22	35	Refer to Zone						
A-24	14	Refer to Zone						
A-25	10	Refer to Zone						
A-26	11	Refer to Zone						

Appendix 4-1
Summary of the 2007 Estimated Hunter Kill, Area Buck Ratio Objectives, 2006
Post-Season Buck and Fawn Ratios, and 2007 Population Estimates (including three-year average) by Zone or Hunt.

			20 Post-S			lation nates
Area	Estimated 2007 Hunter Kill	Buck Ratio Objective	Fall Buck Ratio	Fall Fawn Ratio	Three-Year Average Population	Estimated 2007 Pre- Season Population
A-27	2	Refer to Zone	X-2			
A-30	9	Refer to Zone	B-1			
A-31	25	Refer to Zone	D-11			
A-32	2	Refer to Zone	A			
A-33	20	Refer to Zone	A			
G-1	585	Refer to Zone	C-4			
G-3	20	Refer to Zone	X-9b			
G-6	17	Refer to Zone	D-8			
G-7	4	Refer to Zone	D-3			
G-8	33	Refer to Zone	Α			
G-9	21	Refer to Zone	A			
G-10	44	Refer to Zone	D-15			
G-11	71	Refer to Zone	A			
G-12	9	Refer to Zone	D-3			
G-13	32	Refer to Zone	D-16			
G-19	2	Refer to Zone	D-4			
G-21	5	Refer to Zone	A			
G-37	8	Refer to Zone	D-6			
G-38	16	Refer to Zone	X-10			
G-39	25	Refer to Zone	X-9a			
M-3	13	Refer to Zone	X-6b			
M-4	4	Refer to Zone	X-5a			
M-5	4	Refer to Zone	X-5b			
M-6	2	Refer to Zone	D-16			
M-7	28	Refer to Zone	D-13			
M-8	8	Refer to Zone	X-6a			
M-9	7	Refer to Zone	X-2			
M-11	4	Refer to Zone				
MA-1	18	Refer to Zone	A			
MA-3	18	Refer to Zone				
J-1	9	Refer to Zone				
J-3	5	Refer to Zone				
J-4	8	Refer to Zone	B-2			
J-7	7	Refer to Zone				

Summary of the 2007 Estimated Hunter Kill, Area Buck Ratio Objectives, 2006 Post-Season Buck and Fawn Ratios, and 2007 Population Estimates (including three-year average) by Zone or Hunt.

			200 Post-S		<u> </u>	lation nates
Area	Estimated 2007 Hunter Kill	Buck Ratio Objective	Fall Buck Ratio	Fall Fawn Ratio	Three-Year Average Population	Estimated 2007 Pre- Season Population
J-8	3	Refer to Zone	D-3			
J-9	2	Refer to Zone	D-3			
J-10	34	Refer to Zone	A			
J-11	10	Refer to Zone	D-14			
J-12	3	Refer to Zone	X-9a			
J-13	5	Refer to Zone	D-11			
J-14	8	Refer to Zone	D-19			
J-15	4	Refer to Zone	D-6			
J-16	24	Refer to Zone	D-3			
J-17	3	Refer to Zone	D-4			
J-18	16	Refer to Zone	D-5			
J-19	11	Refer to Zone	X-7a			
J-20	11	Refer to Zone	X-7b			
J-21	20	Refer to Zone	C-4			
* FRO	4	Valid in Any Z	one or Hunt			
* FRG	5	Valid Statewic	le			
* AO	452	Valid in Zones	A, B-1 through	B-6, D-3 throug	h D-19 and Hur	nt G-10
*554	65	distributed by	ying landowners public drawing (S	Section 554, Tit	le 14, CCR)	
* PLM	751	Valid to licens CCR)	ed Private Lands	Management A	Areas (Section	601, Title 14,

^{*} Harvest with Fundraising Auction tags (Open Zone, FRO; Golden Opportunity, FRG); Archery Only tags (AO); Cooperative Deer Hunting Area Program tags (554); and Private Lands Management Program tags (PLM) are reported separate. However, for population modeling purposes, harvest with FRO, FRG, AO, 554 and PLM tags is included within the zone specific harvest and population analysis.

APPENDIX 5

2006 DEER HARVEST TABLES

Appendix table 5-1 includes the individual zone or hunt and statewide reported and estimated deer harvest by sex and percent hunter success. Appendix table 5-2 includes the individual Private Lands Management Areas (PLM) deer harvest by sex. Appendix tables 5-3 and 5-4 include the reported and estimated statewide deer harvest rolled-up by individual zone of kill for all statewide deer hunts and PLMs.

Number Quota Issued Does Bucks Total Success Does Bucks Total Success ZONE HUNTS AO Tags (c) 4616 4616 0 241 241 5.2% 0 452 452 9.8% A 65000 33160 0 3136 3136 9.5% 0 7169 7169 21.69 B Zone Tag 55500 39812 0 3848 3848 9.7% 0 8340 8340 20.99 B-1 N/A N/A 0 1340 1340 (d) 0 2872 2872 (d) B-2 N/A N/A 0 1145 1145 (d) 0 2429 2429 (d) B-3 N/A N/A 0 318 318 (d) 0 697 697 (d) B-4 N/A N/A 0 168 168 (d) 0 7	Appendix 5-1 Summary of 2006 Zone, Hunt and Statewide Reported and Estimated Deer Harvest												
Zone of Hunt Number 2006 Tag Quota 2006 Image Percent Tag Success Does Bucks Total Total Total Total Total Success Does Bucks Total Hunter Success Does Bucks Total Total Total Total Total Success ZONE HUNTS AO Tags (c) 4616 4616 0 241 241 5.2% 0 452 9.8% A 65000 33160 0 3136 3136 9.5% 0 7169 7169 21.6% B Zone Tag 55500 39812 0 3848 3848 9.7% 0 8340 8340 20.9% B-1 N/A N/A 0 1340 1340 (d) 0 2872 2872 (d) B-2 N/A N/A 0 1145 1145 (d) 0 2429 2429 (d) B-3 N/A N/A 0 318 318 (d) 0 697 697 (d) B-4 N/A N/A 0 168 168 (d) 0 417 417 (d) B-5 N/A N/A 0 333 333 (d) 0 704 704 (d) B-6 N/A N/A 0 544 544 (d) 0 1221 1221 (d) C Zone Tag 9025 9025 0 968 968 10.7% 0 1435 1435 15.9% C-1 N/A N/A 0 202 202 (d) 0 285 285 (d) C-2 N/A N/A 0 40 109 109 (d) 0 341 341 (d) C-3 N/A N/A 0 438 438 (d) 0 637 637 (d) D3-5 Zone Tags 33000 28175 0 1460 1460 5.2% 0 2203 2203 7.8% D-3 N/A N/A 0 610 610 (d) 0 863 863 (d)		I						FOTI	MATER	DEED I	71.1.71.3		
Or Hunt Number 2006 Tags Quota 2006 Issued Does Bucks Total Percent Hunter Success Does Bucks Total Success A 65000 33160 0 3136 3136 9.5% 0 7169 7169 21.69 B Zone Tag 55500 39812 0 3848 3848 9.7% 0 8340 8340 20.99 B-1 N/A N/A N/A 0 1145 1145 (d) 0 2429 2429 (d) B-2 N/A N/A N/A 0 318 318 (d) <	Zone			RE	PORTEL	DEEK	KILL	E511	MATED	DEEK K	ILL (b)		
Hunt Number Tag Quota Tags Issued Does Bucks Total Fetcher Success Hunter Success Does Bucks Total Fetcher Hunter Success ZONE HUNTS AO Tags (c) 4616 4616 0 241 241 5.2% 0 452 452 9.8% A 65000 33160 0 3136 3136 9.5% 0 7169 7169 21.69 B Zone Tag 55500 39812 0 3848 3848 9.7% 0 8340 8340 20.99 B-1 N/A N/A 0 1340 1340 (d) 0 2872 2872 (d) B-2 N/A N/A 0 1145 1145 (d) 0 2429 2429 (d) B-3 N/A N/A 0 318 318 (d) 0 417 417 (d) B-5 N/A N/A 0 333		2006	2006				Danasast				Danasat		
Number Quota Issued Does Bucks Total Success Does Bucks Total Success ZONE HUNTS AO Tags (c) 4616 4616 0 241 241 5.2% 0 452 452 9.8% A 65000 33160 0 3136 3136 9.5% 0 7169 7169 21.69 B Zone Tag 55500 39812 0 3848 3848 9.7% 0 8340 8340 20.99 B-1 N/A N/A 0 1340 1340 (d) 0 2872 2872 (d) B-2 N/A N/A 0 1145 1145 (d) 0 2429 2429 (d) B-3 N/A N/A 0 318 318 (d) 0 697 697 (d) B-4 N/A N/A 0 168 168 (d) 0 7											Hunter		
AO Tags (c) 4616 4616 0 241 241 5.2% 0 452 452 9.8% A 65000 33160 0 3136 3136 9.5% 0 7169 7169 21.69 B Zone Tag 55500 39812 0 3848 3848 9.7% 0 8340 8340 20.99 B-1 N/A N/A 0 1340 1340 (d) 0 2872 2872 (d) B-2 N/A N/A 0 1145 1145 (d) 0 2429 2429 (d) B-3 N/A N/A 0 318 318 (d) 0 697 697 (d) B-4 N/A N/A N/A 0 333 333 (d) 0 704 704 (d) B-5 N/A N/A 0 544 544 (d) 0 1221 1221 (d) <t< td=""><td>Number</td><td>Quota</td><td></td><td>Does</td><td></td><td></td><td></td><td>Does</td><td>Bucks</td><td>Total</td><td>Success</td></t<>	Number	Quota		Does				Does	Bucks	Total	Success		
A 65000 33160 0 3136 3136 9.5% 0 7169 7169 21.69 B Zone Tag 55500 39812 0 3848 3848 9.7% 0 8340 8340 20.99 B-1 N/A N/A 0 1340 1340 (d) 0 2872 2872 (d) B-2 N/A N/A 0 1145 1145 (d) 0 2429 2429 (d) B-3 N/A N/A 0 168 168 (d) 0 697 697 (d) B-4 N/A N/A 0 168 168 (d) 0 704 704 (d) B-5 N/A N/A 0 333 333 (d) 0 704 704 (d) B-6 N/A N/A 0 544 544 (d) 0 1221 1221 (d) C Zone Tag 9025 9025 0 968 968 10.7% 0 1435 1435 15.99 C-1 N/A N/A 0 202 202 (d) 0 285 285 (d) C-2 N/A N/A 0 109 109 (d) 0 171 171 (d) C-3 N/A N/A 0 219 219 (d) 0 341 341 (d) C-4 N/A N/A 0 438 438 (d) 0 637 637 (d) D3-5 Zone Tags 33000 28175 0 1460 1460 5.2% 0 2203 2203 7.8% D-3 N/A N/A 0 610 610 (d) 0 863 863 (d)		T	T				ı		ı	ı	Γ		
B Zone Tag 55500 39812 0 3848 3848 9.7% 0 8340 8340 20.99 B-1 N/A N/A 0 1340 1340 (d) 0 2872 2872 (d) B-2 N/A N/A 0 1145 1145 (d) 0 2429 2429 (d) B-3 N/A N/A 0 318 318 (d) 0 697 697 (d) B-4 N/A N/A 0 168 168 (d) 0 417 417 (d) B-5 N/A N/A 0 333 333 (d) 0 704 704 (d) B-6 N/A N/A 0 544 544 (d) 0 1221 1221 (d) C-2 N/A N/A 0 202 202 (d) 0 285 285 (d) C-3 N/A <td>AO Tags (c)</td> <td>4616</td> <td>4616</td> <td>0</td> <td>241</td> <td></td> <td>5.2%</td> <td>0</td> <td></td> <td>452</td> <td>9.8%</td>	AO Tags (c)	4616	4616	0	241		5.2%	0		452	9.8%		
B-1 N/A N/A 0 1340 1340 (d) 0 2872 2872 (d) B-2 N/A N/A 0 1145 1145 (d) 0 2429 2429 (d) B-3 N/A N/A 0 318 318 (d) 0 697 697 (d) B-4 N/A N/A 0 168 168 (d) 0 417 417 (d) B-5 N/A N/A 0 333 333 (d) 0 704 704 (d) B-6 N/A N/A 0 544 544 (d) 0 1221 1221 (d) C Zone Tag 9025 9025 0 968 968 10.7% 0 1435 1435 15.9% C-1 N/A N/A 0 202 202 (d) 0 285 285 (d) C-2 N/A	, ,			0				_			21.6%		
B-2 N/A N/A 0 1145 1145 (d) 0 2429 2429 (d) B-3 N/A N/A 0 318 318 (d) 0 697 697 (d) B-4 N/A N/A 0 168 168 (d) 0 417 417 (d) B-5 N/A N/A 0 333 333 (d) 0 704 704 (d) B-6 N/A N/A 0 544 544 (d) 0 1221 1221 (d) C Zone Tag 9025 9025 0 968 968 10.7% 0 1435 1435 15.9% C-1 N/A N/A 0 202 202 (d) 0 285 285 (d) C-2 N/A N/A 0 219 219 (d) 0 341 341 (d) C-3 N/A	B Zone Tag	55500	39812	0	3848	3848	9.7%	0	8340	8340	20.9%		
B-3 N/A N/A 0 318 318 (d) 0 697 697 (d) B-4 N/A N/A 0 168 168 (d) 0 417 417 (d) B-5 N/A N/A 0 333 333 (d) 0 704 704 (d) B-6 N/A N/A 0 544 544 (d) 0 1221 1221 (d) C Zone Tag 9025 9025 0 968 968 10.7% 0 1435 1435 15.99 C-1 N/A N/A 0 202 202 (d) 0 285 285 (d) C-2 N/A N/A 0 109 109 (d) 0 171 171 (d) C-3 N/A N/A 0 219 219 (d) 0 341 341 (d) C-4 N/A N/A 0 438 438 (d) 0 637 637 (d) D3-5 Zone Tags 33000 28175 0 1460 1460 5.2% 0 2203 2203 7.8% D-3 N/A N/A 0 610 610 (d) 0 863 863 (d)	B-1	N/A	N/A	0	1340	1340	(d)	0	2872	2872	(d)		
B-4 N/A N/A 0 168 168 (d) 0 417 417 (d) B-5 N/A N/A 0 333 333 (d) 0 704 704 (d) B-6 N/A N/A 0 544 544 (d) 0 1221 1221 (d) C Zone Tag 9025 9025 0 968 968 10.7% 0 1435 1435 15.9% C-1 N/A N/A 0 202 202 (d) 0 285 285 (d) C-2 N/A N/A 0 109 109 (d) 0 171 171 (d) C-3 N/A N/A 0 219 219 (d) 0 341 341 (d) C-4 N/A N/A 0 438 438 (d) 0 637 637 (d) D-3 N/A	B-2	N/A	N/A	0	1145	1145	(d)	0	2429	2429	(d)		
B-5 N/A N/A 0 333 333 (d) 0 704 704 (d) B-6 N/A N/A 0 544 544 (d) 0 1221 1221 (d) C Zone Tag 9025 9025 0 968 968 10.7% 0 1435 1435 15.99 C-1 N/A N/A 0 202 202 (d) 0 285 285 (d) C-2 N/A N/A 0 109 109 (d) 0 171 171 (d) C-3 N/A N/A 0 219 219 (d) 0 341 341 (d) C-4 N/A N/A 0 438 438 (d) 0 637 637 (d) D3-5 Zone Tags 33000 28175 0 1460 1460 5.2% 0 2203 2203 7.89% D-3 N/A N/A 0 610 610 (d) 0 863 863 (d)	B-3	N/A	N/A	0	318	318	(d)	0	697	697	(d)		
B-6 N/A N/A 0 544 544 (d) 0 1221 1221 (d) C Zone Tag 9025 9025 0 968 968 10.7% 0 1435 1435 15.9% C-1 N/A N/A 0 202 202 (d) 0 285 285 (d) C-2 N/A N/A 0 109 109 (d) 0 171 171 (d) C-3 N/A N/A 0 219 219 (d) 0 341 341 (d) C-4 N/A N/A 0 438 438 (d) 0 637 637 (d) D-3 N/A N/A 0 610 610 (d) 0 863 863 (d)	B-4	N/A	N/A	0	168	168	(d)	0	417	417	(d)		
C Zone Tag 9025 9025 0 968 968 10.7% 0 1435 1435 15.9% C-1 N/A N/A 0 202 202 (d) 0 285 285 (d) C-2 N/A N/A 0 109 109 (d) 0 171 171 (d) C-3 N/A N/A 0 219 219 (d) 0 341 341 (d) C-4 N/A N/A 0 438 438 (d) 0 637 637 (d) D-3 N/A N/A 0 610 610 (d) 0 863 863 (d)	B-5	N/A	N/A	0	333	333	(d)	0	704	704	(d)		
C-1 N/A N/A 0 202 202 (d) 0 285 285 (d) C-2 N/A N/A 0 109 109 (d) 0 171 171 (d) C-3 N/A N/A 0 219 219 (d) 0 341 341 (d) C-4 N/A N/A 0 438 438 (d) 0 637 637 (d) D-3 N/A N/A 0 610 610 (d) 0 863 863 (d)	B-6	N/A	N/A	0	544	544	(d)	0	1221	1221	(d)		
C-2 N/A N/A 0 109 109 (d) 0 171 171 (d) C-3 N/A N/A 0 219 219 (d) 0 341 341 (d) C-4 N/A N/A 0 438 438 (d) 0 637 637 (d) D3-5 Zone Tags 33000 28175 0 1460 1460 5.2% 0 2203 2203 7.8% D-3 N/A N/A 0 610 610 (d) 0 863 863 (d)	C Zone Tag	9025	9025	0	968	968	10.7%	0	1435	1435	15.9%		
C-3 N/A N/A 0 219 219 (d) 0 341 341 (d) C-4 N/A N/A 0 438 438 (d) 0 637 637 (d) D3-5 Zone Tags 33000 28175 0 1460 1460 5.2% 0 2203 2203 7.8% D-3 N/A N/A 0 610 610 (d) 0 863 863 (d)	C-1	N/A	N/A	0	202	202	(d)	0	285	285	(d)		
C-4 N/A N/A 0 438 438 (d) 0 637 637 (d) D3-5 Zone Tags 33000 28175 0 1460 1460 5.2% 0 2203 2203 7.8% D-3 N/A N/A 0 610 610 (d) 0 863 863 (d)	C-2	N/A	N/A	0	109	109	(d)	0	171	171	(d)		
D3-5 Zone Tags 33000 28175 0 1460 1460 5.2% 0 2203 2203 7.8% D-3 N/A N/A 0 610 610 (d) 0 863 863 (d)	C-3	N/A	N/A	0	219	219	(d)	0	341	341	(d)		
D-3 N/A N/A 0 610 610 (d) 0 863 863 (d)	C-4	N/A	N/A	0	438	438	(d)	0	637	637	(d)		
	D3-5 Zone Tags	33000	28175	0	1460	1460	5.2%	0	2203	2203	7.8%		
D.4 N/A N/A O 142 142 (d) O 224 224 (d)	D-3	N/A	N/A	0	610	610	(d)	0	863	863	(d)		
U^{-4} IV/A IV/A U $I43$ $I43$ (0) U ZZI $ZZ'I$ (0)	D-4	N/A	N/A	0	143	143	(d)	0	221	221	(d)		
D-5 N/A N/A 0 707 707 (d) 0 1119 1119 (d)	D-5	N/A	N/A	0	707	707	(d)	0	1119	1119	(d)		
D-6 10000 10000 0 445 445 4.5% 0 673 673 6.7%	D-6	10000	10000	0	445	445	4.5%	0	673	673	6.7%		
D-7 9000 9000 0 333 333 3.7% 0 522 522 5.8%	D-7	9000	9000	0	333	333	3.7%	0	522	522	5.8%		
D-8 8000 7260 0 370 370 5.1% 0 576 576 7.9%	D-8	8000	7260	0	370	370	5.1%	0	576	576	7.9%		
D-9 2000 2000 0 155 155 7.8% 0 237 237 11.99	D-9	2000	2000	0	155	155	7.8%	0	237	237	11.9%		
D-10 700 517 0 54 54 10.4% 0 64 64 12.39	D-10	700	517	0	54	54	10.4%	0	64	64	12.3%		
D-11 5500 4749 0 223 223 4.7% 0 344 344 7.2%	D-11	5500	4749	0	223	223	4.7%	0	344	344	7.2%		
D-12 950 950 0 69 69 7.3% 0 112 112 11.89	D-12	950	950	0	69	69	7.3%	0	112	112	11.8%		
D-13 4000 3010 0 147 147 4.9% 0 216 216 7.2%	D-13	4000	3010	0	147	147	4.9%	0	216	216	7.2%		
D-14 3000 2944 0 147 147 5.0% 0 227 227 7.7%	D-14	3000	2944	0	147	147	5.0%	0	227	227	7.7%		
D-15 1500 395 0 43 43 10.9% 0 68 68 17.39	D-15	1500	395	0	43	43	10.9%	0	68	68	17.3%		
D-16 3000 2401 0 185 185 7.7% 0 285 285 11.99	D-16	3000	2401	0	185	185	7.7%	0	285	285	11.9%		
	D-17			0				0			26.4%		
	D-19			0			6.1%	0			9.2%		
											21.9%		
			180	0	72	72		0		77	42.6%		
											60.4%		
											40.5%		
											37.4%		

Appendix 5-1 Summary of 2006 Zone, Hunt and Statewide Reported and Estimated Deer Harvest and Hunter Success (a).											
				PORTE			FSTI	MATED	DEEB K	III (b)	
Zone or Hunt	2006 Tag	2006 Tags	IXL	OKTE	DELK	Percent Hunter	<u> </u>	WATED	DLLK K	Percent Hunter	
Number	Quota	Issued	Does	Bucks	Total	Success	Does	Bucks	Total	Success	
X-5a	70	70	0	38	38	54.3%	0	38	38	54.3%	
X-5b	155	155	0	75	75	48.4%	0	84	84	54.2%	
X-6A	325	325	0	95	95	29.2%	0	131	131	40.3%	
X-6b	415	415	0	64	64	15.4%	0	67	67	16.2%	
X-7a	220	220	0	70	70	31.8%	0	83	83	37.8%	
X-7b	100	100	0	32	32	32.0%	0	38	38	38.0%	
X-8	300	300	0	37	37	12.3%	0	56	56	18.5%	
X-9a	750	750	0	226	226	28.6%	0	312	312	39.5%	
X-9b	325	325	0	77	77	23.7%	0	113	113	34.7%	
X-9c	325	325	0	51	51	15.7%	0	65	65	20.0%	
X-10	400	400	0	23	23	5.8%	0	33	33	8.3%	
X-12	805	805	0	213	213	26.5%	0	213	213	26.5%	
		AF	REA-SPI	ECIFIC A	RCHER	Y HUNTS					
A-1	2045	2045	0	138	138	6.7%	0	203	203	10.0%	
A-3	265	265	0	30	30	11.3%	0	42	42	15.8%	
A-4	10	10	0	2	2	20.0%	0	2	2	21.3%	
A-5	35	35	0	5	5	14.3%	0	7	7	19.4%	
A-6	90	90	0	19	19	21.1%	0	26	26	29.0%	
A-7	105	106	0	6	6	5.7%	0	8	8	7.3%	
A-8	20	20	0	1	1	5.0%	0	1	1	5.0%	
A-9	5	5	0	0	0	0.0%	0	0	0	0.0%	
A-11	55	55	0	7	7	12.7%	0	10	10	17.6%	
A-12	175	175	0	11	11	6.3%	0	12	12	6.6%	
A-13	30	30	0	0	0	0.0%	0	0	0	0.0%	
A-14	20	20	0	7	7	35.0%	0	8	8	41.6%	
A-15	25	25	0	1	1	4.0%	0	2	2	6.0%	
A-16	130	130	0	21	21	16.2%	0	29	29	22.3%	
A-17	300	138	0	7	7	4.2%	0	10	10	6.1%	
A-18	350	82	0	6	6	7.3%	0	8	8	9.3%	
A-19	120	30	0	1	1	3.3%	0	1	1	4.8%	
A-20	115	115	0	12	12	10.4%	0	12	12	10.4%	
A-21	25	25	0	2	2	8.0%	0	3	3	12.1%	
A-22	1000	741	16	15	31	4.2%	25	23	48	6.5%	
A-24	100	100	8	4	12	12.0%	18	9	27	27.4%	
A-25	35	35	0	7	7	20.0%	0	7	7	20.0%	
A-26	30	30	0	10	10	33.3%	0	14	14	46.0%	
A-27	10	10	0	1	1	10.0%	0	1	1	10.6%	

Appendix 5-1 Summary of 2006 Zone, Hunt and Statewide Reported and Estimated Deer Harvest											
and Hunter Success (a).											
				PORTE			ESTI	MATED	DEER K	ILL (b)	
Zone	2006	2006				Percent				Percent	
Hunt Number	Tag Quota	Tags Issued	Does	Bucks	Total	Hunter Success	Does	Bucks	Total	Hunter Success	
A-30	40	40	0	9	9	22.5%	0	19	19	48.2%	
A-31	100	957	18	15	33	3.4%	28	23	51	5.3%	
A-32	250	78	0	0	0	0.0%	0	0	0	0.0%	
		l				AL METH				0.070	
G-1	2850	2850	0	327	327	11.5%	0	475	475	16.7%	
G-3	35	35	0	24	24	68.6%	0	24	24	68.6%	
G-6	50	50	0	30	30	60.0%	0	30	30	60.0%	
G-7	20	20	7	2	9	45.0%	7	2	9	45.0%	
G-8	20	20	12	3	15	75.0%	12	3	15	75.0%	
G-9	30	30	16	0	16	53.3%	16	0	16	53.3%	
G-10	300	300	54	62	116	38.7%	54	62	116	38.7%	
G-11	500	500	0	9	9	1.8%	0	9	9	1.8%	
G-12	30	30	5	6	11	36.7%	5	6	11	36.7%	
G-13	300	300	37	4	41	13.7%	57	6	63	21.1%	
G-19	25	25	3	3	6	24.0%	5	5	9	37.1%	
G-21	25	25	0	4	4	16.0%	0	9	9	36.6%	
G-37	25	25	0	17	17	68.0%	0	17	17	68.0%	
G-38	300	300	0	25	25	8.3%	0	36	36	12.0%	
G-39	5	5	0	2	2	40.0%	0	2	2	40.0%	
	l .	ADDITIO	NAL HU	NTS - N	IUZZLEI	OADING	RIFLE		I.	l.	
M-3	20	20	0	17	17	85.0%	0	18	18	89.5%	
M-4	5	5	0	1	1	20.0%	0	1	1	20.0%	
M-5	15	15	0	7	7	46.7%	0	8	8	52.3%	
M-6	80	80	2	2	4	5.0%	3	3	6	7.7%	
M-7	150	150	8	5	13	8.7%	12	7	19	12.7%	
M-8	20	20	0	7	7	35.0%	0	10	10	48.3%	
M-9	15	15	0	6	6	40.0%	0	6	6	42.6%	
M-11	20	20	0	9	9	45.0%	0	9	9	45.0%	
MA-1	150	150	10	4	14	9.3%	23	9	32	21.3%	
MA-3	150	150	0	7	7	4.7%	0	16	16	10.7%	
		ADD	ITIONA	L HUNTS	S – JUN	OR HUNT	S				
J-1	25	25	2	3	5	20.0%	2	3	5	20.0%	
J-3	15	15	0	4	4	26.7%	0	4	4	26.7%	
J-4	15	15	0	12	12	80.0%	0	12	12	80.0%	
J-7	15	15	5	2	7	46.7%	5	2	7	46.7%	
J-8	15	15	2	0	2	13.3%	2	0	2	13.3%	
J-9	5	5	0	0	0	0.0%	0	0	0	0.0%	

Appendix 5-1										
Summary of 2006 Zone, Hunt and Statewide Reported and Estimated Deer Harvest and Hunter Success (a).										
			REPORTED DEER KILL			ESTIMATED DEER KILL (b)				
Zone or Hunt	2006 Tag	2006 Tags				Percent Hunter				Percent Hunter
Number	Quota	Issued	Does	Bucks	Total	Success	Does	Bucks	Total	Success
J-10	60	60	14	27	41	68.3%	14	27	41	68.3%
J-11	40	40	1	2	3	7.5%	1	2	3	7.5%
J-12	10	10	0	7	7	70.0%	0	7	7	70.0%
J-13	40	40	2	3	5	12.5%	2	3	5	12.5%
J-14	30	30	3	3	6	20.0%	3	3	6	20.0%
J-15	10	10	0	6	6	60.0%	0	6	6	60.0%
J-16	75	75	12	2	14	18.7%	12	2	14	18.7%
J-17	25	25	3	0	3	12.0%	3	0	3	12.0%
J-18	75	75	14	1	15	20.0%	14	1	15	20.0%
J-19	25	25	9	5	14	56.0%	9	5	14	56.0%
J-20	20	20	2	4	6	30.0%	2	4	6	30.0%
J-21	50	50	8	11	19	38.0%	8	11	19	38.0%
FUNDRAISING LICENSE TAGS										
Golden Opportunity (c)	5	5	0	5	5	100.0%	0	5	5	100.0%
Open Zone (c)	5	5	0	4	4	80.0%	0	4	4	80.0%
<u>STATEWIDE</u>										
TOTAL	237141	179208	273	14955	15228	8.5%	341	27028	27369	15.3%

- (a) Numbers based on deer tag returns as of 1/12/2007.
- (b) Estimated kill numbers and totals may not agree with other tables due to rounding.
- (c) Archery Only and Fundraising Tag kill is totaled separate and not included within each specific zone.
- (d) Unable to calculate B, C and D3-5 zone success rates due to unknown individual zone effort.

Appendix 5-2 2006 Reported (Actual) Private Lands Management Area (PLM) deer kill.							
Private Land Management Area Name (PLM)	Deer Zone	County	Doe Kill	Buck Kill	Total Kill		
ABERNATHY RANCH	B-5	Shasta		3	3		
BANGOR RANCH	D-3	Yuba		3	3		
BAR B6 WILDLIFE MANAGEMENT AREA	А	Kern		1	1		
BASIN VIEW	X-2	Modoc		5	5		
BELL RANCH	C-4	Tehama		4	4		
BIG BLUFF RANCH	B-5	Tehama		2	2		
BIG MORONGO SPRINGS RANCH	D-14	San Bernardino			0		
BLACK RANCH	C-3	Shasta			0		
BUCKEYE RANCH	Α	Solano		4	4		
BURROWS RANCH	B-5	Tehama		2	2		
CAMP 5 OUTFITTERS	Α	Monterey			0		
CAPISTRAN RANCH	B-1	Mendocino		4	4		
CARLEY RANCH	B-1	Mendocino	1	2	3		
CHIMNEY ROCK RANCH	А	San Luis Obispo	1	5	6		
CHRISTENSEN RANCH	B-1	Mendocino		4	4		
CLARKS VALLEY-RED ROCK RANCH	X-3b	Lassen		7	7		
CLOUDS WARNER MOUNTAIN RANCH	X-3b	Modoc			0		
COON CAMP SPRINGS	X-3a	Lassen		3	3		
COON CREEK RANCH	А	Santa Clara		1	1		
CORNING LAND AND CATTLE COMPANY	B-5	Tehama	1	8	9		
DEFRANCESCO AND EATON RANCH	А	Merced		5	5		
DEMERA RANCH	Α	Lake		2	2		
DIAMOND BACK RANCH	B-5	Tehama		3	3		
EAGLE ROCK	Α	Mendocino		2	2		
EDEN VALLEY RANCH	B-1	Mendocino		12	12		
FIVE DOT RANCH	X-3a	Lassen		3	3		
FIVE DOT RANCH	X-5a	Lassen		2	2		
FIVE DOT RANCH	X-4	Lassen		3	3		
FOWLER RANCH	Α	Lake	3	1	4		
HATHAWAY OAK RUN RANCH	C-3	Shasta		12	12		
HEAVEN'S GATE	B5	Tehama		1	1		
ISLAND MOUNTAIN TRINITY RANCH	B-1	Mendocino			0		
JS RANCH	C-3	Shasta		5	5		
LITTLE DRY CREEK RANCH	C-4	Tehama		_	0		
LLANO SECO	C-3	Butte		14	14		
LONE RANCH	Α	San Benito		2	2		
LOOKOUT RANCH	X-1	Modoc			0		
MARTIN RANCH	Α	Mendocino		3	3		
MASUT COVELO RANCH	B-1	Mendocino		13	13		

Appendix 5-2 2006 Reported (Actual) Private Lands Management Area (PLM) deer kill.							
Private Land Management Area Name (PLM)		County	Doe Kill	Buck Kill	Total Kill		
MASUT REDWOOD VALLEY RANCH	Α	Mendocino		5	5		
MEISSNER RANCH	B-2	Shasta		5	5		
MENDIBOURE RANCH	X-5b	Lassen		1	1		
MILLER-ERIKSON RANCH	B-1	Mendocino		6	6		
PBM FARMS	C-1	Siskiyou		3	3		
PINECREEK CATTLE CO MADELINE RANCH	X-3a	Lassen		3	3		
PINE RANCH	Α	Yolo		5	5		
POCKET RANCH	Α	Sonoma	2	4	6		
POTTER VALLEY WMA	Α	Mendocino	2	8	10		
PRATHER RANCH	X-1	Siskiyou		6	6		
R MOUNTAIN RANCH	B-1	Mendocino		3	3		
RANCHO GARATE	X-5b	Lassen		4	4		
RANCHO LA CUESTA	Α	San Benito		2	2		
ROARING RIVER RANCH	B-5	Shasta			0		
ROBINSON CREEK RANCH	Α	Mendocino		1	1		
ROCK CREEK RANCH	C-4	Butte		15	15		
ROOSTER COMB RANCH	Α	Stanislaus		2	2		
ROSENDAHL RANCH	X-3b	Modoc		1	1		
SANTA CATALINA ISLAND	D-15	Los Angeles	118	117	235		
SCHNEIDER RANCH	B-1	Mendocino		10	10		
SEVEN SPRINGS RANCH	Α	Mendocino		2	2		
SHAMROCK RANCH	B-1	Mendocino	2	27	29		
SILLER RANCH (PEARSON PROPERTY)	D-3	Yuba		2	2		
SL RANCH	X-3a	Modoc		3	3		
SNOWSTORM RANCH	X-5a	Lassen		2	2		
SOUTH KNOB RANCH	X-3a	Lassen		2	2		
SPANISH VALLEY RANCH	Α	Napa	1	5	6		
SPRING VALLEY RANCH	Α	Mendocino		6	6		
STEWART RANCH	B-1	Trinity	19	34	53		
SUGARLOAF LAND AND CATTLE COMPANY	D-3	Yuba		4	4		
SUMMER CAMP	B-1	Mendocino	5	35	40		
TEJON RANCH	D-10	Kern	22	89	111		
TRIPLE B RANCH	C-3	Shasta		3	3		
WHITE CLOUD RESOURCES	B-1	Mendocino	1		1		
WILLIAMS RANCH	B-5	Shasta		12	12		
WORK RANCH	Α	Monterey	3	2	5		
2006 STATEWIDE PLM	181	570	751				