





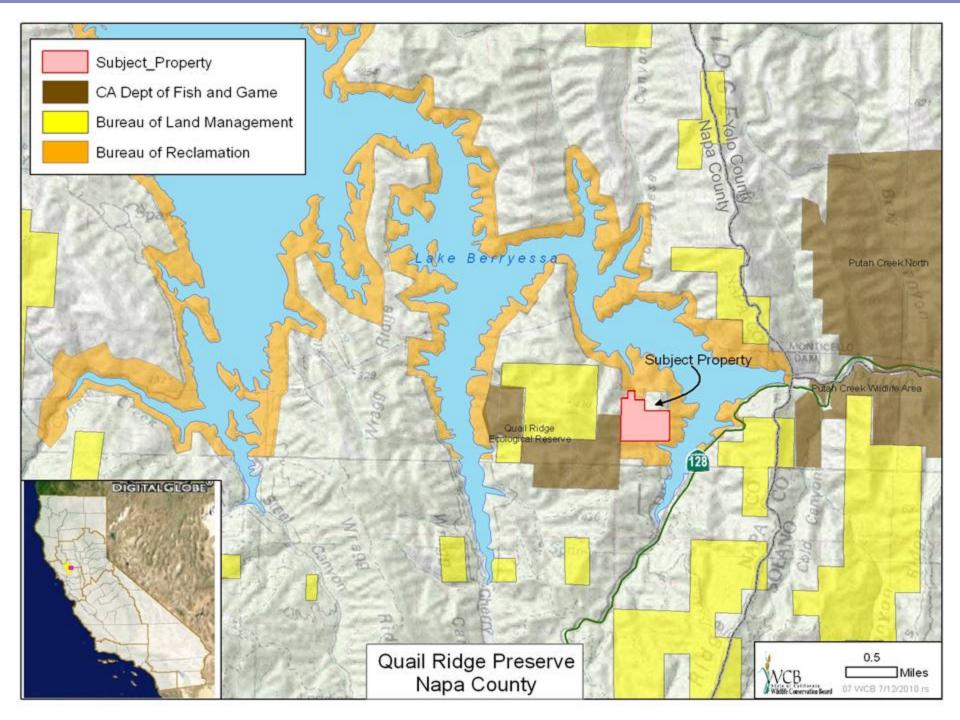
Proposed trailhead (top right)



End of proposed trail - Phantom Falls



Current parking lot and entrance are not ADA accessible.



7 Quail Ridge Reserve Napa County

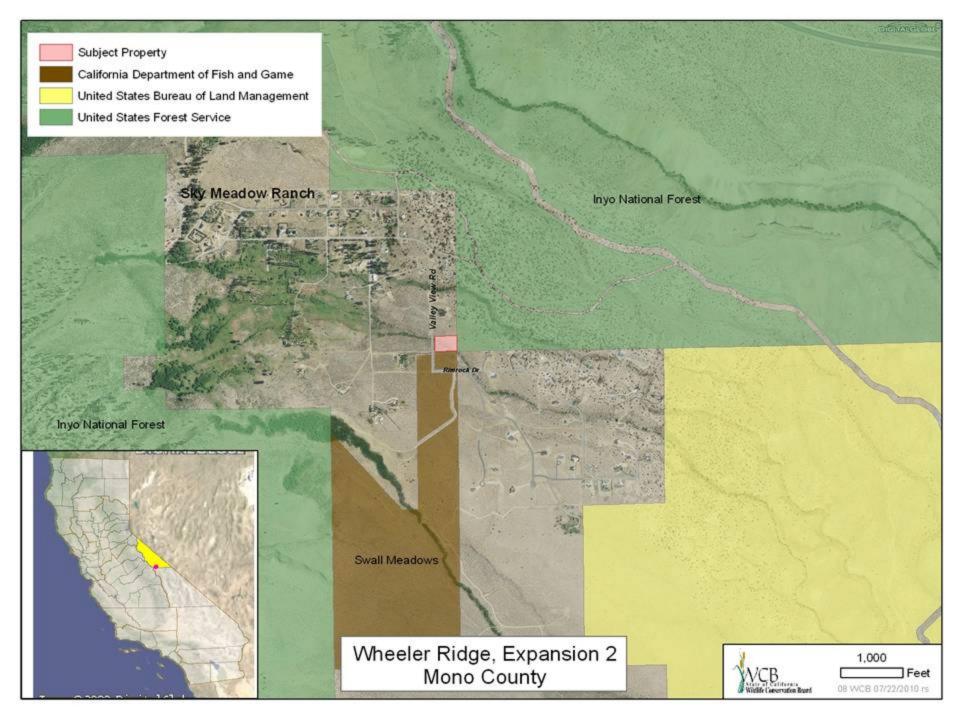


View North Toward Property, Easement Road In Foreground.

7 Quail Ridge Reserve Napa County



Example of Solar Powered Communications Station.





Looking south past Tom's Place and the wintering valley for the Mule Deer.



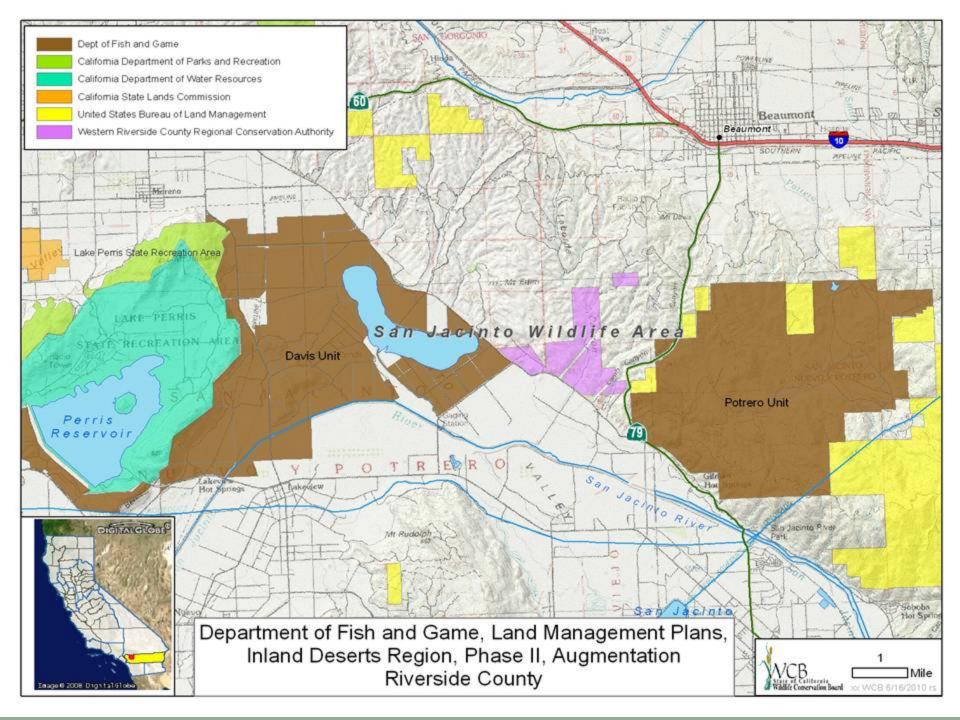
Looking west at Wheeler Ridge.



Looking southwest at deer range habitat which is being subdivided into 2 acre lots for residential development.



Mule deer crossing the valley.





White-faced ibis over seasonal wetlands



Permanent wetlands and riparian habitat



Riparian restoration project



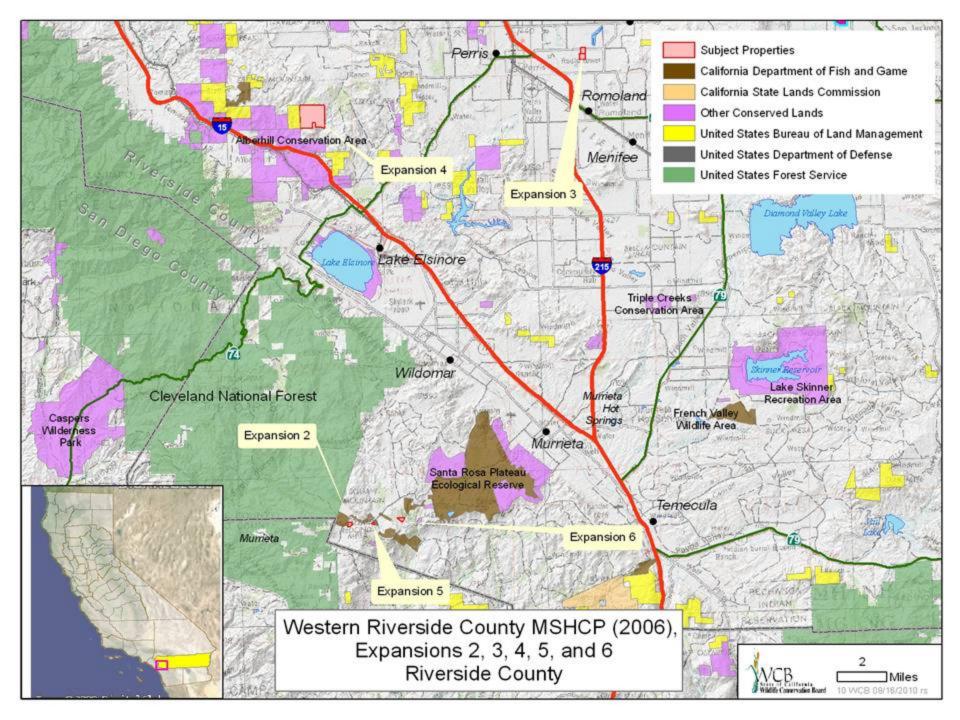
Spring bloom at San Jacinto



Potrero Unit uplands




Potrero Unit uplands





Expansion 2, Looking north on the property.




Expansion 3, Looking north on the property.



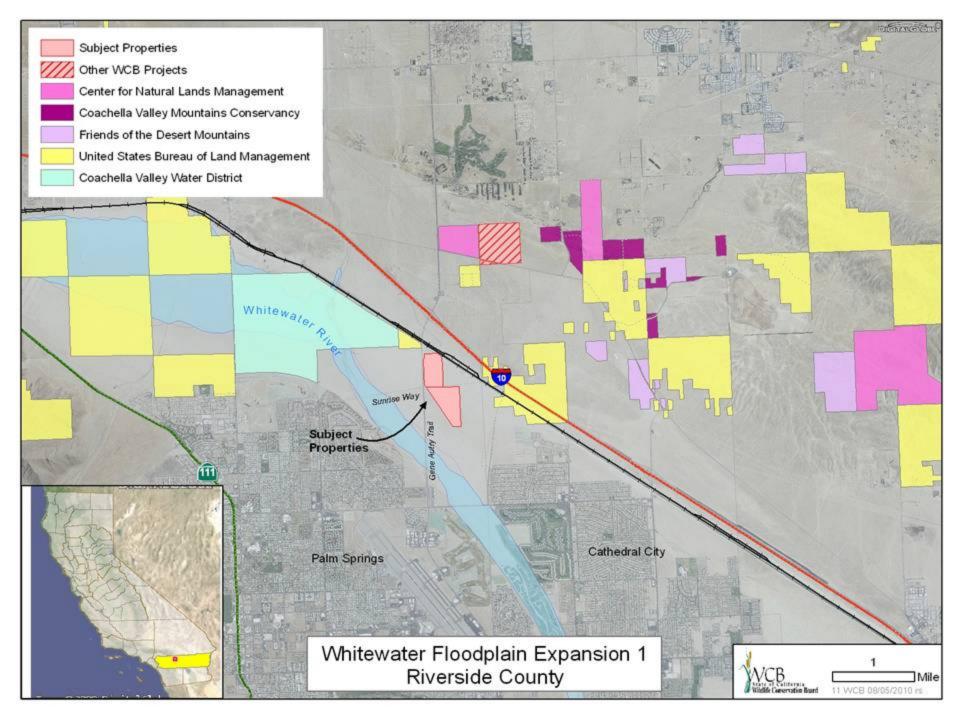
Expansion 4, Looking east on the property.



Expansion 5, Looking east on the property.



Expansion 6, Looking northwest on the property.





Looking east from Gene Autry Trail.



Looking west over Gene Autry Trail at the original Whitewater Floodplain acquisition.



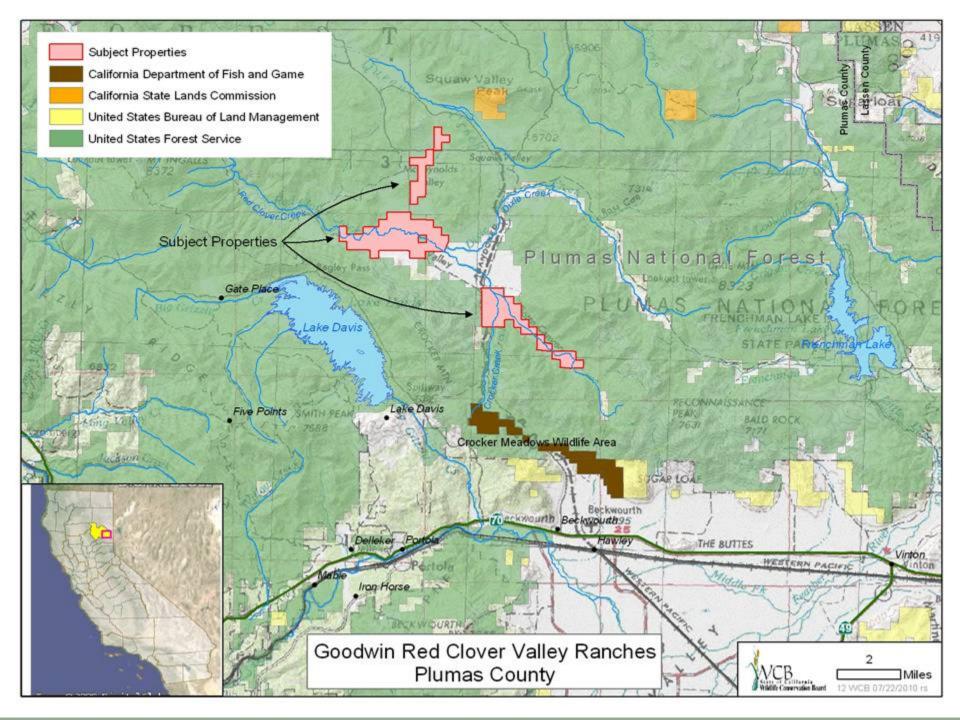
Looking north towards Highway 10 and the blowsand habitat.



Picture of Coachella Valley Fringe-toed lizard found on the property.



Another Coachella Valley Fringe-toed lizard found on the property.



12 Goodwin Red Clover Valley Ranches Plumas County



Alpine meadow and surrounding pine forest

12 Goodwin Red Clover Valley Ranches Plumas County



Red Clover Valley alpine meadow flowers.



Red Clover Valley wildflowers – the ranch has numerous ecological sites including wet meadows, forest, riparian areas, native grassland, sagebrush steppe.



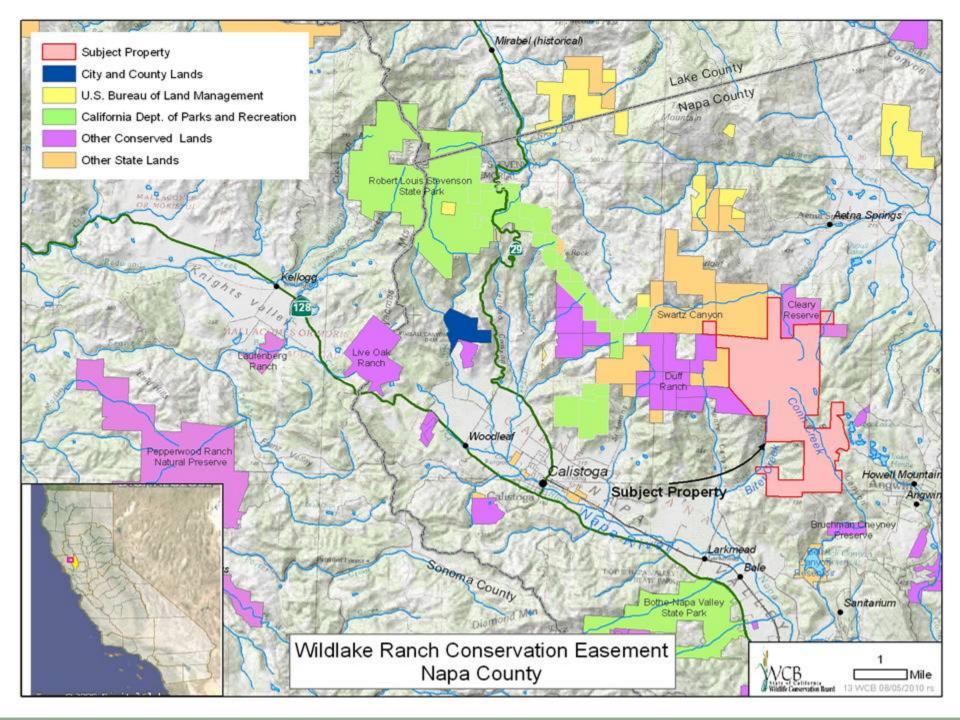
Lower Red Clover Creek restoration project.



Red Clover Valley alpine meadow flowers.



Goodwin Cattle – Red Clover Valley



13 Wildlake Ranch Conservation Easement Napa County




Cobb Mountain Lupine, a locally rare plant that occurs on the Wildlake property.

13 Wildlake Ranch Conservation Easement Napa County




Lake at Wildlake Ranch.

13 Wildlake Ranch Conservation Easement Napa County

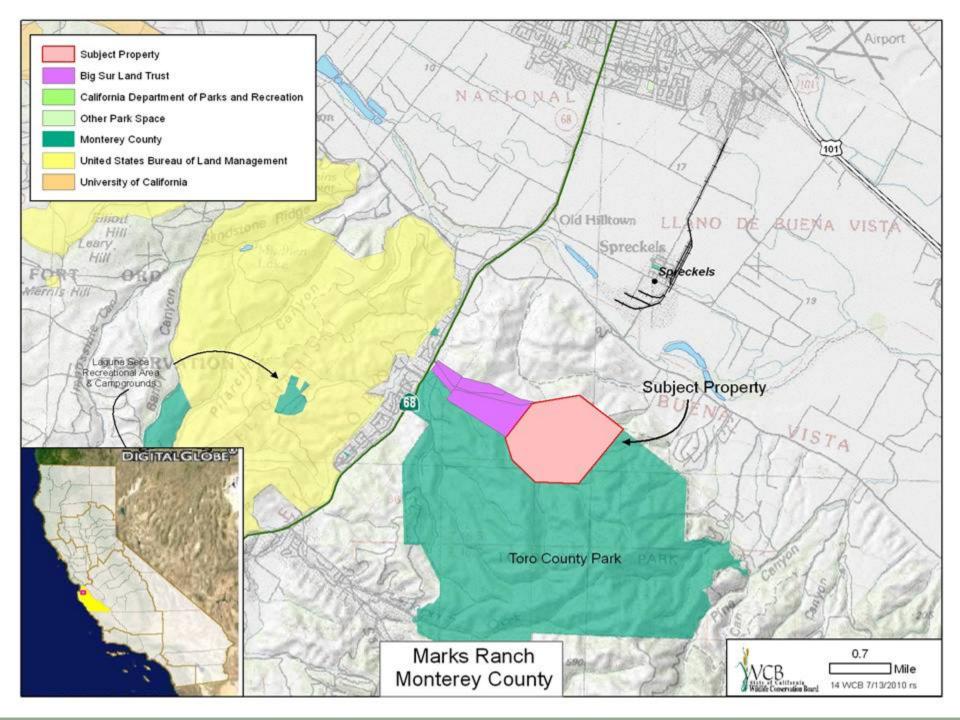


Spring flowers at Wildlake Ranch property.

13 Wildlake Ranch Conservation Easement Napa County



OVERVIEW OF NAPA VALLEY AND WILDLAKE RANCH





Spring wildflowers on the property



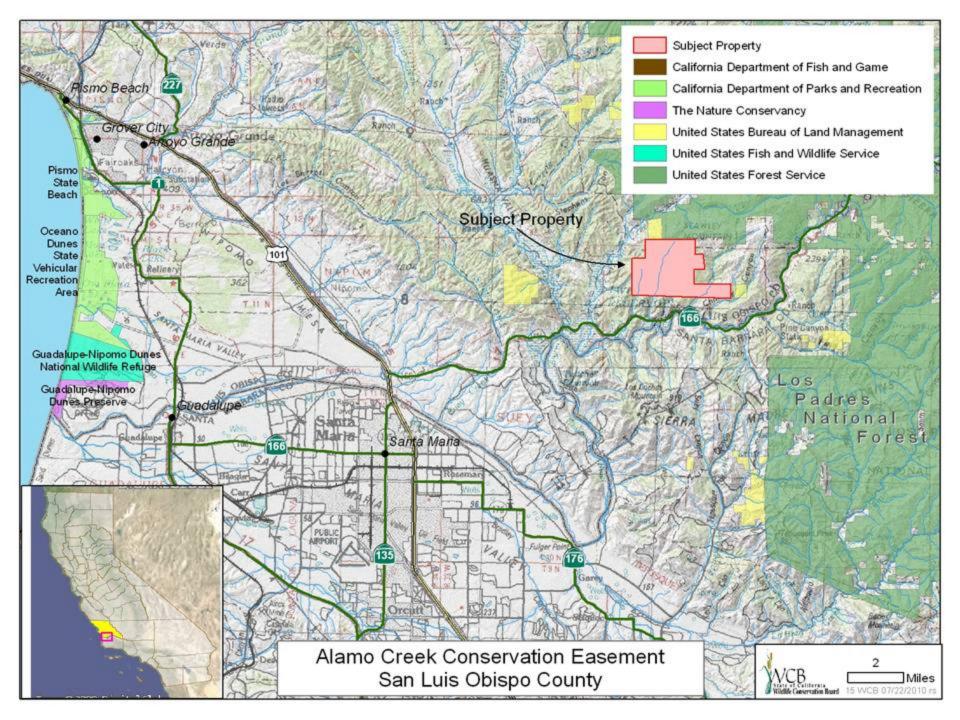
Photo of a badger taken on the property with a wildlife motion camera



Grasslands and rolling hills found on the property



Oak stands on the hills of the property



15 Alamo Creek Conservation Easement San Luis Obispo County



Mixed oak woodlands and grassland.

15 Alamo Creek Conservation Easement San Luis Obispo County




Eastern portion of the ranch.

15 Alamo Creek Conservation Easement San Luis Obispo County



View of Sierra Madre Mountains.

15 Alamo Creek Conservation Easement San Luis Obispo County



Sierra Madre Mountains.

15 Alamo Creek Conservation Easement San Luis Obispo County

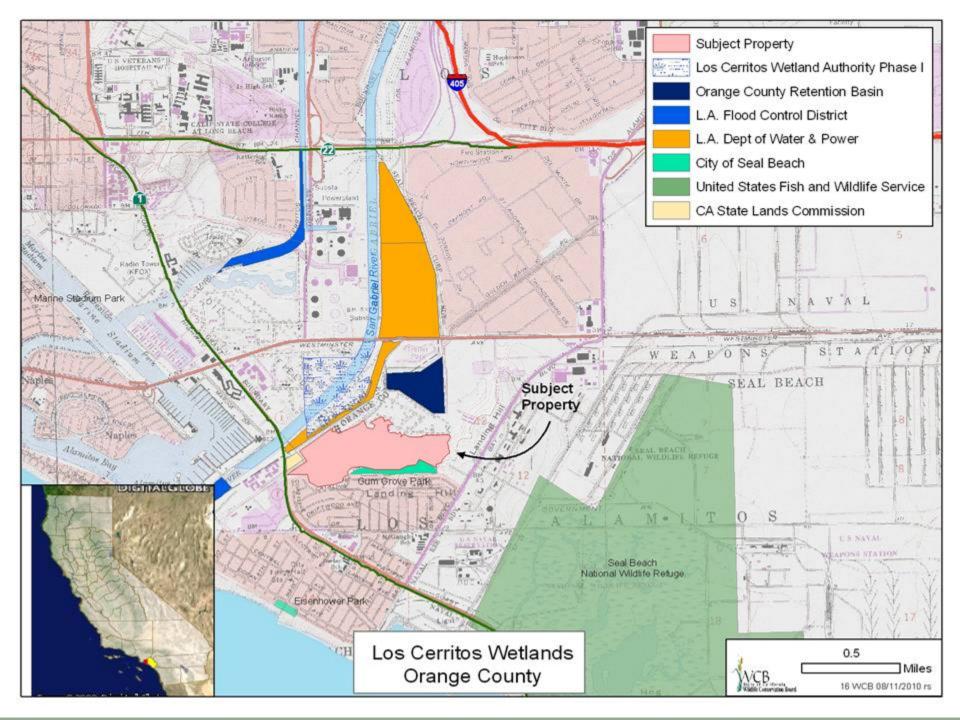


View of oaks from the center ridge.

15 Alamo Creek Conservation Easement San Luis Obispo County



Valley Oak Savannah-eastern portion of ranch.





Access to subject property through Gum Grove Park.



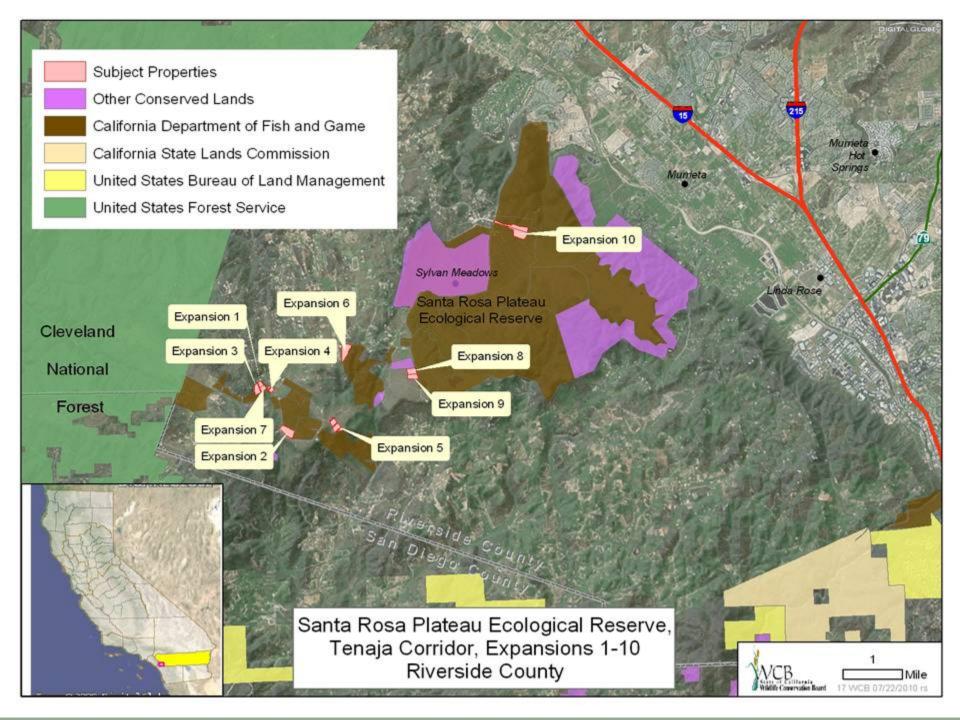
Brackish water from the San Gabriel River.




Low Tide.



High Tide.




17 Santa Rosa Plateau Ecological Reserve, Tenaja Corridor, Expansions 1 - 10 Riverside County



Expansion 3

17 Santa Rosa Plateau Ecological Reserve, Tenaja Corridor, Expansions 1 - 10 Riverside County

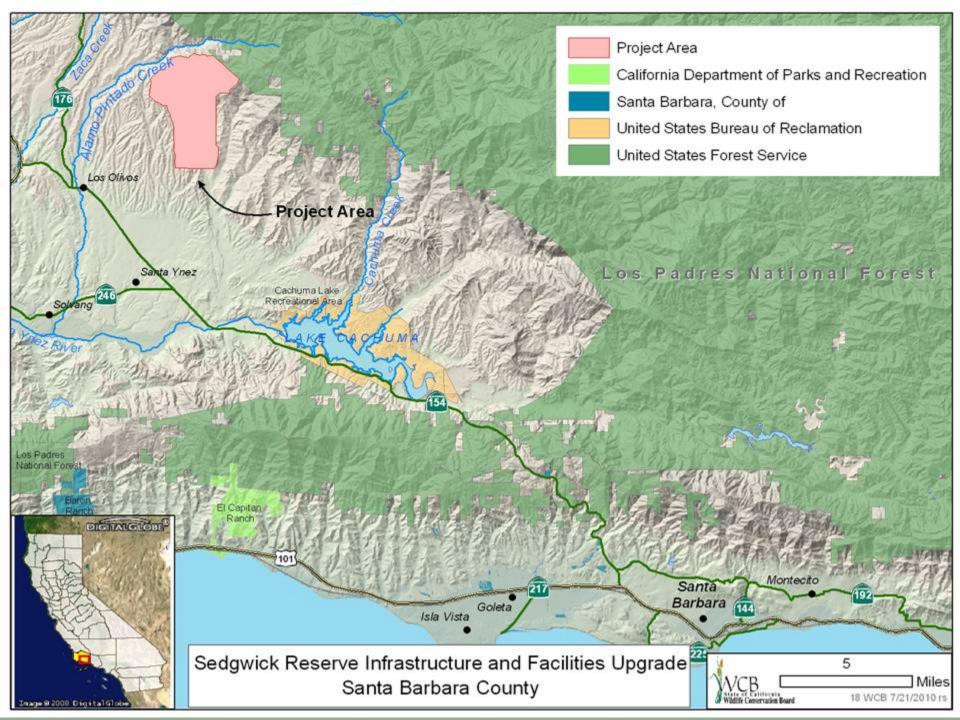


Expansion 6

17 Santa Rosa Plateau Ecological Reserve, Tenaja Corridor, Expansions 1 - 10 Riverside County



Expansion 10





Sedgwick Reserve (headquarters area in center) located among oak woodlands.






Current Utilities: On left, water hydrant is the terminus of current potable water system.

This will be the start of water distribution lines on the Reserve for this project.

On right, electrical panels will be removed from pole, consolidated, and attached to separate panel.

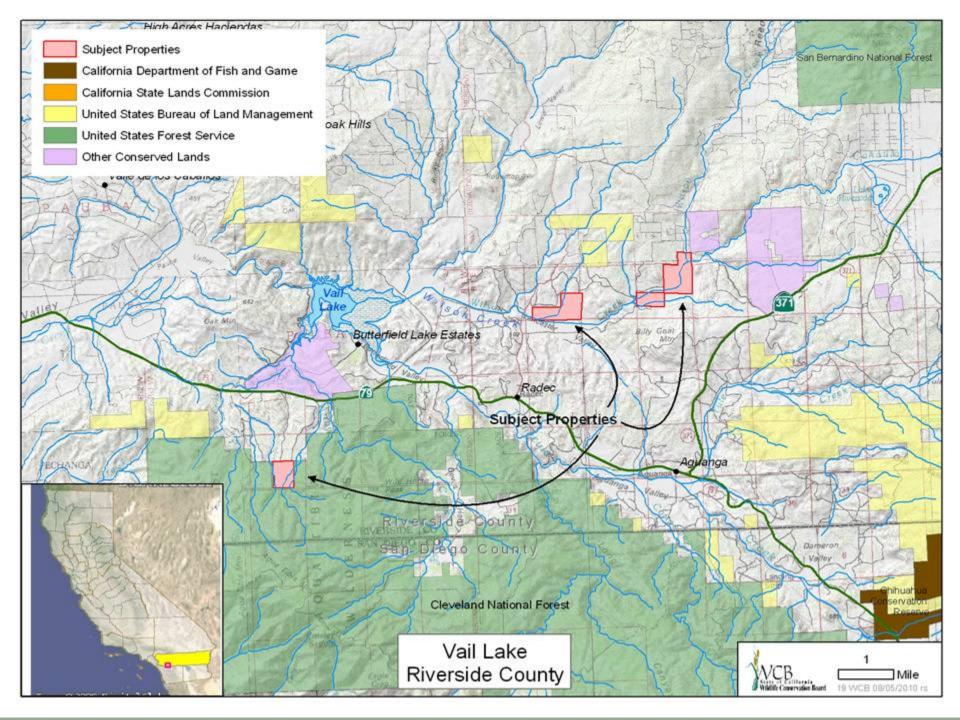


Chicken Coop to be demolished,

but historic barn will be preserved for now and renovated in future phase .



Pole Barn will be demolished and a new Maintenance Shop will be placed within the boundary of the red outline.






Looking down towards the properties and Wilson Creek .



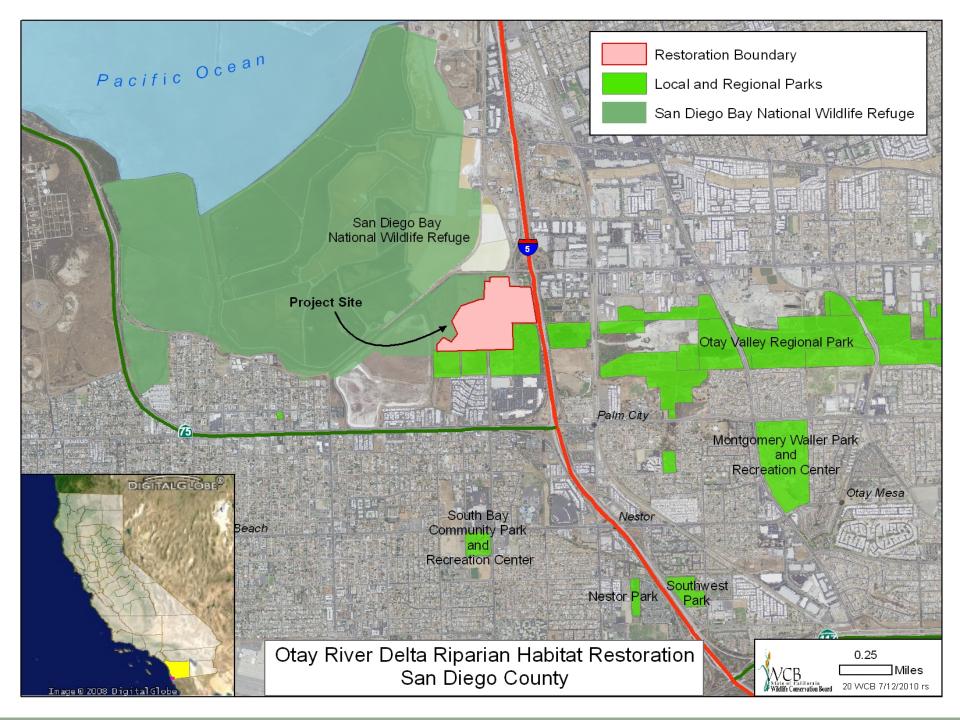
Looking west at the properties and Vail Lake.

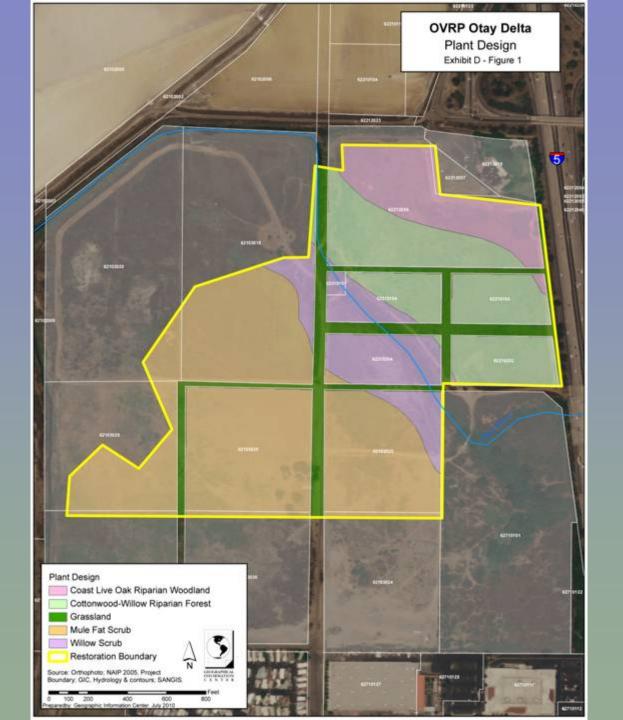


Looking south at Vail Lake.



Looking south at the Cleveland National Forest .





20 Otay River Delta Riparian Habitat Restoration San Diego County



The existing vegetation on the site is dominated by invasive chrysanthemum.

20 Otay River Delta Riparian Habitat Restoration San Diego County



Note the berm in the background separating the restoration site from the river.

20 Otay River Delta Riparian Habitat Restoration San Diego County



Another view of the site. The willows in the background are lining the river channel.

20 Otay River Delta Riparian Habitat Restoration San Diego County



Least Bell's Vireo nest

21 San Joaquin and Contra Costa Counties Conservation Planning Areas

