South Point State Marine Reserve

Southern California - Established January 2012



What is a California marine protected area (or "MPA")?

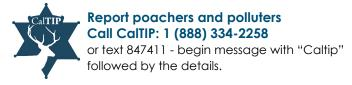
An MPA is a type of managed area primarily set aside to protect or conserve marine life and habitats in marine or estuarine waters. California's MPA Network consists of 124 areas with varying levels of protection, and 14 special closures, all designed to help safeguard the state's marine ecosystems. Fishing and collecting are banned at marine reserves such as South Point State Marine Reserve, providing this MPA with the highest level of protection.

One goal for California's MPAs was to strategically place them near each other to form an interconnected network that would help to preserve the flow of life between marine ecosystems. Within that network each MPA has unique goals and regulations, and non-consumptive activities, permitted scientific research, monitoring, and educational pursuits may be allowed.

Why was this location chosen for a state marine reserve?

One of the goals for South Point State Marine Reserve is to protect the diverse rocky reef, kelp forest, surfgrass, and sandy plain habitat found at this location, where warm water currents from the tropics and cold water currents from Alaska converge. The resulting rich and varied marine life here includes many different species. The reserve's dense surfgrass beds shelter young fish, rock crabs, pipefish, and perch. Rocky reefs and kelp forests teem with California sheephead, white seabass, and California spiny lobster foraging for food. Offshore, deepwater visitors such as tuna, mahi mahi, and Risso's dolphin are also seen.

South Point State Marine Reserve was established as one of 13 Channel Islands MPAs in 2003, and re-established as part of the statewide MPA Network in 2012. The reserve shares a southern border with the federal South Point Marine Reserve, and overlaps a portion of the Channel Islands National Marine Sanctuary and Channel Islands National Park. Placing a state marine reserve here provides very high levels of protection for local marine species and the habitats they use.





Quick Facts: South Point State Marine Reserve

• MPA size: 13.08 square miles

• Shoreline span: 3.8 miles

• Depth range: 0 to 1,071 feet

Habitat composition:

Rock: 1.95 square miles

Sand/mud: 12.13 square miles















Further Information:

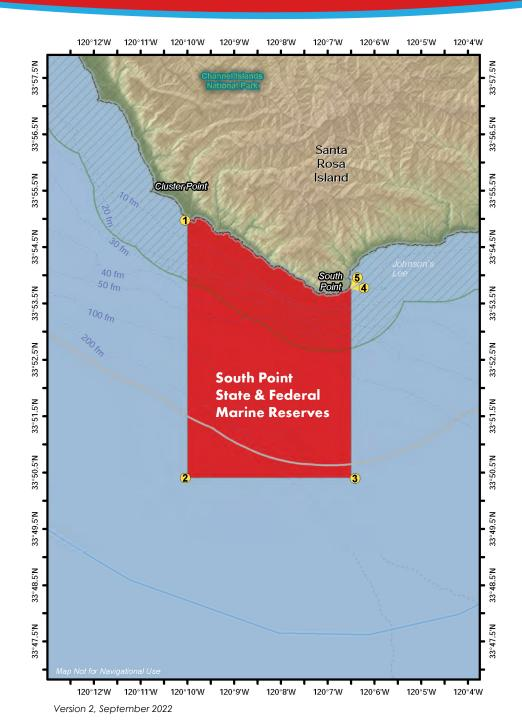
- MPA Website: <u>www.wildlife.ca.gov/MPAs</u>
- MPA and Sportfishing Interactive Map: www.wildlife.ca.gov/OceanSportfishMap
- Email: <u>AskMarine@wildlife.ca.gov</u>

Photos - *Upper:* South Point, Santa Rosa Island, photo © Tim Hauf, www.timhaufphotography.com Lower right: Young California sheephead with sea urchins and other invertebrates at the reserve, photo © Tom Turner CC BY-NC 2.0. Lower left: Risso's dolphin at the reserve, photo © John Garrett CC BY-NC 2.0.

South Point State and Federal Marine Reserves

Southern California - Channel Islands





South Point State and Federal Marine Reserves Boundary and Regulations

This area includes South Point State Marine Reserve and the adjoining federal South Point Marine Reserve*. Coordinates are provided for outer boundaries of the joined state and federal areas.

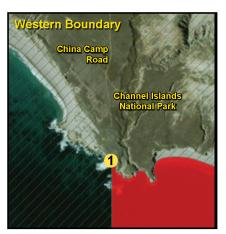
Boundary:

This area is bounded by the mean high tide line and straight lines connecting the following points in the order listed:

33° 55.014' N. lat. 120° 10.000' W. long.1; 33° 50.400' N. lat. 120° 10.000' W. long.2; 33° 50.400' N. lat. 120° 06.500' W. long.3; 33° 53.800' N. lat. 120° 06.500' W. long.4; and 33° 53.800' N. lat. 120° 06.544' W. long.5

Permitted/Prohibited Uses:

It is unlawful to injure, damage, take, or possess any living, geological, or cultural marine resource.





^{*} The state reserve and federal reserve share identical regulations. For state reserve boundaries only, see CCR Title 14, Section 632. For federal reserve boundaries only, see Code of Federal Regulations, Federal Register 15 Part 922 and 50 CFR Part 660.

Take may be authorized for research, restoration, and monitoring purposes under a scientific collecting permit. See California Code of Regulations Title 14, Section 632(a).

The information in this document does not replace the official regulatory language found in the California Code of Regulations Title 14, Section 632. View these regulations online at www.wildlife.ca.gov/Conservation/Marine/MPAs/Network.