

7 Six Rivers (Valley View), Humboldt County

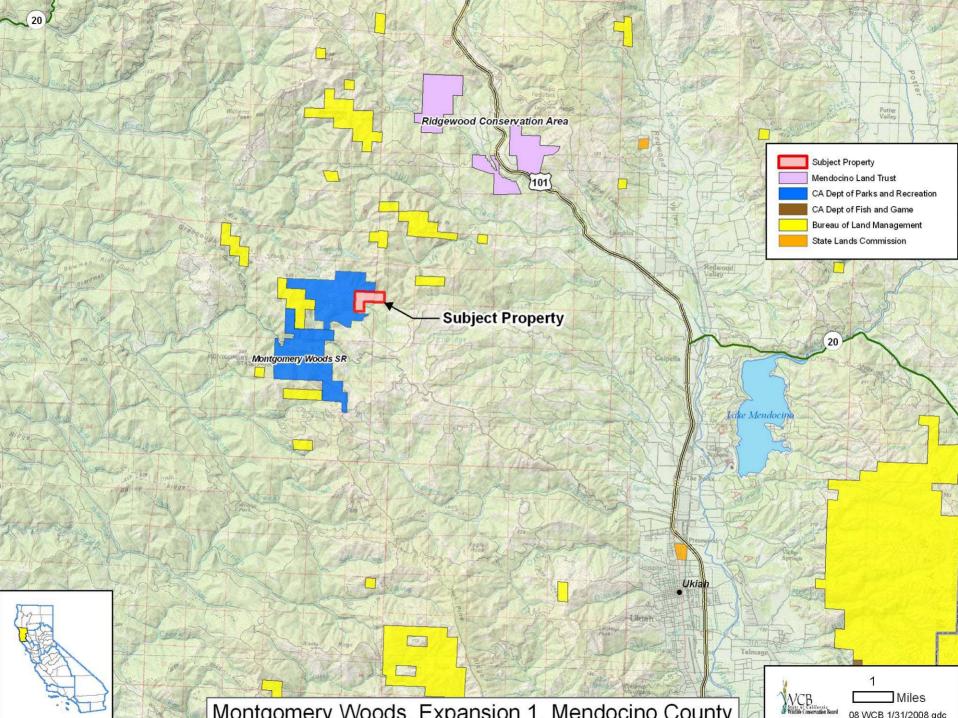


Southerly View from Northern Portion of Property


7 Six Rivers (Valley View), Humboldt County



Westerly View from Middle of Property



8 Montgomery Woods, Expansion 1, Mendocino County



Northwesterly View from Southern Portion of Property

8 Montgomery Woods, Expansion 1, Mendocino County

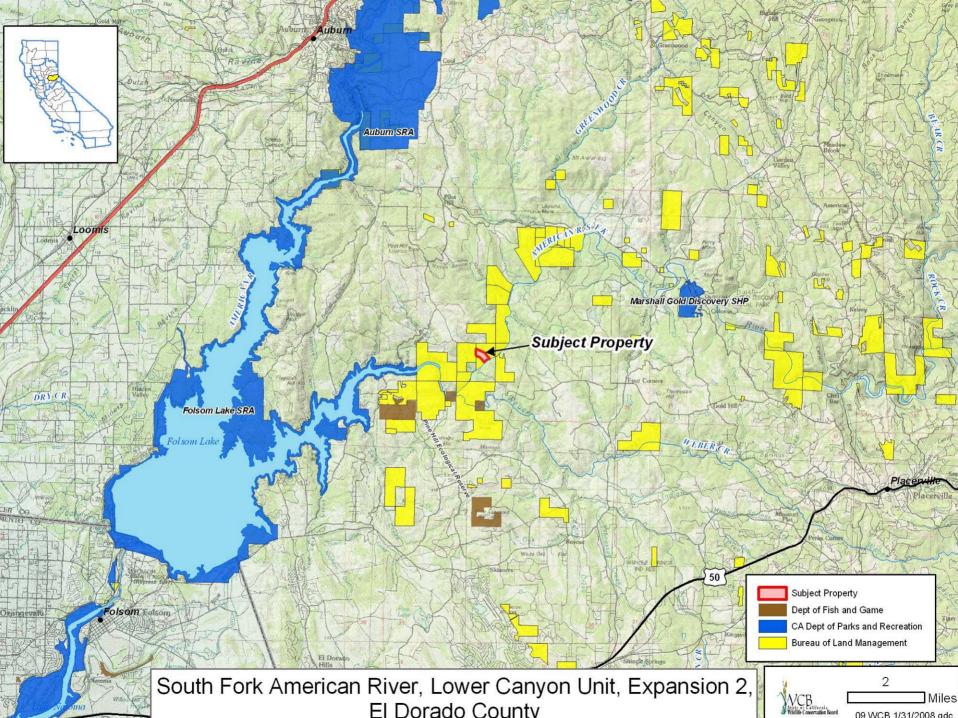


Old Growth Redwood on Southern Portion of Property

8 Montgomery Woods, Expansion 1, Mendocino County




Southeasterly View from Northern Portion of Property



9 South Fork American River, Lower Canyon Unit, Expansion 2, El Dorado County

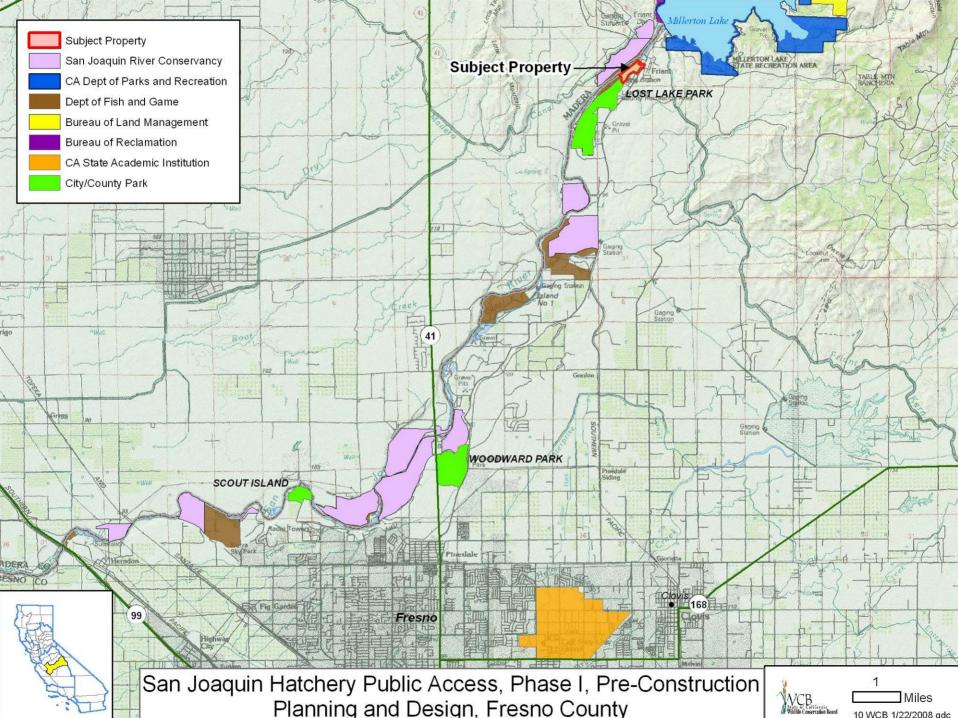
Upland portion of 40-acre property, looking southwest.



9 South Fork American River, Lower Canyon Unit, Expansion 2, El Dorado County




River front view along the South Fork American River, looking southwest.



10 San Joaquin River Public Access, Phase I, Pre-Construction Planning and Design, Fresno County



10 San Joaquin River Public Access, Phase I, Pre-Construction Planning and Design, Fresno County

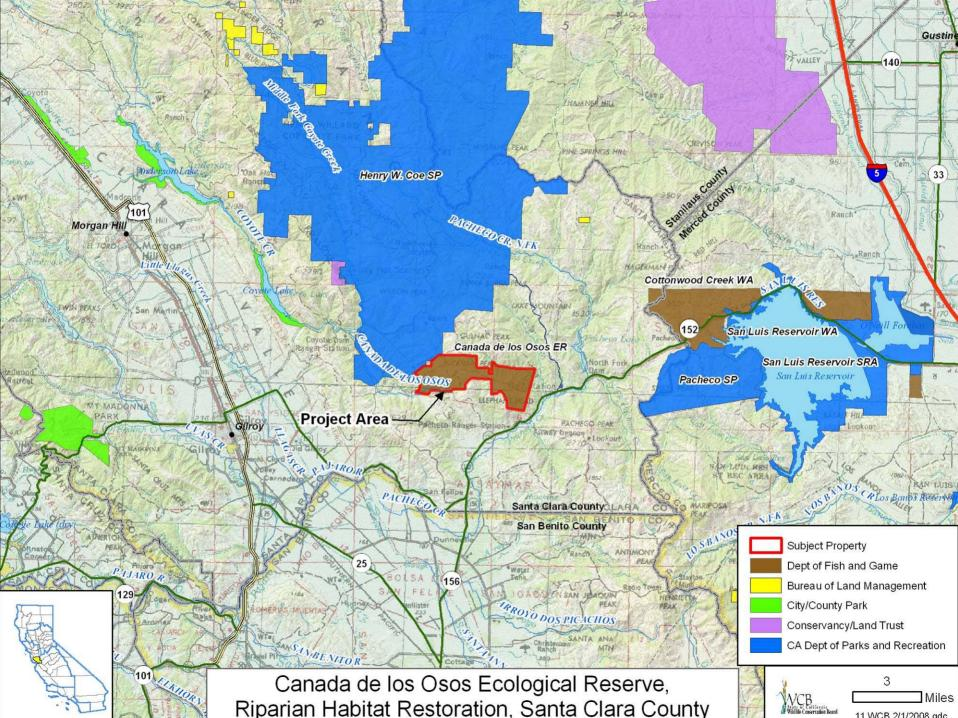


10 San Joaquin River Public Access, Phase I, Pre-Construction Planning and Design, Fresno County



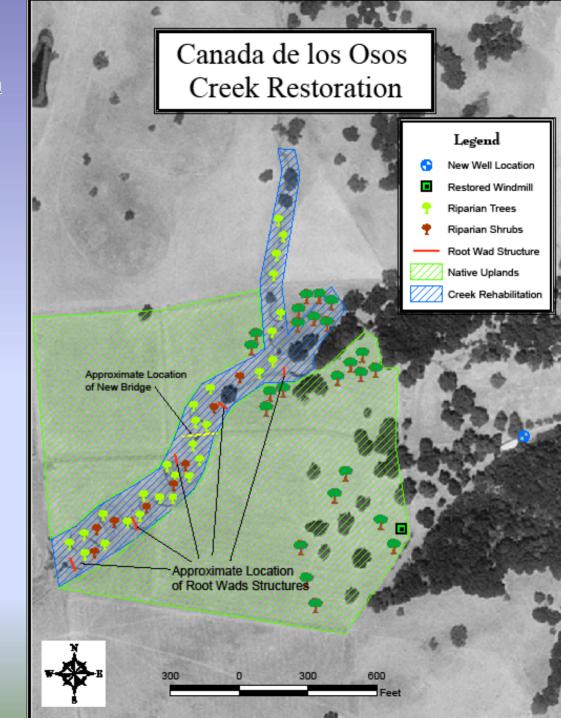
10 San Joaquin River Public Access, Phase I, Pre-Construction Planning and Design, Fresno County





11 Canada de los Osos Ecological Reserve, Riparian Habitat Restoration, Santa Clara County

Conceptual Plan Of Restoration



11 Canada de los Osos Ecological Reserve, Riparian Habitat Restoration, Santa Clara County



Creek erosion: extreme cutbank

11 Canada de los Osos Ecological Reserve, Riparian Habitat Restoration,
Santa Clara County




Bank sloughing on Creek

11 Canada de los Osos Ecological Reserve, Riparian Habitat Restoration, Santa Clara County

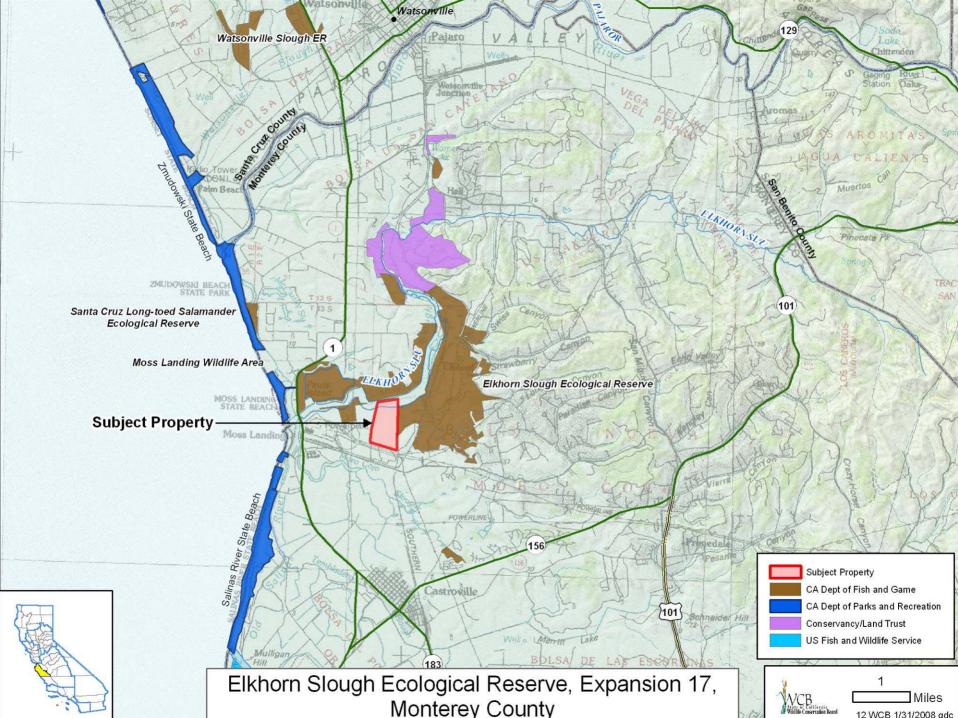


Severe headcut on creek

11 Canada de los Osos Ecological Reserve, Riparian Habitat Restoration, Santa Clara County



Looking south towards meadow across creek meanders.



12 Elkhorn Slough Ecological Reserve, Expansion 17, Monterey County

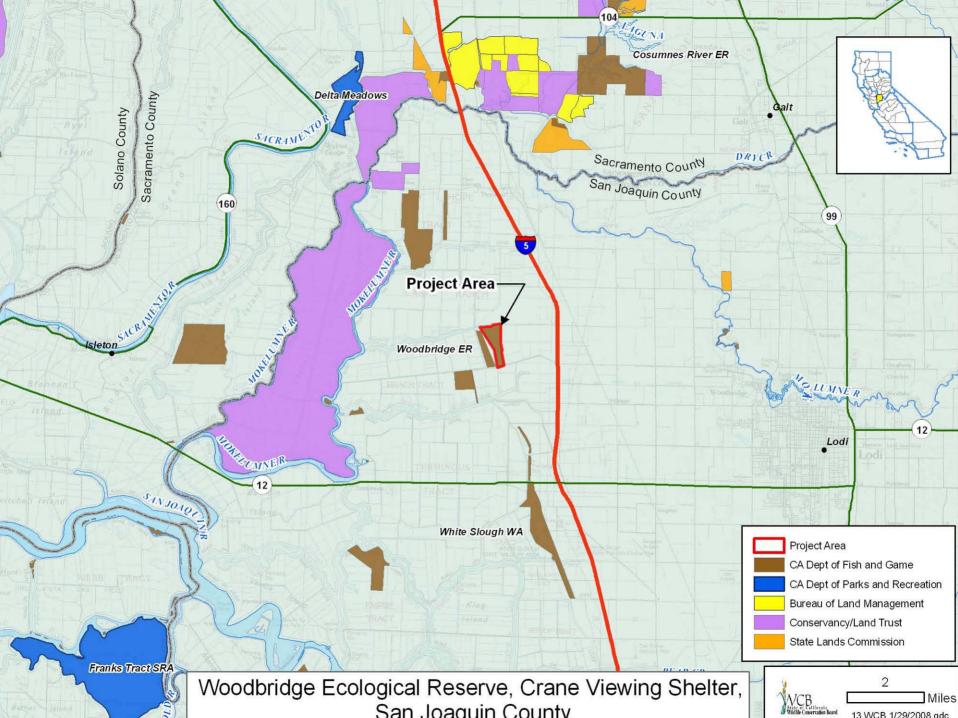


Wetlands adjacent to slough on property.

12 Elkhorn Slough Ecological Reserve, Expansion 17, Monterey County



Uncultivated land on property.



13 Woodbridge Ecological Reserve, Crane Viewing Shelter, San Joaquin County

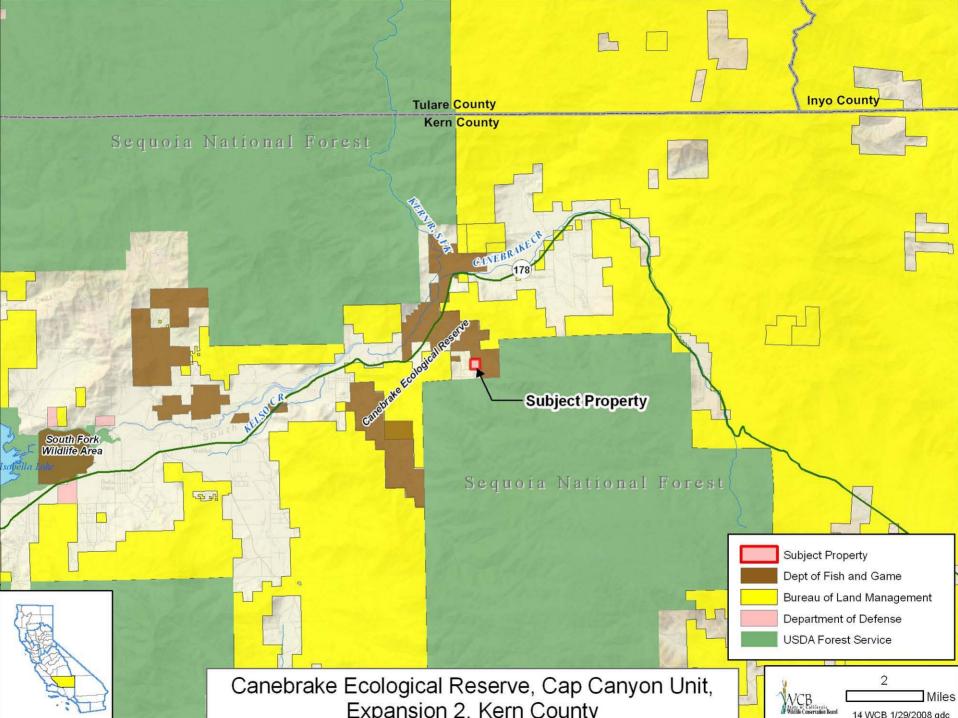


A fallen tree has damaged the already aging existing viewing structure.

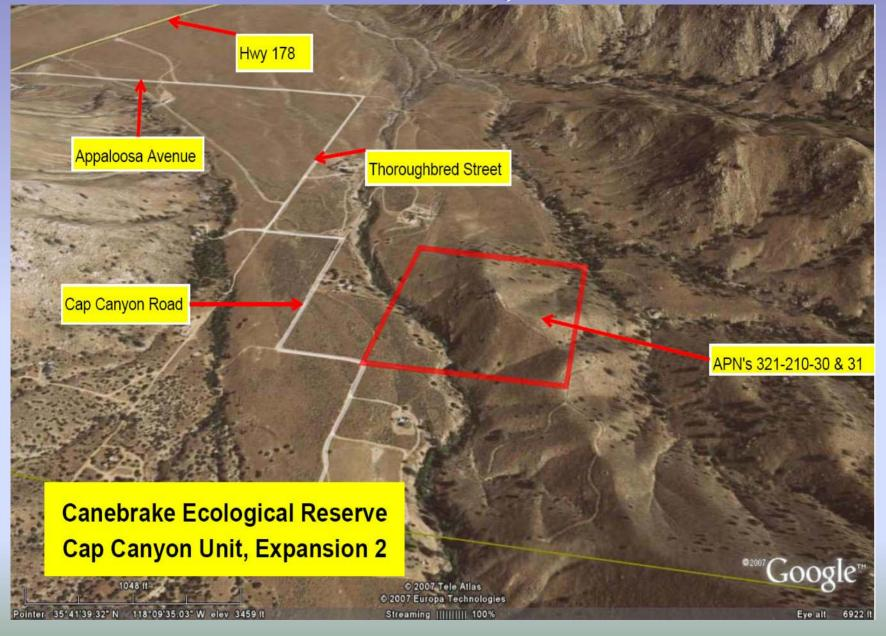
13 Woodbridge Ecological Reserve, Crane Viewing Shelter, San Joaquin County




A weedy area adjacent to the existing structure will become additional parking.




14 Candbrake Ecological Reserve, Cap Canyon Unit, Expansion 2, Kern County



14 Candbrake Ecological Reserve, Cap Canyon Unit, Expansion 2, Kern County



14 Candbrake Ecological Reserve, Cap Canyon Unit, Expansion 2, Kern County



Looking South (upstream) from Eastern slope of Cap Canyon, near center of property, riparian corridor running through length of picture


14 Candbrake Ecological Reserve, Cap Canyon Unit, Expansion 2, Kern County




Near Southeast corner of property looking North from ridge top toward existing DFG/Cap Canyon Unit, canyon of south Fork of Kern River in distance

14 Candbrake Ecological Reserve, Cap Canyon Unit, Expansion 2, Kern County

Riparian corridor as it prepares to exit western boundary of property




14 Candbrake Ecological Reserve, Cap Canyon Unit, Expansion 2, Kern County

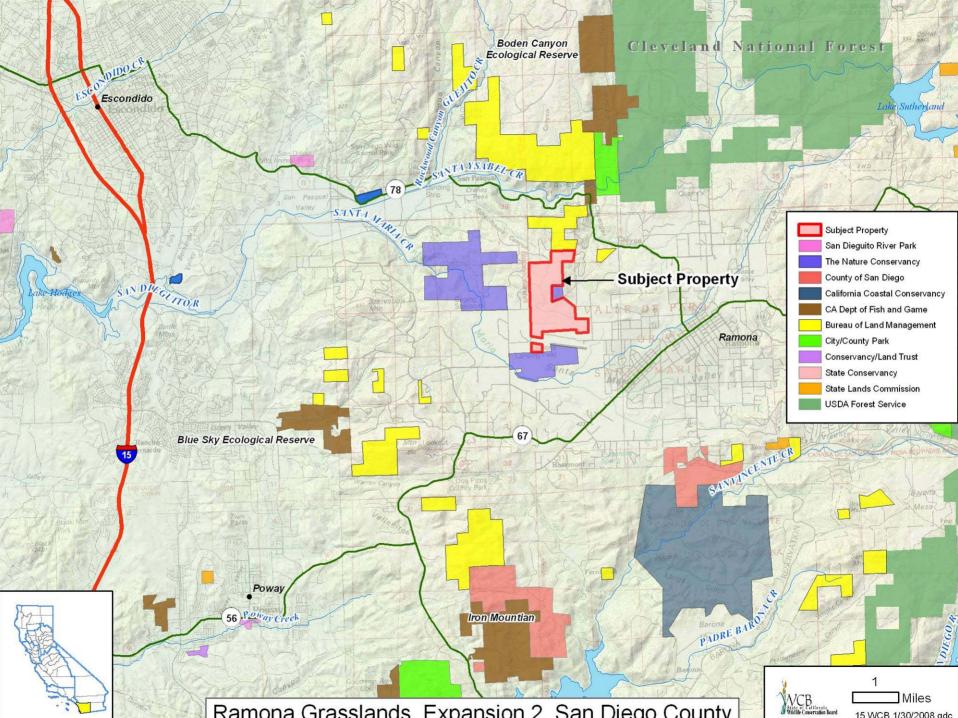


Looking southeast (upstream) at the riparian corridor from Western boundary of property

14 Candbrake Ecological Reserve, Cap Canyon Unit, Expansion 2, Kern County

Looking North-Northeast from the Southern edge of property






15 Ramona Grasslands, Expansion 2, San Diego County

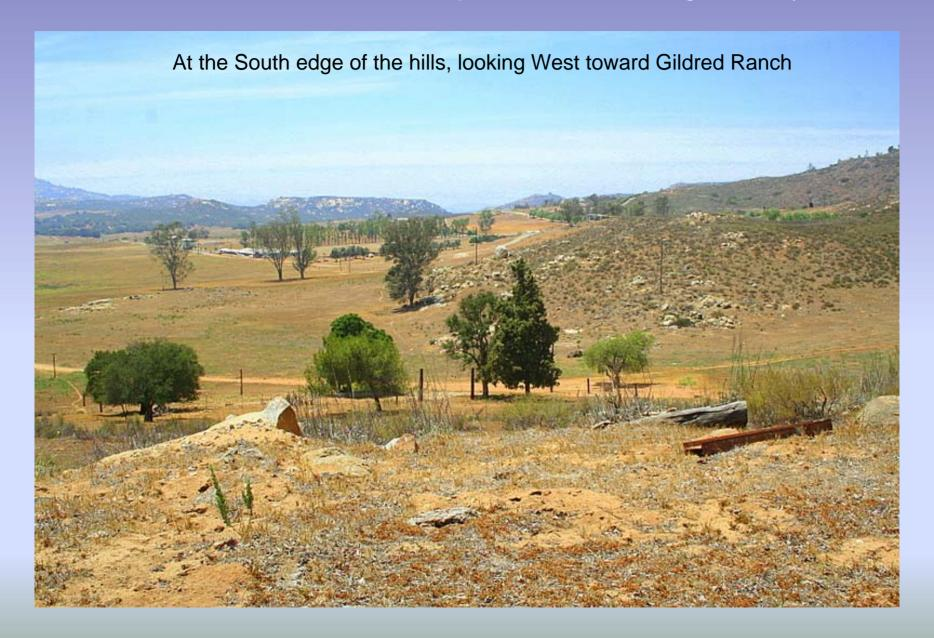


Upland Valley on the North end of the Property


15 Ramona Grasslands, Expansion 2, San Diego County




15 Ramona Grasslands, Expansion 2, San Diego County

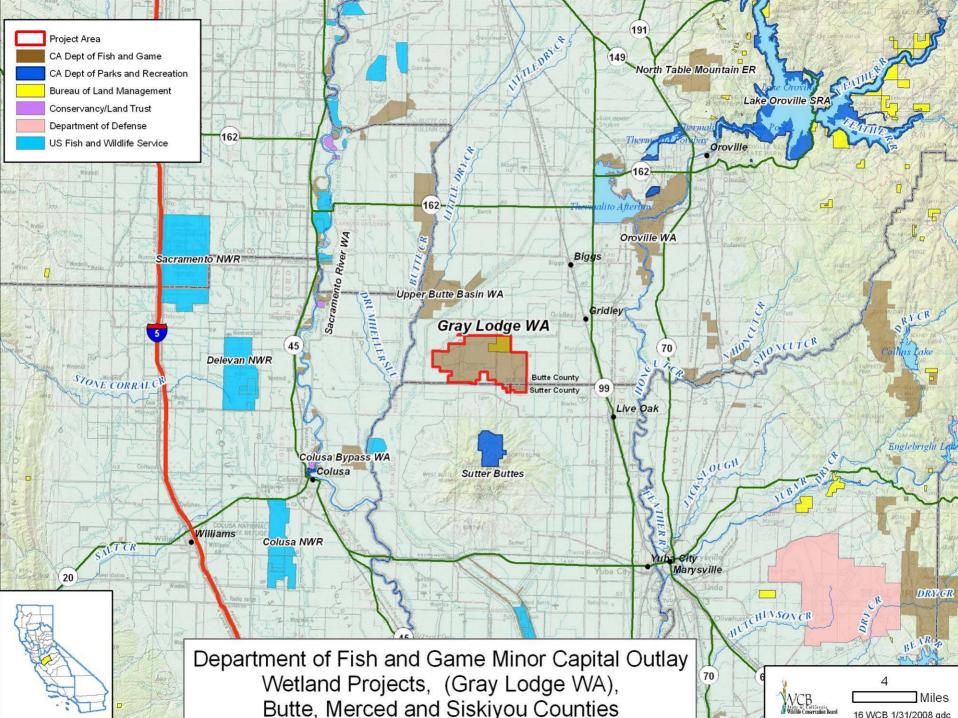


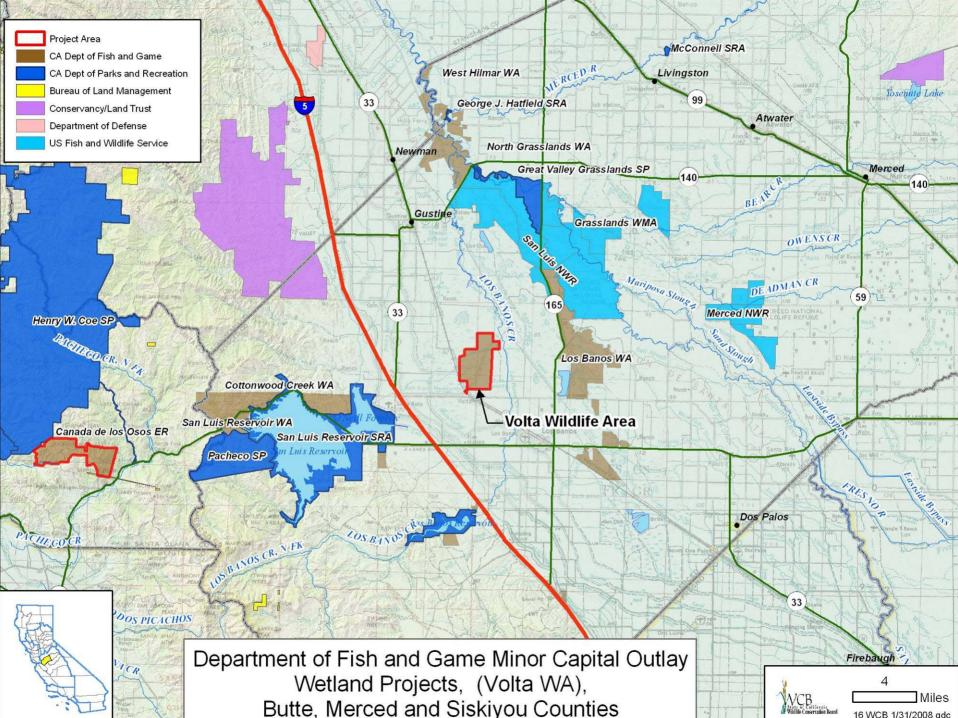
15 Ramona Grasslands, Expansion 2, San Diego County

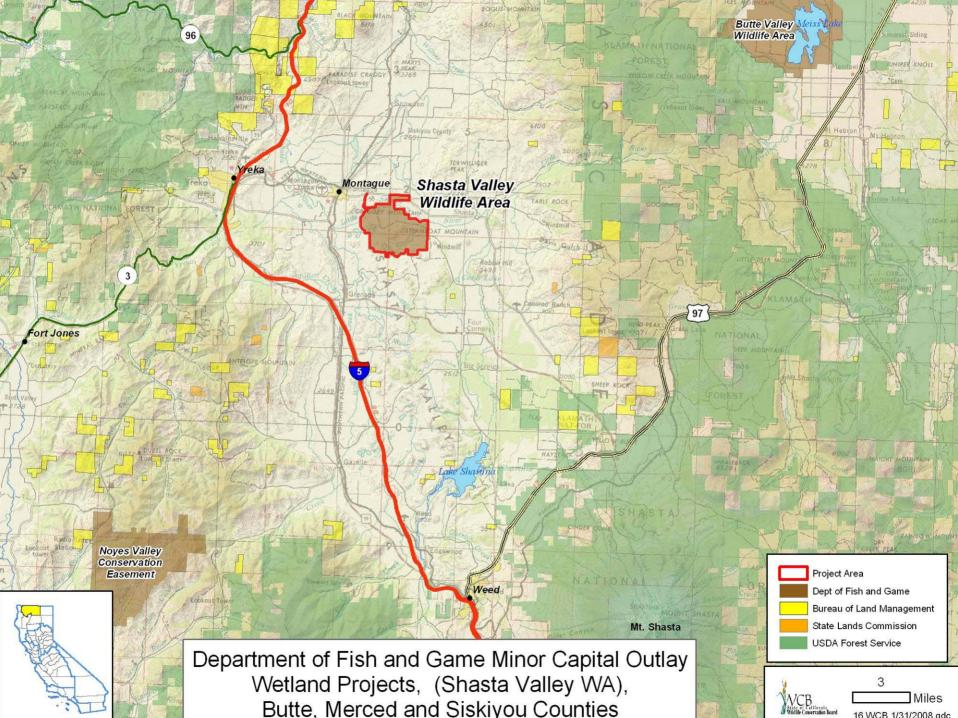


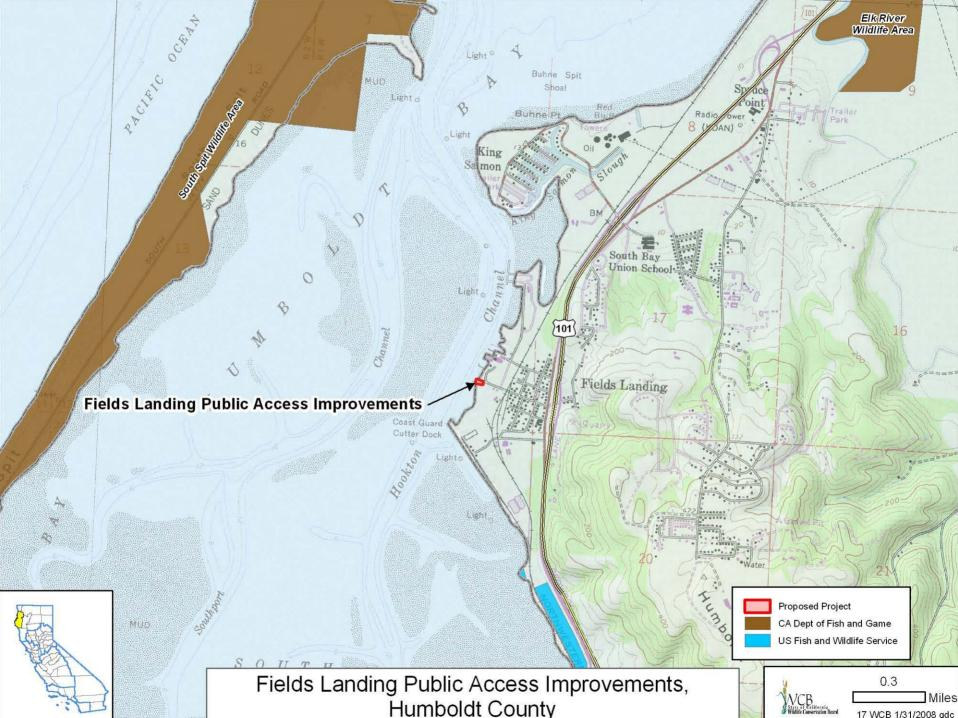
15 Ramona Grasslands, Expansion 2, San Diego County











17 Fields Landing Public Access Improvements, Humboldt County



This parking area will be expanded, repaved, restriped, and reconfigured to improve traffic flow and increase parking capacity. Three new light standards will be installed as well.

17 Fields Landing Public Access Improvements, Humboldt County



A new parking area will be constructed on this parcel further increasing parking capacity for the boat ramp. Two new light standards will be installed here as well.

17 Fields Landing Public Access Improvements, Humboldt County



Speed bumps and signage will be installed on the entrance road to alert drivers to the presence of the boat ramp straight ahead. Ramp is behind photographer.


17 Fields Landing Public Access Improvements, Humboldt County



The project sign will be relocated. It will be replaced as part of a future project to refurbish the boat ramp.

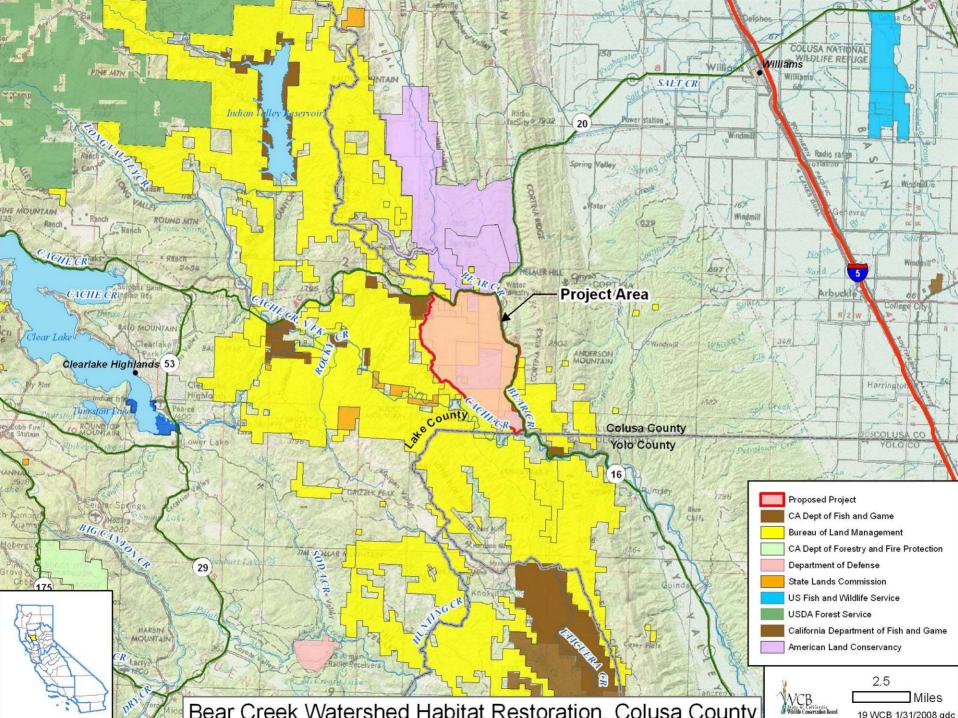
18 Wetland Conservation Easement Program, Bird Haven Ranch, Glenn (162) Rich Sacramento River National Wildlife Refuge Upper Butte Sink Wildlife Area 162 **Butte City Subject Property** Glenn County Golusa County Proposed Project River Partners Dept of Fish and Game Conservancy/Land Trust US Fish and Wildlife Service Wetland Conservation Easement Program, Bird Haven Ranch, WCB State of California Wildlife Conservation Board Glenn County 18 WCB 1/31/2008 gdc














Gray bushes are tamarisk along Bear Creek that were killed during the previous project funded by WCB.





Example of grassland totally dominated by nonnative weeds prior to treatment



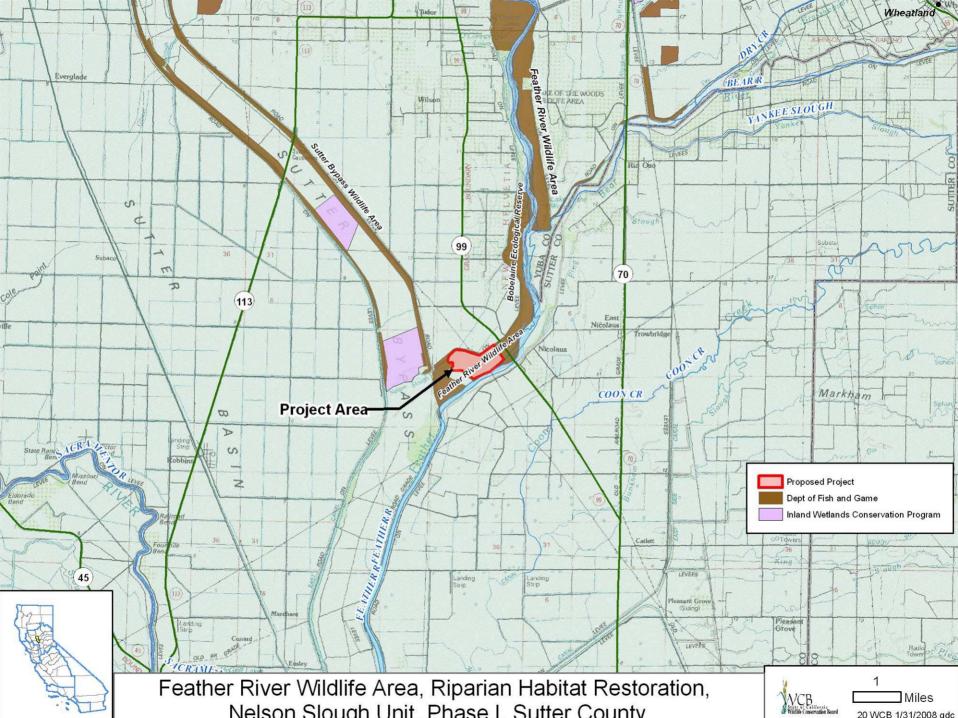
Treatment of nonnative weeds using prescribed grazing



Herbicide treatment of yellow star thistle in floodplain area along Bear Creek



Treatment of nonnative weeds using prescribed burning



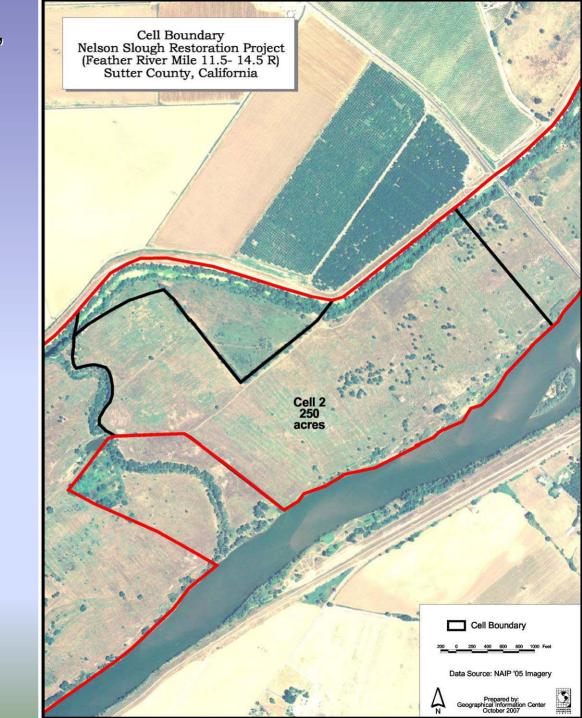
20 Feather River Wildlife Area, Riparian Habitat Restoration, Nelson Slough Unit, Phase I, Sutter County

Most recent aerial photo of Nelson Slough Unit



20 Feather River Wildlife Area, Riparian Habitat Restoration, Nelson Slough Unit, Phase I, Sutter County

Closeup of Cell 2 location



20 Feather River Wildlife Area, Riparian Habitat Restoration, Nelson Slough Unit, Phase I, Sutter County



Photo of Cell 2 of Nelson Slough Unit, looking downstream toward Cell 3

20 Feather River Wildlife Area, Riparian Habitat Restoration, Nelson Slough Unit, Phase I, Sutter County



Photo of Cell 2 looking upstream toward Cell 1 and Hiway 99 bridge

20 Feather River Wildlife Area, Riparian Habitat Restoration, Nelson Slough Unit, Phase I, Sutter County





Photo of Nelson Slough (toe drain on north edge of unit against levee)

20 Feather River Wildlife Area, Riparian Habitat Restoration, Nelson Slough Unit, Phase I, Sutter County

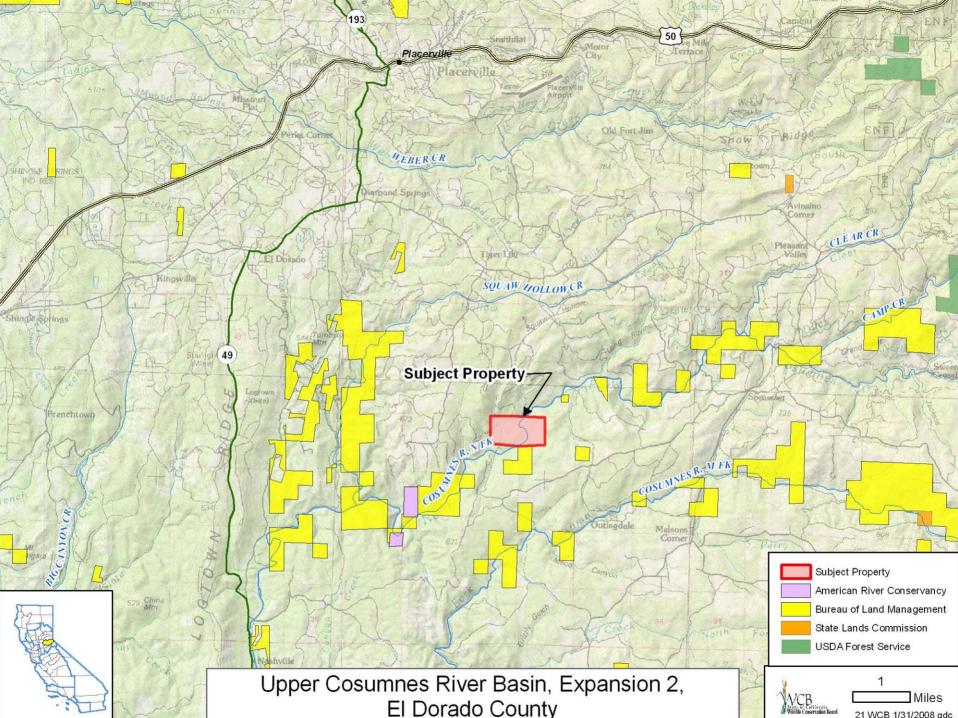


Dry side of levee along Nelson Slough Unit

20 Feather River Wildlife Area, Riparian Habitat Restoration, Nelson Slough Unit, Phase I, Sutter County



Feather River at Nelson Slough Unit showing row of native trees




21 Upper Cosumnes River Basin, Expansion 2, El Dorado County

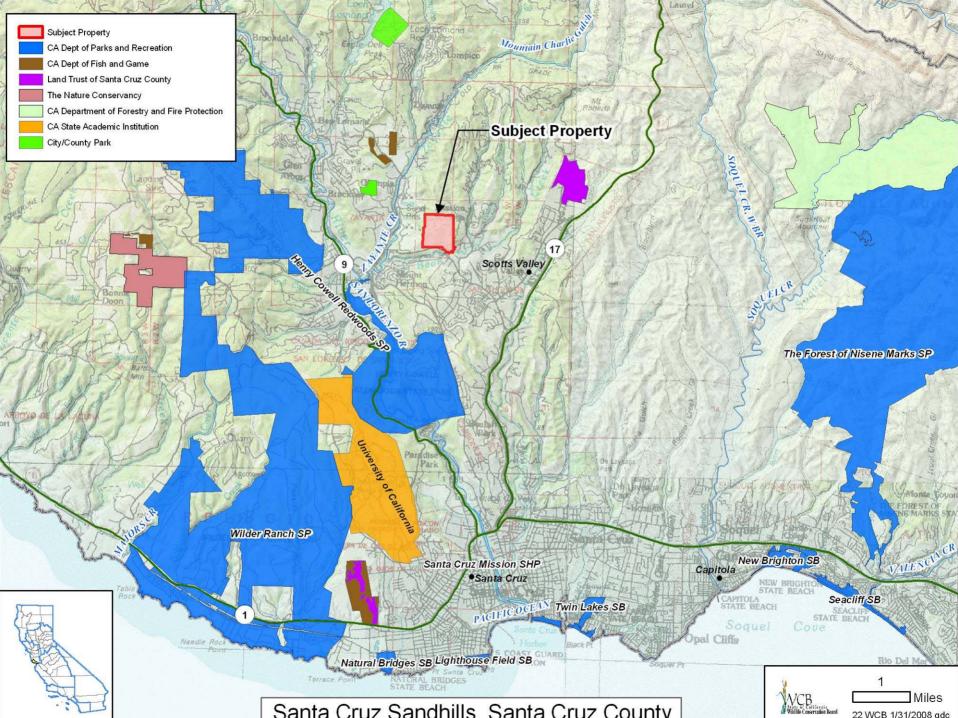


In-stream vegetation in North Fork Cosumnes River property, viewing east.

21 Upper Cosumnes River Basin, Expansion 2, El Dorado County

Large valley oaks on valley floor, North Fork Cosumnes River Basin property, viewing northeast.





22 Santa Cruz Sandhills, Santa Cruz County

View of vegetation on property



22 Santa Cruz Sandhills, Santa Cruz County

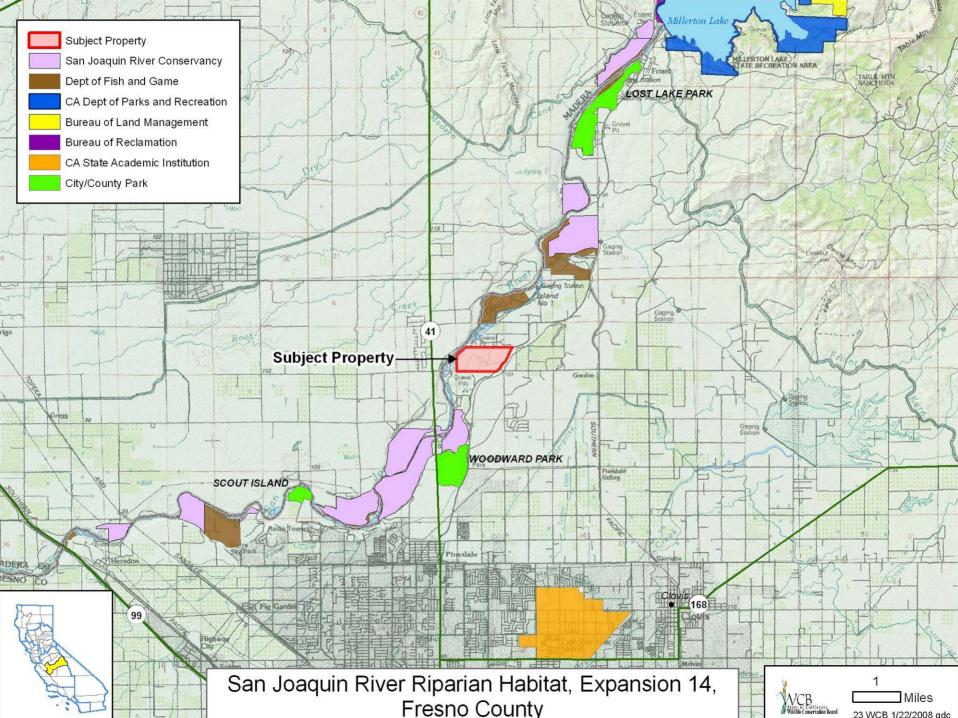


Sand habitat found on property

22 Santa Cruz Sandhills, Santa Cruz County



Sand hills found on property



23 San Joaquin River Riparian Habitat, Expansion 14, Fresno County



View of looking northwesterly from near southerly boundary line.

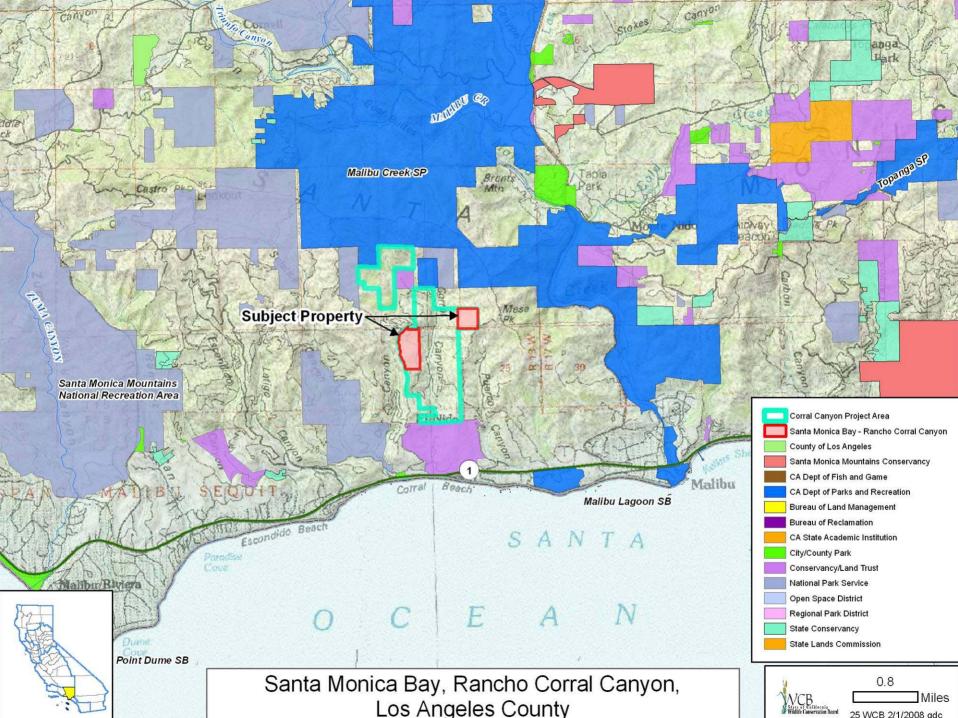
Note gravel plant facilities.

23 San Joaquin River Riparian Habitat, Expansion 14, Fresno County




View looking northwesterly from near the westerly boundary line.

24 Morro Bay Wildlife Area, San Luis Obispo County	
This item withdrawn from consideration at this time	e.




25 Santa Monica Bay, Rancho Corral Canyon, Los Angeles County




View to the south with Santa Monica Bay in background

25 Santa Monica Bay, Rancho Corral Canyon, Los Angeles County



Representative oak tree and vegetation

25 Santa Monica Bay, Rancho Corral Canyon, Los Angeles County



View to the east from Corral Canyon Road

26 Los Cerritos Wetlands, Orange County	
	41
This item withdrawn from consideration at this	s time.



27 Fieldstone Habitat Conservation Plan, San Diego County



Easterly View from Middle of Property

27 Fieldstone Habitat Conservation Plan, San Diego County



Southerly View from Middle of Property

27 Fieldstone Habitat Conservation Plan, San Diego County



Westerly View from Middle of Property

28 Salton Sea Interim Restoration and Management, Riverside and Imperial Palm Springs COACHELLA VALLEYER INDIO HILLS PALMS MOUNT SAN JACINTO SP COACHELLA VALLEY NWR Cathedral City Rancho Mirage MAGNESIA SPRING ER India RIVERSIDE Blythe SAN BERNARDINO NE LaQuinta CARRIZO CANYON ER 195 74 Chuckwalla Bench WA 371 SALTON SEA SRA OASIS SPRINGER Peninsular Big Horn ER SANTA ROSA WA 111 ANZA-BORREGO DE SERT SP CHOCOLATE MOUNTAINS AERIAL GUNNERY RANGE 86 IMPERIAL WA 79 78 SONNY BONO SALTON SEA NWR OCOTILLO WELLS SVRA Calipatria SAN FELIPE VALLEY WA COLORADO RIVER ACCESS SAN FELIPE CREEK ER PICACHO SRA San Felipe Valley WA, Exp 3 Westmorland MPERIA 78 Brawley 78 SAN DIEGO CUYAMACA RANCHO SP 98 •Imperial ovconfee03_1 pol; gon Holtville El Centro 115 111 HEBER DUNES SVRA CLEVELAND NF Calexico STATE LANDS COMMISSION 98 US I MH AND W LOLE E SERVICE Honey Springs JOA FOREST SERVICE 94 188 4 WCB 9/26/2003 gdc

28 Salton Sea Interim Restoration and Management, Riverside and Imperial Counties

