

AREAS OF CONSERVATION EMPHASIS ACE VERSION 3.0




Biogeographic Data Branch WCB Meeting, February 22, 2018



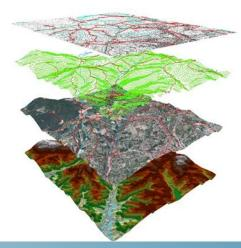
Photos courtesy of USFWS National Image Library

ACE: GOALS AND PURPOSE

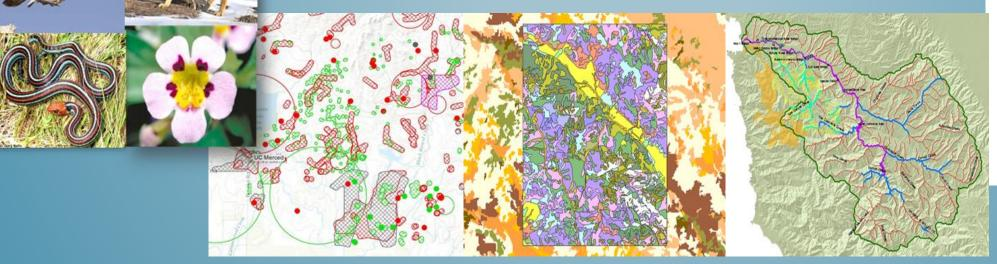


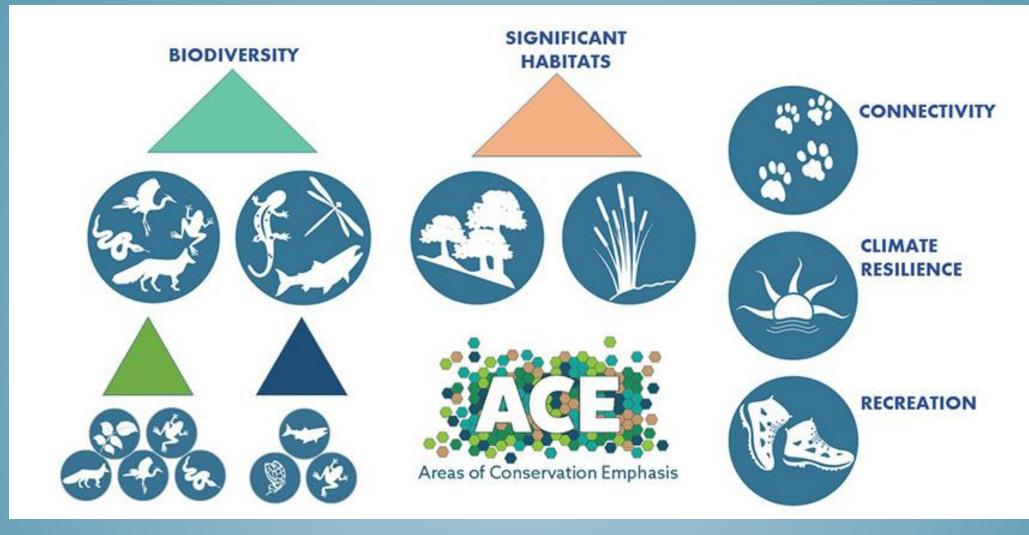
https://www.wildlife.ca.gov/Data/Analysis/ACE

- Best-available, conservation-relevant spatial data
- Non-regulatory maps and viewer tool
- 2017-2018 update (ACE Version 3.0)
 - Revise and add new models
 - Add 2015 SWAP priorities



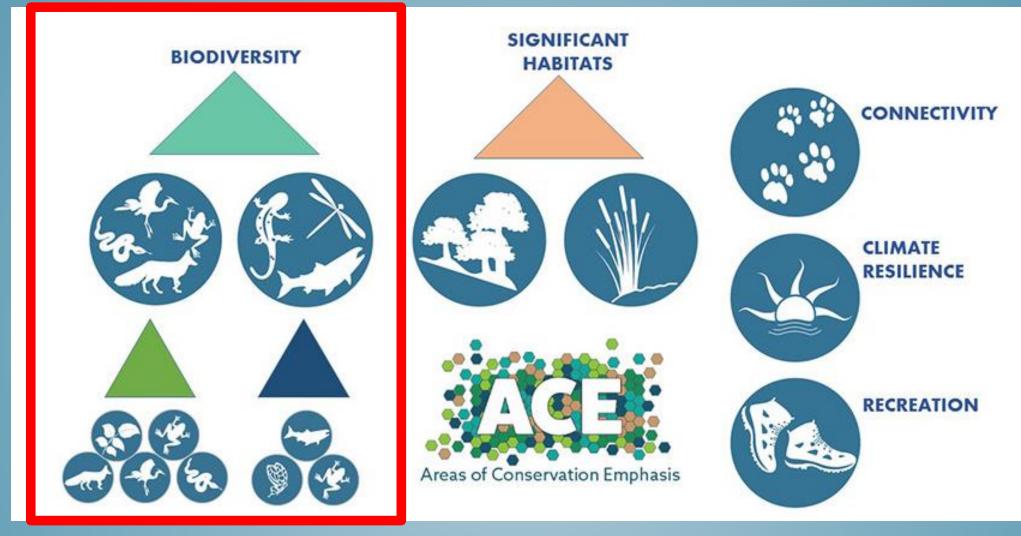






Aquatic: HUC 12 watershed

- SWAP and other conservation priorities
- Stressors and land conservation status (overlays)




Aquatic: HUC 12 watershed


- SWAP and other conservation priorities
- Stressors and land conservation status (overlays)

Species and habitat mapping

California Natural Diversity Database



California Wildlife Habitat Relationships System California Department of Fish and Wildlife California Interagency Wildlife Task Group



Range maps are based on available occurrence data and professional knowledge. They represent current, but not historic or potential, nange. Unless otherwise noted above, maps were originally published in Zeiner, D.C., WF. Laudenslayer, Jr., K.E. Mayer, and M. White, eds. 1988-1990. California's Wildlife. Vol. I-III. California Depart. of Fish and Game, Sacramento, California. Updates are noted in maps that have been added or edited since original publication.

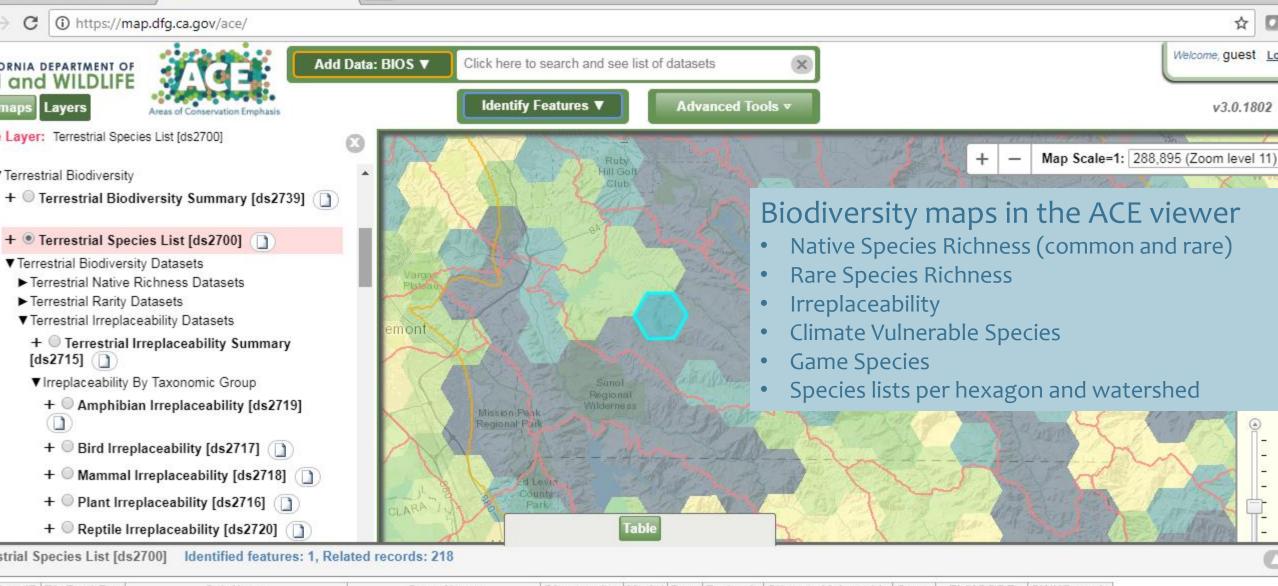
Coastal oak woodland: deer bedding, owl nesting sites, high woodrat density.

age scrub: CA gnatcatcher; orangeproated whiptail; San Diego horned lizard

Oak savanna-annual grassland: Stephen's kang ground squirrel, western meadowlark

Vegetation Classification and Mapping

California Wildlife Habitat Relationship System

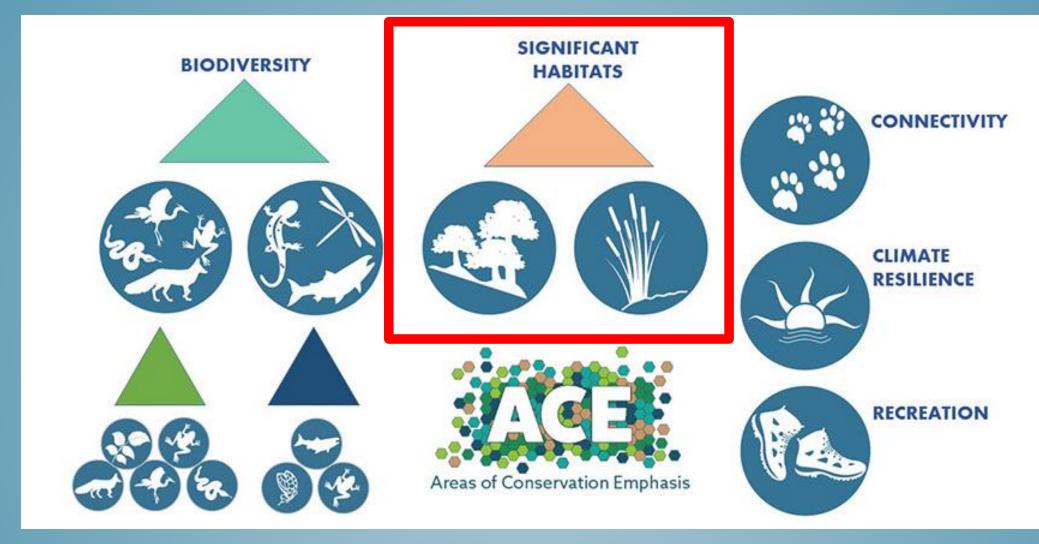


lex_ID	BioRankEco	Sci_Name	Com_Name	Observation	Model	Rare	Endemic	Climate_Vulnerable	Game	ELMCODE	CWHR_code
7024	5	Accipiter cooperii	cooper's hawk	N	Y			N	Ν	ABNKC12040	B116
7024	5	Accipiter striatus	sharp-shinned hawk	N	Y			N	Ν	ABNKC12020	B115
7024	5	Actinemys marmorata	western pond turtle	Y	Y	Y	Y	Y	Ν	ARAAD02030	R004
7024	5	Actitis macularius	spotted sandpiper	N	Y			N	Ν	ABNNF04020	B170
7024	5	Aenolius acadicus	northern saw-whet owl	N	Y			Y	N	ABNSB15020	R274

-1

1000





Aquatic: HUC 12 watershed



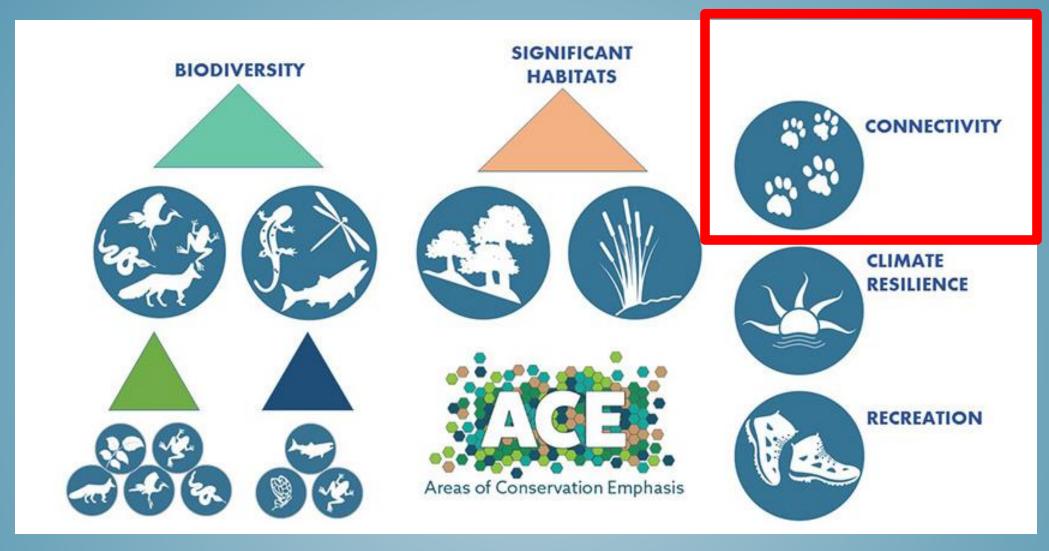
Coastal oak woodland: deer bedding, owl nesting sites, high woodrat density.

Sage scrub: CA gnatcatcher; orangethroated whiptail; San Diego horned lizard

> Oak savanna-annual grassland: Stephen's kangaroo rat, Califorr ground squirrel, western meadowlark

Significant Habitats

Rare vegetation types **Oak Woodlands** Riparian **Freshwater wetlands Meadows and Emergent Wetlands** Ponds Vernal Pools Seeps and Springs Saline Wetlands Lakes **Significant Habitat Areas for focal species** Anadromous fish additional species in Phase 2

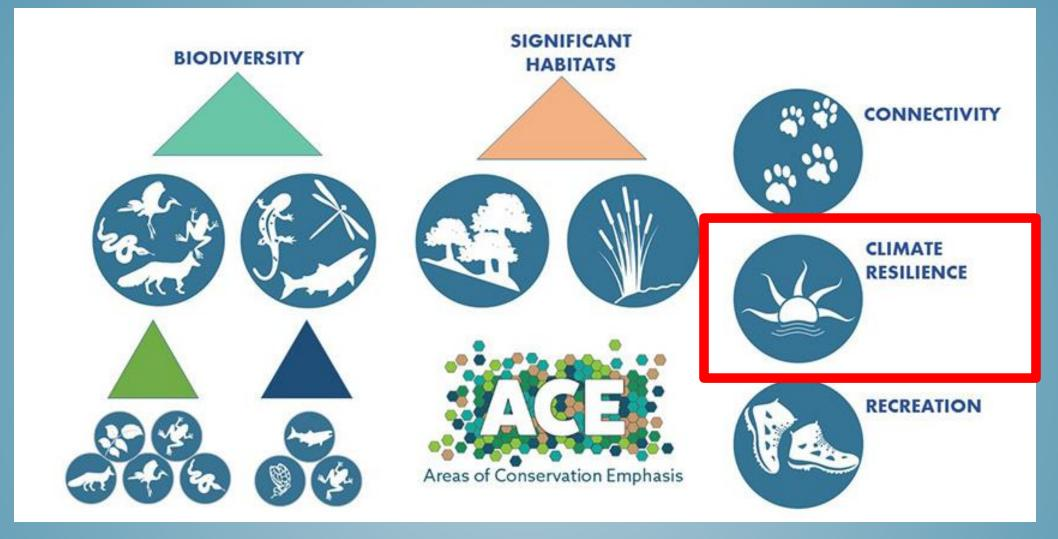


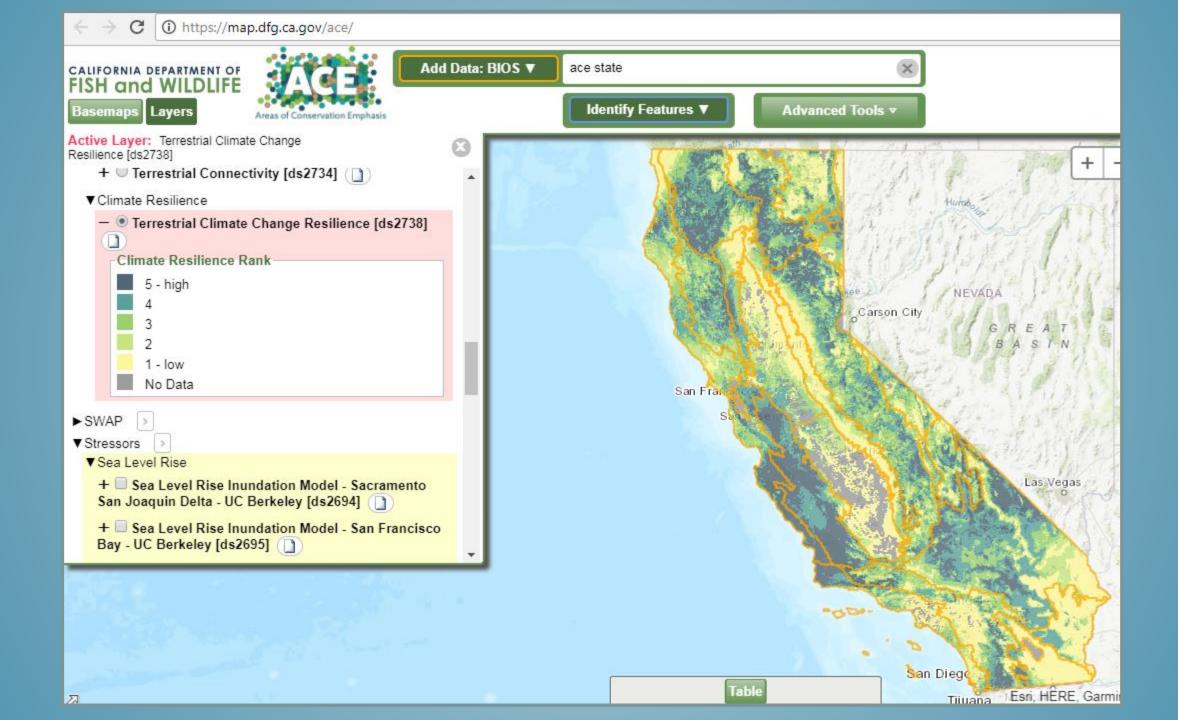
California Essential Habitat Connectivity

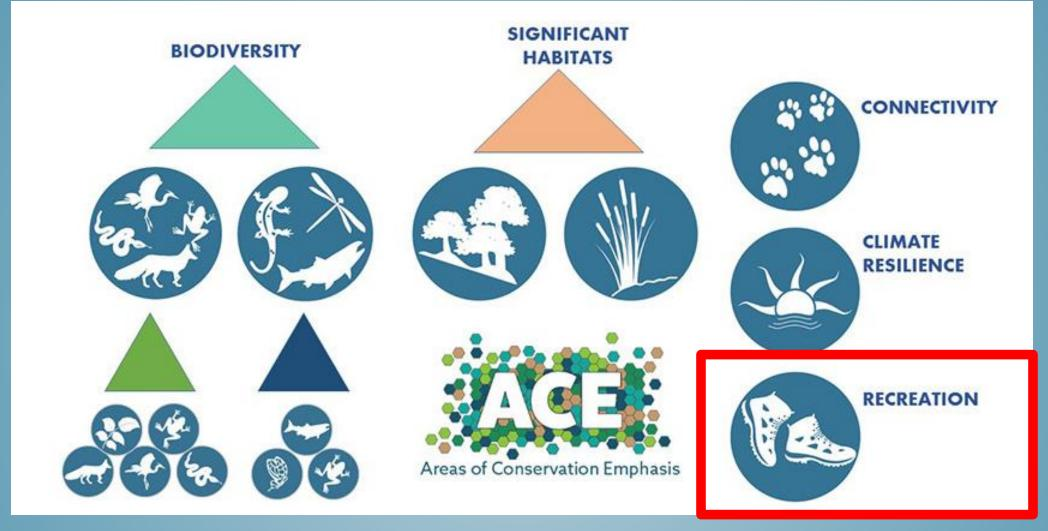
Regional Connectivity Analyses (11)

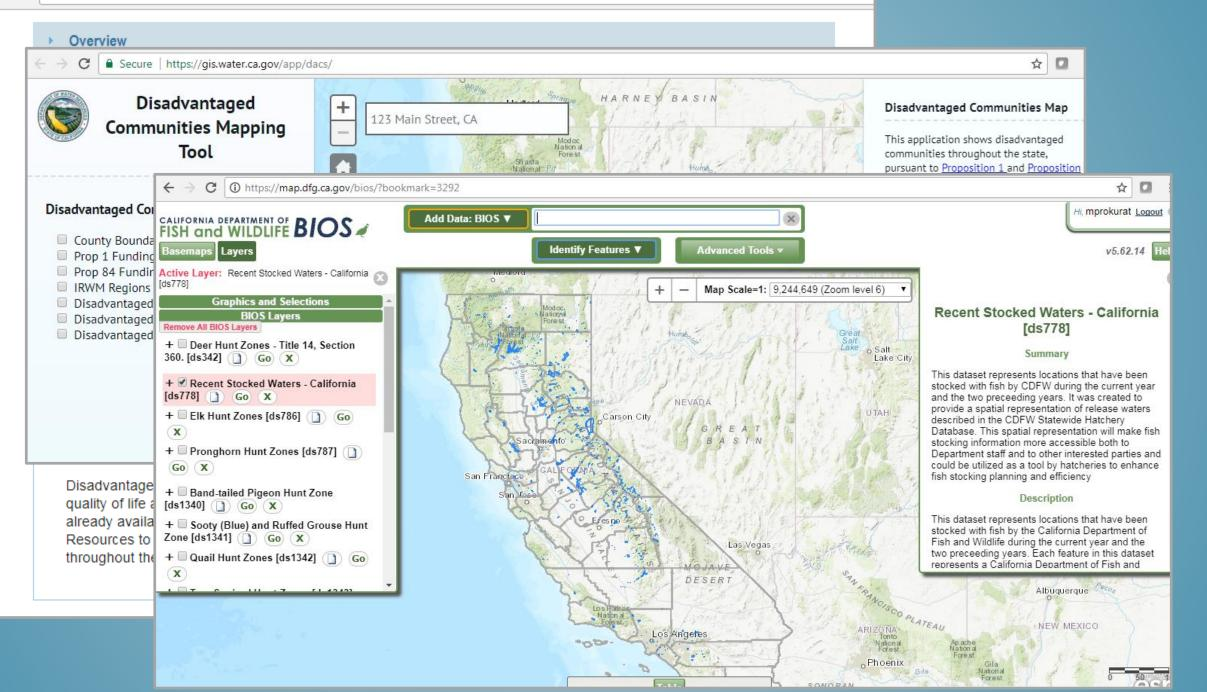
S

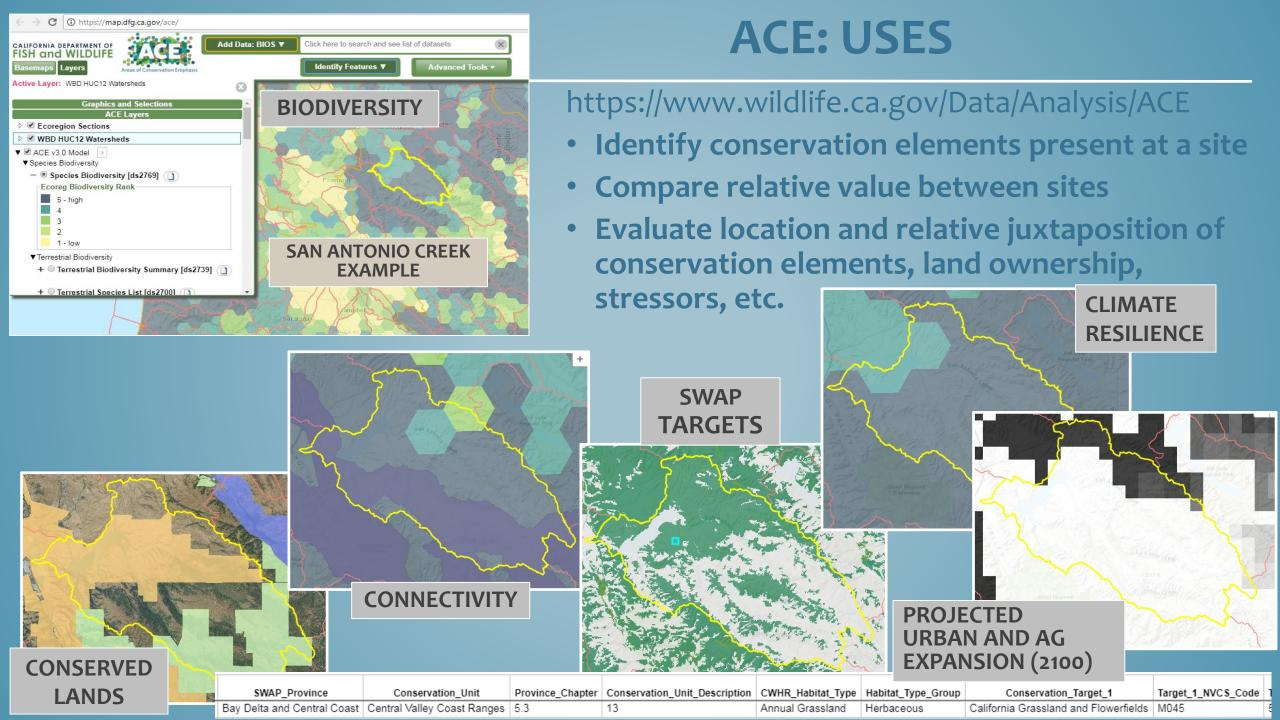
	Added and the day		← → C ① https://map.dfg.ca.gov/ace/	
	week little	\leftrightarrow \rightarrow C () https://map.dfg.ca.gov/ace		
		 C interpretation of the second second	Add Data: BIOS Click here to search and see list of datasets Identify Features Advanced Too	evada B x S x N Las Vegas Las Vegas
The Escont al wat statistics is call for ments of particular familie materials Re-	and Connected programmers levels living inspectant to wildlife momentary tenderum large, models relation a ma serie to a welderin that and second profile to the regist. If works work adverse and we at the series at whether large tables and the second series and the second second second second second second second second second second large tables and the second second large tables and the second second large tables and the second second second second se			San Diego Mexicali
Rank	Linkage Rank	Linkage datasets	Natural Landscape Block Rank	Natural Landscape Block Percent
5	4	ds852.shp; DS62	3: 2	0.268461



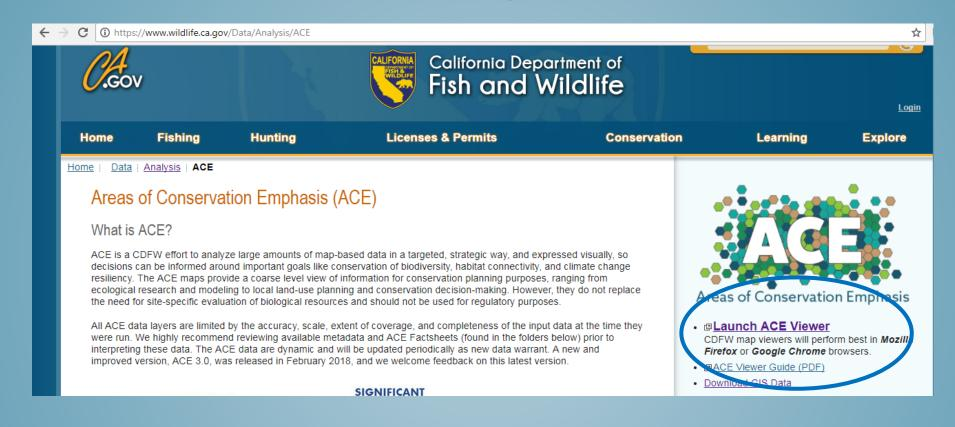








https://www.wildlife.ca.gov/Data/Analysis/ACE



For more information, contact: Karen Miner, <u>Karen.Miner@wildlife.ca.gov</u> or Melanie Gogol-Prokurat, <u>Melanie.Gogol-Prokurat@wildlife.ca.gov</u>