

Figure 1: Environmental Sensitive Sites + Operational Divisions Overview

9817 Central San Francisco Bay (GRA 4)	3
9817.1 Geographic Response Strategies for Environmental Sensitive Sites	
9817.2 Response Summary Tables	.78
Figure 1: Environmental Sensitive Sites + Operational Divisions Overview	1

9817 Central San Francisco Bay (GRA 4)

9817.1 Geographic Response Strategies for Environmental Sensitive Sites

9817.1.1 GRA 2 Site Index

Site #	Site Name	Page #
2-400	San Francisco Waterfront Collection/Protection	4
2-401	Pier 39	7
2-402	Alcatraz Island	11
2-403	Crissy Field Tidal Marsh	14
2-415	Horseshoe Bay	18
2-420	Richardson Bay Marshes	21
2-421	Paradise Cove & Tiburon Peninsula	25
2-422	Keil Cove	28
2-423	Angel Island	31
2-424	Paradise Cay Eelgrass	34
2-425	Corte Madera Marshes	37
2-426	San Rafael Creek Marsh	41
2-427	Marin Islands	44
2-451	Castro Rocks	47
2-452	Richmond Eelgrass Beds	52
2-453	Brook's Island	56
2-454	Richmond Inner Harbor/Hoffman Marsh	59
2-455	Santa Fe Channel/Harbor Channel	63
2-480	Albany Marsh	66
2-490	Berkeley Eelgrass Beds and Cove	70
2-495	Emeryville Lagoon/Mudflats	74

2-400-X Site Summary - San Francisco Waterfront Collection/Protection 2-400-X

County: San Francisco ACP Division/Segment: SF - E - S005 SF - E - S001

NOAA Chart: Entrance to San Francisco **Map Book:** AAA - San Franc **Decimal Degrees:** 37.791037 -122.388691

Bav18649

Site Description:

The site consits of the shoreline of San Francisco from Fort Mason to the Bay Bridge. This shoreline consists of manmade structures including piers, seawalls and rip-rap. The bottom of the channels generally consist of soft sediments. Currents can be strong, approaching 6 knots. Shoreline jurisdiction ranges from Fort Mason National Park Service (NPS) to the Port of San Francisco. Pacific herring spawn on pier pilings during the winter months (Nov-Feb) which makes them vulnerable to HAZMAT spills and cleanup operations.

Resources at Risk:

ESI and Habitat: 8B Sheltered solid man-made structures

6B Riprap

8C Sheltered riprap

List of Resources at Risk:

	Resource Name	Status	Presence	Sensitivity
Birds	seabirds		Year-round	
Birds	double-crested cormorant	FP	Year-round	May-Jul
Fish	Pacific herring		Year-round	Nov - Apr
Fish	longfin smelt	ST	Year-round	Nov - May

FT-Federally Threatened, FE-Federally Endangered, FP-Federally Protected, SE-State Endangered, ST-State Threatened, SP -State Protected, SR-State Rare, SSC-Species of Special Concern, BGEPA-Bald and Golden Eagle Protection Act, SSSP-State Special Status Species

List of Key Contacts:

Туре	Name/Title	Organization	Phone
С	/Coordinator	Native American Heritage Commission	(916) 373-3710
С	/Coordinator	Northwest Information Center	(707) 588-8455
0	/Duty Officer (24hr)	San Francisco Dept. of Emergency Management	(415) 260-2591
Т	/Agency Representative	California Department of Fish and Wildlife	(707) 644-2812
Т	/Agency Representative	Golden Gate National Recreation Area	(415) 561-4731
Т	/Dispatch, 24-hr	US National Park Service, Golden Gate NRA	(415) 561-5505

C - Cultural, Historic, Archaeological; E - Entry/Owner/Access; O - Other; S - Safety; T - Trustee; X - Exclusion or Security

Additional Site Summary Comments:

This collection strategy should be used to take advantage of the slow water between piers and the boats at anchor to divert oil out of swifter along shore currents to shoreline where collection is possible.

Hazard and Restrictions:

There are submerged obstructions to navigation in many areas, sunken vessels and old pier pilings depending on tidal height.

Site Strategies: Site Validation Level: ||

Strategy: 2-400.1 Objective: Deflect to Collection at shoreline: recover oil at seawalls where there is shoreline access. Deflect oil to areas where current is slowest to minimize the distance the oil travels, especially on the ebb tide.

Strategy: Deflect oil to the shoreline and setup shore side skimmers (SSS). Some potential collection sites are at the steps on the promenade near the foot of Howard St. and/or the foot of pier 39. Also, deploy short pieces of small boom between piers and other manmade structures down current from the spill source to direct oil to slowest waters at shoreline. The boom should be placed at an angle to the current to prevent entrainment, and should be tightened sufficiently to prevent the current from bending the boom such that some portion of it is perpendicular to the current. Where oil entrains under a boom, another length of boom must be placed down current of the first to catch the entrained oil and deflect it to slower moving water near shore.

Table of Response Resources

Tuble of Response is				1
Equipment	Sub-Type	Size Unit	QTY Unit	Last Page Update
Boom	Harbor	9x9 inch	6000 feet	
Boom	Sorbent		500 feet	
Anchor	Danforth	22 lb	30	
Vessel	Boom Boat		2	
Vessel	Skiff or Punt		2	
skimmer	self propelled		1	
Staff	Staff to Deploy	10		

Logistics:


Directions: Boat launch ramp near pier 50 at Mission Rock Resort, 817 China Basin St. Shoreline access from the Embarcadero and China Basin St.

Land Access: There is access for large trucks on most piers and seawalls.

On-Water Limitations: There are submerged pilings nearshore (tidal height dependent).

Facilities, Staging Areas, Command Posts, Available Equipment: Flat paved areas for staging and field posts are common throughout this area.

Communications Problems: Good cell reception throughout.



2-401-B Site Summary - Pier 39

2-401-B

County: San Francisco ACP Division/Segment: SF - G - S002 SF - G - S003

NOAA Chart: Entrance to San Francisco **Map Book:** AAA - San Franc **Decimal Degrees:** 37.81001 -122.411369

Bay 18649

Site Description:

Pier 39 is the basin bounded by Pier 43 to the west and Pier 35 to the east. It is an abandoned marina w/ a range of 50 to 500 juvenile/adult California sea lions. The artifical haul-out created from former docks create a popular tourist attraction. Shoreline structures managed and leased by The Port of San Francisco. These floating docks and most of Pier 39 are fronted with a sea wall along the outer perimeter. This area is composed entirely of manmade structures. Several times each day, the commuter ferries pass by these floating sealion haul-out docks providing constant wake activity. Tourists can buy baitfish and feed pinnipeds thus attracting more wildlife to the site creating an artifical sensitive site. NPS provides a docent to educate the public about pinnipeds and their life cycle.

Resources at Risk:

ESI and Habitat: 8B Sheltered solid man-made structures

8C Sheltered riprap

List of Resources at Risk:

	Resource Name	Status	Presence	Sensitivity
Fish	longfin smelt	ST	Year-round	Nov - May
Fish	Pacific herring		Year-round	Nov - Apr
Mammals	California sea lion	FP	Year-round	Aug - Mar

FT-Federally Threatened, FE-Federally Endangered, FP-Federally Protected, SE-State Endangered, ST-State Threatened, SP -State Protected, SR-State Rare, SSC-Species of Special Concern, BGEPA-Bald and Golden Eagle Protection Act, SSSP-State Special Status Species

List of Key Contacts:

Type	Name/Title	Organization	Phone
С	/Coordinator	Native American Heritage Commission	(916) 373-3710
С	/Coordinator	Northwest Information Center	(707) 588-8455
Е	/Agency Representative, 24-hr	Port of San Francisco	(415) 336-0888
Е	/Agency Representative, 24-hr	Port of San Francisco	(415) 819-8965
0	/Duty Officer (24hr)	San Francisco Dept. of Emergency Management	(415) 260-2591
Т	/Dispatch, 24-hr	US National Park Service, Golden Gate NRA	(415) 561-5505

C – Cultural, Historic, Archaeological; E – Entry/Owner/Access; O – Other; S – Safety; T – Trustee; X – Exclusion or Security

Additional Site Summary Comments:

Sea lions that inhale fumes or ingest petroleum can be expected to be injured or be severly impacted.

Hazard and Restrictions:

Beware of heavy ferry boat traffic activity here, large wakes, potential for 2 to 3' wakes. Currents may exceed 4 knots making boom deployments very challenging.

Site Strategies:

Site Validation Level: II

Strategy: 2-401.1 Objective: Exclude oil by booming from entering breakwater. Cascade boom or staff to permit Ferry traffic.

Strategy: (This is a high traffic and commuter terminal; so, there will need to be staff tending the booms at north entry to allow for traffic, unless the marina is closed by IC/UC). Exclude oil from entering the two vessel entrances to Pier 39 with 9X9+ Hboom. 200 ft is needed at the north entrance and 500 ft is needed at the east entrance. Complete exclusion by booming the north and west side of the marina and breakwater. Approximately 900 ft of 9X9+ Hboom is needed along the breakwall located on the west side of Pier 41 to prevent oil from passing through breakwater and along western margin. At the north mouth, angle boom such that a shore side skimming operation can be operated on pier 39 (access has been verified by Clean Bay). At east entrance, angle boom such that a shore side skimming (SSS) operation can be operated on near the foot of pier 35. A self propelled skimmer (SPS) may be necessary near the north mouth, and shore side staff should confer with on water Ops through ICS. Back entry booms with 700 ft of sorbent boom.

Table of Response Resources

Equipment	Sub Type	Cino Unit	OTV IInit	Last Page Update
Equipment	Sub-Type	Size Unit	QTY Unit	Last Page Opuate
Boom	Harbor	9x9 inch	1600 feet	
Boom	Sorbent		700 feet	
Anchor	Danforth	22 lb	8	
Vessel	Boom Boat		1	
Vessel	Skiff or Punt		1	
Staff	Staff to Deploy		5	
Staff	Staff to Tend		2	

Strategy: 2-401.2 Objective: Sorbent Protection - complete the sorbent barrier in the interior of the marina breakwater to intercept seepage past booms or through breakwater.

Strategy: Complete the sorbent enclosure inside of breakwalls. Use approximately 1100 ft on east side of Pier 41 to link with the 200 ft at the north entrance. If oil is entering along through the concrete seawall around the Pier 39 marina (east side of pier 39), then an additional 1400 ft of sorbent or swamp boom w/ 5 anchors, will be needed to line the east side breakwater to link up with the 500 ft of sorbent and boom at the east entrance (assess and request additional resources). Light anchoring will be needed to keep sorbent positioned near breakwaters and preventing them from hanging up during high tides.

Table of Response Resources

Equipment	Sub-Type	Size Unit	QTY Unit	Last Page Update
Boom	Sorbent		1400 feet	
Anchor	Danforth		5	
Vessel	Skiff or Punt		1	
Staff	Staff to Deploy		2	

Strategy: 2-401.3 Objective: Skimming collectable oil with one Self Propelled Skimmer or one Shoreside Skimmer

Strategy: One shoreside skimmers can be operated at the southeast corner of the marina. A self propelled skimmer should be operated within and mostly at the west side of the pier to collect free-floating oil.

Table of Response Resources

Equipment	Sub-Type	Size Unit	QTY Unit	Last Page Update
skimmer	shoreside		1	
skimmer	self propelled		1	
Staff	Staff to Deploy		3	_

Logistics:

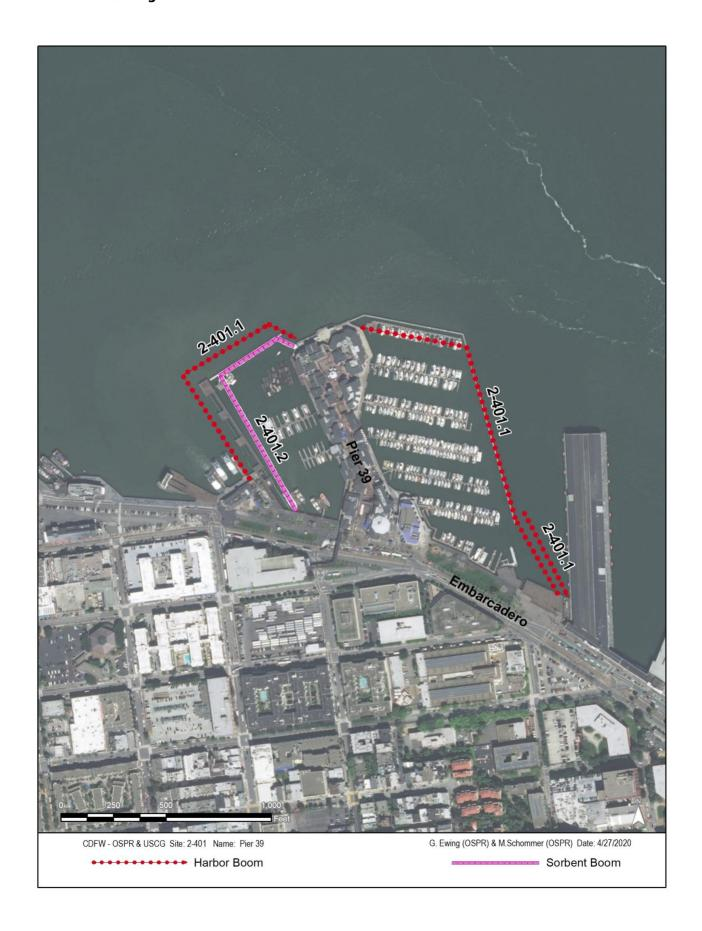
Directions: From the Oakland-San Francisco Bay Bridge (Highway 80), take the Embarcadero Street exit. Proceed on Embarcadero Street for approx two miles, Pier 39 will be on your right. Access via "K" dock gate from Pier 39.

Land Access: Paved access for vehicles. Coordinate pier and shoreline access thru Port of San Francisco Staff.

On-Water Limitations: Launching: Harbor Drive, Sausalito: Turney St, Sausalito; Berkeley Marina: Emeryville Marina: Fifth Ave. Marina, Oakland; Ballena Isle Marina, Alameda Fuel: Gashouse Cove and Hyde Street Harbor Fuel Dock.

Facilities, Staging Areas, Command Posts, Available Equipment: San Francisco OES will identify available staging areas, field posts and command posts in vicinity.

Communications Problems: Good cell reception throughout.



2-402-C Site Summary - Alcatraz Island

2-402-C

County: San Francisco ACP Division/Segment: SF - H - S001 SF - H - S008

NOAA Chart: Entrance to San Francisco **Map Book:** AAA - San Franc **Decimal Degrees:** 37.826547 -122.421371

Bay 18649

Site Description:

Alcatraz Island is a historical site which includes an old prison and lighthouse. It is part of Golden Gate National Recreation Area (GGNRA) and is managed by the National Park Service (NPS). The island is located in central San Francisco Bay and exposed on all sides to extreme tidal currents, wave action, and weather conditions. The shorelines are rocky intertidal platforms on the west and southwest sides; a gravel beach extends from the southern rocky platforms to the eastern side; rock cliffs are present on the majority of the west, north, and northeast sides; and pier pilings and dock facilities are present on the east side. Bird breeding colonies, all around the island, are a primary concern during spring and summer, though most nests are above the influence of tidal height. Wave refraction off the island shores tend to keep oil off Alcatraz.

Resources at Risk:

ESI and Habitat: 2A Exposed wave-cut platforms in bedrock, mud, or clay

List of Resources at Risk:

	Resource Name	Status	Presence	Sensitivity
Birds	black-crowned night heron	FP	Year-round	Feb - Sep
Birds	Brandt's cormorant	FP	Year-round	Feb - Sep
Birds	great egret	FP	Year-round	Feb - Sep
Birds	western gull	FP	Year-round	Feb - Sep
Fish	Pacific herring		Year-round	Nov - Apr
Fish	longfin smelt	ST	Year-round	Nov - May

FT-Federally Threatened, FE-Federally Endangered, FP-Federally Protected, SE-State Endangered, ST-State Threatened, SP -State Protected, SR-State Rare, SSC-Species of Special Concern, BGEPA-Bald and Golden Eagle Protection Act, SSSP-State Special Status Species

List of Key Contacts:

Type	Name/Title	Organization	Phone
С	/Coordinator	Native American Heritage Commission	(916) 373-3710
С	/Coordinator	Northwest Information Center	(707) 588-8455
Ε	/Dispatch, 24-hr	US National Park Service, Golden Gate NRA	(415) 561-5505
0	/Duty Officer (24hr)	San Francisco Dept. of Emergency Management	(415) 260-2591
Т	/Aquatic Ecologist	US National Park Service, Golden Gate	(415) 289-1838

C - Cultural, Historic, Archaeological; E - Entry/Owner/Access; O - Other; S - Safety; T - Trustee; X - Exclusion or Security

Additional Site Summary Comments:

Based on experience, oil doesn't impact this site because waves reflect off the rocky shoreline keeping oil off. Distrubance of nesting birds in Spring and Summer is a real concern. The gravel beach would be difficult to clean if affected. Anchoring is difficult but possible on the W,S, and E sides of the island. Depths range from 30 to 80 ft. close to the island. Strong flood and ebb currents exist here. Back eddies form on the east side during flood tide.

Hazard and Restrictions:

There is a wash rock (aka Little Alcatraz) located off the west tip of the island. There are shallow rock platforms and rocks near shoreline (tide dependent).

Site Strategies:

Site Validation Level: II

Strategy: 2-402.1 Objective: Protection booming in unusual conditions: When wave reflection will not likely keep oil off shoreline, protect the sensitive rocky intertidal zone on the south eastern part of the island. **Strategy:** In order to protect the sensitive rocky intertidal zone on the south easterlyside of the island, use 650 to 800 ft of 9X9+ Hboom. Position the boom from the dock around the south and west sides to the end of the rocky intertidal bench located near the bird colony on the cliff. The boom will act to deflect oil into the current and protect the shoreline.

Table of Response Resources

Equipment	Sub-Type	Size Unit	QTY Unit	Last Page Update
Boom	Harbor	9x9 inch	800 feet	
Anchor	Danforth	40 lb	7	
Vessel	Boom Boat		1	
Vessel	Skiff or Punt		1	
Staff	Staff to Deploy		5	
Staff	Staff to Tend		2	

Strategy: 2-402.2 Objective: Deflection booming in unusual conditions: When wave reflection will not likely keep oil off shoreline, deflect oil away from and around west end of island when wave refraction is unlikely to keep oil off the shoreline

Strategy: On the west end of the island, position 9X9+ Hboom in a deflection wedge configuration off the bell bouy or anchored to the reef to deflect oil into current away from island. Three boom legs 600 to 1000 ft each.

Table of Response Resources

				_
Equipment	Sub-Type	Size Unit	QTY Unit	Last Page Update
Boom	Harbor	9x9 inch	2100 feet	
Anchor	Danforth	40 lb	15	
Vessel	Boom Boat		2	
Staff	Staff to Deploy		6	

Logistics:

Directions: Alcatraz is an island located in central San Francisco Bay. Access is available by boat only. Contact NPS for ferry schedule.

Land Access: Access available by water only.

On-Water Limitations: Submerged rocks on west and south shores. National Park Service maintains landing at east end of island. Otherwise boat services are at San Francisco shoreline.

Facilities, Staging Areas, Command Posts, Available Equipment: Staging, storage and skimming systems from land could be accommodated on the dock located on the east side of the island. Extensive services are at the SF shoreline.

Communications Problems:



2-403-A Site Summary - Crissy Field Tidal Marsh

County: San Francisco **ACP Division/Segment:** SF - H - S010

NOAA Chart: Entrance to San Francisco **Map Book:** AAA - San Franc **Decimal Degrees:** 37.805507 -122.454274

Bav 18649

Site Description:

Crissy Field Tidal Marsh is a restored wetland at the east end of Crissy Field and includes a tidal channel which opens to San Francisco Bay at the east end of the salt-marsh. This wetland lies within Golden Gate National Recreational Area (GGNRA), under jurstiction of US National Park Service (NPS). It was constructed and opened to tidal exchange in 1999. It is being revegetated with native species. It is an uncommon habitat for waterbirds and shorebirds in an urban habitat, thus, has great value as a resting/foraging area. The tidal inlet has silted in remarkably and has not yet scoured a low flow channel. There is a large community focus and investment in this salt-marsh habitat restoration area.

Resources at Risk:

ESI and Habitat: 3A Fine- to medium-grained sand beaches

10A Salt - and brackish-water marshes 8B Sheltered solid man-made structures

List of Resources at Risk:

	Resource Name	Status	Presence	Sensitivity
Birds	California black rail	FP, ST	Year-round	Mar - Jul
Birds	Western snowy plover	FT, SSC	Year-round	Mar - Sep
Fish	longfin smelt	ST	Year-round	Nov - May
Plants	Pt. Reyes bird's-beak	SSSP	Year-round	Jul - Oct
Plants	California seablite	FE, SSSP	Year-round	Jul - Oct
Plants	San Francisco lessingia	FE, SE	Year-round	Jul - Nov
Plants	congested-headed hayfield tarplant	SSSP	Year-round	Apr - Nov
Plants	San Francisco Bay spineflower	SSSP	Year-round	Apr - Jul

FT-Federally Threatened, FE-Federally Endangered, FP-Federally Protected, SE-State Endangered, ST-State Threatened, SP -State Protected, SR-State Rare, SSC-Species of Special Concern, BGEPA-Bald and Golden Eagle Protection Act, SSSP-State Special Status Species

List of Kev Contacts:

Туре	Name/Title	Organization	Phone
С	/Coordinator	Native American Heritage Commission	(916) 373-3710
С	/Coordinator	Northwest Information Center	(707) 588-8455
0	/Duty Officer (24hr)	San Francisco Dept. of Emergency Management	(415) 260-2591
Т	/Agency Representative	US National Park Service, Golden Gate	(415) 561-4731
Т	/Dispatch, 24-hr	US National Park Service, Golden Gate NRA	(415) 561-5505

C – Cultural, Historic, Archaeological; E – Entry/Owner/Access; O – Other; S – Safety; T – Trustee; X – Exclusion or Security

Additional Site Summary Comments:

2-403-A

The concern is to keep oil from entering the marsh by excluding it at the tidal entry channel. Avoid disturbing wildlife and tracking oil around the site. This is a high visibility site with a lot of public awareness. Call Golden Gate National Recreational Area to advise of response activities 415-561-4620 (park police dispatch).

Hazard and Restrictions:

Be aware of swift currents directly offshore tidal channel mouth.

Site Strategies: Site Validation Level: V

Strategy: 2-403.1 Objective: Primary: Exclude oil from entering the mouth

Strategy: Exclude oil from entering the mouth of the tidal channel using a shallow lopsided chevron boom deployment. Anchor boom to shore west of the tidal mouth and angle out at about 45 degrees with 100 ft boom and then angle back to shore east of mouth using 200 ft of boom. Be sure to provide for a boom seal which will keep oil from getting around the shore boom ends at low tides.

Table of Response Resources

Equipment	Sub-Type	Size Unit	QTY Unit	Last Page Update
Boom	Harbor	6x6 inch	300 feet	
Anchor	Danforth	22 lb	3	
Vessel	Skiff or Punt		1	
Staff	Staff to Deploy		2	

Strategy: 2-403.2 Objective: Back-up: exclude / collect: capture of oil which excapes past primary protection

Strategy: Deploy deflection to shoreside collection in the tidal channel. Currents in the tidal channel are swift (can exceed 2 knots). Deploy swamp boom (300') at a very slight angle to collect oil on the east bank of the channel. Use mid boom anchor(s) and lines to keep boom from forming catenary curves (and promoting entrainment of oil). Establish a skimming pocket and backup collection boom (100' swampboom) to confine accumulating oil and allow collection. Back with sorbent. This deployment should be done from land: with the permission of NPS Personnel, you may drive right to the location. There is a foot bridge across the channel, and the channel is very shallow or empty at some tides.

Table of Response Resources

Equipment	Sub-Type	Size Unit	QTY Unit	Last Page Update
Boom	Swamp Boom	6x6 inch	400 feet	
Boom	Sorbent		300 feet	
Anchor	Danforth	22 lb	3	
Vac truck			1	
Staff	Staff to Deploy		2	

Strategy: 2-403.3 Objective: Exclude by berming with onsite substrate

Strategy: Using sand at the mouth of the channel and seaward of rip-rap, construct a berm with a culvert to permit tidal exchange. Make provision to block-off culvert if oil threatens. Contact NPS Personnel about frontend loader and culvert which may be available in the park.

Table of Response Resources

rubic of response re				
Equipment	Sub-Type	Size Unit	QTY Unit	Last Page Update
Skiploader			1	
culvert			1	
Staff	Staff to Deploy		3	

Logistics:

Directions: By land, Crissy Field is just east of the Golden Gate Bridge and is just north of Hwy 101. The wetland is at the east end of Crissy Field. By boat, the opening to the wetland is about a half mile west of Marina Park.

2-403-A Site Strategy - Crissy Field Tidal Marsh


2-403-A

Land Access: All equipment types should coordinate with Park Service (NPS) authorization.

On-Water Limitations: Nearest marina is Gas House Cove a mile to the east.

Facilities, Staging Areas, Command Posts, Available Equipment: Crissy Field is a possible staging area for local activities - contact National Park Service (NPS).

Communications Problems: Good cell reception.



2-420-A Site Summary - Richardson Bay Marshes

2-420-A

County: Marin **ACP Division/Segment:** MR - Q - S001 MR - Q - S013

NOAA Chart: 18649 Entrance to San Map Book: Marin County, S Decimal Degrees: 37.876775 -122.489773

Francisco Bay

Site Description:

This site includes Richardson Bay, the prolific eelgrass beds, salt-marshes, and tidally influenced, sheltered mudflats in the upper bay. Richardson Bay is a relativiely shallow bay with numerous natural resources, most notably the pickleweed salt-marshes in the Pickleweed Inlet arm and in the ecological reserve in the northwest lobe. The mouth of the Bay is about one-mile wide and the length of the bay is about four miles long. Most of the shoreline is urbanized and rip-rapped. The average depth at low tide is about four feet (MLLW), though the south side, where the channel is located, is generally deeper. There are extensive mudflats at low tides, and the bay bottom is mud. There's an extensive bed of eelgrass in the south central portion of the bay, which varies year to year. Pacific herring spawn (Nov-Feb) and deposit their eggs on the eelgrass bed sub-structure and pier pilings. Numerous live-aboards reside on their vessels within Richardson Bay year-round.

Resources at Risk:

ESI and Habitat: 8B Sheltered solid man-made structures

9A Sheltered tidal flats 8C Sheltered riprap

List of Resources at Risk:

	Resource Name	Status	Presence	Sensitivity
Birds	California Ridgeway's rail	FE, SE	Year-round	Mar - Aug
Birds	California black rail	FP, ST	Year-round	Mar - Jul
Fish	Pacific herring		Year-round	Nov - Apr
Fish	longfin smelt	ST	Year-round	Nov - May
Mammals	salt-marsh harvest mouse	FE, SE	Year-round	Mar - Nov
Mammals	harbor seal	FP	Year-round	Mar - Jul
Plants	eelgrass		Year-round	
Plants	San Francisco lessingia	FE, SE	Year-round	Jul - Nov

FT-Federally Threatened, FE-Federally Endangered, FP-Federally Protected, SE-State Endangered, ST-State Threatened, SP -State Protected, SR-State Rare, SSC-Species of Special Concern, BGEPA-Bald and Golden Eagle Protection Act, SSSP-State Special Status Species

List of Key Contacts:

Type	Name/Title	Organization	Phone
С	/Coordinator	Native American Heritage Commission	(916) 373-3710
С	/Coordinator	Northwest Information Center	(707) 588-8455
0	/Emergency Contact (24hr)	Marin County Emergency 911	(415) 472-0911
0	/Emergency Service Coordinator	Marin County Office of Emergency Services	(415) 250-0267
0	/Dispatch, 24-hr	Marin County Sheriff's Department	(415) 479-2311
0	/Harbor Master	Marin County, Richardson Bay	(415) 971-3919

C - Cultural, Historic, Archaeological; E - Entry/Owner/Access; O - Other; S - Safety; T - Trustee; X - Exclusion or Security

Additional Site Summary Comments:

This is important habitat for migratory marsh and water birds during winter and spring. Exposed rocks are resting habitat for birds and seals. Eelgrass beds are extensive and annually variable.

The main objective is to exclude oil from Richardson Bay by exclusion booming of the mouth. This can successfully be executed just inside the mouth, and will protect all the resources of the bay including the marshes at the back shorelines, the mudflats, endangered species, resident and migratory species, eelgrass beds and herring spawning sites. If front exclusion is not successful, secondary strategies will be executed to collect/divert oil.

Hazard and Restrictions:

Be aware of shallows and submerged obstructions. Boat traffic is restricted in northwest lobe of the main bay.

Site Strategies:

Site Validation Level: II

Strategy: 2-420.1 Objective: Primary: Exclude oil at bay mouth by booming Sausalito main channel and Tiburon minor flood channels. This is main part (part 1) of a total exclusion at the bay mouth which would include Part 2: 2-420.2

Strategy: a) Exclude oil from the south channel by deploying about 1,500 ft of 9X9+ Hboom from the breakwater north of the ferry landing to (or near) Red channel marker "4" Cascade boom in 2 or 3 lengths to allow vessel passage through this exclusion.

B) At the Tiburon shore inside (west) of cone rock, deploy boom at a 45 degree angle across the nearshore channel for 600 ft and then the last 600 ft perpendicular to shore toward the deployment on the south channel.

Table of Response Resources

Equipment	Sub-Type	Size Unit	QTY Unit	Last Page Update
Boom	Harbor	9x9 inch	2700 feet	-
Boom	Sorbent		300 feet	
Anchor	Danforth	22 lb	15	
Vessel	Boom Boat		1	
Vessel	Skiff or Punt		1	
Staff	Staff to Deploy		6	

Strategy: 2-420.2 Objective: Secondary exclusion; Part 2 - complete exclusion across the low current portion of the bay. This is added-on to previous or concurrent execution of Part 1 substrategy 2-420.1 **Strategy:** Boom across the bay mouth from end of southerly deployment to the end of the Tiburon side deployment. Connect boom ends if possible. Otherwise uses sorbents or skirted boom to seal the gaps

between the boom sets in Strategy 1 and this deployment strategy (2).

Table of Response Resources

Table of Response Re-	30 di CC3			_
Equipment	Sub-Type	Size Unit	QTY Unit	Last Page Update
Boom	Harbor	9x9 inch	3300 feet	
Boom	Sorbent		300 feet	
Anchor	Danforth	22 lb	8	
Vessel	Boom Boat		1	
Vessel	Skiff or Punt		1	
Staff	Staff to Deploy		6	

Strategy: 2-420.3 Objective: Exclude/collect oil that has entered Richardson Bay

Strategy: Establish the following collections / exclusions. Depending on the amount and kind of oil, sorbents may be effectively be substituted for shoreside skimming systems (SSS):

- a) Deploy 1800' 6X6+ boom diagonal from Strawberry Pt. to the jetty with a J-hook collection pocket; back the collection pocket with 300' sorbent boom. Use channel markers and anchors to maintain diagonal in the current. A cascade may be necessary to accommodate boat traffic. If there are skimmable quantities of oil, deploy a SSS for collection.
- B) Deploy 1500' 6X6+ boom diagonal from Strawberry Pt. to the east with a J-hook collection pocket: and back the collection pocket with 300' sorbent boom. If there are skimmable quantities of oil, deploy a SSS for collection.
- C) Close the tidegate to Belvedere Lagoon at north east margin.

Table of Response Resources

Equipment	Sub-Type	Size Unit	QTY Unit	Last Page Update
Boom	Swamp Boom	6x6 inch	3300 feet	
Boom	Oil Snare (pom-pom)		600 feet	
Boom	Sorbent		600 feet	
Anchor	Danforth	22 lb	12	
Vessel	Boom Boat		2	
Vessel	Skiff or Punt		1	
skimmer	self propelled		1	
Staff	Staff to Deploy		8	

Logistics:

Directions: Closest water access is from Marinas in Sausilito which open to Richardson Bay. By vehicle, marshes can be accessed by exiting Hwy 101 at Sausalito or Tiburon at Almonte or Tiburon Blvd.

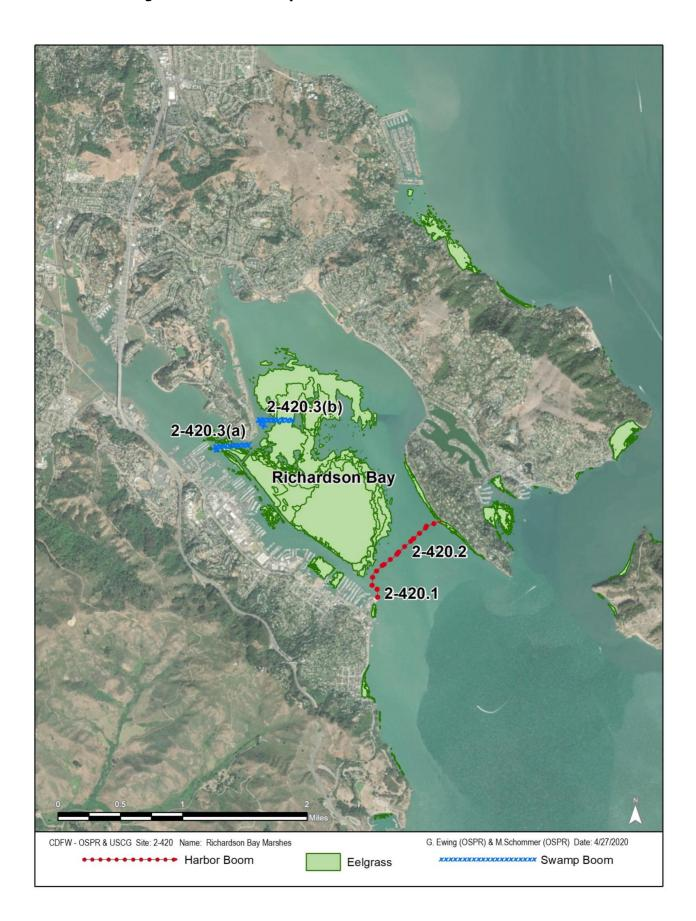
Land Access: Multiple access points throughout Bay.

On-Water Limitations: Shallows everywhere; exceeding shallows in back & north bay. Launch on site at Clipper Yacht Harbor, Harbor Dr. Sausilito. Many marinas and services available.

Facilities, Staging Areas, Command Posts, Available Equipment: US Corp of Engineers dock is onsite and is most convenient site for staging and launch ramp. Many facilities are available at Sausalito.

Communications Problems: Good cell reception thoughout area.

Additional Operational Comments: Exclusion by 2-420.1 and 2-420.2 was initially a single strategy and was tested successfully in 2001. Splitting of strategy was done to allow flexibility of response resource utilization.



County: Marin **ACP Division/Segment:** MR - S - S001 MR - S - S004

NOAA Chart: Entrance to San Francisco **Map Book:** AAA - Mill Vall **Decimal Degrees:** 37.894741 -122.457592

Bay 18649

Site Description:

This site includes the eastern shore of the Tiburon Peninsula from Bluff Point in the south to north of El Campo. The current from the north sweeps past the peninsula so that oil and debris collect here naturally. There are a variety of shoreline types on the Tiburon Peninsula. They vary from rock bluff outcroppings and platforms to gravel/cobble and sand beaches. Most are exposed to moderate and high energy from boat wakes, wind waves, and strong nearshore currents. Eelgrass beds are located nearshore north of El Campo and vary in density from year to year. Public health and safety and birds feeding and resting on the beaches and in nearshore waters are the major concerns. The Tiburon Peninsula is a residential area but includes Paradise Cove County Park. Other than the county park, most shorelines are accessible only by water.

Resources at Risk:

ESI and Habitat: 8A Sheltered scarps in bedrock, mud, or clay

8D Sheltered rocky rubble shores

8B Sheltered solid man-made structures

List of Resources at Risk:

	Resource Name	Status	Presence	Sensitivity
Amphibians	California red-legged frog	FT, SSC	Year-round	Nov - Apr
Fish	longfin smelt	ST	Year-round	Nov - May
Fish	Pacific herring		Year-round	Nov - Apr
Mammals	harbor seal	FP	Year-round	Mar - Jul
Mammals	sea lion	FP	Year-round	Mar - Aug
<u>Plants</u>	eelgrass		Year-round	

FT-Federally Threatened, FE-Federally Endangered, FP-Federally Protected, SE-State Endangered, ST-State Threatened, SP -State Protected, SR-State Rare, SSC-Species of Special Concern, BGEPA-Bald and Golden Eagle Protection Act, SSSP-State Special Status Species

List of Key Contacts:

Туре	Name/Title	Organization	Phone
С	/Coordinator	Native American Heritage Commission	(916) 373-3710
С	/Coordinator	Northwest Information Center	(707) 588-8455
0	/Emergency Contact (24hr)	Marin County Emergency 911	(415) 472-0911
0	/Emergency Service Coordinator	Marin County Office of Emergency Services	(415) 250-0267
0	/Dispatch, 24-hr	Marin County Sheriff's Department	(415) 479-2311
0	/Office	Paradise Cay Yacht Harbor	(415) 435-4292

C – Cultural, Historic, Archaeological; E – Entry/Owner/Access; O – Other; S – Safety; T – Trustee; X – Exclusion or Security

Additional Site Summary Comments:

Seabirds occasion this area for resting and feeding. Harbor seals and sea lions forage here.

This is a natural collection zone: oil tends to collect in nearshore eddies, particularly in the southern part of the Paradise Cove adjacent to Pt Chauncey, but little comes ashore. Skimmable quantities of oil can be easily collected by self propelled skimmers due to deep waters. Natural resources of concern such as eelgrass, brown pelicans and waterfowl use this area for feeding and roosting.

Hazard and Restrictions:

Submerged rocks along most beaches, steep cliffs along most shorelines. Avoid eelgrass beds w/ outboard props.

Site Strategies:

Site Validation Level: ||

Strategy: 2-421.1 Objective: At Paradise cove, deflect to collection during ebb and away from shores during flood

Strategy: Deploy 1000 ft 9X9+ deflection booms at both Point Chauncey and El Campo to deflect/divert oil out of currents into nearshore eddies, on ebb tides. Same boom set will also help keep oil in current. To minimize oiling of Paradise Cove shoreline, use 4,500 ft of swamp boom (6X6+) under most conditions (and 9X9+ when there is wind chop at this protected location).

Table of Response Resources

Equipment	Sub-Type	Size Unit	QTY Unit	Last Page Update
Boom	Harbor	9x9 inch	2000 feet	
Boom	Swamp	6x6 inch	4500 feet	
Anchor	Danforth	40 lb	16	
Vessel	Boom Boat		2	
Vessel	Skiff or Punt		1	
Staff	Staff to Deploy		8	

Strategy: 2-421.2 Objective: At Bluff Point, deflect oil to natural collection sites

Strategy: Deploy boom from the two points north of Bluff Point to deflect oil to natural collection sites: 600 ft of 9X9+ Hboom should be deployed from the shore just north of each point at 40 degree angles into the current to direct eddying oil to shoreline. Depending on oil type, oil snare or sorbents at shore may aid collection and reduce shorline cleanup.

Table of Response Resources

Equipment	Sub-Type	Size Unit	QTY Unit	Last Page Update
Boom	Harbor	9x9 inch	1200 feet	-
Boom	Oil Snare (pom-pom)		600 feet	
Anchor	Danforth	40 lb	7	
Vessel	Boom Boat		1	
Vessel	Skiff or Punt			

Logistics:

Directions: From the Richmond-San Rafael Bridge, take Highway 101 south and exit at Paradise Drive. Proceed to Paradise Beach County Park.

Land Access: Paved to Paradise Cove County Park. Coordinate with Marin Co Open Space Rangers for access.

On-Water Limitations: Generally good. Occasional submerged rocks. Services located at Sausalito and Richmond.

Facilities, Staging Areas, Command Posts, Available Equipment: The Paradise Cove County Park and Tiburon Oceanographic Center may be used as a staging area or field office.

Communications Problems: Cell reception may be spotty near cliff base.



County: Marin **ACP Division/Segment:** MR - R - S011

NOAA Chart: Entrance to San Francisco **Map Book:** AAA - Mill Vall **Decimal Degrees:** 37.880067 -122.442289

Bay 18649

Site Description:

Keil Cove is located on the southeastern shore of the Tiburon Peninsula, adjacent to Raccoon Straits and immediately west of Bluff Point. Keil Cove is a coarse-sand and pebble/gravel/cobble beach bounded by rocky headlands on the south east end of the Tiburon Peninsula. There are eelgrass beds within the cove, which are the primary concern at this locale. The blades of the eelgrass remain below the surface of the water except at the lowest tides. Although some of the strongest currents in San Francisco Bay occur immediately offshore of this cove, the cove itself is more protected from wind waves and strong currents than most of the Tiburon Peninsula. This site and the adjacent land is privately owned residential property.

Resources at Risk:

ESI and Habitat: 8D Sheltered rocky rubble shores

8A Sheltered scarps in bedrock, mud, or clay

5 Mixed sand and gravel beaches

List of Resources at Risk:

	Resource Name	Status	Presence	Sensitivity
Amphibians	California red-legged frog	FT, SSC	Year-round	Nov-Apr
Fish	Pacific herring		Year-round	Nov - May
Fish	longfin smelt	ST	Year-round	Nov- May
<u>Plants</u>	eelgrass		Year-round	

FT-Federally Threatened, FE-Federally Endangered, FP-Federally Protected, SE-State Endangered, ST-State Threatened, SP -State Protected, SR-State Rare, SSC-Species of Special Concern, BGEPA-Bald and Golden Eagle Protection Act, SSSP-State Special Status Species

List of Key Contacts:

Туре	Name/Title	Organization	Phone
С	/Coordinator	Native American Heritage Commission	(916) 373-3710
С	/Coordinator	Northwest Information Center	(707) 588-8455
0	/Emergency Service Coordinator	Marin County Office of Emergency Services	(415) 250-0267
0	/Dispatch, 24-hr	Marin County Sheriff's Department	(415) 479-2311

C - Cultural, Historic, Archaeological; E - Entry/Owner/Access; O - Other; S - Safety; T - Trustee; X - Exclusion or Security

Additional Site Summary Comments:

The course sand/gravel substrate beach is difficult to clean. Eelgrass beds are vulnerable at the lowest tides.

Eelgrass beds are vulnerable only on the lowest tides, but once oiled would, continue to produce a sheen for several weeks and greatly extend the cleanup period. Herring spawn here during the winter (Feb-Apr). The coarse sand/gravel/cobble beach is very difficult to clean.

Hazard and Restrictions:

The water is very shallow throughout the cove, avoid outboard props in the eelgrass beds at low tides. Although, the gravel beach is steep, experienced boat operators have found that landing of beach cleanup personnel was easiest at the Bluff Point end of the beach.

Site Strategies: Site Validation Level: ||

Strategy: 2-422.1 **Objective:** Protection booming for eelgrass and coarse sand beach.

Strategy: Deploy 2400 feet of Swamp boom from just west of Bluff Point to the rock, or gravel beach at the southwest end of the cove. Deploy the the boom in the shallow, quiet water of the cove. Use sufficient anchors, every 100 to 200 feet, to prevent the boom from moving into the currents and wind of Racoon Strait.

Table of Response Resources

Equipment	Sub-Type	Size Unit	QTY Unit	Last Page Update
Boom	Swamp	6x6 inch	2400 feet	
Anchor	Danforth	22 lb	7	
Vessel	Boom Boat		1	
Vessel	Skiff or Punt		1	
Staff	Staff to Deploy		6	

Logistics:

Directions: Land access is through private property. Marin County OES may be able to get permission for access across private property. Take highway 101 to Mill Valley, Take the Tiburon Blvd (state highway 131) exit. Take Tiburon Blvd east to the business district of Tiburon. Continue on Paradise Dr. to the residences past Agreste Ave. Access is best by boat. To launch boats take highway 101 to Sausalito, 3 miles north of Golden Gate Bridge. Take Bridgeway exit at north end of Sausalito about 1 mile south of the highway 1 exit. Go southeast on Bridgeway towards downtown Sausalito and the USCOE Bay Model. Turn left on Harbor Drive. Take harbor drive to the launch ramp at Clipper Yacht Harbor.

Land Access: Private Property, access by water with Landowners permission only.

On-Water Limitations: Very shallow water. Services at Sausalito and Richmond.

Facilities, Staging Areas, Command Posts, Available Equipment: Possible staging and field post at Tiburon Oceanographic Center.

Communications Problems: Cell reception varies near cliff base.



County: Marin **ACP Division/Segment:** MR - R - S001 MR - R - S004

NOAA Chart: Entrance to San Francisco **Map Book:** AAA - Mill Vall **Decimal Degrees:** 37.866413 -122.435129

Bay 18649

Site Description:

Angel Island is a state park located approx one-mile SE of the Tiburon Peninsula. It has an area of about one square mille, and a maximum elevation of 781 feet. There is a dock and numerous floating berths in Ayala Cove located on the North Western side of the island. A road runs the perimeter of the island. Sand/gravel/cobble pocket beaches exists on the North Eastern, Eastern and South Eastern shores. Rocky bluffs make up a large part of the shoreline. Strong currents run through Raccoon Straits. Back eddies occur along the South Eastern shore and at numerous other locations around the island. An underwater cable is located between Ayala Cove and Point Stuart. Shorelines have been oiled to different degrees in several spills, and the eastern shoreline is a natural collection area for oil and other floating debris.

Resources at Risk:

ESI and Habitat: 2A Exposed wave-cut platforms in bedrock, mud, or clay

1C Exposed rocky cliffs with boulder talus base

5 Mixed sand and gravel beaches

List of Resources at Risk:

	Resource Name	Status	Presence	Sensitivity
Fish	Pacific herring		Year-round	Nov - Apr
Fish	longfin smelt	ST	Year-round	Nov - May
Mammals	harbor seal	FP	Year-round	Mar - Jul
Mammals	California sea lion	FP	Year-round	Mar - Aug
Plants	eelgrass		Year-round	
Plants	northern meadow sedge	SSSP	Year-round	May - Jul

FT-Federally Threatened, FE-Federally Endangered, FP-Federally Protected, SE-State Endangered, ST-State Threatened, SP -State Protected, SR-State Rare, SSC-Species of Special Concern, BGEPA-Bald and Golden Eagle Protection Act, SSSP-State Special Status Species

List of Key Contacts:

Type	Name/Title	Organization	Phone
С	/Coordinator	Native American Heritage Commission	(916) 373-3710
С	/Coordinator	Northwest Information Center	(707) 588-8455
Ε	/Environmental Scientist	California State Parks	(831) 335-6384
Ε	/Manager	California State Parks, Angel Island	(415) 435-3149
0	/Northern Comms Center	California State Parks (Dispatch)	(916) 358-1300
0	/Emergency Contact (24hr)	Marin County Emergency 911	(415) 472-0911
0	/Emergency Service Coordinator	Marin County Office of Emergency Services	(415) 250-0267
0	/Dispatch, 24-hr	Marin County Sheriff's Department	(415) 479-2311
	 		

C - Cultural, Historic, Archaeological; E - Entry/Owner/Access; O - Other; S - Safety; T - Trustee; X - Exclusion or Security

Additional Site Summary Comments:

Seabirds, pinnepeds, and many other marine plants and animals utillize this site year-round.

Oil tends to collect on the eastern shore of the island, particularly on the beaches north of Blunt Point and Ouarry Point. The beach between Blunt Point and the pier about 100 yards to the north is a mixture of coarse sand and gravel. Petroleum may penetrate this beach to a depth of six inches. The fine grained sand beach to the north would be much easier to clean. A similar situation exists to the north of Quarry Point where gravel beaches are both north and south of a fine sand grains.

Hazard and Restrictions:

Submerged rocks along most beaches, steep cliffs along most shorelines. Currents around points may be strong on steep tides due to deep water (>50 ft).

Site Strategies: Site Validation Level: III

Strategy: 2-423.1 Objective: Objective: Collection: natural collection at Blunt Pt & Quarry Pt. Strategy: The following are the instructions to use this area as a collection site with a minimal amount of cleanup.

- a) At Blunt Pt deploy 600 feet of 9X9+ Hboom in a northeasterly direction from the sand beach north of the pier to collect oil. To prevent oiling of the gravel beach south of the pier, deploy 800 ft of 9X9+ Hboom from the south side of Blunt Point to the pier to the north of Blunt Point.
- B) At Quarry Point, the shoreline and the eddies just off the shoreline are natural collection areas for shoreline and onwater recovery. Collect oil on fine grained beach about 1000' north of Quarry Pt by deploying 600 feet of 9X9+ Hboom from the beach in a northeasterly direction. To prevent oiling of the gravel beach to the north of the collection site, deploy 1,000' of boom parallel to the gravel beach. Anchor the ends at the high tide line and anchor the midpoint 50 feet offshore. To prevent oiling of the gravel beach to the south of the collection beach, deploy 600 feet of 9X9+ Hboom from the shoreline near the pier at Ouarry Pt to the south end of the fine grained sand beach.
- C) Look for oil offshore. Direct on-water recovery vessels to concentrations offshore. Set up Shore Side Skimmina
- (SSS) as necessary. Both sites have some roads and piers for support of SSS.

Table of Response Resources

Equipment	Sub-Type	Size Unit	QTY Unit	Last Page U
Boom	Harbor	9x9 inch	2600 feet	Strategy Upda
Boom	Swamp	6x6 inch	1200 feet	Last Test: 7/2
Anchor	Danforth	22 lb	20	
Vessel	Boom Boat		1	
Vessel	Skiff or Punt		1	
Staff	Staff to Deploy		8	
				-

Update dated: /26/2016

Logistics:

Directions: Angel Island is a state park located SE of the Tiburon Peninsula. Access to the island is by water only. Ferry service is available from Tiburon. Numerous launch ramps and boat launching facilities are located in Sausalito. To launch boats take highway 101 to Sausalito, 3 miles north of Golden Gate Bridge. Take Bridgeway exit at north end of Sausalito about 1 mile south of the highway 1 exit. Go southeast on Bridgeway towards downtown Sausalito and the USCOE bay model. Turn left on Harbor Drive. Take harbor drive to the launch ramp at Clipper Yacht Harbor.

Land Access: Equipment and vehicles would have to be transported over water.

On-Water Limitations: Submerged rocks off most beaches. Berths are available in Ayala Cove. There are piers just north of Blunt Point and at Quarry Point.

Facilities, Staging Areas, Command Posts, Available Equipment: California Parks and recreation can make space available for staging areas, and field posts. Marin County OES may be able to identify a command post.

Communications Problems: Cell coverage may be spotty depending your service.



2-424-A Site Summary - Paradise Cay Eelgrass

,

County: Marin ACP Division/Segment: MR - S - S006 MR - S - S005

NOAA Chart: Entrance to San Francisco **Map Book:** AAA - Mill Vall **Decimal Degrees:** 37.905978 -122.474655

Bay 18649

Site Description:

Paradise Cay eelgrass bed lies to the north west side of the Tiburon Peninsula. It is bounded on the north by Paradise Cay Marina and on the south by El Campo. The shoreline is protected behind Tiburon Peninsula and prograding, and so, has fine grain sand beach and mudflats extending out from shore. There is an occasional patchy emergent vegetation along the shore. Eelgrass beds are scattered throughout the site in shallow water beginning at Paradise Cay and near the shoreline for over one linear mile. Eelgrass structure is subtidal but fronds are commonly on the surface during low tide cycles.

Resources at Risk:

ESI and Habitat: 8A Sheltered scarps in bedrock, mud, or clay

8B Sheltered solid man-made structures

5 Mixed sand and gravel beaches

List of Resources at Risk:

	Resource Name	Status	Presence	Sensitivity
Fish	Pacific herring		Year-round	Nov - Apr
Fish	longfin smelt	ST	Year-round	Nov - May
<u>Plants</u>	eelgrass		Year-round	

FT-Federally Threatened, FE-Federally Endangered, FP-Federally Protected, SE-State Endangered, ST-State Threatened, SP -State Protected, SR-State Rare, SSC-Species of Special Concern, BGEPA-Bald and Golden Eagle Protection Act, SSSP-State Special Status Species

List of Key Contacts:

Type	Name/Title	Organization	Phone
С	/Coordinator	Native American Heritage Commission	(916) 373-3710
С	/Coordinator	Northwest Information Center	(707) 588-8455
0	/Emergency Contact (24hr)	Marin County Emergency 911	(415) 472-0911
0	/Emergency Service Coordinator	Marin County Office of Emergency Services	(415) 250-0267
0	/Dispatch, 24-hr	Marin County Sheriff's Department	(415) 479-2311
0	/Office	Paradise Cay Yacht Harbor	(415) 435-4292
Т	/Agency Representative	California Department of Fish and Wildlife	(707) 644-2812

 $C-Cultural,\ Historic,\ Archaeological;\ E-Entry/Owner/Access;\ O-Other;\ S-Safety;\ T-Trustee;\ X-Exclusion\ or\ Security$

Additional Site Summary Comments:

2-424-A

Eelgrass has high ecological habitat value and is utilized by numerous species. Eelgrass leaves (fronds) are rough, and unlike most water plants, oil will readily attach. Booming off eelgrass beds will also protect the sandy shoreline.

Hazard and Restrictions:

Shallow throughout shoreline (tide dependent). Some obstructions near shore where old piers/pilings are in evident. Avoid outboard prop engines transitting thru eelgrass beds.

Site Strategies: Site Validation Level: ||

Strategy: 2-424.1 Objective: Primary: Assess vulnerability of eelgrass to oil

Strategy: Assign a scientist to assess eelgrass exposure to oil at prevailing tides. Best vehicle is aircraft or skiff. Eelgrass is only susceptable when at negative tides.

Table of Response Resources

Equipment	Sub-Type	Size Unit	QTY Unit	Last Page Update
Personnel	OSPR Staff ES		1	

Strategy: 2-424.2 Objective: Exclusion around eelgrass nearshore area immediately south of Paradise Cay

Strategy: Use 5,100 ft of Harbor boom (9X9) under calm conditions and 9X9+ Hboom when there is chop at this protected location from the southeast corner (jetty) of Paradise Cay Marina to El Campo Point to exclude oil from eelgrass and shoreline.

Table of Response Resources

Equipment	Sub-Type	Size Unit	QTY Unit	Last Page Update
Boom	Harbor	9x9 inch	5100 feet	
Anchor	Danforth	22 lb	15	
Vessel	Boom Boat		1	
Vessel	Skiff or Punt		1	
Staff	Staff to Deploy		4	

Strategy: 2-424.3 Objective: Exclude oil from entering Paradise Cay Marina

Strategy: Deploy 250' Harbor boom in chevron configuration at each of two entrances.

Table of Response Resources

Table of Response Resources					
quipment	Sub-Type	Size Unit	QTY Unit	Last Page Update	
oom	Harbor	9x9 inch	500 feet		
nchor	Danforth	22 lb	6		
essel	Skiff or Punt		1		
caff	Staff to Deploy		2		

Logistics:

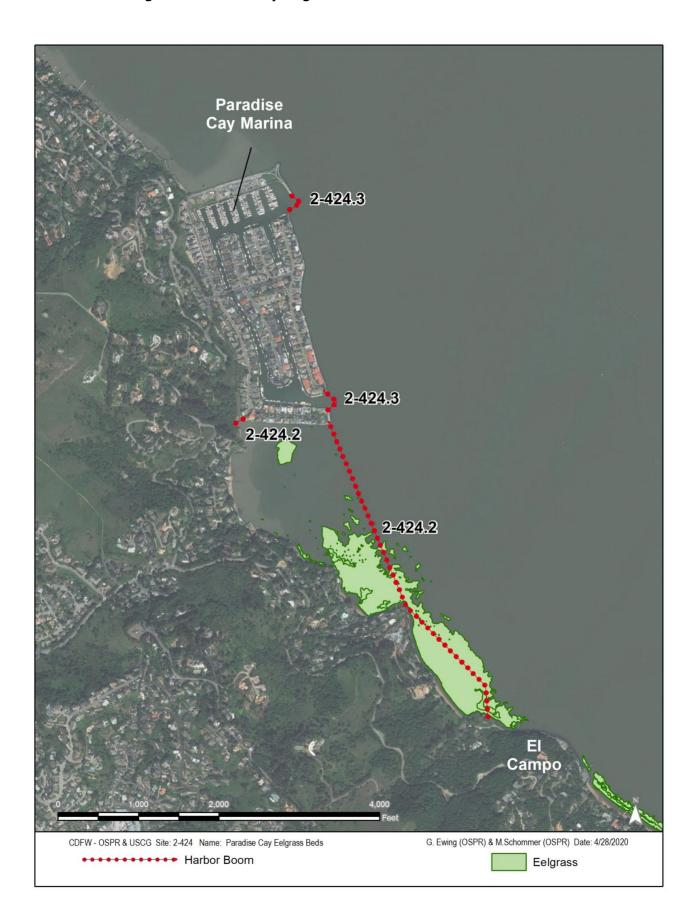
Directions: 1) From the south - US 101 NB to the Tiburon Blvd exit toard E. Blithedale. Turn right onto Tiburon Blvd. Turn left onto Trestle Glen Blvd. Turn left onto Paradise Dr. Turn right onto Antilles Way. Turn right onto Martinique and turn right onto Trinidad Dr and follow down to the end. 2) From the north - US 101 SB to the Tamalpais Dr exit toward Paradise Dr. Turn left onto Tamalpais Dr. Turn right onto San Clemente Dr. San Clemente Dr becomes Paradise Dr. Turn left onto Antilles Way. Turn Left onto Martinique Ave. Turn right onto Trinidad Dr and follow down to the end.

Land Access: Good land access at Paradise Cay Marina.

On-Water Limitations: Shallow water. Services at either Sausalito and Richmond.

Facilities, Staging Areas, Command Posts, Available Equipment: Staging at Paradise Cay. Boom may be pulled from truck onto water. Alternative is Paradise Cove County Park.

Communications Problems: Good cell reception throughout.



2-425-A Site Summary - Corte Madera Marshes

County: Marin ACP Division/Segment: MR - T - S001 MR - T - S005

NOAA Chart: 18649 Entrance to SF Bay Map Book: Decimal Degrees: 37.932787 -122.506461

Site Description:

The site includes the salt-marshes and mudflats from Corte Madera Channel to Paradise Cay Yacht Harbor and the marshes up Corte Madera Creek. This site also includes Corte Madera Marsh State Marine Park. The site is a very shallow embayment with a prograding shoreline and an emergent salt-marsh at the back bay. Historically, the high marsh had been diked. The diked marshes are now open to tidal exchange, and the north half is the Corte Madera State Ecological Reserve, owned and managed by the CA Dept of Fish and Wildlife. The mudflats in front are very shallow, and there is rarely any significant wave action here. Special Status Species are found here year-round. The site is heavily used by migratory shorebirds and waterfowl during the fall and winter months.

Resources at Risk:

ESI and Habitat: 10A Salt - and brackish-water marshes

6B Riprap

9B Vegetated low banks

List of Resources at Risk:

	Resource Name	Status	Presence	Sensitivity
Birds	California Ridgeway's rail	FE, SE	Year-round	Mar - Aug
Birds	California black rail	FP, ST	Year-round	Mar - Jul
Fish	longfin smelt	ST	Year-round	Nov - May
Fish	steelhead - Central/Northern California	FT	Year-round	Jan - Apr
Mammals	salt-marsh harvest mouse	FE, SE	Year-round	Mar - Nov
Mammals	harbor seal	FP	Year-round	Mar-Jul
Plants	Pt. Reyes bird's-beak	SSSP	Year-round	Jul - Oct
Plants	salt marsh bird's beak	FE, SE	Year-round	May - Oct

FT-Federally Threatened, FE-Federally Endangered, FP-Federally Protected, SE-State Endangered, ST-State Threatened, SP -State Protected, SR-State Rare, SSC-Species of Special Concern, BGEPA-Bald and Golden Eagle Protection Act, SSSP-State Special Status Species

List of Key Contacts:

Type	Name/Title	Organization	Phone
С	/Coordinator	Native American Heritage Commission	(916) 373-3710
С	/Coordinator	Northwest Information Center	(707) 588-8455
0	/Emergency Contact (24hr)	Marin County Emergency 911	(415) 472-0911
0	/Emergency Service Coordinator	Marin County Office of Emergency Services	(415) 250-0267
0	/Dispatch, 24-hr	Marin County Sheriff's Department	(415) 479-2311
Т	/Agency Representative	NOAA National Marine Fisheries Service	(562) 980-3232

C – Cultural, Historic, Archaeological; E – Entry/Owner/Access; O – Other; S – Safety; T – Trustee; X – Exclusion or Security

Additional Site Summary Comments:

There are a number of different habitats at risk at this site.

2-425-A

The salt-marshes are very sensitive, with protected species, and are almost impossible to clean or rehabilitate. There are additional marshes up Corte Madera Creek. The strategy is to exclude oil from being carried into the back marsh by closing small tidal inlets and excluding oil from the entire site by cascading boom across the entire marshfront landward of the currents and eddies.

Hazard and Restrictions:

There are shallows and obstructions throughout the bay. Local knowledge is important for navigation here. Larkspur Ferry vessels need access unless vessel traffic is closed by USCG.

Site Strategies: Site Validation Level: ||

Strategy: 2-425.1 **Objective:** Exclude oil from entering tidal inlets.

Strategy: At the marshfront, deploy boom across each of the eight tidal sloughs at the margin of the emergent marsh using short lengths of 100 feet of swamp boom backed with sorbent and staked inplace.

Table of Response Resources

Equipment	Sub-Type	Size Unit	QTY Unit	Last Page Update
Boom	Swamp	6x6 inch	900 feet	
Boom	Sorbent		900 feet	
Anchor	Danforth	22 lb	16	
Anchor	Stakes		16	
Vessel	Boom Boat		1	
Vessel	Skiff or Punt		1	
Staff	Staff to Deploy		6	_

Strategy: 2-425.2 **Objective:** Exclude oil from entering Creek mouth.

Strategy: Deploy 800 ft of 9X9+ Hboom at a diagonal across the mouth of Corte Madera, from the north shoreline next to Ferry terminal, across Corda Madera Creek using green channel marker: G "17" as midpoint, to south shore. Ensure exclusion of large inlet on south shore and sufficient boom to provide shore seals during tide changes.

Table of Response Resources

Equipment	Sub-Type	Size Unit	QTY Unit	Last Page Update
Boom	Harbor	9x9 inch	800 feet	
Anchor	Danforth	22 lb	5	
Vessel	Boom Boat		1	
Vessel	Skiff or Punt		1	
Staff	Staff to Deploy		5	

Strategy: 2-425.3 Objective: Exclude oil from entering cove mouth, creek, and tidal creeks

Strategy: To exclude oil from cove, boom across cove (6000' 9X9+ and 1500'6X6+ in 1000' or smaller lengths) from San Quentin Prison shoreline (DO NOT ACCESS SHORELINE without making arrangements through Marin Co OES) directly south to a dock at a school north of Paradise Cay. Boom may be continuous or keep cascades close together to maintain exclusion (leave trailing ends and tie together or close gaps with boom and sorbent). In the Corte Madera Channel, cascade boom to leave a passage though the boom for boat traffic (ferry traffic).

Table of Response Resources

Equipment	Sub-Type	Size Unit	QTY Unit	Last Page Update
Boom	Harbor	9x9 inch	6000 feet	
Boom	Swamp	6x6 inch	1500 feet	
Anchor	Danforth	22 lb	22	
Vessel	Boom Boat		3	
Vessel	Skiff or Punt		1	
Staff	Staff to Deploy		12	

Logistics:

Directions: By water the site is just south of Pt. San Quentin and may be accessible via Corte Madera Channel. Nearest land access is from Paradise Drive and Antilles Way (to Paradise Cay Harbor) on the south side, and on Pt. San Quentin Francisco Road (first exit off I-580 west of San Rafael Bridge).

Land Access: Access to salt-marshes thru adjacent parking lots.

On-Water Limitations: Exceedingly shallow - only very shallow draft boats. Nearest launching is NOAA ramp on Tiburon Peninsula. Morage and fuel available at Paradise Cay. Also launching at Loch Lomond Marina, San Rafael.

Facilities, Staging Areas, Command Posts, Available Equipment: Best staging at NOAA-NFMS Marin center or Paradise Cay Harbor. Also possible staging at Paradise Cove Park. Facilities are available in Corte Madera, Sausalito, and San Rafael. Zone staging at Richmond.

Communications Problems: Good cell reception throughout.

2-425-A



2-426-A Site Summary - San Rafael Creek Marsh

2-426-A

County: Marin **ACP Division/Segment:** MR - U - S002 MR - U - S007

NOAA Chart: 18649 Entrance to SF Bay Map Book: Marin County Decimal Degrees: 37.96839 -122.488505

Site Description:

This site is San Rafael Creek and the bay fringe salt-marsh and mudflats for one mile north and south of the creek mouth. The marginal salt-marsh habitat near mouth of channel supports several listed, migratory and residential species. The navigation channel connecting San Rafael Marina with San Francisco Bay passes through mud flats and salt-marshes extending about one half mile on each side. The entire area is largely sheltered from north, west and southwesterly winds. San Rafael Creek provides access to significant recreational boating activity from both local residential berths and adjacent marinas.

Resources at Risk:

ESI and Habitat: 6B Riprap

8B Sheltered solid man-made structures 10A Salt - and brackish-water marshes

List of Resources at Risk:

	Resource Name	Status	Presence	Sensitivity
Birds	California Ridgeway's rail	FE, SE	Year-round	Mar - Aug
Birds	California black rail	FP, ST	Year-round	Mar - Jul
Fish	longfin smelt	ST	Year-round	Nov - May
Mammals	salt-marsh harvest mouse	FE, SE	Year-round	Mar - Nov
Plants	Pt. Reyes bird's-beak	SSSP	Year-round	Jul - Oct
Plants	Marin dwarf-flax	FT, ST	Year-round	Apr - Jul

FT-Federally Threatened, FE-Federally Endangered, FP-Federally Protected, SE-State Endangered, ST-State Threatened, SP -State Protected, SR-State Rare, SSC-Species of Special Concern, BGEPA-Bald and Golden Eagle Protection Act, SSSP-State Special Status Species

List of Key Contacts:

Type	Name/Title	Organization	Phone
С	/Coordinator	Native American Heritage Commission	(916) 373-3710
С	/Coordinator	Northwest Information Center	(707) 588-8455
0	/Emergency Contact (24hr)	Marin County Emergency 911	(415) 472-0911
0	/Emergency Service Coordinator	Marin County Office of Emergency Services	(415) 250-0267
Ο	/Dispatch, 24-hr	Marin County Sheriff's Department	(415) 479-2311

C – Cultural, Historic, Archaeological; E – Entry/Owner/Access; O – Other; S – Safety; T – Trustee; X – Exclusion or Security

Additional Site Summary Comments:

The site is heavily used by migratory shorebirds during the fall and winter months.

The concern is to prevent oil from entering the creek (and oiling upstream marshes and marinas) and to protect the salt-marshes and mudflats on for about a mile on sides of the channel. All this area has wildlife (including endangered species) and would be difficult to clean if oiled. Avoid disturbing marsh vegetation or trampling oil into sediments.

Hazard and Restrictions:

Air operations, beware of overhead high voltage powerlines. Very shallow mud flats out side of channels. Beware of submerged hazards i.e. old pilings.

Site Strategies: Site Validation Level: |||

Strategy: 2-426.1 Objective: Exclusion from San Rafael Creek and local harbors

Strategy: Exclude oil with 9X9+ Hboom (3,000 ft) to close off San Rafael Creek Channel mouth and the yacht harbor entrance. Leave a cascaded chevron opening in the channel mouths to allow vessel passage but still exclude oil.

If heavy oil threat is theatening, contact IC for deployment of on-water recovery should be conducted with a skimmer (weir) near the mouth of the creek and in front of the mud flats north of the yacht harbor.

Table of Response Resources

Equipment	Sub-Type	Size Unit	QTY Unit	Last Page Update
Boom	Harbor	9x9 inch	3800 feet	Strategy Updated: 1/26/2017
Anchor	Danforth	22 lb	12	Last Test: 1/26/2017
Vessel	Boom Boat		1	
Vessel	Skiff or Punt		1	
Staff	Staff to Deploy		5	

Strategy: 2-426.2 Objective: Shoreline protection when marsh margins are threatened by potential oiling - north and south of creek mouth.

Strategy: Deploy 6,900 ft of 9X9+ Hboom (2500 south of the channel the remainder to the north) to protect the mudflats and marshfront. Use swamp boom (Appox. 600 ft) to connect the harbor boom to the shoreline across shallow mudflats.

Table of Response Resources

Equipment	Sub-Type	Size Unit	QTY Unit	Last Page Update
Boom	Harbor	9x9 inch	6900 feet	
Boom	Swamp	6x6 inch	600 feet	
Anchor	Danforth	22 lb	18	
Vessel	Boom Boat		3	
Vessel	Skiff or Punt		2	
Staff	Staff to Deploy		12	

Logistics:

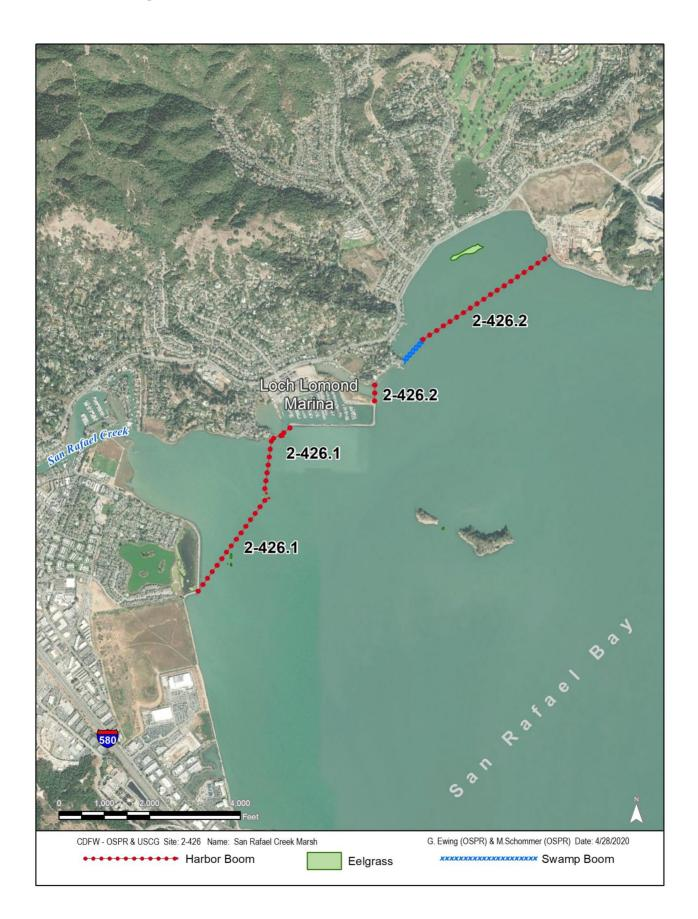
Directions: From the Richmond-San Rafael Bridge, take Highway 101 north to the San Rafael Marina. Also, Loch Lomond Marina may be used as staging and deployment area: Exit Hwy 101 at 3rd St. and proceed east. 3rd becomes Point San Pedro Rd.

Land Access: Some areas only by foot, contact Marin Co Open Space Rangers for access to shoreline, or access by vessel.

On-Water Limitations: Extremely shallow water out of channels, launching, fuel, moorage at Loch Lomond Marina. More services up San Rafael Creek

Facilities, Staging Areas, Command Posts, Available Equipment: All manner of facilities in San Rafael Creek Marinas. Staging at Loch Lomond Marina.

Communications Problems: Good cell reception.



2-427-A Site Summary - Marin Islands

County: Marin **ACP Division/Segment:** MR - U - S008 MR - U - S009

NOAA Chart: 18649 Entrance to SF Bay Map Book: Decimal Degrees: 37.964693 -122.469111

Site Description:

This site includes both of Marin Islands (East & West) and the adjacent waters of San Rafael Bay. The site is part of Marin Islands State Marine Park. The two islands are owned & managed by the US Fish & Wildlife Service (USFWS) as a wildlife preserve. This site is one of the most ecologically important and sensitive sites in the San Francisco Bay. These islands support one of the largest heron and egret rookeries in northern California. Each island is less than one-quarter mile in diameter and covered with trees. Both islands rise steep and provide excellent fledgling rookerie habitat. The surrounding shores are gravel, cobble, and boulder. The narrow channel is located south of the islands, provides access to San Rafael/San Rafael Creek boat traffic.

Resources at Risk:

ESI and Habitat: 1C Exposed rocky cliffs with boulder talus base

5 Mixed sand and gravel beaches

6A Gravel Beach

List of Resources at Risk:

	Resource Name	Status	Presence	Sensitivity
Birds	great blue heron	FP	Year-round	Nov-Apr
Birds	great egret	FP	Year-round	Nov-Apr
Birds	black-crowned night heron	FP	Year-round	Feb-Sep
Birds	snowy egret	FP	Year-round	Nov-Apr
Fish	longfin smelt	ST	Year-round	Nov-May

FT-Federally Threatened, FE-Federally Endangered, FP-Federally Protected, SE-State Endangered, ST-State Threatened, SP -State Protected, SR-State Rare, SSC-Species of Special Concern, BGEPA-Bald and Golden Eagle Protection Act, SSSP-State Special Status Species

List of Key Contacts:

Type	Name/Title	Organization	Phone
С	/Coordinator	Native American Heritage Commission	(916) 373-3710
С	/Coordinator	Northwest Information Center	(707) 588-8455
0	/Emergency Contact (24hr)	Marin County Emergency 911	(415) 472-0911
0	/Emergency Service Coordinator	Marin County Office of Emergency Services	(415) 250-0267
0	/Dispatch, 24-hr	Marin County Sheriff's Department	(415) 479-2311
Т	/Research Wildlife Biologist	US Geological Survey, SF Bay Estuary	(415) 859-1511
Т	/Spill Response Coordinator	USFWS, SF Bay-Delta Office	(916) 799-0588

C - Cultural, Historic, Archaeological; E - Entry/Owner/Access; O - Other; S - Safety; T - Trustee; X - Exclusion or Security

Additional Site Summary Comments:

2-427-A

This site is one of the most ecologically important and sensitive sites in the San Francisco Bay. These islands support one of the largest heron & egret rookeries in northern California. Although oil can't reach the nest sites, the disturbance of protection and cleanup could be devastating. For this reason, deploy strategy with as little disturbance and noise as practical and do not get on the islands without explicit instructions from IC and accompanying USFWS staff.

Hazard and Restrictions:

This is a shallow water site. There are several submerged rocks. Proceed with caution. Avoid eelgrass beds with outboard engines.

Site Strategies:

Site Validation Level: II

Strategy: 2-427.1 **Objective:** Deflect oil past islands with chevron at east end.

Strategy: Deploy a deflection chevron close to the east tip of East Marin Island: 3000' 9X9+ Harbor boom. Deploy as close to east tip as practical. Anchor with suitable anchors for wind and wave conditions.

Table of Response Resources

Equipment	Sub-Type	Size Unit	QTY Unit	Last Page Update
Boom	Harbor	9x9 inch	3000 feet	
Anchor	Danforth	22 lb	10	
Vessel	Boom Boat		1	
Vessel	Skiff or Punt		1	
Staff	Staff to Deploy		5	

Strategy: 2-427.2 **Objective:** Protective enclosure booming of both islands in the event of heavy oil threat.

Strategy: Wrap both islands completely by linking to existing chevron (see 2-427.1) Secure boom to chevron legs at least 100' back from tips and surround islands (4000' 9X9+ Hboom).

Table of Response Resources

Equipment	Sub-Type	Size Unit	QTY Unit	Last Page Update
Boom	Harbor	9x9 inch	4000 feet	
Anchor	Danforth	22 lb	12	
Vessel	Boom Boat		2	
Vessel	Skiff or Punt		1	
Staff	Staff to Deploy		8	

Logistics:

Directions: There is no land access to this site: water access only. The islands are northwest from the San Rafael Bridge. The islands are just north of the channel from the San Rafael Creek and about one-half mile offshore of the Marin Peninsula.

Land Access: Site only accessible from boat. DO NOT ACCESS w/o coordination w/ USFWS Staff.

On-Water Limitations: Boulders, cobbles and shallow water surround these islands. Nearest launch is Loch Lomond Marina at 110 Loch Lomond Drive. Numerous marinas & facilities etc. are located in San Rafael.

Facilities, Staging Areas, Command Posts, Available Equipment: The staging site will depend on the spill scenario. Numerous marinas can be used as staging areas and boat launch sites is San Rafael.

Communications Problems: Good cell reception throughout.



2-451-A Site Summary - Castro Rocks

2-451-A

County: Contra Costa ACP Division/Segment: CC - Y - S006 CC - Y - S007

NOAA Chart: 18649 Entrance to SF Bay Map Book: Decimal Degrees: 37.929095 -122.430501

Site Description:

Castro Rocks is a small group of rocky outcroppings and one island (Red Rock) located south of Hwy 580 near the east end of the Richmond-San Rafael Bridge, and just north of the Chevron Long Wharf. Their exposure is variable with the daily tidal cycle. During higher tides and rough conditions, the islands are exposed to aggressive wave action. This is a harbor seal rookery during the spring when the tide is less than 3 feet above mean lower low water: 30 to 60 seals pups haul out at the site. Numerous (100 to 250) pinnipeds haul out at this site during the winter.

Resources at Risk:

ESI and Habitat: 1A Exposed Rocky Shore

1C Exposed rocky cliffs with boulder talus base

5 Mixed sand and gravel beaches

List of Resources at Risk:

	Resource Name	Status	Presence	Sensitivity
Birds	double-crested cormorant	FP	Year-round	Mar-Jul
Fish	longfin smelt	ST	Year-round	Nov-May
Mammals	harbor seal	FP	Mar - Jun	

FT-Federally Threatened, FE-Federally Endangered, FP-Federally Protected, SE-State Endangered, ST-State Threatened, SP -State Protected, SR-State Rare, SSC-Species of Special Concern, BGEPA-Bald and Golden Eagle Protection Act, SSSP-State Special Status Species

List of Key Contacts:

Туре	Name/Title	Organization	Phone
С	/Coordinator	Native American Heritage Commission	(916) 373-3710
С	/Coordinator	Northwest Information Center	(707) 588-8455
Ε	/Operations, 24-hr	Chevron Corporation, Long Wharf	(510) 242-4494
0	/24hr Emergency Pager	Contra Costa County Hazardous Materials	(925) 655-3232
0	/Dispatch, 24-hr	Contra Costa County Office of the Sheriff	(925) 468-4421
0	/Dispatch, 24-hr	Contra Costa Water District	(925) 688-8374

C - Cultural, Historic, Archaeological; E - Entry/Owner/Access; O - Other; S - Safety; T - Trustee; X - Exclusion or Security

Additional Site Summary Comments:

The concern is that these rocks will become oiled and, in turn, will oil the harbor seals and birds which use them. This is particularly a problem in the spring when harbor seals pup here. During that time, responders must make every effort stay as clear as possible of the islands to minimize disturbance of adults and their pups.

Hazard and Restrictions:

There are submerged rocks surrounding Casto Rocks which are tide dependent on visibility.

Site Strategies:

Site Validation Level: II

Strategy: 2-451.1 Objective: Deflection/exclusion of oil from west or southwest in ebb or flood - deploy protection legs 1 (SW) and 2 (NW)

Strategy: Deploy 3000' 9X9+ Hboom in a wide angle wedge configuration on the west side of the rocks (legs 1 & 2 of a protective diamond around the rocks). Assess need for back-up deployment if waves are washing oil over the boom requiring backup 2-451.4

Table of Response Resources

Equipment	Sub-Type	Size Unit	QTY Unit	Last Page Update
Boom	Harbor	9x9 inch	3000 feet	
Anchor	Danforth	44 lb	10	
Vessel	Boom Boat		1	
Vessel	Skiff or Punt		1	
Staff	Staff to Deploy		5	

Strategy: 2-451.2 Objective: Deflection/protection boom for oil from south and southeast on flood currents in a chevron on the north side of the rocks - deploy protection legs 1 and 3

Strategy: Complete a south-side chevron to deflect oil past site by deploying protection legs1 and 3 as follows: Deploy the south legs of the chevron first (legs 1 & 3 of the deflection diamond) using 6000' 9X9+ hboom. Optimally deployment should be made before flood due to difficult boat operations in flood current. Advise IC/UC if waves are washing oil over the boom necessitating back-up booming.

Table of Response Resources

Equipment	Sub-Type	Size Unit	QTY Unit	Last Page Update
Boom	Harbor	9x9 inch	6000 feet	
Anchor	Danforth	44 lb	9	
Vessel	Boom Boat		2	
Vessel	Skiff or Punt		1	
Staff	Staff to Deploy		8	

Strategy: 2-451.3 Objective: Deflection/exclusion for oil from north or northwest on ebb in a chevron on the north side of the rocks - protection legs 2 (NW) and 4(NE)

Strategy: Complete a north-side chevron to deflect oil past site by deploying protection legs 2 and 4 as follows:

Leg 2: Deploy a total of 1500 ft: 1000 ft 9X9+ boom from the bridge pier to the north and 500 ft from the bridge pier south to terminate west of the rocks on the 40 ft depth contour. The north end of leg 2 should be a little west of center of rocks. Leg 4 is 1500' 9X9+ Hboom from the north apex of leg 2 to the east side of Castro Rocks. Advise IC/UC if waves are washing oil over the boom necessitating back-up booming.

Table of Response Resources

Equipment	Sub-Type	Size Unit	QTY Unit	Last Page Update
Boom	Harbor	9x9 inch	3000 feet	
Boom	Swamp	6x6 inch	2500 feet	
Anchor	Danforth	44 lb	12	
Vessel	Boom Boat		2	
Vessel	Skiff or Punt		1	
Staff	Staff to Deploy		8	

Strategy: 2-451.4 Objective: Confine/deflect oil to shore for collection after completion of protection strategy

Strategy: If the source of the spill is between the rocks and shore, divert oil to shoreline for confinement and collection after excuting appropriate protection:

From boom already deployed to protect easterly exposure of the rocks, deploy 2300 feet of 9X9+ Hboom to the sandy pocket beach near the bridge which can be used as an oil recovery area. Beware of submerged debris of the beach; rip rap is on either side as well. (strategy not shown in diagram.) Anchoring will require chain and scope to keep boom from moving.

Table of Response Resources

Equipment	Sub-Type	Size Unit	QTY Unit	Last Page Update
Boom	Harbor	9x9 inch	2300 feet	
Anchor	Danforth	44 lb	6	
Vessel	Boom Boat		1	
Vessel	Skiff or Punt		1	
Staff	Staff to Deploy		5	

Strategy: 2-451.5 Objective: Backup secondary boom when oil overwhelms initial protection strategy *Strategy:* Deploy a second layer of 6X6 (6000') inside of the overwashing leg and arrange for absorption (600' of sorbents and snare).

Table of Response Resources

Equipment	Sub-Type	Size Unit	QTY Unit	Last Page Update
Boom	Swamp	6x6 inch	6000 feet	
Boom	Pom-pom		600 feet	
Anchor	Danforth	44 lb	13	
Vessel	Boom Boat		2	
Vessel	Skiff or Punt		1	
Staff	Staff to Deploy		8	

Logistics:

Directions: Access is by boat only to this small group of rock islands located near the east end of the Richmond-San Rafael Bridge. The nearest launching sites are Richmond Marina or Tiburon Center for Environmental Studies in Marin County. The site is visible from the platform on pier 55 or from the lower deck of the Richmond-San Rafael Bridge.

Land Access: Accessible only by vessel.


2-451-A Site Strategy - Castro Rocks

2-451-A

On-Water Limitations: There are submerged rocks around this site. The nearest launching sites are Richmond Harbor and Tiburon Center for Environmental Studies in Marin County.

Facilities, Staging Areas, Command Posts, Available Equipment: Nearest staging, facilities, and field outposts are at Richmond Marina and Santa Fe Channel. Staging and fuel may be available at Chevron Refinery.

Communications Problems: Good cell reception throughout.



2-452-A Site Summary - Richmond Eelgrass Beds

2-452-A

County: Contra Costa ACP Division/Segment: CC - X - S002 CC - X - S005 CC - Y - S001

NOAA Chart: Entrance to San Francisco **Map Book:** AAA Richmond **Decimal Degrees:** 37.952202 -122.42385

Bay 18649

Site Description:

This site includes all the shallow coves (<10 feet), areas along the east shore of San Francisco Bay from Point San Pablo south along the Richmond Peninsula to Castro Point. Most of the shoreline is under ownership of either Chevron, EBRPD, or City of Richmond. Extensive eelgrass beds are present in shallow waters, and protected areas. The eelgrass beds may expand or contract annually. The beaches south of Point Molate are of fine-grained sand while those to the north consist of coarse-grained sand to pebbles and rip-rapped shorelines. Numerous old underwater pier pilings/structures exist and should be approached on water with caution based on tidal height.

Resources at Risk:

ESI and Habitat: 5 Mixed sand and gravel beaches

6B Riprap

8B Sheltered solid man-made structures

List of Resources at Risk:

	Resource Name	Status	Presence	Sensitivity
Birds	double-crested cormorant	FP	Year-round	May-Jul
Fish	Pacific herring		Apr - Nov	
Fish	longfin smelt	ST	Year-round	Nov-May
<u>Plants</u>	eelgrass		Year-round	

FT-Federally Threatened, FE-Federally Endangered, FP-Federally Protected, SE-State Endangered, ST-State Threatened, SP -State Protected, SR-State Rare, SSC-Species of Special Concern, BGEPA-Bald and Golden Eagle Protection Act, SSSP-State Special Status Species

List of Key Contacts:

Туре	Name/Title	Organization	Phone
С	/Coordinator	Native American Heritage Commission	(916) 373-3710
С	/Coordinator	Northwest Information Center	(707) 588-8455
Ε	/Operations, 24-hr	Chevron Corporation, Long Wharf	(510) 242-4494
Е	/Dispatch, 24-hr	East Bay Regional Park District	(510) 881-1833
Е	/Shoreline Parks Manager	East Bay Regional Park District	(510) 881-1832
0	/Dispatch/Watch Command	City of Richmond Police Department	(510) 233-1214
0	/Dispatch, 24-hr	Contra Costa Water District	(925) 688-8374
Т	/Agency Representative	California Department of Fish and Wildlife	(707) 644-2812

C – Cultural, Historic, Archaeological; E – Entry/Owner/Access; O – Other; S – Safety; T – Trustee; X – Exclusion or Security

Additional Site Summary Comments:

Should eelgrass become heavily oiled it may produce a sheen for several weeks unless removed. Surface oil can be expected to produce injury and death to waterfowl in area.

Hazard and Restrictions:

Hazards include shallow water with debris, wrecks, and pilings throughout the area. Areas near Point Molate and Castro Point are inside a restricted area with access under the control of Richmond PD.

Site Strategies: Site Validation Level: ||

Strategy: 2-452.1 Objective: Exclude oil from pocket marsh at Castro Pt.

Strategy: Exclude oil from small pocket marsh just north of Castro Pt using 300' of swamp boom anchored or staked to high beach. There is land access but boom delivery via land is difficult. Water delivery is recommended but must contend with submerged obstructions and shallows.

Table of Response Resources

Equipment	Sub-Type	Size Unit	QTY Unit	Last Page Update
Boom	Swamp	6x6 inch	300 feet	
Anchor	Danforth	22 lb	5	
Vessel	Boom Boat or Skiff		1	
Vessel	Skiff or Punt		1	
Staff	Staff to Deploy		4	_

Strategy: 2-452.2 **Objective:** Exclude oil from emergent eelgrass bed in coves between Molate Pt and Pt Orient.

Strategy: Deploy 4000ft of 9X9+Hboom in a chevron from just east of Molate Pt to shore near the base of pier at Pt Orient. Remain outside of Eelgrass beds which can extend up to 1500' offshore from shore in middle of cove.

Table of Response Resources

Equipment	Sub-Type	Size Unit	QTY Unit	Last Page Update
Boom	Harbor	9x9 inch	4000 feet	
Anchor	Danforth	22 lb	9	
Vessel	Boom Boat		2	
Vessel	Skiff or Punt		1	
Staff	Staff to Deploy		8	

Strategy: 2-452.3 Objective: Deflect to Collection/confinement at shoreline when oil impacts are likely to be heavy and unavoidable at this site

Strategy: Deploy deflection boom from headlands where there is access for oil recovery equipment and skimming recovery. Locations include:

- a. near Castro Point, 1,500' 9X9+ Hboom from base of Richmond-San Rafael Bridge toward Castro Rocks.
- b. from Point Molate, 2,000' 9X9+ Hboom in a southwesterly direction to collect and recover oil at Pt. Molate.
- c. from Point Orient, 1000 feet of 9X9+ Hboom.

Table of Response Resources

Equipment	Sub-Type	Size Unit	QTY Unit	Last Page Update
Boom	Harbor	9x9 inch	4500 feet	-
Boom	Swamp	6x6 inch	500 feet	
Anchor	Danforth	22 lb	22	
Vessel	Boom Boat		3	
Vessel	Skiff or Punt		2	
skimmer	self propelled		2	
Staff	Staff to Deploy		15	

Logistics:

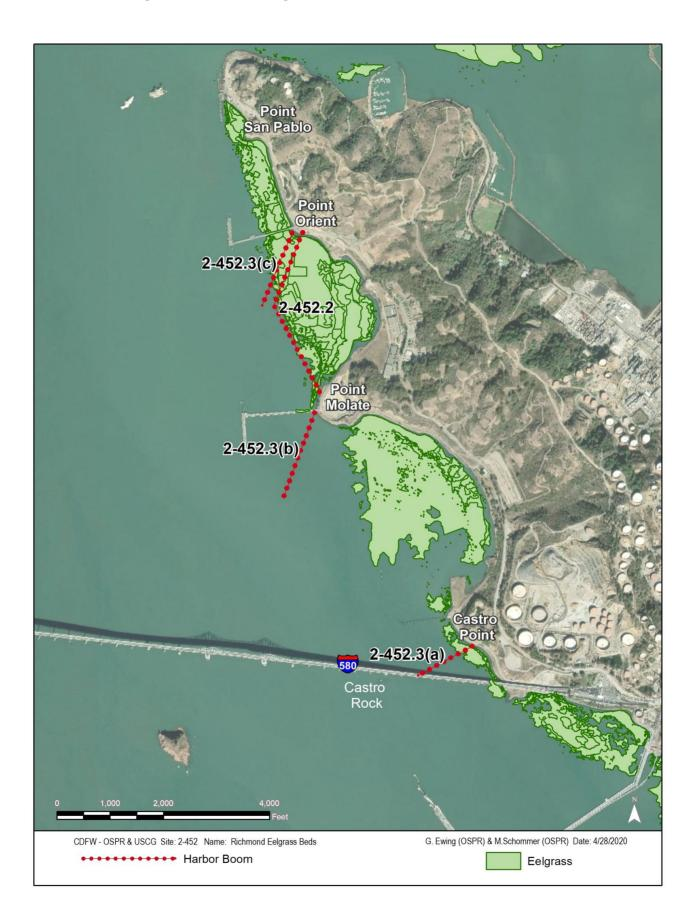
Directions: Primary access by vessel. By land take Hwy 80 to Hwy 580 west. Before toll booth of the Richmond-San Rafael bridge turn right onto Western Drive. Proceed to pocket beach access areas. To access from Hwy 580 eastbound take Cutting Blvd to Garrard Blvd. South, through tunnel to Western Drive and shoreline.

Land Access: Good access for all vehicles along the main road (Western Drive).

On-Water Limitations: This is a shallow water site, submerged obstacles are likely. Launch ramps are available in the Richmond Harbor and at Chevron Refinery, docking facilities are available at the Point San Pablo Yacht Harbor (located NW of Point Orient) and Richmond Marina.

Facilities, Staging Areas, Command Posts, Available Equipment: Numerous staging areas and locations for field posts exist along Western Drive, at the Chevron Long Wharf and in Richmond Marina.

Communications Problems: Cell reception may be spotty depending on location.



2-453-A Site Summary - Brook's Island

County: Contra Costa ACP Division/Segment: CC - Z - S001 CC - Z - S010

NOAA Chart: Entrance to San Francisco **Map Book:** AAA Richmond **Decimal Degrees:** 37.897908 -122.356344

Bay 18649

Site Description:

Brook's Island lies south of the Richmond Channel and at the west side of the Richmond Inner Harbor and includes the spit but excluding the westerly one-mile rocky breakwater. It is the property of East Bay Regional Parks District (EBRPD) no trespassing is permitted at any time due the extreme ecological sensitivity. This small rocky island, 400 X 1,700 yards, consists of about 160 acres of rocky upland rising to a maximum elevation of 163 ft. Most of the island's shoreline are mixed sand, gravel & cobble. A one-mile long breakwater is attached to the west end of the island with a shipping channel along its north side. There is a small, 35 acre, seasonal salt-marsh near the breakwater connection to the island. This salt-marsh is protected on the north by the breakwater and a sandy beach. Sand beaches and dunes have accumulated at several points along the breakwater. To the south the salt-marsh is exposed to San Francisco Bay. There are tidal flats to the north, east, and south of Brook's Island and the breakwater. Eelgrass beds are present in shallow water (<10 feet below MLLW) west and south of the breakwater and only exposed to oil at negative tide cycles. The adjacent Eelgrass beds may contract or expand annually.

Resources at Risk:

ESI and Habitat: 5 Mixed sand and gravel beaches

3B Scarps and steeps slopes in sand

6A Gravel Beach

List of Resources at Risk:

	Resource Name	Status	Presence	Sensitivity
Birds	great egret	FP	Year-round	Feb-Sep
Birds	great blue heron	FP	Year-round	Feb-Sep
Birds	Caspian tern	FP	Year-round	May-Jul
Fish	Pacific herring		Year-round	Nov-Apr
Fish	longfin smelt	ST	Year-round	Nov-May
Mammals	harbor seal	FP	Year-round	
<u>Plants</u>	eelgrass		Year-round	_

FT-Federally Threatened, FE-Federally Endangered, FP-Federally Protected, SE-State Endangered, ST-State Threatened, SP -State Protected, SR-State Rare, SSC-Species of Special Concern, BGEPA-Bald and Golden Eagle Protection Act, SSSP-State Special Status Species

List of Key Contacts:

Type	Name/Title	Organization	Phone		
С	/Coordinator	Native American Heritage Commission	(916) 373-3710		
С	/Coordinator	Northwest Information Center	(707) 588-8455		
Е	/Operations, 24-hr	Chevron Corporation, Long Wharf	(510) 242-4494		
Е	/Dispatch, 24-hr	East Bay Regional Park District	(510) 881-1833		
Е	/Shoreline Park Surpervisor	East Bay Regional Park District	(510) 881-1832		
Е	/Operations	Port of Richmond	(510) 215-4600		
0	/Dispatch/Watch Command	City of Richmond Police Department	(510) 233-1214		
0	/Dispatch, 24-hr	Contra Costa Water District	(925) 688-8374		

C - Cultural, Historic, Archaeological; E - Entry/Owner/Access; O - Other; S - Safety; T - Trustee; X - Exclusion or Security

Additional Site Summary Comments:

2-453-A

This site has heavy bird nesting activity which is concentrated on the western spit. No foot traffic is permitted on the Island except with biologist supervising. Even activity nearby can be destructive to nesting success. There are tidally influenced salt-marsh habitat at the northwest corner of the island and along north margin of the spit.

Hazard and Restrictions:

Shallow water, debris, and pilings may be present throughout area south and east of island and breakwater. No access shoreline without consultatation/notification of East Bay Regional Park District.

Site Strategies: Site Validation Level: |||

Strategy: 2-453.1 Objective: PRIMARY: Exclusion Booming on south side of spit: exclude oil from high marsh and break in spit

Strategy: On the south side of the Brooks Island spit (on west end), deploy 5000 ft of 9X9+ Hboom across the cove from the SSE spit, forming a chevron configuration to the SW corner of the main island to include Bird Rock. Boom should be anchored on shore, but foot traffic must be kept to absolute minimum to avoid disturbing ground nesting birds and marsh life. Apex of configuration should be directly into prevailing wind to reduce entrainment and overtopping. Place anchors at 500' intervals or as necessary.

Table of Response Resources

Equipment	Sub-Type	Size Unit	QTY Unit	Last Page Update
Boom	Harbor	9x9 inch	5000 feet	Strategy Updated: 2/27/2017
Anchor	Danforth	22 lb	12	Last Test: 2/27/2017
Vessel	Boom Boat		2	
Vessel	Skiff or Punt		1	
Staff	Staff to Deploy		7	

Strategy: 2-453.2 Objective: North shore exclusion for north-side threat to shoreline, jetty breech, marsh entry (Sante Fe Channel and Richmond Channel side & threat sources)

Strategy: On the north of the Brooks Island spit (on west end), deploy 3200 ft of swamp boom from the rocky point at northeast tip to west of the jetty breech. Probably only minimal mid-boom anchoring will be necessary. For the opening to the interior marsh, a small length of boom may be staked across the shallow entry in a chevron formation.

Table of Response Resources

Equipment	Sub-Type	Size Unit	QTY Unit	Last Page Update
Boom	Swamp	6x6 inch	3200 feet	Strategy Updated:
Anchor	Danforth	22 lb	8	Last Test:
Vessel	Boom Boat		1	
Vessel	Skiff or Punt		1	
Staff	Staff to Deploy		5	

Logistics:

Directions: Access by vessel only. Nearest launch at Richmond Marina. Brook's Island is managed by East Bay Regional Park District and all activity on or near the island must be coordinated with them.

Land Access: Access by vessel only with permission from East Bay Regional Park District (EBRPD).

On-Water Limitations: Very shallow water, Launch ramp at Richmond Marina.

Facilities, Staging Areas, Command Posts, Available Equipment: Large staging area available in Richmond Harbor or at the Richmond Marina. Possible field posts at any of the several marine terminals along Santa Fe Channel in Richmond Harbor.

Communications Problems: Cell reception very good.



2-454-A Site Summary - Richmond Inner Harbor/Hoffman Marsh

2-454-A

County: Contra Costa ACP Division/Segment: CC - Z - S018 CC - Z - S028

NOAA Chart: Entrance to San Francisco **Map Book:** AAA Richmond **Decimal Degrees:** 37.906068 -122.328611

Bay 18649

Site Description:

This site lies near the southern boundary of the city of Richmond and is bounded on the north by the residential/business area east of the Richmond Marina, on the east by Hwy 580 and on the south by Point Isabel. Hoffman Marsh and most of the land bayward is managed by East Bay Regional Park District (EBRPD). This shallow bay surrounded by salt-marshes is biologically rich and very vulnerable to oiling. Most of the salt-marshes are tidally influenced and support pickleweed and various salt-marsh vegetation. Hoffman Marsh is separated from the bay by an old railroad grade and is connected to the Bay by a narrow channel, lined with rip-rap, which opens to the Bay at Point Isabel. The Inner Harbor marshes are protected by approximately two miles of rip-rap shoreline, with two openings to the Richmond Inner Harbor, each about a 300 meters across. There are extensive intertidal mudflats and shallows both in front and behind the rip-rapped shoreline.

Resources at Risk:

ESI and Habitat: 10A Salt - and brackish-water marshes

8C Sheltered riprap

8B Sheltered solid man-made structures

List of Resources at Risk:

	Resource Name	Status	Presence	Sensitivity
Birds	California Ridgeway's rail	FE, SE	Year-round	Feb-Aug
Fish	longfin smelt	ST	Year-round	Nov-May
Fish	Pacific herring		Year-round	Nov-Apr
Mammals	salt-marsh harvest mouse	FE, SE	Year-round	
<u>Plants</u>	eelgrass		Year-round	

FT-Federally Threatened, FE-Federally Endangered, FP-Federally Protected, SE-State Endangered, ST-State Threatened, SP -State Protected, SR-State Rare, SSC-Species of Special Concern, BGEPA-Bald and Golden Eagle Protection Act, SSSP-State Special Status Species

List of Key Contacts:

Type	Name/Title	Organization	Phone
С	/Coordinator	Native American Heritage Commission	(916) 373-3710
С	/Coordinator	Northwest Information Center	(707) 588-8455
E	/Dispatch	California Department of Parks and Recreation	(916) 358-1300
Е	/Dispatch, 24-hr	East Bay Regional Park District	(510) 881-1833
Е	/Shoreline Parks Manager	East Bay Regional Park District	(510) 881-1832
Е	/Operations	Port of Richmond	(510) 215-4600
0	/Dispatch/Watch Command	City of Richmond Police Department	(510) 233-1214
Ο	/Dispatch, 24-hr	Contra Costa Water District	(925) 688-8374

C – Cultural, Historic, Archaeological; E – Entry/Owner/Access; O – Other; S – Safety; T – Trustee; X – Exclusion or Security

Additional Site Summary Comments:

Should oil enter the adjacent marsh, injury and death of vegetation and wildlife can be expected. Keep oil from entering the channels and embayments. Endangered species live in the salt-marshes year-round and may be injured by foot traffic. Oil is also a threat to the many birds which use the open water. Avoid tramping oil into marsh and sediments. Most of the property in under the juristiction of East Bay Regional Parks District (EBRPD). Consult with EBRPD personnel for access/entry into salt-marsh.

Hazard and Restrictions:

Navigational hazards include shallow water, a submerged pipeline and old pilings exist. The bottom sediment is soft mud.

Site Strategies: Site Validation Level: II

Strategy: 2-454.1 Objective: Exclude oil from marsh entry channels

Strategy: Exclude oil from two major enterances to the marshes and embayments:

- a) the southerly enterance is at Pt Isabel Regional Park (Central Avenue off of I-580) and includes two channel openings: first, a long narrow channel which leads about 2000 feet back to a marsh behind the railroad grade (Hoffman Marsh) and second, an opening to a large shallow embayment at the bayfront between the riprap shoreline (north of the channel to Hoffman Marsh) to a riprap breakwater about 100 yds offshore; (Use 1000 feet of 9X9+ exclusion boom from Pt Isabel to the breakwater tip in a shallow chevron formation, and back the harbor boom with 1100 ft of small boom; also, place a small chevron of boom backed with sorbent at the mouth of the long channel.)
- b) the northerly entrance is a wide gap in an east-west riprap levee at the north end of the embayment; (Exclude oil with 1100 ft 9X9+ Hboom in a long chevron formation.)
- c) there may also be small breeches in the riprap levees which are not show on maps or strategy diagrams. Deploy 400 ft Hboom in chevron formation at such openings (not shown on diagram).

Table of Response Resources

Equipment	Sub-Type	Size Unit	QTY Unit	Last Page Update
Boom	Harbor	9x9 inch	2500 feet	-
Boom	Swamp	6x6 inch	1100 feet	
Boom	Sorbent		200 feet	
Anchor	Danforth	22 lb	8	
Vessel	Boom Boat		1	
Vessel	Skiff or Punt		1	
Staff	Staff to Deploy		5	_

Strategy: 2-454.2 Objective: Protection for splash-over or porous breakwater

Strategy: Breakwater can be topped by waves at high tide. Strategy may require 3000 ft sorbent boom on either side to prevent seepage through or splash over the breakwater when large concentrations of oil are present.

Table of Response Resources

Equipment	Sub-Type	Size Unit	QTY Unit	Last Page Update
Boom	Sorbent		3000 feet	
Anchor	Stakes		16	
Staff	Staff to Deploy		4	

Strategy: 2-454.3 Objective: Protection booming

Strategy: If it appears that the initial response strategy will be unsuccessful, it is recommended that 5000 feet of 9X9+ Hboom be deployed along the outer edge of the mud flat outside the breakwater in the northeast corner of Richmond Inner Harbor. An example of this strategy is described in "Potential Oil-Spill Protection Strategies for San Francisco Bay, California" (Hayes and Montello, 1994)

Table of Response Resources

Equipment	Sub-Type	Size Unit	QTY Unit	Last Page Update
Boom	Harbor	9x9 inch	5000 feet	
Anchor	Danforth	22 lb	11	
Vessel	Boom Boat		2	
Vessel	Skiff or Punt		1	
Staff	Staff to Deploy		8	_

Logistics:

Directions: From Coast Guard Island, take Highway 80 north and exit at Central Avenue. Turn left and proceed to the rear of the Costco Warehouse. If necessary, small boats can be launched over the beach from Point Isabel, but the nearest marina with a launch ramp is Richmond Marina just to the north. Vehicles may also access the area through Point Isabel Regional Park Shoreline. Turn right on Rydin from Central Ave. Contact East Bay Regional Park District (EBRPD) For access through locked gate(s).

Land Access: Good vehicle access. Coordinate with EBRPD Personnel for access points.

On-Water Limitations: Very shallow water in Richmond Marina, and Berkeley Marina. Launch from either marina.

Facilities, Staging Areas, Command Posts, Available Equipment: Good staging and field post space at Richmond Marina and MSRC Docks. Limited staging and field post opportunities at Point Isabel Regional Shoreline.

Communications Problems: Good cell reception throughout.



2-455-X Site Summary - Santa Fe Channel/Harbor Channel

County: Contra Costa **ACP Division/Segment:** CC - Z - S014

NOAA Chart: S Francisco Bay-Angel I - P Map Book: AAA West Contra Decimal Degrees: 37.912796 -122.363308

S Pedro

Site Description:

The Santa Fe Channel/Harbor Channel make up the main shipping channel of Richmond Harbor. It lies south of Cutting Blvd and highway 580 between Point Richmond and the city of Richmond and Richmond Marina Bay. The shorelines are of man-made materials including rip-rap, pier pilings, and seawalls. There are small patches of mixed sand, gravel beaches and wetland vegetation. There are Eelgrass beds just outside the harbor mouth, these eelgrass beds conrtract and expand annually. Due to the sheltered channel, currents are generally weak, less than one knot and are generally sheltered from strong wind and seas. Spills are likely to come from local industry within the channel. Local industries within the channel communicate well and work together to mitigate any on-water threats.

Resources at Risk:

ESI and Habitat: 8B Sheltered solid man-made structures

8C Sheltered riprap

6B Riprap

List of Resources at Risk:

	Resource Name	Status	Presence	Sensitivity
Birds	western gull	FP	Year-round	
Fish	longfin smelt	ST	Year-round	Nov-Apr

FT-Federally Threatened, FE-Federally Endangered, FP-Federally Protected, SE-State Endangered, ST-State Threatened, SP -State Protected, SR-State Rare, SSC-Species of Special Concern, BGEPA-Bald and Golden Eagle Protection Act, SSSP-State Special Status Species

List of Key Contacts:

Туре	Name/Title	Organization	Phone
С	/Coordinator	Native American Heritage Commission	(916) 373-3710
С	/Coordinator	Northwest Information Center	(707) 588-8455
Е	/Dispatch, 24-hr	East Bay Regional Park District	(510) 881-1833
Е	/Shoreline Park Surpervisor	East Bay Regional Park District	(510) 881-1832
Е	/Operations	Port of Richmond	(510) 215-4600
Ο	/Dispatch/Watch Command	City of Richmond Police Department	(510) 233-1214
Ο	/24hr Emergency Pager	Contra Costa County Hazardous Materials	(925) 655-3232
Ο	/Dispatch, 24-hr	Contra Costa County Office of the Sheriff	(925) 468-4421
Ο	/Dispatch, 24-hr	Contra Costa Water District	(925) 688-8374

C - Cultural, Historic, Archaeological; E - Entry/Owner/Access; O - Other; S - Safety; T - Trustee; X - Exclusion or Security

Additional Site Summary Comments:

2-455-X

This is an industrial area with an elevated risk of spills. It is an excellent site to collect, contain, and recover oil. Oil that escapes this area will present a much greater threat to highly sensitive areas nearby. While plants and animals living on rip-rap, seawalls and pilings, in the water column, and birds resting on the water in Santa Fe Channel may be sensitive and vulnerable to oil, the total impact upon wildlife, and the cost of cleanup and restoration can be limited by the containment and recovery of oil within Harbor Channel.

Hazard and Restrictions:

This is an industrial area. Be aware of truck traffic on the roads and large shipping vessels in the channel. People working on the water, particularly those in small craft must be aware of busy shipping traffic and the potential for objects to fall from docks. Currents are light and the channel waters are generally deep.

Site Strategies: Site Validation Level: ||

Strategy: 2-455.1 Objective: Contain/collect oil within Channel and prevent oil from leaving the channel and threatening sensitive sites immediately outside of the channel. Divert oil to shore side skimming.

Strategy: Contain the Channel by closing the mouth with repeated boom layers and divert to shore side skimming (SSS). Deploy 2000 feet of 9X9+ Hboom from Sheridan Point Park to Potrero Point. Collect and recover oil at Potrero Point on the ebb tide. Deploy another 2,000 feet of 9X9+ Hboom parallel to and 2,000 feet north of the first. Collect and recover oil along the west side of the channel on the ebb tide. Deploy 1000 feet of boom in a north to south direction from the west side of the confluence of the Lauritzen Canal and the Santa Fe Channel to the opposite side of Santa Fe Channel. Collect oil in Lauritzen Canal on the flood tide. Oil could also be collected in the Parr-Rich Canal on the flood tide using a similar deployment, however, this site would require 2,000 feet of Hboom. The former dry docks immediately west of Potrero Point should be used to collect and recover oil. Collection can be enhanced by deploying a 600 foot length of boom from the southwest corner of a dry dock in a east to southeast direction and anchoring it there. At least two such collection systems should be set up. Sorbent boom should be available to back up and catch any oil that might escape the collection sites.

Table of Response Resources

Equipment	Sub-Type	Size Unit	QTY Unit	Last Page Update
Boom	Harbor	9x9 inch	6200 feet	-
Boom	Sorbent		500 feet	
Anchor	Danforth	22 lb	17	
Vessel	Boom Boat		3	
Vessel	Skiff or Punt		1	
Staff	Staff to Deploy		10	

Logistics:

Directions: Take highway 580 to Richmond. To reach the Richmond Marina Bay launch ramp, take the Harbor way exit. Turn south onto Harbor Way South. Turn left on Hall and proceed to the Richmond Marina. To reach the oil terminals on the west side of the Santa Fe Channel, take the Canal Blvd. Exit. Turn south onto Canal Blvd and proceed to the appropriate terminal.

Land Access: Good access for trucks and other heavy equipment along most shorelines.

On-Water Limitations: Good access throughout channel with boat launching at Richmond Marina Bay.

Facilities, Staging Areas, Command Posts, Available Equipment: Potential staging areas at most oil terminals along the channel, at MSRC at the end of Canal Blvd. and at Richmond Marina. Most oil terminals can set up small command posts.

Communications Problems: Good cell reception throughout.



2-480-A Site Summary - Albany Marsh

2-480-A

County: Alameda ACP Division/Segment: CC - Z - S029 AL - A - S001 AL - A - S002

NOAA Chart: 18649/18650 Entrance to Map Book: AAA West Contra Decimal Degrees: 37.893846 -122.31531

SF Bay

Site Description:

This site includes the embayment and tributary salt-marshes between Point Isabel peninsula and the Golden Gate Fields Peninsula. Both peninsulas are primarily fill and rip-rapped along most of their perimeter. The two peninsulas roughly form a rectangle with the back salt-marsh making the shore end. The back-bay is pickleweed salt-marsh fronted with a sheltered tidal flat extending and very gradually deepening bayward and around the south side toward the mouth. Over half the bay is exposed tidal flat at low tides. There is little to no wave action at the salt-marsh margin and very little past the mouth. The extensive tidal flats are used by shorebirds for foraging and by water birds for shelter. Most of this site is managed by East Bay Regional Park District (EBRPD).

Resources at Risk:

ESI and Habitat: 9A Sheltered tidal flats

6B Riprap

9B Vegetated low banks

List of Resources at Risk:

	Resource Name	Status	Presence	Sensitivity
Birds	California Ridgeway's rail	FE, SE	Year-round	Feb-Aug
Birds	Alameda song sparrow	SSC	Year-round	
Birds	migratory waterfowl	FP	Apr - Sep	
Fish	longfin smelt	ST	Year-round	Nov-May
Mammals	salt-marsh harvest mouse	FE, SE	Year-round	
Plants	California seablite	FE, SSSP	Year-round	Jul-Oct

FT-Federally Threatened, FE-Federally Endangered, FP-Federally Protected, SE-State Endangered, ST-State Threatened, SP -State Protected, SR-State Rare, SSC-Species of Special Concern, BGEPA-Bald and Golden Eagle Protection Act, SSSP-State Special Status Species

List of Key Contacts:

Туре	Name/Title	Organization	Phone
С	/Coordinator	Native American Heritage Commission	(916) 373-3710
С	/Coordinator	Northwest Information Center	(707) 588-8455
Ε	/Dispatch	California Department of Parks and Recreation	(916) 358-1300
Е	/Dispatch, 24-hr	East Bay Regional Park District	(510) 881-1833
Е	/Shoreline Park Surpervisor	East Bay Regional Park District	(510) 881-1832
Ο	/Dispatch, 24-hr	Alameda County Sheriffs Department	(510) 667-7721
Ο	/Dispatch, 24-hr	Contra Costa County Office of the Sheriff	(925) 468-4421
0	/Dispatch, 24-hr	Contra Costa Water District	(925) 688-8374

C – Cultural, Historic, Archaeological; E – Entry/Owner/Access; O – Other; S – Safety; T – Trustee; X – Exclusion or Security

Additional Site Summary Comments:

The concern here is the back bay which has extensive shallow mudflats and pickleweed salt-marshes which support listed species. The habitat is very sensitive and almost impossible to cleanup. Keep oil from entering the mouth of the bay and/or to divert it to shore near the mouth for collection. Please stay out of the salt-marsh and mudflats and avoid trampling vegetation or oil into sediments.

Hazard and Restrictions:

The water is reasonably deep at the mouth, but becomes progressively shallower as you proceed inward to shore. Beware of possible submerged obstructions.

Site Strategies: Site Validation Level: |||

Strategy: 2-480.1 Objective: Exclude oil from embayment on west or northwesterly winds.

Strategy: Deploy boom from the Golden Gates Fields Peninsula to Pt. Isabel: 1500' 9X9+ Hboom. Leave loose boom at each shoreline anchorage to maintain boom seal when tide is low. In most conditions a second layer of boom will be required to intercept and exclude oil washed over the first layer by wave actions (see 2-480.3). If potential for collection exists, establish collection pocket on Pt. Isabel, with shallow water skimmer and vac truck: double line the collection pocket: advise Incident Command:

Table of Response Resources

Equipment	Sub-Type	Size Unit	QTY Unit
Boom	Harbor	9x9 inch	1500 feet
Boom	Sorbent		100 feet
Anchor	Danforth	22 lb	8
Vessel	Boom Boat		1
Vessel	Skiff or Punt		1
Staff	Staff to Deploy		5

Last Page Update
Strategy Updated: 2/19/2015
Last Test: 2/19/2015

Strategy: 2-480.2 Objective: Exclude oil from embayment on southwesterly winds.

Strategy: Deploy boom from the Golden Gate Fields Peninsula to Pt. Isabel: 1700' 9X9+ Hboom. In most conditions a second layer of boom will be required to exclude oil washed over the first layer by wave actions (see 2-480.3). If signicant oil possible: establish collection pocket on Golden Gate Fields Peninsula and deploy shallow water skimmer and vac truck: double line the collection pocket.

Table of Response Resources

Table of Response Re	coodicco		
Equipment	Sub-Type	Size Unit	QTY Unit
Boom	Harbor	9x9 inch	1700 feet
Boom	Sorbent		100 feet
Anchor	Danforth	22 lb	9
Vessel	Boom Boat		1
Vessel	Skiff or Punt		1
skimmer	shoreside		1
Staff	Staff to Deploy		8

Last Page Update

Strategy: 2-480.3 Objective: Backup initial exclusion strategy when strong winds or wave conditions are likely to move oil past initial exclusion deployment.

Strategy: Repeat the deployment with a second deployment (1,500 ft for 2-456.1 or 1,700 ft for 2-456.2) of swamp boom. Front the deployment with sorbent (1500-1700' sorbent).

Table of Response Resources

Equipment	Sub-Type	Size Unit	QTY Unit	Last Page Update
Boom	Swamp	6x6 inch	3200 feet	
Boom	Sorbent		1700 feet	
Anchor	Danforth	22 lb	12	
Vessel	Boom Boat		2	
Vessel	Skiff or Punt		1	
Staff	Staff to Deploy		5	

Strategy: 2-480.4 **Objective:** Skimming when skimmable thicknesses of oil are present.

Strategy: A skimming pocket will be necessary to keep oil from getting behind exclusion and to ensure that collection oil is focused to skimmer. Back the skimming pocket with sorbents (or Oil Snare if oil is group 4 or 5). Shallow water skimming head will be needed. Whether skimming with 2-456.1 or 2-456.2 exclusion, in both situations the backup exclusion is advisable (2-456.3).

Table of Response Resources

Equipment	Sub-Type	Size Unit	QTY Unit	Last Page Update
Boom	Swamp	6x6 inch	200 feet	
Boom	Sorbent		200 feet	
Anchor	Danforth	22 lb	3	
Vessel	Skiff or Punt		1	
skimmer	shoreside		1	
Staff	Staff to Deploy		4	

Logistics:

Directions: There is access to this area from Pt. Isabel Regional Park: From I-80 or I-580 just south of Richmond, exit on Central Ave and drive bayward to Pt. Isabel. (There is also access on the south shore though Golden Gate Fields at Buchannon St exit) By water, the inlet is 2 miles north of Berkeley Marina or Richmond Marina about a mile north of Pt. Isabel.

Land Access: Access good all types except on marsh margin. Coordinate with EBRPD Personnel for access.

On-Water Limitations: Very shallow particularly toward back. Beware, obstructions, Launching, gas, and moorage at Richmond Marina and Berkeley Marina.

Facilities, Staging Areas, Command Posts, Available Equipment: Full facilities and staging both Richmond and Berkeley. Boom can be delivered to shoreline for deployment at Point Isabel or south side point.

Communications Problems: Cell reception good throughout the area.



2-490-B Site Summary - Berkeley Eelgrass Beds and Cove

County: Alameda **ACP Division/Segment:** AL - A - S015 AL - A - S023

NOAA Chart: Entrance to San Francisco **Map Book:** AAA Oakland **Decimal Degrees:** 37.851099 -122.308756

Bay 18649

Site Description:

The eelgrass beds are centered on the shallow bar just north of the Emeryville channel (west and north of channel marker Green "3") and extends from the channel, north about half way to the Berkeley pier. This eelgrass bed, like all eelgrass beds can vary in distribution, density, and height from year to year. Because the most of the bed is deeper than 8 feet (MLLW), it is rarely exposed to oil, only when tides are so low (<-0.5) that the eelgrass fronds are exposed on the surface (hence the sliding sensitivity).

Resources at Risk:

ESI and Habitat: 6B Riprap

8B Sheltered solid man-made structures

8D Sheltered rocky rubble shores

List of Resources at Risk:

	Resource Name	Status	Presence	Sensitivity
Birds	California black rail	FP, ST	Year-round	Mar-Aug
Birds	Alameda song sparrow	SSC	Year-round	
Fish	Pacific herring		Year-round	Nov-Apr
Fish	longfin smelt	ST	Year-round	Nov-May
Plants	eelgrass		Year-round	
Plants	California seablite	FE, SSSP	Year-round	Jul-Oct

FT-Federally Threatened, FE-Federally Endangered, FP-Federally Protected, SE-State Endangered, ST-State Threatened, SP -State Protected, SR-State Rare, SSC-Species of Special Concern, BGEPA-Bald and Golden Eagle Protection Act, SSSP-State Special Status Species

List of Key Contacts:

Туре	Name/Title	Organization	Phone
С	/Coordinator	Native American Heritage Commission	(916) 373-3710
С	/Coordinator	Northwest Information Center	(707) 588-8455
Е	/Dispatch	California Department of Parks and Recreation	(916) 358-1300
Е	/Marina Manager	City of Berkeley, Parks, Recreation and Waterfront	(510) 981-6740
E	/Dispatch, 24-hr	East Bay Regional Park District	(510) 881-1833
Е	/Shoreline Park Surpervisor	East Bay Regional Park District	(510) 881-1832
Ο	/Dispatch, 24-hr	Alameda County Sheriffs Department	(510) 667-7721
Т	/Agency Representative	California Department of Fish and Wildlife	(707) 644-2812
T	/Agency Representative	NOAA National Marine Fisheries Service	(562) 980-3232

C – Cultural, Historic, Archaeological; E – Entry/Owner/Access; O – Other; S – Safety; T – Trustee; X – Exclusion or Security

Additional Site Summary Comments:

2-490-B

When eelgrass is exposed (at low tides), oil quickly attaches and clings to eelgrass fronds. Once eelgrass gets fouled with oil, oil becomes a subsurface threat to fish and other organisms which thrive in this habitat.

Hazard and Restrictions:

Navigational hazards include shallow water, a submerged pipeline and debris.

Site Strategies:

Site Validation Level: II

Strategy: 2-490.1 Objective: Assess need for protective booming: Eelgrass is only vulnerable at very low tides when eelgrass tops are exposed to floating oil.

Strategy: Biological staff must assess this site to determine if eelgrass is at risk. Because this bed is fairly deep, eelgrass tops are rarely, if ever, exposed to floating oil, and then only at very low (minus) tides. Oil readily sticks to floating eelgrass tops, and once eelgrass gets fouled with oil, oil becomes a subsurface threat to fish and other organisms which thrive in this cover. Scientific staff must review tidal information to see if minus tides less than -0.5 may result in eelgrass exposure, and must conduct on-site evaluation as necessary. Any booming recommendations should be expedited though ICS to operations.

Table of Response Resources

Equipment	Sub-Type	Size	Unit	QTY Unit	Last Page Update
Personnel	OSPR Staff ES			1	

Strategy: 2-490.2 Objective: Exclusion/deflective booming when oil coming from the west

Strategy: When oil is approaching from the westerly direction, attempt to deflect it away from the eelgrass bed. Deploy deflection Hboom by cascading several 600 foot sections of harbor boom between the Emeryville Marina to about half way to the Berkeley pier. Overlap each section of boom. Oil will probably be wind driven. Set each section of boom at a shallow angle to the wind. Set each section as straight and taunt as possible so that oil does not collect anywhere on the boom, but moves continuously along the boom until it falls off the end and is caught by the next section of boom.

Table of Response Resources

Equipment	Sub-Type	Size Unit	QTY Unit	Last Page Update
Boom	Harbor	9x9 inch	6000 feet	
Boom	Sorbent		2000 feet	
Anchor	Danforth	22 lb	19	
Vessel	Boom Boat		3	
Vessel	Skiff or Punt		1	
Staff	Staff to Deploy		11	

Strategy: 2-490.3 Objective: Exclusion/deflective/protective booming for oil from the west low wind conditions

Strategy: When winds are low, oil will tend to move north-south and can be kept away from the Berkeley flats, particularly in fall months when waterfowl concentrations are high. Deploy deflection boom by cascading several 600 foot sections of harbor boom between the Berkeley pier to about half way to the Emeryville Marina to link-up with southerly deployment (2-490.2). Overlap each section of boom. Set each section of boom at a shallow angle to the windward. Set each section as straight and tight as possible so that oil does not collect anywhere on the boom (scallops), but moves continuously along the boom until it falls off the end and is caught by the next section of boom (cascading configuration).

Table of Response Resources

Equipment	Sub-Type	Size Unit	QTY Unit	Last Page Update
Boom	Harbor	9x9 inch	5000 feet	
Anchor	Danforth	22 lb	14	
Vessel	Boom Boat		2	
Vessel	Skiff or Punt		1	
Staff	Staff to Deploy		8	

Logistics:

Directions: From Coast Guard Island take Hwy 880 north to Hwy 80 north. Exit at Powell Avenue and proceed west. Make a right on Frontage Road and proceed north to the Berkeley Yacht Harbor.

Land Access: Access to shoreline has hazards such as I 80 Hwy.

On-Water Limitations: Waters access from either Berkeley or Emeryville Marinas.

Facilities, Staging Areas, Command Posts, Available Equipment: Both Berkeley and Emeryville Marinas have excellent services and facilities for staging. Emeryville may have slightly better opportunities for security.

Communications Problems: Good cell reception throughout area.



2-495-A Site Summary - Emeryville Lagoon/Mudflats

Emeryville Lagoon/Mudflats 2-495-A

County: Alameda **ACP Division/Segment:** AL - A - S024 AL - A - S027

NOAA Chart: 18649/18650 Entrance to **Map Book:** AAA West Contra **Decimal Degrees:** 37.831131 -122.306475

SFBay

Site Description:

The site is the embayment just north of the Oakland Bay Bridge Toll plaza and includes the salt-marsh east from the radio towers (south) to the opposite breakwater tip (north) at Emeryville. This west facing bay transitions from open water to shallows and mudflats to a southerly and easterly pickleweed salt-marsh perimeter. The northerly margin is rip-rapped. At the easterly tip of the lagoon a tidal channel drains from the adjacent urban area east of I-80 and at the southeast corner is another channel which drains from the vicinity of the Oakland Sanitary Treatment Plant. There are sensitive eelgrass beds within this site. Eelgrass beds expand and contract annually, they thrive in shallow waters (< 10.0 ft). Eelgrass remains at risk only when at (< -0.5 ft) tides.

Resources at Risk:

ESI and Habitat: 6B Riprap

9B Vegetated low banks

7 Exposed tidal flat

List of Resources at Risk:

	Resource Name	Status	Presence	Sensitivity
Birds	California Ridgeway's rail	FE, SE	Year-round	Feb-Aug
Birds	California black rail	FP, ST	Year-round	Mar-Aug
Birds	Alameda song sparrow	SSC	Year-round	
Birds	common yellowthroat	FP, SSC	Year-round	Jun-Aug
Fish	longfin smelt	ST	Year-round	Nov-May
Mammals	salt-marsh harvest mouse	FE, SE	Year-round	
Plants	California seablite	FE, SSSP	Year-round	Jul-Oct

FT-Federally Threatened, FE-Federally Endangered, FP-Federally Protected, SE-State Endangered, ST-State Threatened, SP -State Protected, SR-State Rare, SSC-Species of Special Concern, BGEPA-Bald and Golden Eagle Protection Act, SSSP-State Special Status Species

List of Key Contacts:

Туре	Name/Title	Organization	Phone
С	/Coordinator	Native American Heritage Commission	(916) 373-3710
С	/Coordinator	Northwest Information Center	(707) 588-8455
Е	/Dispatch, 24-hr	East Bay Regional Park District	(510) 881-1833
Е	/Shoreline Park Surpervisor	East Bay Regional Park District	(510) 881-1832
0	/Dispatch, 24-hr	Alameda County Sheriffs Department	(510) 667-7721
0	/Operations	California Department of Water Resources	(916) 574-2714
Т	/Agency Representative	NOAA National Marine Fisheries Service	(562) 980-3232

C – Cultural, Historic, Archaeological; E – Entry/Owner/Access; O – Other; S – Safety; T – Trustee; X – Exclusion or Security

Additional Site Summary Comments:

The prime concern is to exclude oil from entering this bay and impacting birds and marsh perimeter. Cleanup of the salt-marsh habitat would be extremely difficult if not possible, and natural resource injuries would be significant. Responders should stay out of marshes and mudflats unless specifically directed and activity should be confined to the mouth of the lagoon.

Hazard and Restrictions:

Very shallow water at the southern and eastern margins. Possible submerged obstructions inside the bay mid to east end. Air traffic beware of radio towers.

Site Strategies:

Site Validation Level: ||

Strategy: 2-495.1 Objective: Exclude/Deflect oil past the site and exclude it from entering lagoon by winds, waves and very light tidal current

Strategy: Deploy a continuous line of harbor boom (3600' 9X9+ Hboom) across the bay from the radio towers north to the Emeryville riprap. A collection may be successful at the Emeryville shore about 200 ft inland from mouth. If oil collects in skimable quantities (contact IC).

Table of Response Resources

Equipment	Sub-Type	Size Unit	QTY Unit	Last Page Update
Boom	Harbor	9x9 inch	3600 feet	
Anchor	Danforth	22 lb	8	
Vessel	Boom Boat		2	
Vessel	Skiff or Punt		1	
Staff	Staff to Deploy		8	

Strategy: 2-495.2 Objective: Exclude/Deflect oil when there are aggressive waves.

Strategy: Set cascading boom across the mouth according to the prevailing winds (diagram shows deployment for typical NW winds - adjust if other wind/wave conditions prevail). Deploy 4500' 9X9+ Hboom in 600-1200' lengths at an angle to the prevailing winds and waves. Divert oil to sandy beach west of radio towers on W to NW winds, or to Emeryville spit on S to SW winds, for shore recovery with shore-based skimmers. Link boom ends with sorbent to insure against oil eddying around boom. If oil is threatening to overwhelm the strategy, execute strategy .1 as a backup.

Table of Response Resources

Equipment	Sub-Type	Size Unit	QTY Unit	Last Page Update
Boom	Harbor	9x9 inch	4500 feet	
Boom	Sorbent		2000 feet	
Anchor	Danforth	22 lb	18	
Vessel	Boom Boat		2	
Vessel	Skiff or Punt		1	
skimmer	shoreside		1	
Staff	Staff to Deploy		10	

Strategy: 2-495.3 Objective: Collection at shoreline favored by prevailing currents

Strategy: Collection sites are available at either north shore (Emeryville) or south shore (radio towers). Best location on Emeryville shore is inside mouth about 80 yards. Best location near radio towers in on sand spit (this area may become mudflat at some low tides) and may require site modification. Small amount of light boom and sorbents will be necessary to construct skimming pocket. Shoreside skimming system (SSS) for collectable oil quantities, else use pompoms or other sorbents.

Table of Response Resources

Equipment	Sub-Type	Size Unit	QTY Unit	Last Page Update
Boom	Swamp	6x6 inch	100 feet	
Boom	Pom-pom		50 feet	
Boom	Sorbent		200 feet	
Anchor	Danforth	22 lb	4	
Vessel	shoreside		1	
Staff	Staff to Deploy		2	

Logistics:

Directions: The site is the embayment just north of the Oakland Bay Bridge Toll plaza. The South side is accessible from the I-80 exist just before the toll plaza. Powell Street (exist from I-80 at Emeryville) borders the north margin. By boat, the nearest launch facility is at the Emeryville Marina at the end of Powell Street.

Land Access: All vehicles, all seasons on north and south access.

On-Water Limitations: Very shallow on south half occasional obstruction through out. The nearest lunch, gas, moorage and service is located at the Emeryville Marina on the north side of Emeryville Spit.

Facilities, Staging Areas, Command Posts, Available Equipment: Staging available at Emeryville Marina. Good service availability and security capability. Boom could be deployed directly from land to water from this local. Emeryville PD and Fire are nearby. Berkeley Marina is 3 miles to the north and provides similar capabilities.

Communications Problems: Good cell reception throughout area.



2-415-A Site Summary - Horseshoe Bay

County: Marin **ACP Division/Segment:** MR - P - S002

NOAA Chart: 18649 Entrance to SF Bay Map Book: Marin County, S Decimal Degrees: 37.832729 -122.475992

Site Description:

Horseshoe Bay, a south facing cove, is located between Point Cavallo on the east and Lime Point on the west. A 750 ft long rip-rapped jetty extends from Point Cavallo to the west. A second 300 ft long rip-rapped jetty is located on the west side of Horseshoe Bay where the USCG Golden Gate station is located. A 200 ft long medium-grain sand/gravel/cobble beach lies along the northern shoreline of the cove. Horsehoe Bay encompasses 16.6 acres, with water depths ranging from 6 to 12ft below MLLW level. Eelgrasss beds thrive in the shallow water and provides excellent spawning habitat for Pacific Herring. A large 350' fishing pier lies at the southwestern edge of the site. The Presidio Yacht Club occupies the eastern portion of the bay. Serval live-aboard residents occupy the east and southerly docks of Horseshoe Bay.

Resources at Risk:

ESI and Habitat: 6B Riprap

8B Sheltered solid man-made structures

5 Mixed sand and gravel beaches

List of Resources at Risk:

	Resource Name	Status	Presence	Sensitivity
Birds	western grebe	FP	Year-round	Apr - Jun
Birds	pelagic cormorant	FP	Year-round	May - Jun
Fish	Pacific herring		Year-round	Nov - Apr
Fish	longfin smelt	ST	Year-round	Nov - May
Insects	Mission blue butterfly	FE	Year-round	Mar-Jul
Mammals	harbor seal	FP	Year-round	Mar - Jun
Mammals	California sea lion	FP	Year-round	Mar -Aug
Plants	eelgrass		Year-round	

FT-Federally Threatened, FE-Federally Endangered, FP-Federally Protected, SE-State Endangered, ST-State Threatened, SP -State Protected, SR-State Rare, SSC-Species of Special Concern, BGEPA-Bald and Golden Eagle Protection Act, SSSP-State Special Status Species

List of Key Contacts:

Туре	Name/Title	Organization	Phone
С	/Coordinator	Native American Heritage Commission	(916) 373-3710
С	/Coordinator	Northwest Information Center	(707) 588-8455
0	/Emergency Service Coordinator	Marin County Office of Emergency Services	(415) 250-0267
0	/Dispatch, 24-hr	Marin County Sheriff's Department	(415) 479-2311
Ο	/Office	Presidio Yacht Club	(415) 332-2319
0	/Operations Center	US Coast Guard, Golden Gate Lifeboat Station	(415) 331-8247
Т	/Agency Representative	US National Park Service, Golden Gate	(415) 561-4731
Τ	/Dispatch, 24-hr	US National Park Service, Golden Gate NRA	(415) 561-5505

C – Cultural, Historic, Archaeological; E – Entry/Owner/Access; O – Other; S – Safety; T – Trustee; X – Exclusion or Security

Additional Site Summary Comments:

Eelgrass beds have been shown to occur along the northern and eastern shoreline of Horseshoe Bay and are most vulnerable at low tide (-1ft).

2-415-A

Concerns and Advice to Responders:

Eelgrass located in the northern and eastern portions of the site are the main concerns. Pinnipeds use the sand/gravel beach at low tides. Avoid boat operations in these areas.

Hazard and Restrictions:

Be aware of swift currents that exist outside the cove.

Site Strategies:

Site Validation Level: II

Strategy: 2-415.1 Objective: Deflection/collection. Prevent oil from impacting eelgrass beds, divert towards boat ramp.

Strategy: Deploy 1000' of 9x9+ Hboom from the end of the East Jetty in an inverted chevron to the Boat Ramp. Establish collection pocket at Boat Ramp, if recoverable oil anticipated. Position a vac truck near Boat Ramp to collect any product accumulated.

Table of Response Resources

Equipment	Sub-Type	Size Unit	QTY Unit	Last Page Update
Boom	Harbor	9x9 inch	1000 feet	
Anchor	Danforth	22 lb	3 feet	
Vessel	Boom Boat		1	
Vessel	Skiff or Punt		1	
Vac truck			1	
Staff	Staff to Deploy		6	

Strategy: 2-415.2 Objective: Backup strategy to prevent escaped oil from impacting eelgrass beds. **Strategy:** Deploy 650ft of 9x9+ Hboom from the end of the East Jetty across the cove to the north shore, 400ft east of the Boat Ramp. Front line the Hboom with 650ft sorbent boom.

Table of Response Resources

Equipment	Sub-Type	Size Unit	QTY Unit	Last Page Update
Boom	Harbor	9x9 inch	650 feet	
Boom	Sorbent		650 feet	
Anchor	Danforth	22 lb	4	
Vessel	Skiff or Punt		1	
Staff	Staff to Deploy		2	

Logistics:

Directions: From Highway 101 (North of Golden Gate Bridge), exit Sausalito turn right towards the NE along Sausalito Lateral Rd/Alexander Ave. Proceed towards Ft. Baker on East Rd. to waterfront. Horseshoe Bay, a south facing cove, is located between Point Cavallo on the east and Lime Point on the west. A 750 ft long rubble-mound breakwater extends from Point Cavallo to the west. A second 300ft long rubble mound breakwater is located on the west side of Horseshoe Bay where the USCG station is located. A 200 ft long sand/gravel/cobble beach lies along the North shoreline of the bay.

Land Access: Site accessible via land and water.

On-Water Limitations: Launch of small boats available on-site.

Facilities, Staging Areas, Command Posts, Available Equipment: Large parking area on-site that could be used to stage equipment.

Communications Problems: Good cell reception in vicinity.



A summary of the response resources is listed by site and sub-strategy next.	

9817.4 Response Summary Tables

ite Site	. Name	-			
ub- PREVENT		CONDITION FOR DEPLOYMENT	1		
trategy	Equipment	Sub-Type	Size/Unit	QTY/Unit	
2-400 San			Size/Onit	QTI/OIII	
		ont Collection/Protection cover oil at seawalls where there is sho	valina assass. Daflast ail ta avaa	abaua auuaut ia alaaat ta ua	inimira tha diatana
	s, especially on the ebb		refine access. Deflect off to area	s where current is slowest to m	inimize the distance
	skimmer	self propelled		1	
	Staff	Staff to Deploy	10		
	Boom	Harbor	9x9 inch	6000 feet	
	Boom	Sorbent		500 feet	
	Anchor	Danforth	22 lb	30	
	Vessel	Boom Boat		2	
	Vessel	Skiff or Punt		2	
2-401 Pier	· 3 9				
1 - Exclude oil b	y booming from enterin	ng breakwater. Cascade boom or staff to	permit Ferry traffic.		
	Boom	Harbor	9x9 inch	1600 feet	
	Anchor	Danforth	22 lb	8	
	Staff	Staff to Deploy		5	
	Vessel	Boom Boat		1	
	Staff	Staff to Tend		2	
	Vessel	Skiff or Punt		1	
	Boom	Sorbent		700 feet	
2 - Sorbent Prot	ection - complete the s	orbent barrier in the interior of the mai	ina breakwater to intercept seep	page past booms or through bre	akwater.
	Staff	Staff to Deploy		2	
	Boom	Sorbent		1400 feet	
	Anchor	Danforth		5	
	Vessel	Skiff or Punt		1	
3 - Skimming co	llectable oil with one Se	elf Propelled Skimmer or one Shoreside	Skimmer		
	skimmer	shoreside		1	
	skimmer	self propelled		1	
	Staff	Staff to Deploy		3	
	•	litions: When wave reflection will not li	kely keep oil off shoreline, prote	ect the sensitive rocky intertidal	zone on the south
	Staff	Staff to Deploy		5	
	Vessel	Skiff or Punt		1	
	Boom	Harbor	9x9 inch	800 feet	
	Anchor	Danforth	40 lb	7	
	Vessel	Boom Boat		1	
	ooming in unusual cond ion is unlikely to keep o	itions: When wave reflection will not lil il off the shoreline	kely keep oil off shoreline, deflec	t oil away from and around we	st end of island whe
	Staff	Staff to Deploy		6	
	Vessel	Boom Boat		2	
	Boom	Harbor	9x9 inch	2100 feet	

trategy	Equipment	Sub-Type	Size/Unit	QTY/Unit	
2-403	Crissy Field Tidal Marsh		5.25/ 5	3/ 3	
	ry: Exclude oil from entering th				
1 - Pillilai			C.C :	200 5+	
	Boom	Harbor Staffin Banks	6x6 inch	300 feet	
	Staff	Staff to Deploy		2	
	Vessel	Skiff or Punt	22.11	1	
	Anchor	Danforth	22 lb	3	
2 - Back-u	ıp: exclude / collect: capture of	oil which excapes past primary protecti	ion		
	Vac truck			1	
	Staff	Staff to Deploy		2	
	Boom	Swamp Boom	6x6 inch	400 feet	
	Boom	Sorbent		300 feet	
	Anchor	Danforth	22 lb	3	
3 - Exclud	le by berming with onsite subst	rate			
	Skiploader			1	
	culvert			1	
	Staff	Staff to Deploy		3	
2-415	Horseshoe Bay				
		m impacting eelgrass beds, divert towar	ds hoat ramn		
- Delieti				1000 foct	
	Boom	Harbor	9x9 inch	1000 feet	
	Vessel	Skiff or Punt		1	
	Vac truck			1	
	Staff	Staff to Deploy		6	
	Vessel	Boom Boat		1	
	Anchor	Danforth	22 lb	3 feet	
2 - Backur	p strategy to prevent escaped o	oil from impacting eelgrass beds.			
	Vessel	Skiff or Punt		1	
	Staff	Staff to Deploy		2	
	Anchor	Danforth	22 lb	4	
	Boom	Sorbent		650 feet	
	Boom	Harbor	9x9 inch	650 feet	
2-420	Richardson Bay Marshe				
1 - Primar	ry: Exclude oil at bay mouth by	booming Sausalito main channel and Til	buron minor flood channels. Th	is is main part (part 1) of a total exclus	sion at the ba
mouth	which would include Part 2: 2				
	Staff	Staff to Deploy		6	
	Boom	Harbor	9x9 inch	2700 feet	
	Boom	Sorbent		300 feet	
	Anchor	Danforth	22 lb	15	
	Vessel	Boom Boat		1	
	Vessel	Skiff or Punt		1	
	dary exclusion; Part 2 - comple ategy 2-420.1	te exclusion across the low current porti	ion of the bay. This is added-or	to previous or concurrent execution	of Part 1
	Vessel	Skiff or Punt		1	
	Staff	Staff to Deploy		6	
		Danforth	22 lb	8	
	Anchor	Dalliolui			
	Anchor	Harbor	9x9 inch	3300 feet	
	Boom	Harbor		200 f+	
	Boom Boom	Sorbent		300 feet	
	Boom Boom Vessel	Sorbent Boom Boat		300 feet 1	
3 - Exclud	Boom Boom Vessel le/collect oil that has entered R	Sorbent Boom Boat tichardson Bay		1	
3 - Exclud	Boom Boom Vessel	Sorbent Boom Boat	6x6 inch	1 3300 feet	
3 - Exclud	Boom Boom Vessel le/collect oil that has entered R	Sorbent Boom Boat tichardson Bay	6x6 inch	1	
3 - Exclud	Boom Boom Vessel le/collect oil that has entered R	Sorbent Boom Boat tichardson Bay Swamp Boom	6x6 inch	1 3300 feet	
3 - Exclud	Boom Boom Vessel le/collect oil that has entered R Boom Boom	Sorbent Boom Boat tichardson Bay Swamp Boom Oil Snare (pom-pom)	6x6 inch 22 lb	3300 feet 600 feet	
3 - Exclud	Boom Boom Vessel le/collect oil that has entered R Boom Boom Boom	Sorbent Boom Boat tichardson Bay Swamp Boom Oil Snare (pom-pom) Sorbent		3300 feet 600 feet 600 feet	
3 - Exclud	Boom Boom Vessel le/collect oil that has entered R Boom Boom Boom Anchor	Sorbent Boom Boat Richardson Bay Swamp Boom Oil Snare (pom-pom) Sorbent Danforth		3300 feet 600 feet 600 feet 12	
.3 - Exclud	Boom Boom Vessel le/collect oil that has entered R Boom Boom Boom Anchor Vessel	Sorbent Boom Boat tichardson Bay Swamp Boom Oil Snare (pom-pom) Sorbent Danforth Boom Boat		1 3300 feet 600 feet 600 feet 12 2	

Site

Site Name

Sub- PREV	ENTION OBJECTIVE OR	CONDITION FOR DEPLOYMENT			
trategy	Equipment	Sub-Type	Size/Unit	QTY/Unit	
121			Size/Offit	Q11/OIIIL	
	Paradise Cove & Tiburo	on Peninsula n during ebb and away from shores durir	ag flood		
.1 - Al Parau					
	Anchor	Danforth	40 lb	16	
	Staff	Staff to Deploy		8	
	Vessel	Boom Boat		2	
	Boom	Swamp	6x6 inch	4500 feet	
	Boom	Harbor	9x9 inch	2000 feet	
	Vessel	Skiff or Punt		1	
2 - At Bluff I	Point, deflect oil to natural c	ollection sites			
	Boom	Harbor	9x9 inch	1200 feet	
	Boom	Oil Snare (pom-pom)		600 feet	
	Anchor	Danforth	40 lb	7	
	Vessel	Boom Boat		1	
	Vessel	Skiff or Punt			
2-422	Keil Cove			·	
	on booming for eelgrass and	coarse sand beach.			
	Boom	Swamp	6x6 inch	2400 feet	
	Anchor	Danforth	22 lb	7	
	Vessel	Boom Boat	22 10	1	
	Vessel	Skiff or Punt		1	
	Staff	Staff to Deploy		6	
2 422		Staff to Deploy		0	
	Angel Island				
1 - Objective	e: Collection: natural collecti	ion at Blunt Pt & Quarry Pt.			
	Vessel	Boom Boat		1	
	Vessel	Skiff or Punt		1	
	Anchor	Danforth	22 lb	20	
	Boom	Swamp	6x6 inch	1200 feet	
	Boom	Harbor	9x9 inch	2600 feet	
	Staff	Staff to Deploy		8	
2-424	Paradise Cay Eelgrass				
	Assess vulnerability of eelgi	rass to oil			
	Personnel	OSPR Staff ES		1	
.2 - Exclusion		area immediately south of Paradise Cay			
	Anchor	Danforth	22 lb	 15	
	Staff	Staff to Deploy	10	4	
	Vessel	Boom Boat		1	
	Boom	Harbor	9x9 inch	5100 feet	
	Vessel	Skiff or Punt	JAJ IIICII	1	
3 - Evoludo	vessei oil from entering Paradise Ca			1	
Exclude (-1			
	Staff	Staff to Deploy		2	
	Vessel	Skiff or Punt		1	
	Anchor	Danforth	22 lb	6	
	Anchor	Harber	OvO in ab	COO foot	

Harbor

Boom

9x9 inch

500 feet

	Site Name				
ub- PREVI trategy	ENTION OBJECTIVE OR CO	NDITION FOR DEPLOYMENT			
	Equipment	Sub-Type	Size/Unit	QTY/Unit	
2-425 (Corte Madera Marshes				
1 - Exclude c	oil from entering tidal inlets.				
•••••	Anchor	Stakes		16	
	Vessel	Boom Boat		1	
	Anchor	Danforth	22 lb	16	
	Boom	Sorbent		900 feet	
	Boom	Swamp	6x6 inch	900 feet	
	Vessel	Skiff or Punt		1	
	Staff	Staff to Deploy		6	
2 - Exclude c	oil from entering Creek mouth.				
	Anchor	Danforth	22 lb	5	
	Boom	Harbor	9x9 inch	800 feet	
	Vessel	Boom Boat		1	
	Vessel	Skiff or Punt		1	
	Staff	Staff to Deploy		5	
3 - Exclude c	oil from entering cove mouth, cr	eek, and tidal creeks			
	Staff	Staff to Deploy		12	
	Vessel	Skiff or Punt		1	
	Boom	Swamp	6x6 inch	1500 feet	
	Anchor	Danforth	22 lb	22	
	Boom	Harbor	9x9 inch	6000 feet	
	Vessel	Boom Boat		3	
2-426	San Rafael Creek Marsh				
1 - Exclusion	from San Rafael Creek and loca	l harbors			
	Vessel	Boom Boat		1	
	Boom	Harbor	9x9 inch	3800 feet	
	Anchor	Danforth	22 lb	12	
	Vessel	Skiff or Punt		1	
	Staff	Staff to Deploy		5	
2 - Shoreline	protection when marsh margir	is are threatened by potential oiling	g - north and south of creek mou	ıth.	
	Staff	Staff to Deploy		12	
	Boom	Harbor	9x9 inch	6900 feet	
	Boom	Swamp	6x6 inch	600 feet	
	Anchor	Danforth	22 lb	18	
	Vessel	Skiff or Punt		2	
	Vessel	Boom Boat		3	
2-427 1	Marin Islands			-	
	il past islands with chevron at e	ast and			
T Deliect 0				1	
	Vessel	Skiff or Punt		1	
	Vessel	Boom Boat	22 11-	1	
	Anchor	Danforth	22 lb	10	
	Boom	Harbor	9x9 inch	3000 feet	
D	Staff	Staff to Deploy	<u>.</u>	5	
z - Protectiv		ands in the event of heavy oil threa	τ.		
	Staff	Staff to Deploy		8	
	Boom	Harbor	9x9 inch	4000 feet	
	Anchor	Danforth	22 lb	12	
	Vessel	Boom Boat		2	

Vessel

Skiff or Punt

Site Site Name Sub-PREVENTION OBJECTIVE OR CONDITION FOR DEPLOYMENT Strategy Sub-Type QTY/Unit Equipment Size/Unit 2-451 Castro Rocks Deflection/exclusion of oil from west or southwest in ebb or flood - deploy protection legs 1 (SW) and 2 (NW) Skiff or Punt Boom Harbor 9x9 inch 3000 feet Anchor 44 lb Danforth 10 Vessel **Boom Boat** 1 Staff Staff to Deploy Deflection/protection boom for oil from south and southeast on flood currents in a chevron on the north side of the rocks - deploy protection legs 1 and 3 Anchor 44 lb 9 Vessel **Boom Boat** 2 Vesse Skiff or Punt Staff Staff to Deploy 8 Boom 9x9 inch 6000 feet Deflection/exclusion for oil from north or northwest on ebb in a chevron on the north side of the rocks - protection legs 2 (NW) and 4(NE) Boom 9x9 inch 3000 feet Staff Staff to Deploy Vesse Skiff or Punt Vesse **Boom Boat** Boom Swamp 6x6 inch 2500 feet Anchor Danforth 44 lb 12 Confine/deflect oil to shore for collection after completion of protection strategy Vessel Skiff or Punt Boom Harbor 9x9 inch 2300 feet 44 lb Anchor Danforth 6 Vesse **Boom Boat** Staff to Deploy Backup secondary boom when oil overwhelms initial protection strategy Anchor Danforth 44 lb Vessel **Boom Boat** Vesse Skiff or Punt 1 Staff Staff to Deploy 8 Boom 600 feet Pom-pom Boom 6x6 inch 6000 feet Swamp 2-452 Richmond Eelgrass Beds Exclude oil from pocket marsh at Castro Pt. Staff Staff to Deploy Boom Swamp 6x6 inch 300 feet Anchor Danforth 22 lb Vessel Boom Boat or Skiff Vesse Skiff or Punt 1 Exclude oil from emergent eelgrass bed in coves between Molate Pt and Pt Orient. Anchor Danforth 9 22 lb Staff Staff to Deploy 8 Vessel **Boom Boat** 2 Boom Harbor 9x9 inch 4000 feet Vesse Skiff or Punt Deflect to Collection/confinement at shoreline when oil impacts are likely to be heavy and unavoidable at this site 9x9 inch Boom Harbor 4500 feet 6x6 inch 500 feet Boom Swamp Anchor Danforth 22 lb 22 Vessel **Boom Boat** 3 2 Vesse Skiff or Punt skimmer self propelled 2 Staff Staff to Deploy 15

	Fauinmont	Sub Tuno	C: /! :+	OTV/!!=:+	
. 450	Equipment	Sub-Type	Size/Unit	QTY/Unit	
2-453	Brook's Island				
1 - PRIN	MARY: Exclusion Booming on sou	ith side of spit: exclude oil from high m			
	Boom	Harbor	9x9 inch	5000 feet	
	Anchor	Danforth	22 lb	12	
	Vessel	Skiff or Punt		1	
	Staff	Staff to Deploy		7	
	Vessel	Boom Boat		2	
2 - Nort	h shore exclusion for north-side	threat to shoreline, jetty breech, mars	sh entry (Sante Fe Channel and R	ichmond Channel side & threat sou	ırces)
	Staff	Staff to Deploy		5	
	Vessel	Skiff or Punt		1	
	Vessel	Boom Boat		1	
	Boom	Swamp	6x6 inch	3200 feet	
	Anchor	Danforth	22 lb	8	
2-454	Richmond Inner Harbo	r/Hoffman Marsh			
1 - Exclı	ude oil from marsh entry channe				
	Staff	Staff to Deploy		5	
	Boom	Harbor	9x9 inch	2500 feet	
	Boom	Swamp	6x6 inch	1100 feet	
	Boom	Sorbent	one men	200 feet	
	Anchor	Danforth	22 lb	8	
	Vessel	Boom Boat		1	
	Vessel	Skiff or Punt		1	
2 - Prote	ection for splash-over or porous				
	Staff	Staff to Deploy		4	
	Boom	Sorbent		3000 feet	
	Anchor	Stakes		16	
3 - Prote	ection booming	Stakes		10	
J - FIUU		Harbor	0.0:00	E000 foot	
	Boom	Harbor Danforth	9x9 inch	5000 feet	
	Anchor		22 lb	11	
	Vessel	Boom Boat		2 1	
	<u>Vessel</u> Staff	Skiff or Punt		8	
		Staff to Deploy		8	
	Santa Fe Channel/Hark				
	ain/callact ail within Channal ar	nd prevent oil from leaving the channel	I and threatening sensitive sites i	mmediately outside of the channel	. Divert oil to
1 - Cont	e side skimming.				
1 - Cont	=	Skiff or Punt		1	
.1 - Cont	e side skimming.	Skiff or Punt Harbor	9x9 inch	1 6200 feet	
	e side skimming. Vessel		9x9 inch		
.1 - Cont	e side skimming. Vessel Boom	Harbor	9x9 inch	6200 feet	

Anchor

Danforth

22 lb

17

Site Site Name PREVENTION OBJECTIVE OR CONDITION FOR DEPLOYMENT Strategy Sub-Type Size/Unit QTY/Unit Equipment 2-480 Albany Marsh Exclude oil from embayment on west or northwesterly winds. Staff to Deploy Boom Harbor 9x9 inch 1500 feet 100 feet Boom Sorbent Anchor 22 lb Danforth 8 Vessel **Boom Boat** Vessel Skiff or Punt 1 Exclude oil from embayment on southwesterly winds. Staff to Deploy skimmer shoreside Vesse Skiff or Punt 1 Vessel **Boom Boat** 22 lb Anchor Danforth Room Harbor 9x9 inch 1700 feet Boom Sorbent 100 feet .3 - Backup initial exclusion strategy when strong winds or wave conditions are likely to move oil past initial exclusion deployment. 1700 feet Boom Sorbent Anchor Danforth 22 lb 12 Vessel **Boom Boat** 2 Vessel Skiff or Punt Staff Staff to Deploy 5 Swamp 6x6 inch 3200 feet Skimming when skimmable thicknesses of oil are present. skimmer shoreside Staff Staff to Deploy Vessel Skiff or Punt 1 Anchor Danforth 22 lb 3 Boom Sorbent 200 feet 6x6 inch 200 feet Boom Swamp 2-490 Berkeley Eelgrass Beds and Cove Assess need for protective booming: Eelgrass is only vulnerable at very low tides when eelgrass tops are exposed to floating oil. **OSPR Staff ES** Personnel Exclusion/deflective booming when oil coming from the west Boom Harbor 9x9 inch 6000 feet Boom Sorbent 2000 feet Anchor Danforth 22 lb 19 Vessel **Boom Boat** Vessel Skiff or Punt 1 Staff Staff to Deploy 11 Exclusion/deflective/protective booming for oil from the west low wind conditions Vessel **Boom Boat** 2 Vessel Skiff or Punt 1 Anchor Danforth 22 lb 14

Boom

Staff

Harbor

Staff to Deploy

9x9 inch

5000 feet

8

Site Site Name

Vessel

Sub-Strategy PREVENTION OBJECTIVE OR CONDITION FOR DEPLOYMENT

shoreside

	Equipment	Sub-Type	Size/Unit	QTY/Unit
2-495	Emeryville Lagoon/Mu	dflats		
1 - Exclu	de/Deflect oil past the site and	exclude it from entering lagoon by wi	nds, waves and very light tidal cur	rent
•••••	Boom	Harbor	9x9 inch	3800 feet
	Anchor	Danforth	22 lb	8
	Vessel	Boom Boat		2
	Vessel	Skiff or Punt		1
	Staff	Staff to Deploy		8
2 - Exclu	de/Deflect oil when there are a	ggressive waves.		
	Anchor	Danforth	22 lb	18
	Staff	Staff to Deploy		10
	skimmer	shoreside		1
	Vessel	Boom Boat		2
	Boom	Sorbent		2000 feet
	Boom	Harbor	9x9 inch	4500 feet
	Vessel	Skiff or Punt		1
3 - Collec	ction at shoreline favored by pr	evailing currents		
	Staff	Staff to Deploy		2
	Boom	Swamp	6x6 inch	100 feet
	Boom	Pom-pom		50 feet
	Boom	Sorbent		200 feet
	Anchor	Danforth	22 lb	4

9817.3 Lists of Economic Resources Susceptible to Oiling

A summary of Human Health and Safety Sites and Economic Resources is listed by GRA next. Refer to Section 9804 for more information.

Site Information	Site Number & Location	Lat/Long & Priority
Brickyard Cove Marina 1160 Brickyard Cove Rd Richmond CA 94801	Site Number: 2-4-CC-100-D Operational Division:	Public Marinas and Harbors Lat/Long: 37.91 -122.38
Phone: 510-236-1933		
Site Description:		
Richmond Marina/Yacht Club 351 Brickyard Cove Rd Richmond CA 94801 Phone: 510-237-2821	Site Number: 2-4-CC-105-D Operational Division:	Public Marinas and Harbors I Lat/Long: 37.91 -122.38
Site Description:		
Channel Marina Yacht Club 230 W Cutting Blvd Richmond CA 94804 Phone: 510-233-2246	Site Number: 2-4-CC-110-D Operational Division:	Public Marinas and Harbors I Lat/Long: 37.93 -122.37
Site Description:		
Richmond Parks & Rec Boat Ramp 640 W Cutting Blvd Richmond CA 94804 Phone:	Site Number: 2-4-CC-115-D Operational Division:	Public Marinas and Harbors Lat/Long: 37.92 -122.38
Site Description:		
Marina Bay Yacht Harbor 1340 Marina Way Richmond CA 94804 Phone: 510-236-1014	Site Number: 2-4-CC-120-D Operational Division:	Public Marinas and Harbors I Lat/Long: 37.91 -122.35
Site Description:		
Point Isabella Regional Shoreline 2701 Isabel St Richmond CA 94804 Phone: 888-327-2757	Site Number: 2-4-CC-125-D Operational Division:	Parks, Beaches, Recreational Areas I Lat/Long: 37.9 -122.32
Site Description:		
Miller Knox Regional Shoreline 900 Dornan Dr Richmond CA 94801 Phone: 888-327-2757 Site Description:	Site Number: 2-4-CC-130-D Operational Division:	Parks, Beaches, Recreational Areas I Lat/Long: 37.91 -122.38
Shimada Friendship Park 79 Harbor View Dr Richmond CA 94804 Phone: 510-620-6793	Site Number: 2-4-CC-135-D Operational Division:	Parks, Beaches, Recreational Areas Lat/Long: 37.92 -122.34
Site Description:		
Point Molate Beach Park 527 Western Dr Richmond CA 94801 Phone:	Site Number: 2-4-CC-140-D Operational Division:	Parks, Beaches, Recreational Areas Lat/Long: 37.94 -122.41
Site Description:	6" N 1 2 4 6 7 1 7 7 7 7 7 7 7 7 7 7 7 7 7 7 7 7 7	- In
San Francisco Marina Yacht Harbor 3950 Scott Sr San Francisco CA 94123 Phone: 415-831-6322 Site Description:	Site Number: 2-4-SF-105-D Operational Division:	Public Marinas and Harbors I Lat/Long: 37.81 -122.44

Site Information	Site Number & Location	Lat/Long & Priority
Pier 45	Site Number: 2-4-SF-110-D	Public Marinas and Harbors L
	Operational Division:	Lat/Long: 37.81 -122.42
San Francisco CA 94133		
Phone: 415-775-1943		
Site Description:		
Larkspur Landing Ferry Terminal	Site Number: 2-4-MR-100-D Operational Division:	Public Transit Ferries E Lat/Long: 37.95 -122.51
Larkspur CA 94939 Phone:		
Site Description:		
Tiburon Ferry	Site Number: 2-4-MR-105-D Operational Division:	Public Transit Ferries E Lat/Long: 37.87 -122.46
Tiburon CA Phone:	·	., . .
Site Description:		
Corinthian Yacht Club	Site Number: 2-4-MR-110-D Operational Division:	Public Marinas and Harbors D Lat/Long: 37.87 -122.46
Tiburon CA 94920 Phone:	operational physicism	24y 2511g1 37167 122110
Site Description:		
San Francisco Yacht Club	Site Number: 2-4-MR-115-D Operational Division:	Public Marinas and Harbors L Lat/Long: 37.87 -122.46
Tiburon CA 94920 Phone:	Operational Division.	Lay Long. 37.07 122.40
Site Description:		
Kappas Yacht Harbor	Site Number: 2-4-MR-120-D	Public Marinas and Harbors E
Sausalito CA	Operational Division:	Lat/Long: 37.88 -122.5
Phone:		
Site Description:		
Clipper Yacht Harbor	Site Number: 2-4-MR-125-D Operational Division:	Public Marinas and Harbors D Lat/Long: 37.87 -122.5
Sausalito CA	Operational Division.	Luy Long. 37.07 122.3
Phone:		
Site Description: Multiple Harbors		
Fuel Dock Clipper Yacht Harbor 310 Harbor Dr	Site Number: 2-4-MR-130-D Operational Division:	Public Marinas and Harbors C Lat/Long: 37.87 -122.5
Sausalito CA		
Phone:		
Site Description:		
Marina Plaza Harbor	Site Number: 2-4-MR-135-D Operational Division:	Public Marinas and Harbors E Lat/Long: 37.87 -122.5
Sausalito ca 94965 Phone:		
Site Description:		
Shoonmaker Point Marina 85 Liberty Ship Way Sausalito CA	Site Number: 2-4-MR-140-D Operational Division:	Public Marinas and Harbors E Lat/Long: 37.86 -122.49
Phone:		
Site Description:		

Site Information	Site Number & Location	Lat/Long & Priority
Sausalito Yacht Harbor	Site Number: 2-4-MR-145-D Operational Division:	Public Marinas and Harbors Lat/Long: 37.86 -122.48
Sausalito CA		244 25 Hg 1 37 100 1221 10
Phone:		
Site Description:		
Sausalito Ferry Terminal	Site Number: 2-4-MR-150-D Operational Division:	Public Transit Ferries I Lat/Long: 37.86 -122.48
Sausalito CA 94965		
Phone:		
Site Description:		
Dunphy Park Bridheway at Napa St Sausalito CA	Site Number: 2-4-MR-155-D Operational Division:	Parks, Beaches, Recreational Areas I Lat/Long: 37.86 -122.49
Phone:		
Site Description:		
San Rafael Yacht Harbor	Site Number: 2-4-MR-160-D Operational Division:	Public Marinas and Harbors I Lat/Long: 37.97 -122.51
San Rafael CA		, , ,
Phone:		
Site Description:		
Lowrie Yacht Harbor	Site Number: 2-4-MR-165-D Operational Division:	Public Marinas and Harbors I Lat/Long: 37.97 -122.51
San Rafael CA 94901 Phone:		
Site Description:		
Paradise Cay Yacht Harbor	Site Number: 2-4-MR-170-D	Public Marinas and Harbors
300 Trinidad Dr Tiburon CA	Operational Division:	Lat/Long: 37.92 -122.48
Phone: 415-435-4292		
Site Description:		
Crissy Field/Golden Gate Beach 1199 E Beach	Site Number: 2-4-SF-100-D Operational Division:	Parks, Beaches, Recreational Areas Lat/Long: 37.81 -122.46
San Francisco CA 94129 Phone: 415-561-4323		
Site Description: Pier 43	Site Number: 2-4-SF-115-D	Public Transit Ferries I
	Operational Division:	Lat/Long: 37.81 -122.41
San Francisco CA 94133		
Phone:		
Site Description:		
Ferry Building	Site Number: 2-4-SF-120-D	Public Transit Ferries I
1 Ferry Building	Operational Division:	Lat/Long: 37.8 -122.39
San Francisco CA 94105 Phone: 415-983-8000		
Site Description:	Cit. No	D. LP. M
Pier 39 Marina Embarcadero	Site Number: 2-4-SF-120-D Operational Division:	Public Marinas and Harbors I Lat/Long: 37.81 -122.41
San Francisco CA 94133	орегацина имэюн.	LayLong. 37.01 -122.41
Phone: 415-705-5500		
Site Description:		