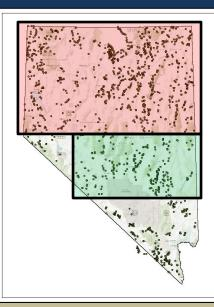
Timing and methodology of Golden Eagle occupancy surveys: implications for NEPA review



Joseph G. Barnes Nevada Department of Wildlife February 20, 2019



Nesting Phenology: 2015–2018

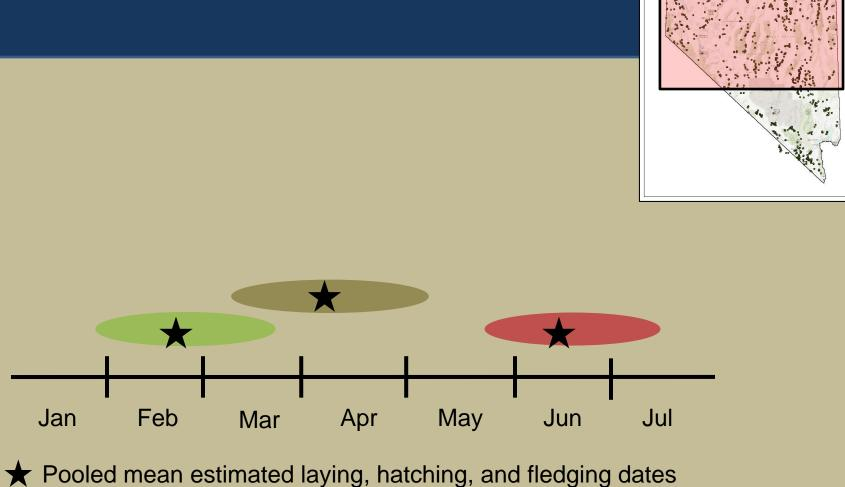


	Southern	Great Basin (n = 40)	Northern Great Basin* (n = 45)			
_	mean	range	mean	range		
Incubation	18 Feb	27 Jan – 12 Mar	21 Feb	5 Feb – 23 Mar		
Hatching	3 Apr	12 Mar – 25 Apr	6 Apr	21 Mar – 6 May		
Fledging	10 Jun	20 May – 3 Jul	14 Jun	21 May – 14 Jul		

* With assistance from Wildlife Resource Consultants LLC: 2016–18

Dates estimated backdating from nestlings (Driscoll 2010), and using 45 days for incubation and 70 days until fledging.

Nesting Phenology




Nesting Phenology and **Bighorn Sheep Lambs** Northern Nevada Central Nevada Southern Nevada Feb Jan May Jun Jul Mar Apr ★ Pooled mean estimated laying, hatching, and fledging dates Sensitive lambing seasons based primarily on NDOW Game Biologist expert opinion

Occupancy Study Areas

- Initiated study in primary study area in 2014 (15 territories)
- Secondary study areas investigated in 2015 and 2018 (28 territories)
- Ground surveys conducted during courtship breeding stage (December – January)
- Surveys assessed territory occupancy:
 - Adults at nest/nest cliff
 - Courtship/territorial defense
 - Nest building/maintenance



Study Sites



Occupancy Surveys



Primary Study Area

	2015	2016	2017	2018	2019	Total
Checked territories	11	14	15	15	14	69
Occupied territories	11	14	15	15	12	67
Territories assessed for	7	7	9	10		33
breeding						
Breeding attempts	7	7	9	8		31
Successful attempts	6	5	7	3		21

- Secondary study area occupancy: 28 of 28 territories
- 2018 was a very low lagomorph year (2019?)

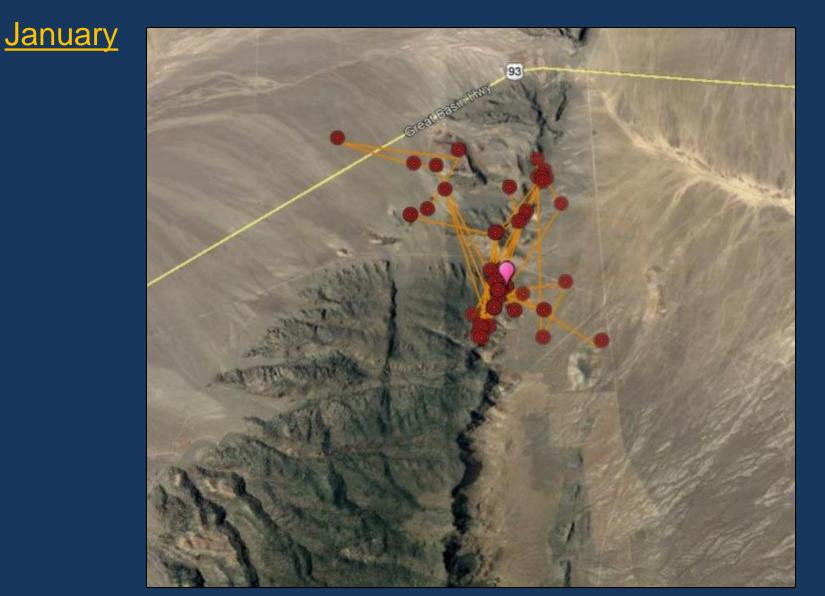
Ground vs. Aerial Surveys

- Ground Survey: 7-9 January 2018
 - 18 of 18 territories occupied
 - Mean 16 min/survey (range 4–67 min per survey)
- Aerial Survey: 21 February
 - 13 of 23 (57%) territories occupied
 - 11 of 18 (61%) ground surveyed territories occupied
 - 14 of 18 (78%) territories occupied after 2nd aerial survey on 29 May
- Pairs initiated incubation 12 Feb 23 Mar (mean = 2 Mar)



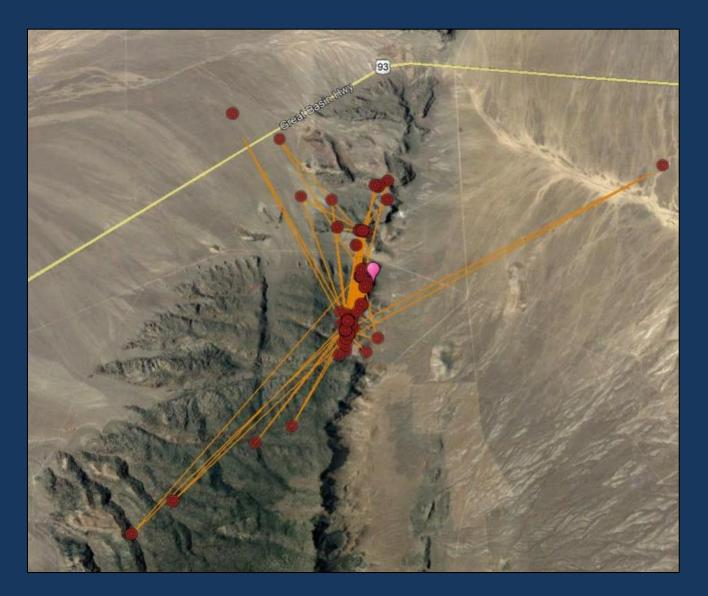


Movement Data (PTT): successful adult female



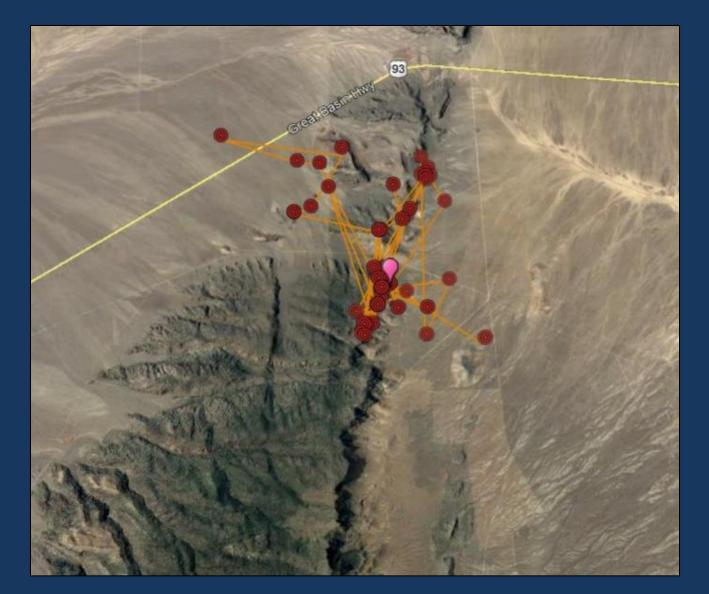
Movement Data (PTT): successful adult female

March



Movement Data (PTT): successful adult female





Movement Data (PTT): unsuccessful adult female



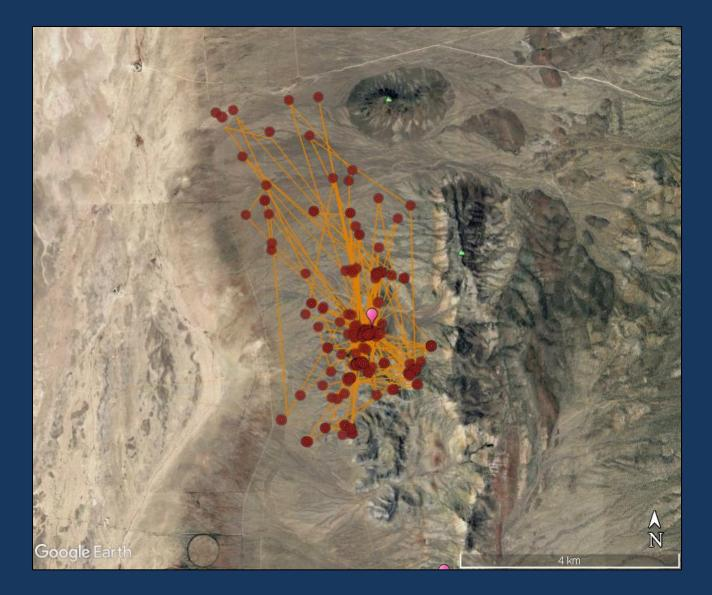
Movement Data (PTT): unsuccessful adult female

March



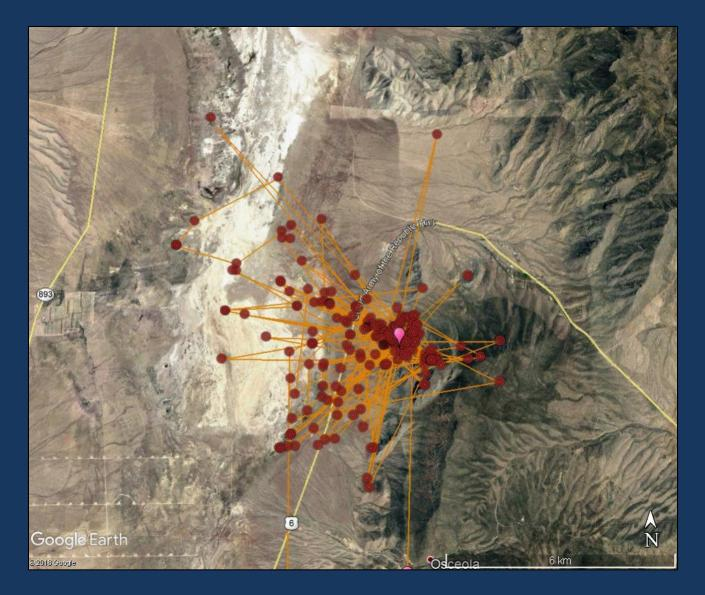
Movement Data (PTT): unsuccessful adult female





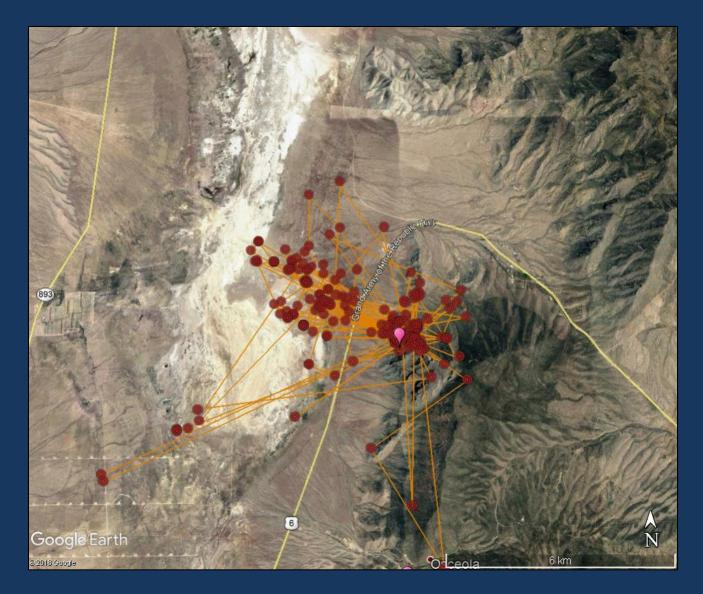
Movement Data (PTT): nonbreeding adult male

March



Movement Data (PTT): nonbreeding adult male

May



Summary

 Generally high year-round territory occupancy across the Great Basin in Nevada



- Aerial surveys, particularly those later in the breeding season, tend to underestimate population size
- Aerial surveys are good at locating nests, but assessing occupancy is biased toward breeding pairs, and successful breeding attempts
- Early ground surveys are very good detecting territory occupancy, but can be limited when assessing nests
- Rugged terrain can make some areas nearly impossible to thoroughly ground survey



Recommendations

 Recommend using a mix of ground and aerial surveys to accurately determine the potentially impacted population size and to track occupancy and productivity



- Initial ground surveys should occur during courtship whenever possible
- Initial aerial surveys are potentially more effective once pairs have begun incubating, but remain biased in assessing occupancy
- Study detection rates (ground and aerial methodology) for successfully locating and assessing occupancy status of Golden Eagle territories and nests

Special Thanks

- Nevada Department of Wildlife
 - Jennifer Newmark
 - Cris Tomlinson
 - Laura Richards
- Bureau of Land Management
 - Todd Trapp & Alicia Styles
 - Sandra Brewer
- American Eagle Research Institute
 - Daniel Driscoll, Gregg Doney, Nick Todd, Dave Haines, Diego Johnson
- Hycroft Mining Corporation
 - Tracey Thom
- Wildlife Resource Consultants LLC
 - Sue Fox and Matt Kiesse
- Spring Valley Wind TAC
- Multiple field assistants

