# Vegetation Classification, Descriptions, and Mapping of the Clear Creek Management Area, Joaquin Ridge, Monocline Ridge, and Environs in San Benito and Western Fresno Counties, California

Prepared By

**California Native Plant Society** 

And

**California Department of Fish and Game** 

**Final Report** 

**Project funded by** 

Funding Source: Resource Assessment Program California Department of Fish and Game

And

Funding Source: Resources Legacy Fund Foundation Grant
Project Name: Central Coast Mapping
Grant #: 2004-0173

February 2006

# Vegetation Classification, Descriptions, and Mapping of the Clear Creek Management Area, Joaquin Ridge, Monocline Ridge, and Environs in San Benito and Western Fresno Counties, California

## **Final Report**

February 2006

## **Principal Investigators:**

California Native Plant Society staff: Julie Evens, Senior Vegetation Ecologist Anne Klein, Vegetation Ecologist Jeanne Taylor, Vegetation Assistant

California Department of Fish and Game staff: Todd Keeler-Wolf, Ph.D., Senior Vegetation Ecologist Diana Hickson, Senior Biologist (Botany)

#### Addresses:

California Native Plant Society 2707 K Street, Suite 1 Sacramento, CA 95816

California Department of Fish and Game Biogeographic Data Branch 1807 13<sup>th</sup> Street, Suite 202 Sacramento, CA 95814

#### **Reviewers:**

Bureau of Land Management: Julie Anne Delgado, Botanist

California State University: John Sawyer, Professor Emeritus

## TABLE OF CONTENTS

Abstract	1
Background	1
Introduction	2
Methods	3
Study Area	3
Figure 1. Map of study area for vegetation classification and fine-scale mapping in the inner	· Central
Coast Ranges.	5
Site Selection and Sampling	6
Figure 2: Juxtaposition of serpentine barrens, dense chaparral, and open coniferous w	oodland
within the heart of the Clear Creek Management Area	7
Figure 3. Map of the study area with locations of the vegetation rapid assessment surveys	8
Fine-scale Classification Analysis	10
Medium-scale Mapping Methodology	13
Fine-scale Mapping Methodology	14
Polygon Attributes and Issues of Compatibility	16
Assessing Accuracy of the Mapping Methods	17
Figure 4. Project area showing study boundary, four Test Areas, BLM's Management Area	as lines,
and sample points from the vegetation surveys	18
Fuzzy Logic Rules for Accuracy Assessment of Vegetation Mapping	19
Testing Spatial Accuracy of Mapping	20
Diagnostic Key to the Alliances and Associations	21
Description Writing	21
RESULTS	23
Table 1. Rare plant species and number of occurrences found in vegetation surveys w	ithin the
Clear Creek Management Area and adjacent lands, including the CNPS List ranking (pe	
2005)	
Figure 5. Example of the cluster analysis output showing the arrangement and relation	•
surveys in the clustering diagram and their final association names	26
CL ASSIFICATION	27

Table 2. Vegetation classification and geology in the study area of Clear Creek Management Area,
Joaquin Ridge, and Monocline Ridge in San Benito and W Fresno Counties, California
Table 3. List of high priority vegetation types in the study area based on their global and state
rankings32
Table 4. Vegetation types impacted by off-road vehicle (ORV) and non-native species impacts in
the study area including Clear Creek Management Area, Joaquin Ridge, and Monocline Ridge 33
Figure 6. Off-road vehicle impacts in study area, particularly in the sparsely vegetated areas of the
Foothill Pine - Coulter Pine Barrens
CROSSWALKS TO OTHER CLASSIFICATIONS
ASSESSMENT OF THE ASSOCIATED MAPPING EFFORTS
Table 5. The type and number of vegetation attributes (habitats, alliances, and/or associations)
used in the two mapping efforts within the test areas of Congdon Peaks and Joaquin Rocks 38
Table 6. Accuracy assessment comparisons for Habitat type scores between the medium-scale
(USFS-CalVeg) and fine-scale (AIS-Heads-up) methods
Table 7. Comparison of the vegetation types attributed in the two mapping efforts, organized by the
Alliance names identified in the accuracy assessment (AA) surveys
Figure 7. Example of medium-scale map with 4 polygons mapped as Blue Oak within which the
fine-scale map had 28 polygons with 11 mapped as Blue Oak
Table 8. Accuracy assessment comparisons for under-delineation (or heterogeneity) scores
between the medium-scale (USFS-CalVeg) and fine-scale (AIS-Heads-up) methods 45
Table 9. Accuracy assessment comparisons for Over-delineation scores between the medium-scale
(USFS-CalVeg) and fine-scale (AIS-Heads-up) methods
Figure 8. Example of medium-scale map with one large polygon mapped as Lower Elevation Mixed
Chaparral habitat within which the fine-scale map had 323 polygons with 21 different alliances and
habitats mapped46
Figure 9. Medium-scale map depicting 62 polygons with attributes of 5 vegetation types including
Coastal Scrub, Blue Oak, and Chamise compared to the fine-scale map of 7 polygons including
Herbaceous and Coastal Scrub
Conclusions of Accuracy Assessment
Assessment of Feasibility and Recommendations for the Interagency MOU Mapping Standards 48
Figure 10. Finer image segmentation by USFS as compared to the medium-scale polygon by USFS
and as compared to the fine-scale delineation by AIS50
DIAGNOSTIC VEGETATION KEY AND DESCRIPTIONS

Table 10. Field key to the defined vegetation associations of the Clear Creek Manager	nent Area,
Joaquin Ridge, and Monocline Ridge in the interior Central Coast, California	53
Tree-Overstory Vegetation	65
Pinus coulteri-Calocedrus decurrens/Quercus durata Association	65
Pinus coulteri-Calocedrus decurrens/Rhamnus tomentella/Aquilegia eximia Association	67
Pinus coulteri-Calocedrus decurrens-Pinus jeffreyi/Quercus durata Association	69
Pinus coulteri-Pinus sabiniana/Quercus durata-Arctostaphylos pungens Association	71
Pinus coulteri/Arctostaphylos glauca Association	73
Pinus coulteri/Quercus durata Association	75
Pinus coulteri-Quercus chrysolepis Alliance (no association defined)	77
Pinus jeffreyi Alliance (no association defined)	
Pinus sabiniana/Juniperus californica/Annual-Perennial Herb Association	81
Populus fremontii Alliance (no association defined)	
Quercus chrysolepis Alliance (no association defined)	
Quercus douglasii-Pinus sabiniana/Cercocarpus betuloides Association	89
Quercus douglasii-Quercus wislizeni-Pinus sabiniana Association	
Quercus douglasii/Ceanothus cuneatus Association	94
Quercus douglasii/Ericameria linearifolia-Juniperus californica Association	96
Quercus douglasii/Eriogonum fasciculatum/Annual-Perennial Herb Association	99
Quercus douglasii/Juniperus californica-Cercocarpus betuloides Association	102
Quercus douglasii/Juniperus californica-Quercus john-tuckeri Association	105
Quercus douglasii/Annual-Perennial Herb Association	107
Quercus lobata Alliance (no association defined)	109
Quercus wislizeni Alliance (no association defined)	111
Quercus wislizeni-Quercus chrysolepis Association	113
Shrub-Overstory Vegetation	115
Adenostoma fasciculatum Association	115
Adenostoma fasciculatum Serpentine Association	117
Adenostoma fasciculatum-Arctostaphylos glauca Serpentine Association	119
Adenostoma fasciculatum-Arctostaphylos glauca-Salvia mellifera Association	121
Adenostoma fasciculatum - Salvia mellifera Alliance (no association defined)	123
Arctostaphylos glauca-Quercus durata/Pinus sabiniana Association	125
Artemisia californica-Lepidospartum squamatum/Annual Herb Association	127
Artemisia californica-Malacothamnus aboriginum Unique Stand	129

Artemisia californica/Annual Herb Association	131
Artemisia californica-Eriogonum fasciculatum-Ephedra californica Association	
Artemisia californica-Salvia mellifera Alliance (no associaton defined)	
Atriplex spinifera/Annual Herb Association	
Baccharis salicifolia-Lepidospartum squamatum-Hazardia squarrosa Association	
Ceanothus cuneatus Alliance (no association defined)	
Ceanothus leucodermis Alliance (no association defined)	
Cercocarpus betuloides-Ceanothus cuneatus-Quercus john-tuckeri Association	
Cercocarpus betuloides-Juniperus californica/Annual-Perennial Herb Association	
Cercocarpus betuloides-Eriogonum fasciculatum Alliance (no association defined)	
Chrysothamnus nauseosus-Juniperus californica/Annual-Perennial Herb Association	
Ephedra californica/Annual-Perennial Herb Association	
Ephedra californica-Gutierrezia californica/Eriastrum pluriflorum Association	
Eriogonum fasciculatum var. foliolosum/Annual Herb Association	
Eriogonum fasciculatum var. foliolosum-Juniperus californica/Annual-Perennial Herb Association.	
Eriogonum fasciculatum-Yucca whipplei/Annual-Perennial Herb Association	
Eriogonum fasciculatum var. polifolium/Eriastrum pluriflorum Association	
Eriogonum heermannii Alliance (no association defined)	
Eriogonum wrightii-Eriophyllum confertiflorum/Monardella antonina subsp. benitensis Association.	
Eriogonum wrightii-Juniperus californica/Annual-Perennial Herb Association	
Gutierrezia californica/Annual-Perennial Herb Association	
Juniperus californica-Ericameria linearifolia/Annual-Perennial Herb Association	
Juniperus californica-Fraxinus dipetala-Ericameria linearifolia/Annual-Perennial Herb Association.	
Lotus scoparius Alliance (no association defined)	
Lupinus albifrons Alliance (no association defined)	
Prunus ilicifolia Alliance (no association defined)	
Quercus berberidifolia Alliance (no association defined)	
Quercus durata/Pinus sabiniana Association	
Quercus durata-Adenostoma fasciculatum-Quercus wislizeni Association	
Quercus durata-Arctostaphylos glauca/Pinus sabiniana Association	
Quercus durata-Arctostaphylos glauca-Garrya congdonii/Melica torreyana Association	
Quercus durata-Arctostaphylos pungens/Pinus sabiniana Association	
Quercus durata-Cercocarpus betuloides Association	
Quercus john-tuckeri-Adenostoma fasciculatum Association	
Quercus john-tuckeri-Juniperus californica-Ericameria linearifolia Association	
Quercus iohn-tuckeri-Juniperus californica-Fraxinus dipetala Association	. 205

Quercus john-tuckeri-Quercus wislizeni-Garrya flavescens Association
Salix breweri/Muhlenbergia asperifolia Association
Salvia mellifera-Eriogonum fasciculatum var. foliolosum-Eriodictyon tomentosum Association 212
Tamarix Alliance
HERBACEOUS VEGETATION
Achnatherum hymenoides Alliance (no association defined)
Carex spJuncus mexicanus-Leymus triticoides Association
Eleocharis macrostachya Alliance (no association defined)
Elymus multisetus Alliance (no association defined)
Eriogonum nudum var. indictum-Eriogonum vestitum Association
Juncus mexicanus Association
Phragmites australis Alliance (no association defined)
Rumex hymenosepalus Alliance (no association defined)
Typha latifolia Association
Upland Annual-Perennial Herbaceous Habitat (no association defined)
Serpentine Vernal Pool Habitat (placeholder)
Vulpia microstachys-Plantago erecta Herbaceous Association
ROCK OUTCROPS AND BARRENS
Lichen-Moss Habitat (no association defined)
Pinus coulteri Barren Association
Pinus jeffreyi-Pinus sabiniana Barren Association
Pinus jeffreyi-Pinus sabiniana Barren Association
Pinus jeffreyi-Pinus sabiniana Barren Association
Pinus jeffreyi-Pinus sabiniana Barren Association
Pinus jeffreyi-Pinus sabiniana Barren Association242Pinus sabiniana-Pinus coulteri Barren Association244LITERATURE CITED246
Pinus jeffreyi-Pinus sabiniana Barren Association 242 Pinus sabiniana-Pinus coulteri Barren Association 244  LITERATURE CITED 246  APPENDIX 1. List of scientific and common names for species occurring in the vegetation rapid
Pinus jeffreyi-Pinus sabiniana Barren Association

#### **ABSTRACT**

This report summarizes the findings based on data collection of vegetation in the inner South Coast Ranges of California in an approximately 100,000 acre area. In the spring and summer of 2004 to 2005, 570 vegetation rapid assessments were collected by a field crew of vegetation ecologists. In the fall and winter 2004-2005, these data were entered into a database and analyzed using multivariate statistical programs to develop a floristic classification, keys, and complete descriptions of all vegetation identified in the area.

This project serves two complementary functions. The first is to develop a detailed vegetation inventory of this area to assist the Bureau of Land Management in developing long-range management decisions about this area which ranges from a wilderness study area to grazing, mining, and off-road vehicle use. The second is to provide a test case for the development of vegetation mapping methodologies to be recommended by the California State Vegetation Memorandum of Understanding Committee. The classification and descriptions produced herein will be used to develop detailed maps of the area's vegetation. These maps will be created using two different techniques, and a comparison made between their accuracy and efficiency of production.

#### **BACKGROUND**

Current, high quality vegetation data are critical for the preservation and management of California's ecosystems. Various agencies and organizations collect and maintain information resources regarding vegetation and produce maps to illustrate vegetation resources. Natural resource agencies consider vegetation data as one of most important, if not the most important, data sets for their planning. For example, it is useful for:

- Developing land management plans (such as Federal Resource Management Plans or County General plans),
- Conducting watershed analysis,
- Monitoring and evaluating the status, health, and trends of wildlife and other natural resources.
- Assessing wildfire fuel loads and risks,
- Making pre-fire and post-fire assessments and plans,
- Modeling and predicting wildlife distributions and associated project impacts,
- Identifying critical habitat and conservation priorities for endangered species,
- Identifying potential habitat acquisitions,
- · Assessing risks of exotic species infestations,
- Identifying restoration opportunities,
- Planning for recreation and resource extraction,
- Siting new facilities and infrastructure so as to minimize environmental impacts, and
- Resolving conflicts prior to land use decisions that affect natural resources.

Because of the importance of vegetation data, various public agencies and private organizations have funded their own individual land cover mapping efforts to meet their specific needs. These mapping efforts have used different mapping standards mostly independently of each other, making their integration across larger areas very difficult.

To correct this problem, the agencies and organizations that collect and distribute vegetation data in the state signed a Vegetation Memorandum of Understanding (MOU) in June 2000. They include the following: Bureau of Land Management (BLM), Bureau of Reclamation, California Dept. of Forestry (CDF), California Dept. of Fish and Game (CDFG), California Dept. of Parks and Recreation, California Native Plant Society (CNPS), Dept. of Conservation, The Resources Agency, University of

California , US Forest Service (USFS), and US Fish and Wildlife Service. The purpose of the MOU is for the signatory organizations to work collaboratively in:

- Developing common standards for vegetation and land cover data content, data capture methods, field procedures, accuracy assessment and documentation.
- Completing a hierarchical vegetation classification system adaptable to varying goals of the signatories and improve vegetation and habitat classification and crosswalks between systems, and adhering to state and national standards for classification.
- Completing and maintaining a vegetation map of all public and private lands in California on a regional basis through interagency cooperative efforts as the basis for vegetation inventories and assessments of habitats, including detection of changes.

The Vegetation MOU Group has developed common mapping standards and identified the most essential information (attributes) to capture for each map unit (polygon or pixel), based on each organization's most important business needs. The standards can be found on the following web site: <a href="http://ceres.ca.gov/biodiversity/vegmou.html">http://ceres.ca.gov/biodiversity/vegmou.html</a>. The team has also created a crosswalk of rules for identifying vegetation types across existing classification systems. This crosswalk is an interim step until the more standardized National Vegetation Classification System is completed and adopted by public agencies.

#### INTRODUCTION

One of the purposes of this project is to test the Vegetation MOU Group's standards in a realistic mapping effort. This will help refine the standards, develop realistic ways for agencies to work together, and set the stage for improved land cover mapping throughout the state. In the long-term, the results from this project will guide future collaborative mapping efforts to cover all other parts of the state. The specific objectives of this project are to:

- Test land cover mapping standards for feasibility and cost-effectiveness;
- Develop and test a process for multiple agencies to reduce overall costs and collaborate on an integrated land cover mapping effort; and
- Combine and refine existing classification systems (i.e., USFS's CalVeg, CNPS's Manual of California Vegetation, CalFed's ERP classification) to create a hierarchical system for the inner Central Coast region consistent with the National Vegetation Classification System.

In addition to testing the Vegetation MOU Group's standards, the goal of this project from the BLM's standpoint is to provide an improved land cover GIS data set for the project area, with medium-scale data covering a larger area and fine-scale data in BLM's Clear Creek Management area and adjacent lands. The fine-scale map, in particular, will be useful in guiding management decisions in association with the Clear Creek Management Area Resource Management Plan and for adjacent areas. For example, it will produce more precise location information for specific habitats and vegetation types and the location of habitats for focal species. Also, detailed analysis may be possible on associated habitats, so that specific management issues can be addressed.

This project has benefited from the interest in its development by several cooperating agencies and organizations. Contributions from the cooperators include:

- Funding from the California Department of Fish and Game Resource Assessment Program to cover the cost of field data collection
- Funding from the Resources Legacy Group to cover cost of analyzing the field data for the vegetation classification and descriptions and for the accuracy assessment of the mapping done by the California Native Plant Society

- In kind services from the California Department of Fish and Game Vegetation Classification and Mapping Program to assist with classification and mapping of the vegetation and to maintain state and national classification and mapping standards
- Funding from BLM to cover around half the cost of the fine-scale mapping, including air photo interpretation and delineation in the pilot study area. Donation from BLM of recent digital color infrared aerial photography to assist with detailed photo interpretation of the study area.
- Funding from CalFed to cover the initial medium-scale mapping effort produced by US Forest Service and California Department of Forestry
- In kind services from the Remote Sensing Lab of the US Forest Service Region 5 office to provide full segmented imagery for the entire study area.
- Funding from The Resources Agency to fund around half of the costs of air photo interpretation and delineation in the pilot study

This report covers the project completed by the California Native Plant Society with funding from Resources Legacy Group. The five main objectives of this project are as follows:

- 1. Define standard methods for collecting vegetation data for mapping efforts and supervise/train field staff.
- 2. Systematically classify the vegetation/habitats to state and national standards.
- 3. Describe the vegetation/habitat types.
- 4. Completely organize the final vegetation data and database that will be used in the fine-scale mapping and the accuracy assessment of the fine and medium-scale mapping.
- 5. Analyze/compare accuracy of the map data.

The analysis includes a crosswalk of the fine-scale classification and map products with the medium-scale products, and a comparison of accuracy and resolution between the products. This analysis will assist in building capacity between the organizations and will guide future efforts for vegetation mapping. Further, the final vegetation classification and map products will directly apply to efforts for habitat conservation planning, modeling for rare plant and animal species, designation of rare plant communities, and restoration of habitats.

#### **METHODS**

#### Study Area

The study area is in the inner Central Coast Ranges of the Diablo Range, straddling the boundary between San Benito and Fresno Counties, California (Figure 1). Much of the area is mountainous with sloping summits and steep side slopes along the east-northeast side of the San Andreas Fault. The study area is comprised of two subareas within three USDA subsections (Miles and Goudey 1997):

- 1. A portion of Monocline Ridge, within the Westside Alluvial Fans and Terraces (262Aq) and Eastern Hills (M262Ad) ecological subsections, and
- 2. The Clear Creek Management Area and adjacent Joaquin Ridge, primarily within the Diablo Range (M262Ac) subsection and a small extent into the Eastern Hills (M262Ad) subsection.

Both areas are under the jurisdiction of the Bureau of Land Management of Hollister, California. Each area has its own unique geology and floristic composition, as described below.

The Monocline Ridge portion of the study area is approximately 5,000 acres located west of Highway 5 northwest of the town of Firebaugh in Fresno County. The Monocline Ridge study area has had a long history of cattle grazing and is actively grazed today. The majority of the area is annual grassland dominated by non-native annual grasses; however, there are several unique habitats within the area. Monocline Ridge is actually a series of sand dune peaks known as the Monvero Dunes. A theory suggests that these dunes have eroded in place from sandstone of the Miocene period. The dunes

consist of loose sand at the highest peaks and are host to a unique dune flora which includes several forb species characteristic of the Colorado and Mojave deserts (Holland 1986). Another theory by Mel Erskine, geological consultant in California, suggests that the sands have been blown in and deposited in place by the dominant storm winds coming northwesterly off the ocean. A wind driven air mass meets the coastal mountains and the velocity of the wind increases to get the same volume of air through a smaller area. The greater velocity picks up larger particles from the surface, sand size in this case. The air mass then reaches the elevation drop into the San Joaquin Valley and the air mass has more room, so the velocity drops and the heavier sand sized particles are dropped out as soon as the velocity drops. The sand dunes are on the southeast side of the topographic highs such as at Monocline Ridge, and they generally are larger near the high passes where the velocity of the wind first decreases. The finer particles remain airborne longer and are dispersed over a much larger area, such as Bakersfield (Mel Erskine, personal communication). On the lower slopes of the dunes where the soils have become consolidated are found native shrub communities. A second unique plant community within the Monocline Ridge study area is found on open barren slopes where the soils have high kaolinite (clay) content. These barrens host a unique plant association dominated by Eriogonum nudum var. indictum and Eriogonum vestitum both CNPS list 4 species (CNPS 2005).

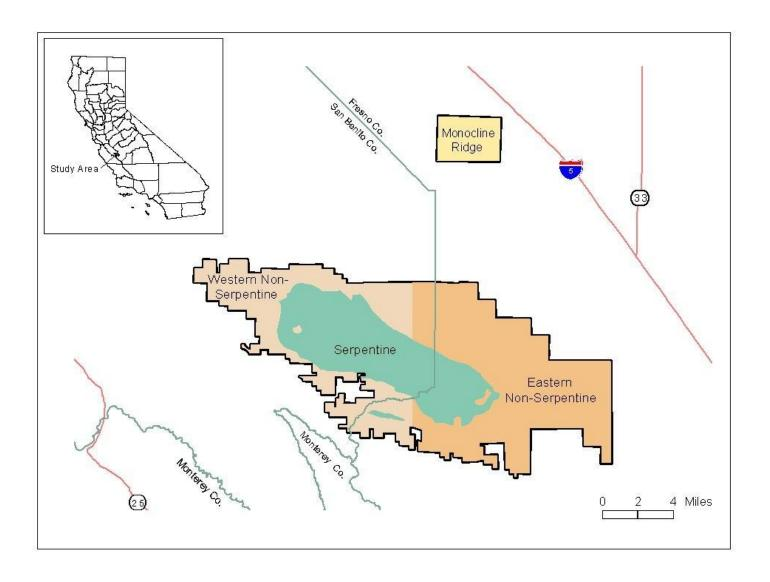
The Clear Creek Management Area and adjacent Joaquin Ridge are located in San Benito County. They are bounded by Highway 25 to the west, King City-Coalinga Road to the south, Interstate Highway 5 to the east, and Panoche Road to the north. The study area comprises approximately 100,000 acres, of which about 70,000 is the Clear Creek Management Area and about 35,000 are serpentine soils. Vegetation ranges from dense shrub land on relatively mesic non-serpentine north-facing slopes to open serpentine barrens and serpentine chaparral and woodlands, to semi-desert scrub of California Juniper, rabbitbrush, and saltbush on the eastern, driest portions of the study area.

The study area was divided by soil type and the areas are referred to as Eastern Non-serpentine, Serpentine, and Western Non-serpentine. The Eastern Non-serpentine area includes the area from Wright Mountain east along the length of Joaquin Ridge to near Donut Rocks. Further west the area also includes the nearly 1550 m Condon Peak in the south and Tucker Mountain in the far northwest. The Serpentine portion of the study area covers the central portion of the management area west of Wright Mountain to the Clear Creek drainage and north to the New Idria Mines. The Clear Creek Management Area has also had a long history of human use including mining and logging. Today it is a popular site for off-road vehicle use.

The area including and immediately surrounding the Clear Creek Management Area has elevations ranging from about 800 m adjacent to the San Benito River up to 1579 m on San Benito Mountain. Mean annual precipitation ranges from 40 to 60 cm. Snowfall is rare at the lower elevations, but it is an occasional occurrence at the higher elevations where snow may remain on the ground for a few days.

The core of the study area is known geologically as the New Idria antiform (Alexander et al. 2005). Here is exposed the largest serpentine body in the south coast ranges of California, a block of highly sheared serpentinite approximately 15 km long and 5 km wide, parallel to the San Andreas fault. This serpentinite body is in fault contact with rocks of the Franciscan complex, Great Valley sediments, and Tertiary marine and nonmarine sediments. These serpentine rocks form a dome that has been continuing to rise since the Miocene (around 11 million years ago). Numerous tectonic inclusions of Franciscan complex rocks are found within the New Idria dome and some have been recrystallized under high pressure to glaucophane schist, indicating that these rocks were forced up from depths greater than 15 to 20 km in the Franciscan subduction zone (Alexander et al 2005).

The New Idria serpentinite contains highly sheared and crushed material that consists of soft crumbly aggregates and sheets of asbestos (Coleman 1996). Chrysotile is the predominant mineral, with some lizardite, brucite, and magnetite. Within the wet weathering zone many secondary minerals, such as artinite, coalingite, hydromagnesite, and pyroaurite, are present. These minerals do not persist in well drained soils. Cinnabar (mercury) deposits were mined from 1856 to 1970 and asbestos was mined in the New Idria locality until very recently (Eckel and Myers 1946). Government regulations concerning the introduction of toxic mercury into local streams terminated the cinnabar mining (Coleman 1996).



**Figure 1.** Map of study area for vegetation classification and fine-scale mapping in the inner Central Coast Ranges.

Soils are predominately Lithic Argixerolls of the Henneke and Hentine series, Typic Argixerolls of the Atravesada Series, and other Mollisols. These soils have a cover of chaparral prevailing on steep slopes, except where they are severely eroded (Isgrig 1969, Arroues 2004). Foothill pine (*Pinus sabiniana*) trees are common, but sparse. A striking feature of the New Idria locality is large areas of severely eroded, barren land with very shallow Entisols lacking vegetative cover (Figure 2). These soils consist of a thin layer of loose serpentine detritus, commonly less than 10 cm thick, over bedrock that has been weathered soft enough to dig into with a spade. They have been mapped as rock outcrop in the soil survey of San Benito County and as asbestos in the soil survey of western Fresno County (Isgrig 1969, Arroues 2004). Moderately deep to deep Mollisols are common on the summit slopes, along with shallow Mollisols. A moderately deep clayey-skeletal, magnesic, mesic Ultic Argixeroll with open stands of Coulter pine (*Pinus coulteri*) and an understory of leather oak, (*Quercus durata*), buckbrush (*Ceanothus cuneatus*), and Mexican manzanita (*Arctostaphylos pungens*) was described near the summit of San Benito Mountain.

#### Site Selection and Sampling

A preliminary vegetation classification for the study area was developed from an existing California vegetation classification (Sawyer and Keeler-Wolf 1995) and from initial reconnaissance of the study area. The preliminary reconnaissance was completed in April 2004, by Julie Evens (CNPS), Todd Keeler-Wolf (CDFG), Diana Hickson (CDFG) and Julie Anne Delgado (BLM). This preliminary classification provided field staff with a list of actual and potential alliances and associations to look for during the course of the field season.

The primary goal of the field staff was to obtain as many replicate field samples of the different vegetation types as time and resources allowed. Survey sites were selected by subjectively identifying stands of vegetation. A "stand" is defined as vegetation that has a characteristic combination of plant species and that is similar in age and size occurring across a landscape. A stand may be a small seep measuring several square meters in size or a large brush stand measuring several acres in size. The majority of field data was collected over a 10 week period between May 4 and July 10, 2004. Another week of surveys was completed the week of July 26, 2004, and additional rapid assessments were collected during reconnaissance visit the week of April 18, 2005. Sau San and Jeanne Taylor, Vegetation Program Assistants with CNPS, conducted the majority of the field sampling. Julie Evens and Anne Klein, vegetation ecologists with CNPS, participated in three weeks of field supervision/ training, reconnaissance and field data collection, and Todd Keeler-Wolf and Diana Hickson, vegetation ecologists with CDFG, participated in four weeks of reconnaissance and data collection.

Over the course of the field season, the CNPS Rapid Assessment method was used to vegetation samples of tree, shrub and herb alliances and associations (visit www.cnps.org for the protocol descriptions and forms). The focus of the field data collection was to collect as many rapid assessments as could be completed in the accessible portions of land in the study area (Figure 3). In addition to sampling across the entire study area, four sub-areas (Tucker Mountain, San Benito Mountain, Condon Peak and Joaquin Rocks) were selected for more intensive data collection. Within these sub-areas, one week each was dedicated to collecting as many stand summaries as possible to obtain a statistically significant number of samples for each of the main vegetation types. This intensive sampling was done to gain adequate data to classify the vegetation into alliances and associations and to assess the accuracy of the test mapping project.

In addition, the sampling was done to provide the photo-interpreters with a maximum number of on the ground data points to create an accurate vegetation map. Reconnaissance surveys were collected as well as the full Rapid Assessment surveys. These shortened versions of the Rapid Assessment method were collected to provide the photo-interpreters with supplementary ground points indicating the dominant species in a stand. Note that the data collected from reconnaissance surveys are not used to develop the classification.



**Figure 2.** Juxtaposition of serpentine barrens, dense chaparral, and open coniferous woodland within the heart of the Clear Creek Management Area.

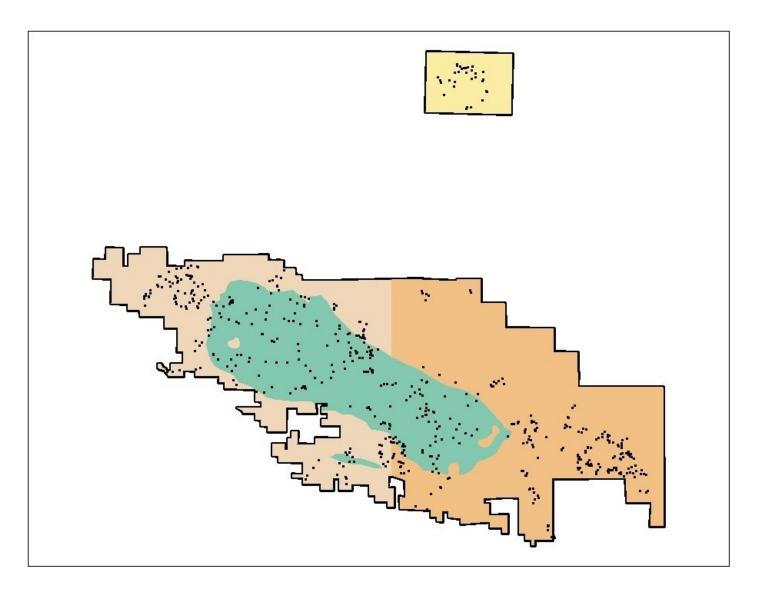


Figure 3. Map of the study area with locations of the vegetation rapid assessment surveys.

All rapid assessment surveys were collected using paper forms. The rapid assessment protocol is a concise method for collecting environmental variables, species composition, and wildlife habitat information across an entire stand of vegetation. Each assessment takes about 30-45 minutes to complete. Survey time depends on the size and accessibility of the stand.

With the Rapid Assessment protocol, data were collected on homogeneous "stands" of vegetation, which were identified by locating areas of homogeneous vegetation composition, species abundance, and site history. For each stand identified, a list of tree, shrub, and/or herb species was recorded (on average each rapid assessment list contained 12 native species and any additional non-native species). Each species was designated a height stratum (low=<0.5 m, medium=>0.5 to 5 m, and tall=>5 m), and the abundance or percent cover of each species was assessed by estimating the percentage of ground area covered by living parts. Sometimes, species were identified in more than one stratum (e.g., blue oak could be found in the low, medium and tall layers). In these instances, percent cover was estimated separately for each stratum in which the species occurred.

Throughout the field season, unknown plant specimens were identified using The Jepson Manual (Hickman 1993), A California Flora (Munz and Keck 1959), An Illustrated Field Key to the Flowering Plants of Monterey County (Matthews 1997) and a local plant list obtained from the BLM botanist. Additionally, staff from the University of California at Davis herbarium and the Jepson Herbarium helped identify unknown plant specimens.

All survey locations were recorded in Universal Transverse Mercator (UTM) and North American 1983 datum (NAD 83) using global positioning system (GPS) receivers. One GPS location was recorded within a representative location of each rapid assessment survey. When a stand was inaccessible due to distance or terrain, and the stand could be *clearly viewed*, survey data were collected remotely. GPS location was collected at each survey point and a distance and bearing to the stand center were taken. Distance to the stand was measured using a digital rangefinder. Compass bearings were true north using a declination of 16° east. GPS points were later plotted, and these points were shifted to the stand center by calculating a trigonometric equation with the distance and bearing.

Standard sets of additional variables were collected as part of all field samples. These include elevation, degree aspect, degree slope, total vegetative cover, total overstory cover, total understory cover, geologic substrate, and soil texture. Survey data were entered directly into an Access database created by CNPS. All surveys were entered manually into a standardized database in July and August 2004. Error checking of the database was conducted in the fall of 2004. The information is archived in the MS Access database for Rapid Assessment surveys. All associated data survey information is located in the RAPlots, RAPlants, RAPlants\_Analysis, RAImpacts, RAReports, and RA\_AA tables. Other tables are look-up reference tables for the functionality of the forms and data tables.

#### Fine-scale Classification Analysis

Once all the field data were entered and quality checked, the process of developing a standardized, quantitative and fine-scale classification of the study area was performed. In the following paragraphs a detailed description of the processes and methods involved are described. In brief, the phases can be summarized as follows:

- 1. Accumulate existing literature and combine into preliminary classification of vegetation types.
- 2. Target the various vegetation types using current field sampling and survey to capture all bioenvironments in the study area and fill in the gaps in the existing classification.
- 3. Analyze new plots to develop quantitative classification rules.
- 4. Bring the classification into accordance with the standardized National Vegetation Classification System (NVCS).
- 5. Develop keys and descriptions to all the alliances of the mapping area.
- 6. Existing Literature Review.

Beginning in early April 2004, information from a state California vegetation classification (Sawyer and Keeler-Wolf 1995), and other existing literature were reviewed to obtain a current view of the local vegetation with respect to the National Vegetation Classification (Grossman et al. 1998). This information was compiled into a preliminary, floristic classification of vegetation at the alliance and association levels. The initial reconnaissance of the study area in April 2004 also supplemented this classification. The initial inventory included around 50 alliances and suggested about 100 associations or phases (an informal subdivision of an association) in the mapping area. This was to be substantially revised following analysis of the samples.

## Cluster analyses for vegetation classification

Following the 2004 sampling effort by the field staff, 565 rapid assessment surveys were statistically analyzed. A team of ecologists classified the data, including Julie Evens, Diana Hickson, Todd Keeler-Wolf, and Anne Klein. The analysis of sample data was undertaken using the PC-ORD software suite of classification and ordination tools (McCune and Mefford 1997). PC-ORD performs multivariate analyses to generate order out of complex biological patterns. It can be used to objectively define groups of samples into a formalized classification of community types. Using programs such as TWINSPAN (Hill 1979), Cluster Analysis and Ordination (McCune and Mefford 1997), groups are defined by similarities in species composition and abundance.

Since plant community datasets are inherently complex and more than one environmental axis determines the heterogeneity in plant patterns, a hierarchical agglomerative Cluster Analysis technique was employed with Sorenson distance and flexible beta linkage method at -0.25 (McCune and Grace 2002). The cluster analysis technique was based on abundance (cover) values converted to seven different classes using the following modified Braun-Blanquet (1932/1951) cover categories: 1=<1%, 2=1-5%, 3=>5-15%, 4=>15-25%, 5=>25-50%, 6=>50-75%, 7=>75%. The majority of the species values fell within the first four cover classes. Prior to these analyses, data were screened for outliers (extreme values of sample units or species) using outlier analysis in PC-ORD. Outlier samples and species were removed to reduce heterogeneity and increase normality in the dataset. For samples, Sorenson distance was used for the outlier analysis. Species in less than two samples were removed. After outliers were removed from the dataset, a dendrogram was generated in the first-order cluster analysis run. This dendrogram was interpreted at group levels 6, 55 and 150 to display the main ecological groupings, the generic alliance levels, and the finest association levels, respectively.

The six ecological groupings included the following vegetation assemblages: 1) serpentine chaparral and mixed conifer, 2) chaparral, 3) riparian, pine barren, and canyon live oak, 4) desert transition, 5) blue oak, California juniper and mountain-mahogany, and 6) upland herbaceous, coastal sage, and disturbance samples.

After the main Cluster Analysis run, Indicator Species Analysis (ISA) was employed to decide objectively what group level to "cut" the dendrogram and explicitly interpret the groups. Further, ISA was used to designate species that indicate the different groups. ISA produced indicator values for each species in each of groups within the dendrogram, and these species were tested for statistical significance using a Monte Carlo technique (Dufrene and Legendre 1997). ISA was repeated at group levels for the 6 main groups of the dendrogram at 55 and 150 groups. At the 55 and 150 group levels, the analysis was evaluated to obtain the total number of significant indicator species (p-value ≤0.5) within each group level and the mean p-value for all species. Plant community names within floristic classes were applied to the samples of the different groups.

Naming conventions followed the floristic units of "associations", as defined by the National Vegetation Classification System (Grossman et al. 1998) and the California Native Plant Society (Sawyer and Keeler-Wolf 1995). An association is defined by a group of samples that have similar dominant and characteristic species in the overstory and other important and indicator species, whereby these species are distinctive for a particular environmental setting. Further, significant indicator species were drawn from the analysis and applied to the associations. A set of similar associations are grouped hierarchically to the next level in the classification, the alliance-level. For example, different types of Birchleaf Mountain-mahogany Shrubland are classified to the association level depending on the characteristic overstory and understory species (e.g., Cercocarpus betuloides-Ceanothus cuneatus-Quercus john-tuckeri as compared to Cercocarpus betuloides-Juniperus californica/Annual-Perennial Herb), while there is a Birchleaf Mountain-mahogany Alliance based on the characteristic presence of this shrub in the overstory. Associations are usually differentiated by environmental factors as well as floristic characteristics.

Each sample was revisited within the context of the cluster to which it had been assigned to quantitatively define membership rules for each association. The membership rules were defined by species constancy, indicator species, and species cover values. Upon revisiting each sample, a few samples were misclassified in earlier fusions of the cluster analysis, and these samples were reclassified based on the membership rules. Additionally, the three outlier samples and the five 2005 samples were assigned membership rules based on dominant species in the overstory.

The set of data collected throughout the study area was used as the principal means for defining the association composition and membership rules; however, pre-existing classifications and floras were consulted to locate analogous/similar classifications or descriptions of vegetation. A summary of the analysis process is provided in the following steps:

- a. Screen all sample-by-species data for outliers. Samples that were outliers in Sorenson distance and species that were in fewer than two samples were removed.
- b. Run cover category Cluster Analysis to display a more specific arrangement of samples based on species presence and abundance.
- c. Run Indicator Species Analysis (ISA) at three different group levels in the Cluster Analysis output.
- d. Settle on the final representative grouping levels to use in the preliminary labeling.
- e. Preliminarily label alliance and association for each of the samples, and denote indicator species from the ISA.
- f. Develop decision rules for each association and alliance based on review of species cover on a sample-by-sample basis.
- g. Assign final alliance and association labels for each sample and arrange in table of database.
- h. Use decision rules developed in the new data to assign alliance and association names to all analyzed data and all other samples within the dataset, including outliers.

Samples were classified first to the generic alliance-level, and then they were defined to the more specific association-level when at least three samples of similar species composition and cover were present. These designations are based on the standard floristic hierarchy of the U.S. National Vegetation Classification as supported by NatureServe (see www.naturerserve.org, NatureServe 2005). They are based on species composition, abundance, and habitat/environment. Samples were defined only at the alliance-level when less than three samples occurred in the study area. The alliance-only designations occurred in three main situations:

- 1. The alliance has been described elsewhere in the state as a widespread alliance (e.g., Fremont Cottonwood Alliance). Usually the one or two samples recorded in this project corresponded appropriately with an existing alliance definition, but the plots did not "fit" into any existing, specific association.
- 2. The alliance has been described elsewhere, but only at the alliance-level (e.g., Coulter Pine Canyon Live Oak Alliance). The one to two samples corresponded suitably with an existing alliance description, but there were not enough samples of similar constitution to define a specific association.
- 3. The alliance has been defined as a new alliance in this study area. With few samples to define this new alliance, it is seen as a provisional alliance until additional samples are recorded from this or other regions.

These circumstances lead to the point that some vegetation types were under-represented in the sampling effort. Particularly for the third situation, they may be rare types which have been considered important and described separately in the result section based on their rare edaphic environments. They are often the only representatives of rare alliances known from within the boundary of the study area, or they were the only representatives of rare alliances that are found scattered in California. In some cases, they represented unusual species groupings here-to-fore undescribed and were viewed as affording perspective into unusual vegetation types that deserve additional sampling.

## Methods for Mapping Processes

Numerous techniques are available for fine-scale mapping of vegetation. Among the most promising are those relying on delineation and attribution of vegetation patches using expert interpretation of digital (computer-screen) geo-referenced aerial photography. This is generally faster than traditional methods of manual interpretation of hard-copy aerial photos through stereoscopes. Another method is based on computer-segmentation (computer decides where the lines are drawn) of satellite images, which are then attributed by experts. As more and more emphasis is being put on standard approaches to mapping vegetation throughout California, it is important to test the efficiency and accuracy of the most likely methods to be used. In this project two of these methods will be tested and at the same time will be used to produce a detailed vegetation map of an important management area in central California.

One of the principal goals of this project is to test the efficacy of using two different approaches to mapping vegetation, and to test the draft map attribute standards agreed upon by the California Interagency Vegetation MOU Committee (further known as "The Vegetation Committee"). The latter purpose will be used to make decisions within the Vegetation Committee for future cooperative vegetation mapping projects throughout the state. The former purpose is a comparison of a computer-automated approach of defining mapping units through image segmentation developed by the US Forest Service versus a standard manual approach of "head's-up" digitizing mapping units on a computer-screen.

The underlying wishes of the US Forest Service (USFS) are to use a photo-interpreter modification of segmented imagery as a standard way to match more finely-delineated maps with a computer-

automated segmentation approach that have been implemented by the USFS for their mid-scale products. The argument for this approach is that using segmented images as a base is a more standard method to defining vegetation polygons because it is "impartial" and does not vary based on "human opinion". The counter-argument being that human interpretation of vegetation classification is important to enable incorporation of subtle distinctions of species composition, dominance by life form, phenological and topographic variance, which otherwise might be interpreted just as spectral differences by the image segmentation process. The conclusions from this study will help us decide if image segmentation is a useful technique to reduce time and photo-interpreter error in manually delineating and labeling stands based on the National Vegetation Classification System.

## Medium-scale Mapping Methodology

The medium-scale mapping classification used in this comparison is known as CalVeg. The CalVeg mapping classification is maintained and updated at the Remote Sensing Lab (RSL) of the US Forest Service in Sacramento, and it currently has 178 distinct vegetation and land use types (USFS 2002). CalVeg alliances are similar in resolution (though not always in formal definition) to those in the uppermost floristic level (Alliance) of the National Vegetation Classification hierarchy. Both are based on dominant and existing vegetation components in a given area, but mapping units stress woody economically important types and tend to aggregate or overlook vegetation that typically does not attain stands of the minimum mapping unit of 2.5 ha.

The methods for developing classified images for CalVeg mapping follow a prescribed sequence of steps including life form classification, data collection and descriptions, terrain model development, forest stand structure, field verification and map editing, and accuracy assessment.

1 ) Life form classification: Prior to modeling ecological relationships for vegetation type, a LANDSAT Thematic Mapper image, usually merged with a finer-scale satellite image such as IRS or SPOT is classified into several life forms: conifer, hardwood, mixed, shrub, wet herbaceous, dry herbaceous, barren, water, snow, agricultural and urban. Other more specific vegetation types that have unique spectral properties may be mapped at this time as well.

Image classification occurs on individual pixels, not stands. All recent work by RSL relies on a basic pixel size of 5 m. An additional step utilizes an image segmentation procedure, which delineates stand boundaries based on spectral similarities. When combined with the pixel classification, a "stand based" land cover map is produced. This map is generated through a decision rule process, which utilizes analyst-specified decision rules to label the stands or polygons, based on the membership of classified pixels. Editing is then carried out on these stands or polygons to resolve any ambiguous results for life form. This stand life form map is then used as input to the ecological terrain model.

2) Data collection and descriptions: Field and existing data collection drives the classification system to enable the development of models that predict the occurrence of existing vegetation alliances. However, the intensity of data collection and analysis is substantially lower than methods used to develop the classification, training, and accuracy assessment in this project. This process provides updated alliances for the CalVeg classification system as areas across the state are systematically mapped within regional or Ecological Unit boundaries. Field time is allocated to collect new information throughout the project's mapping boundaries, including, at the minimum, slope angle, elevation, slope aspect, and dominant species for each alliance in its varied expression throughout the mapping area. Since the mapping area of this CalVeg project included about 2.2 million acres, the actual amount of data collected in the study area (ca 100,000 acres) was limited to a few observations. In many cases, areas are "masked" in the models to exclude alliances that are restricted in extent. Alliances are then described for the general mapping area or CalVeg Zone, often with the inclusion or updating of a general dichotomous key to the alliances.

- 3) Terrain model development: In addition to floristic information, terrain variables such as elevation, slope angle, slope aspect, soil and geologic or land form type, precipitation averages, fire history, etc. are addressed in the vegetation predictive models in ARC Macro Language scripts. Models are processed separately for each of four life form types conifer, hardwood, mixed conifer/hardwood stands, and shrub. Herbaceous types are usually assessed from remotely sensed imagery corrected and edited by interpreting information from aerial photos. In cases where vegetation cannot be modeled, such as in serpentine or other edaphically defined vegetation types, ancillary data was used and superseded the model's output. Model results are analyzed for conformance with new field data and field observations. A final "run" of the model merges output from the four life form models with land cover classifications derived from edited remotely sensed data to assure the labeling of all map areas.
- 4) Forest stand structure: In addition to mapping the floristic composition, the structural characteristics of canopy closure and overstory tree size are also mapped for the tree land cover types. Stands that are mapped as conifer, hardwood, or conifer/hardwood mix are used as stratifications for independent canopy and size mapping approaches. Canopy closure is derived from a geometric optical canopy model that estimates canopy closure within each tree stand as a percent cover value. The resulting estimates of canopy closure in forested stands are evaluated using aerial photography to correct any errors in the GIS environment. Overstory tree size is generated from satellite imagery using a combination of supervised and unsupervised image classification techniques in conjunction with aerial photography. As with canopy closure, size estimates are reviewed against aerial photography to correct anomalous errors.
- 5) Field verification and final editing: Maps are provided for field reviewers and brought into the mapping area for comments and corrections that produce the final CalVeg data layers. The models are corrected and re-run, or the needed edits are made on the computer screen in ARC/INFO to produce a final CalVeg map product. The final completed map includes the results of tree crown and density models and tree size estimates. Crosswalks to the California Wildlife Habitat Relationships (WHR) and regional descriptions of the vegetation alliances are supplied with the final map products.

#### Fine-scale Mapping Methodology

The fine-scale mapping methods used to compare with the medium-scale approach described above is called "Heads-up digitizing." The process has been implemented by Aerial Information Systems (AIS), from Redlands, California. It involves a traditional air photo interpreter's technique of delineation of individual stands or "mapping units" of vegetation based on a detailed understanding of the floristic classification developed in this report. A series of steps used by the AIS photo interpreters include: Familiarization of the study area's vegetation into floristic and mapping classifications, Manual delineation of vegetation through digitally means, Use of field samples to assist photo interpretation, Attribution of Vegetation type, cover, tree height and disturbance, and final editing.

- 1) Familiarization of the study area's vegetation into floristic and mapping classifications: Photo interpreters are trained and become familiarized with the specific vegetation features of the study area through a combination of field reconnaissance and indoctrination in the details and rules of the floristic classification derived from the field data. This work is done in collaboration with the ecologists who collected and analyzed the extensive field data. Once the photo-interpreters interpret the information provided in the field reconnaissance, field data, and floristic mapping classification, they derive a mapping classification of vegetation that can be reliably and repeatably mapped.
- 2) Manual delineation of vegetation through digital means: Instead of lines being drawn in pen and ink as an overlay over an aerial photographic print, a digitally ortho-rectified copy of the aerial

photograph is displayed on the computer screen, and the AIS photo interpreter uses a mouse to digitally draw boundaries of the stands in a GIS environment, followed with attributing each polygon with a set of vegetation codes and other descriptive attributes. Additional clues to the proper labeling and delineation of the vegetation are interpreted through the use of 30 meter digital elevation models – converted to contour backdrops depicting slope characteristics (direction-steepness-position) and elevation and Digital Raster Grids – showing backdrops of a USGS 1:24,000 topographic map including approximate locations of streams, roads, and other features.

- 3) Use of field samples to assist photo interpretation: The basis for the certainty of photo interpretation of all attributes comes from the approximately 360 individual field vegetation samples that were collected specifically for this study and provided to the photo interpreters. These samples contained all the information necessary to interpret all attributes and contained an array of examples of all major vegetation types in the study zone.
- 4) Attribution of vegetation type, cover, tree height, and disturbance: Test areas are interpreted to the highest level of floristic detail possible, which for the most part equate to sub-alliance and association mapping for life forms of shrub and trees based on the classification of the vegetation detailed in this report. In addition to the vegetation type attribution, the photo interpreters defined vegetation cover (density), height, and disturbance:
  - Stand Density (density determined on the dominant life form of the alliance or association, for example if a tree type the density would describe the tree cover not the understory cover)
  - b. Stand Height (height determined on life form of alliance or association except where trees make up at least 10% of a shrub dominated association
  - c. Stand Disturbance Intensity (Values for both exotic component and land disturbance, called "cleared" as an attribute)

Attribution of these variables were accomplished by AIS using the training data provided from the field crews and on the gauging of categories based on texture, shadowing, and other cues taken from the aerial photographs. Photo interpreters used disturbance categories for exotic vegetation and clearing. These categories are based on minimum standard of visible human or human-mediated impacts each ranked as high, moderate, or low impact. The "cleared" category is attributed using a standardized ranking of disturbance by roads, mining, and bulldozer clearing based on the percentage of each polygon covered by these types of disturbance. The exotics category was attributed from the photo-interpreters knowledge of signatures of non-native grasses or larger non-native species such as tamarisk.

5) Final editing: Maps are reviewed the by vegetation ecologists in an accuracy assessment process, so that final results of accuracy are provided to the photo interpreters. The photo interpreters use the information to correct any misinterpreted vegetation types and other attributes. Crosswalks to the California Wildlife Habitat Relationships (WHR) and regional descriptions of the vegetation alliances are supplied with the final map products.

The photo interpreters had access to two different base photo imagery: high resolution (approximately 1 foot resolution or 1:12,000) color-infrared photography (CIR imagery) flown in a dry-season in June 2004, and black and white (B&W) standard digital orthophoto quarter-quadrangle (DOQQ) imagery derived from aerial photography flown in 1994 (approximately 1 meter resolution). The high resolution imagery was available for the Clear Creek Management area (around 70,000 acres), and the other imagery was available for the entire study area (of around 100,000 acres).

## Polygon Attributes and Issues of Compatibility

One of the problems in this study was that different classification systems and different attributes were used in the medium-scale and the fine-scale efforts. The medium-scale segmented approach used a CalVeg classification system (USFS 2004) and indicated additional codes for size class and density class of trees in both the CalVeg and WHR classification systems (Mayer and Laudenslayer 1985, USFS 2002).

The fine-scale approach used the Alliance and Association-level vegetation classification system is based on the National Vegetation classification system (Grossman et al., 1998), which typically operates at a finer resolution than the CalVeg classification. Further, the fine-scale photo interpretation approach used a compatible density (cover) scale for the dominant vegetation overstory, using similar rules to the CalVeg approach (WHR density scale was used), while the fine-scale effort used different height category attributes (which were not readily comparable to any of the CalVeg attributes).

In addition to floristic attributes, the fine-scale polygon attribution contained the following stand characteristics:

a) Vegetation cover: Based on minimum standard of five cover classes of dominant stratum, including the following.

```
1 = \text{Greater than } 60\%, 2 = 40-60\%, 3 = 25-40\%, 4 = 10-25\%, 5 = 2-10\%
```

b) Tree height: Based on minimum standard on five standard height classes, including the following.

$$1 = <0.5 \text{ m}, 2 = 0.5 - 2 \text{ m}, 3 = 2 - 5 \text{ m}, 4 = 5 - 15 \text{ m}, 5 = 15 - 35 \text{ m}, 6 = > 35 \text{ m}$$

c) Vegetation disturbance: Based on minimum standard of visible human or human-mediated impacts each ranked as high, moderate, or low impact.

Clearing: 
$$0 = <5\%$$
,  $1 = 5-25\%$ ,  $2 = 25-50\%$ ,  $3 = >50\%$ 

Exotics: 
$$0 = <5\%$$
,  $1 = 5-25\%$ ,  $2 = 25-50\%$ ,  $3 = >50\%$ 

The CalVeg medium-scale approach did not have a vegetation height category, but it did have canopy closure category for all tree types (defined as polygons with >10% cover of trees). The cover classes are similar to those used in the density attribute for the fine-scale approach.

Tree Cover Classes: S (Sparse Cover) = 10.0 - 24.9%, P (Open Cover) = 25.0 - 39.9%, M (Moderate Cover) = 40.0 - 59.9% D (Dense Cover)  $\geq 60\%$ , X (Not Determined) = Not Applicable

CalVeg also uses a set of size class categories for all polygons dominated by trees, used in the mid scale but not in the fine-scale approach:

1 = Seedlings (less than 1"), 2 = Saplings (1-6"), 3 = Pole (6-11"), 4 = Small (11-25"), 5 = Medium – Large (Greater than 25"), 6 = Multi Layered Medium to Large Trees over smaller trees in Densities >60%

Of course, the classification system used by the medium-scale and the fine-scale were also not completely compatible. As described above the CalVeg system has been developed stressing woody vegetation, particularly tree dominated types, while the National classification system treats all forms of vegetation woody or not, small or large size stands, equally. In order to make these systems comparable in the analysis of accuracy, the complexity of both systems was reduced and aggregated into an easily interpreted compatible system, which in this case equated to the WHR habitat classification (Mayer and Laudenslayer 1985).

### Assessing Accuracy of the Mapping Methods

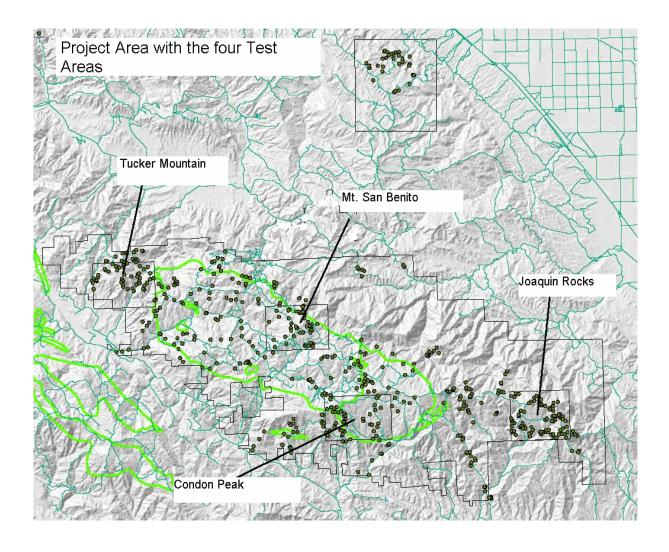
Vegetation sampling was conducted at a higher level of intensity within pilot test areas with the idea that a number of these samples would be used by CNPS and CDFG ecologists to test the accuracy of the mapping and labeling of vegetation attributes. Between 31 and 49 vegetation samples were collected and held back from the photo-interpreters, for a total of over 150 samples.

Two areas of approximately 3,500 acres (or approximately 5 ½ square miles) overlapped with both fine-scale and medium-scale efforts (see Congdon Peaks and Joaquin Rocks test areas in Figure 4). In these two test areas, a total of 80 field samples were reserved for accuracy assessment (31 in Congdon Peaks and 49 in Joaquin Rocks). These samples were conducted with the specific intention of testing of thematic accuracy on type, density, and other structural attributes, as well as spatial accuracy. Thus, somewhat more detailed notes were made by the field crews than would normally be done on a standard Rapid Assessment form.

Further, two additional test areas of approximately 3,500 acres were also selected (see Figure 4), so that AIS could additionally map the four test regions in two approaches: using their standard heads-up digitizing on DOQQs and using a finer-tuned segmentation process than the medium-scale effort produced by USFS. All four test areas were attributed by AIS in an exercise to determine the extra effort needed to meet proposed standards of the Vegetation Committee. The Team tracked the time necessary to map using both methods and for the extra attribution.

The four test areas had been selected to cover the range of variability of the different types of vegetation and mapping conditions within the larger 100,000 acre study area. They represent the local variety of the vegetation within the study, in the following areas:

- 1. Tucker Mountain: Western largely non-serpentine chaparral and oak woodland.
- 2. San Benito Mountain: Largely high elevation serpentine coniferous woodland and serpentine chaparral.
- Condon Peak: Mixture of higher elevation serpentine and non-serpentine chaparral and conifer woodland.
- 4. Joaquin Rocks: Eastern portion of the study area drier oak woodlands, non-serpentine chaparral, grasslands, and juniper scrub.



**Figure 4.** Project area showing study boundary (thin black line), four Test Areas (labeled), BLM's Management Areas (green lines), and sample points from the vegetation surveys (green dots).

## Fuzzy Logic Rules for Accuracy Assessment of Vegetation Mapping

Using a traditional method of accuracy assessment, only one possible answer (considered to be the best answer by an 'expert' in the field) is compared to the map label. However, vegetation map classes do not always lend themselves to unambiguous measurements. While a map label of *Arctostaphylos glauca-Quercus durata* may be considered absolutely correct for a particular site, a user might consider acceptable a map label of *Arctostaphylos glauca*, or if translating to a more general category Ultramafic chaparral might be considered accurate. An alternative method for evaluating map accuracy, and the one chosen for use in this assessment, is based on the use of fuzzy sets, first developed by Gopal and Woodcock (1994). With the fuzzy logic method of accuracy assessment, for each evaluation site, all map classes including the map label are assigned a ranking based on their degree of ecological similarity with the ground data. The ecological similarity is derived from the actual analysis of plot data defined by similarity values in the cluster analysis as well as similarities in life form. The numeric scoring, used in this assessment, is shown below:

- 0 = Completely wrong life form and very low ecological similarity
- 1 = Same life-form (e.g, shrub, tree, or herb-grass), not ecologically related in cluster analysis
- 2 = Same sub lifeform (e.g., tall wetland herb, short annual grass), but not necessarily ecologically related in cluster analysis) or could be different life form, but share diagnostic species or somewhat ecologically related (same super cluster)
- 3 = Same alliance or similar alliance within same meso-cluster, but diagnostic species not shared for association
- 4. = Same alliance or similar alliance within same meso-cluster and diagnostic species shared, but doesn't meet key definitions
- 5 = Perfect, meets key definitions for the vegetation type or mapping unit

Using the ground-collected data with a set of decision rules (described below), a ranking of 0 to 5 was assigned to all map classes at each evaluation site. The rankings were modified when used to compare the generic categories of WHR habitats assigned to the mid scale and the fine-scale vegetation attributes. The ecological relationships identified in the detailed data analysis were translated to the WHR categories in order to accomplish this.

**Fuzzy logic rules for disturbance:** In order to rank the other attributes fuzzy logic was used as well. To score the accuracy of the disturbance attributes exotics and clearing, the following process was enacted: If the field data matched perfectly (for example an exotic or clearing code was identified as high intensity on the ground and also interpreted for the polygon), a score of 5 was given. If a disturbance attribute was identified from both the polygon interpretation and the field sample, but the intensity noted not match, the attributed received partial credit (a score of 3). If the polygon either scored a disturbance attribute that was not seen on the ground or if one was seen on the ground but not interpreted for the polygon a score of 0 was given.

**Fuzzy logic rules for spatial accuracy:** To score the accuracy of the spatial attributes, fuzzy logic was also used. The testers used GIS to measure the degree of divergence from the vegetation stand as it was described by the field crew conducting the assessment point from the way the polygon was delineated in the mid-scale and the fine-scale delineations. The scoring system described above for under-delineation (or heterogeneity) and over-delineation was measured by estimating the percentage of polygon area that matched with the correct definition of the stand, as sketched and described by the ground-based field crew. These calculations were made "on the fly" by setting up a GIS editing session in which the addition or deletion of the appropriate portions of the polygon were digitized and the resulting area of the digitized areas were either added or subtracted from the correctly defined polygon identified in the field.

As an example; a polygon was given a score of 3 out of a possible 4 for "under-delineation" or heterogeneity if the delineated polygon included between 25 and 50% more area than the actual stand

was estimated to cover. Conversely, a polygon was given a score of 3 out of a possible 4 for "overdelineation" if the delineated polygon was between 25 and 50% smaller than the extent of the actual stand as it was described in the field. See below for additional explanation.

## Testing Spatial Accuracy of Mapping

Clearly as described, the CalVeg approach is considered a medium-scale mapping method while the AIS method is fine-scale. Therefore, the size and detail of the mapping polygons, and thus, their ability to depict actual vegetation stands are assumed to be different. A way to show the difference between the two approaches in a spatial context is to compare their capacities to capture the spatial distribution of the "on the ground" vegetation. A method was devised to assess/score delineation based on the adherence of the polygon to the description in the field sample of the particular stand reserved for accuracy assessment.

For each of the accuracy assessment points, field biologists recorded notes on location of GPS within stand (whether center, south, north, west, or east edges) and also recorded an estimate of size of stand and general position of stand (on entire slope, upper or lower portion, direction stand faced, etc.), by drawing stands on a print out of the aerial photos in the field. From these notes in addition to independent GIS analysis of the backdrop aerial photo imagery, there was a determination of how well each method interpreted the area compared to the field assessment of the stand. Two elements were devised in scoring the spatial representation. These included 1) polygon over-delineation; defined as the degree to which the polygon delineated by each method over-divided the stand on the ground, and 2) polygon heterogeneity; defined as the degree to which the polygon drawn by each method represented the actual stand of vegetation as it was described from the field sample.

Polygon Under-delineation or heterogeneity is scored using a 4-rank system:

- 4 = between 0 and 25% heterogeneous
- 3 = between 25-50% heterogeneous
- 2 = between 50 and 75% heterogeneity within polygon
- 1 = between 75 and 100% heterogeneity

Polygon Over-delineation is also scored with a 4-rank system:

- 4 = between 0 and 25% over-delineated
- 3 = between 25 and 50% polygon over-delineated
- 2 = between 50 and 75% of polygon over-delineated
- 1 = greater than 75% of polygon over-delineated

Both scores were also based on overlying the two delineation methods on top of the remotely sensed image used by the photo interpreters in a GIS session. These were matched with the location of the sample points and their descriptions on screen. Todd Keeler-Wolf and Julie Evens coded the test results independently and then cross checked their results. These test results were summarized for the medium-scale and the fine-scale approaches in the two pilot test areas (Congdon Peaks and Joaquin Rocks) where the fine-scale and the mid-scale products overlapped.

These two scores are essentially the inverse of one another. A polygon with a poor score for "under-delineation" or heterogeneity indicates the inability of the delineation to capture the variety of vegetation within it. A polygon with a poor score for "over-delineation" indicates that the method over-divided the polygon and relied too heavily on non-vegetative information that was misinterpreted to be meaningful breaks in vegetation.

### Diagnostic Key to the Alliances and Associations

A key was produced to identify all vegetation types detected in the fieldwork for the fine-scale mapping and classification project. The key provides general choices and information on the physiognomy of the vegetation and the different environments based on wetland/upland position. This approach in the key was chosen: 1) to reduce the length and redundancy that is common in dichotomous keys, and 2) to be a guide that can be easily used by non-botanists/plant ecologists. The vegetation key can be used as a stand-alone product, allowing anyone with some basic ecology background and knowledge of the main characteristic plant species to identify the vegetation. It is written from two perspectives: (1) a field team attempting to identify vegetation and (2) an office team attempting to place field samples into the proper category. Thus, heavy reliance is placed on correct identification of characteristic plant species and of estimation of cover of these species.

The key is first broken into major units based on dominant plant life-form: trees, shrubs and herbs. Within these groups, it is further divided by habit, leaf morphology, stature, etc. The key and descriptions hopefully will afford further refinement to the understanding of the Clear Creek Management Area and Joaquin Ridge from the standpoint of both classification and mapping.

## Description Writing

Following the classification analysis of field data, development of the brief association-level descriptions were written and based on field data and available literature. If alliances or habitats were defined without any associations, these also have brief descriptions in the same format as the association descriptions. In these descriptions, scientific names of plants follow Hickman (1993) and UCB (2004). Common names follow these sources and USDA (2004). The primary writers were Julie Evens, Anne Klein, and Jeanne Taylor (California Native Plant Society). Todd Keeler–Wolf and Diana Hickson (California Department of Fish and Game) reviewed and edited the descriptions. When writing the descriptions, the following standards were set:

- 1. **Dominant or co-dominant species**: Must be in at least 80 percent of the samples, with at least 30 percent relative cover in all samples.
- 2. **Consistent/Characteristic/Diagnostic species**: Must be present in at least 80 percent of the samples, with no restriction on cover.
- 3. **Abundant species**: Must be present in at least 50 percent of the samples, with an average of at least 30 percent relative cover in all samples.
- 4. **Frequently/often/usually occurring species**: Must be present in at least 50 percent of the samples, with no restriction on cover.
- 5. Infrequently occurring: present in less than 25 percent of the samples.
- 6. **Minimum sample size for classification and description**: n = 3. Descriptions of associations with fewer than three samples were attempted if (a) the association was sampled and described by previous authors or (b) the vegetation was confirmed as distinctive and repeatable based on field reconnaissance or by photo-interpretation signature.
- 7. **Open**: Used to describe individual layers of vegetation (tree, shrub, herb, or subdivisions of them) where the cover is generally less than 33 percent absolute cover
- 8. **Intermittent**: Used to describe individual layers of vegetation (tree, shrub, herb, or subdivisions of them) where there is 33-66 percent absolute cover
- 9. **Continuous**: Used to describe individual layers of vegetation (tree, shrub, herb, or subdivisions of them) where there is greater than 66 percent absolute cover
- 10. Relative cover: Refers to the amount of the surface of the stand sampled that is covered by one species (or physiognomic group) as compared to (relative to) the amount of surface of the stand covered by all species (in that group). Thus, 50 percent relative cover means that half of the total cover of all species or physiognomic groups is composed of the single species or group in question. Relative cover values are proportional numbers and, if added, total 100 percent for each stand (sample).

- 11. **Absolute cover:** Refers to the actual percentage of the ground (surface of the stand) that is covered by a species or group of species. For example, *Pinus sabiniana* covers between 5 percent and 10 percent of the stand. Absolute cover of all species or groups if added in a stand may total greater or less than 100 percent because it is not a proportional number.
- 12. **Stand:** Is the basic physical unit of vegetation in a landscape. It has no set size. Some vegetation stands are very small such as wetland seeps, and some may be several square kilometers in size such as desert or forest types. A stand is defined by two main unifying characteristics:
  - A. It has *compositional* integrity. Throughout the site, the combination of species is similar. The stand is differentiated from adjacent stands by a discernable boundary that may be abrupt or gradual.
  - B. It has *structural* integrity. It has a similar history or environmental setting, affording relatively similar horizontal and vertical spacing of plant species. For example, a hillside forest formerly dominated by the same species, but that has burned on the upper part of the slope and not the lower is divided into two stands. Likewise, a sparse woodland occupying a slope with shallow rocky soils is considered a different stand from an adjacent slope of a denser woodland/forest with deep moister soil and the same species.
- 13. **Woody plant:** Is any species of plant that has noticeably woody stems. It does not include herbaceous species with woody underground portions such as tubers, roots, or rhizomes.
- 14. **Tree:** Is a one-stemmed woody plant that normally grows to be greater than 5 meters tall.
- 15. **Shrub:** Is normally a multi-stemmed woody plant that is usually between 0.2 meters and 5 meters tall. Definitions are blurred at the low and the high ends of the height scales.
- 16. **Herbaceous plant:** Is any species of plant that has no main woody stem-development, and includes grasses, forbs, and perennial species that die-back seasonally.
- 17. **Forest:** In the National Vegetation Classification, a forest is defined as a tree-dominated stand of vegetation with 60 percent or greater cover of trees.
- 18. **Woodland:** In the National Vegetation Classification, a woodland is defined as a tree-dominated stand of vegetation with between 25 percent and 60 percent cover of trees.
- 19. Rare and endangered plants: Listed as per CNPS (2005) Online Inventory of Rare and Endangered Plants
- 20. **Conservation rank**: Listed by the state Nature Conservancy Heritage Programs. All communities were ranked, though ones without much information were ranked with a "?" after the rank to denote that this rank may change with more information, but that the best knowledge to date (sometimes personal) was used in these situations. Otherwise, hard references were used to place rank. These ranks are the "Global" and "State" ranks as seen below:
  - a. G1 and S1: Fewer than 6 viable occurrences worldwide and/or 2000 acres
  - b. **G2** and **S2**: 6-20 viable occurrences worldwide and/or 2000-10.000 acres
  - c. G3 and S3: 21-100 viable occurrences worldwide and/or 10,000-50,000 acres
  - d. G4 and S4: Greater than 100 viable occurrences worldwide and/or greater than 50,000 acres
  - e. **G5** and **S5**: Community demonstrably secure due to secure worldwide and statewide abundance
- 21. **Sample(s)**: Listed by their survey numbers from the vegetation databases, and indicated using the alpha-code CCBLM (an abbreviation for Clear Creek Bureau of Land Management). Successive numeric codes follow each of the alpha-prefixes.
- 22. **Con, Avg, Min, Max:** A species table is provided at the end of each alliance description. The Con column provides the overall constancy value for each species within all rapid assessments classified as that alliance. The constancy values are between 0 and 100. Trees, shrubs, and herbs that occurred with at least 10% constancy are listed in the table. The Avg column provides the average cover value for each species, as calculated across all samples in that alliance. The Min and Max values denote the minimum and maximum cover values of species listed in the table.

#### **RESULTS**

From the beginning of April 2004 through July 2004, 565 Rapid Assessment surveys were collected in the Central Coast study area, and 92 reconnaissance surveys were collected. In April 2005, five additional surveys were collected. In these surveys, 347 vascular plant taxa were identified. Generic names were given to vascular plant species that were not identified to the species level. Additionally, non-vascular taxa were indicated by the following general names: algae, cryptogamic crust, lichen, and moss.

Appendix 1 provides a complete list of scientific and common names for all taxa identified and analyzed in the vegetation surveys. Scientific names of the taxa were converted to alpha-numeric codes for data analyses, as recorded in the appendix. Further, each hardwood and conifer tree species was given an alpha-numeric code with three different endings based on the three different height strata where the species occurred. Tree species sampled in the tall stratum have an alpha-numeric code ending in "-t", those sampled in a medium stratum have a code ending in "-m", and those sampled in a low stratum have a code ending in "-l". For example, *Quercus douglasii* sampled in tall and low strata are coded "QUDO-t" and "QUDO-l", respectively. Records of all taxa were reviewed before the analyses, and groups of taxa that were inconsistently identified to species and genus levels were subsumed into a general name (e.g., *Erodium* sp., *Erodium botrys*, *E. brachycarpum*, and *E. moschatum* were merged into *Erodium* for the analysis).

Of the 347 plant taxa, 13 sensitive plants were observed in the vegetation surveys within the study area (Table 1). Appendix 2 describes the state and federal listing status and generalized habitat information for all 13 sensitive plants (per CNPS 2005), including two CNPS List 1B species.

Although the species below were observed in the study, they are not inclusive of all of recorded sensitive, rare species present in the study area. Six other rare plants occur in the study area: *Fritillaria agrestis, F. viridea, F. falcata Layia discoidea, Pentachaeta exilis* subsp. *aeolica,* and *Phacelia phacelioides* (per CNPS 2005 and J.A. Delgado, personal communication). Many of these species were observed in early spring of 2004. However, they were not observed in late spring when the vegetation surveys occurred, mainly because low rainfall shortened the phenology and occurrence of these species in this year of sampling.

**Table 1.** Rare plant species and number of occurrences found in vegetation surveys within the Clear Creek Management Area and adjacent lands, including the CNPS List ranking (per CNPS 2005).

Scientific Name	Common Name	Lifeform	CNPS List	n-samples
Acanthomintha lanceolata	Santa Clara thorn-mint	annual herb	List 4	5
Acanthomintha obovata subsp. obovata	San Benito thorn-mint	annual herb	List 4	7
Camissonia benitensis	San Benito evening-primrose	annual herb	List 1B	1
Calystegia collina subsp. venusta	South Coast Range morning- glory	perennial rhizomatous herb	List 4	18
Clarkia breweri	Brewer's clarkia	annual herb	List 4	1
Eriogonum nudum var. indictum	protruding buckwheat	perennial herb	List 4	13
Eriogonum umbellatum (subsp. bahiiforme)	sulphur-flower buckwheat	perennial herb	List 4	7
Eriogonum vestitum	Idria buckwheat	annual herb	List 4	7
Lessingia occidentalis	western lessingia	annual herb	List 4	1
Malacothamnus aboriginum	Indian Valley bush mallow	perennial deciduous shrub	List 1B	1
Monardella antonina subsp. benitensis	San Benito monardella	perennial rhizomatous herb	List 4	55
Solidago guiradonis	Guirado's goldenrod	perennial rhizomatous herb	List 4	16
Trichostema rubisepalum	Hernandez bluecurls	annual herb	List 4	7

The cluster analysis was produced for the 565 surveys. This included data on 22 tree-overstory types, 49 shrub-overstory types, 11 herbaceous types, and 4 cryptogam and rock/barren vegetated types. After producing a cluster analysis run on the full dataset with species abundance values, Outlier analysis was performed and three outlier samples and 82 species were removed from the dataset. Next, Indicator Species Analysis was run and six clusters were differentiated as main groups for final analysis. The main groups are summarized as follows:

- 120 samples with indicator species such as Quercus durata, Arctostaphylos glauca, Arctostaphylos pungens, Pinus coulteri, Calocedrus decurrens;
- 103 samples with indicators such as *Adenostoma fasciculatum*, *Quercus john-tuckeri*, *Garrya*;
- 99 samples with indicators such as Quercus douglasii, Bromus hordeaceus, Juniperus californica, Ericameria linearifolia, Poa secunda;
- 148 samples with indicators such as *Eriogonum fasciculatum* var. *foliolosum*, *Avena*, *Yucca whipplei*, *Artemisia californica*;
- 60 samples with indicators such as Salix breweri, Muhlenbergia asperifolia, Quercus chrysolepis, Chrysothamnus nauseosus, Pinus jeffreyi;
- 32 samples with indicators such as *Atriplex spinifera*, *Gutierrezia californica*, *Eriastrum pluriflorum*, *Chorizanthe membranacea*.

Final cluster analyses were produced at group levels 55 and 150, and all 562 samples were classified to alliance level. Out of the full dataset, 519 samples were further classified to association level. See Figure 5 for an example dendrogram from the 32 samples of the sixth group.

Final class	Sample ID Diagram (splits closest to left are ecologically more closely related than splits to right)
Eriogonum nudum var. indictum-Eriogonum vestitum	CCBLM084
Eriogonum nudum var. indictum-Eriogonum vestitum	CCBLM474
Eriogonum nudum var. indictum-Eriogonum vestitum	CCBLM496
Eriogonum nudum var. indictum-Eriogonum vestitum	CCBLM499
Eriogonum nudum var. indictum-Eriogonum vestitum	CCBLM502
Ephedra californica-Gutierrezia californica/Eriastrum pluriflorum	CCBLM472
Eriogonum fasciculatum var. polifolium/Eriastrum pluriflorum	CCBLM483
Eriogonum fasciculatum var. polifolium/Eriastrum pluriflorum	CCBLM501  -
Eriogonum fasciculatum var. polifolium/Eriastrum pluriflorum	CCBLM487
Eriogonum fasciculatum var. polifolium/Eriastrum pluriflorum	CCBLM484
Ephedra californica-Gutierrezia californica/Eriastrum pluriflorum	CCBLM477
Ephedra californica-Gutierrezia californica/Eriastrum pluriflorum	CCBLM485
Ephedra californica-Gutierrezia californica/Eriastrum pluriflorum	CCBLM500
Ephedra californica-Gutierrezia californica/Eriastrum pluriflorum	CCBLM478
Ephedra californica-Gutierrezia californica/Eriastrum pluriflorum	CCBLM480
Atriplex spinifera/Annual Herb	CCBLM473
Atriplex spinifera/Annual Herb	CCBLM489
Atriplex spinifera/Annual Herb	CCBLM492
Upland Annual-Perennial Herb	CCBLM491
Gutierrezia californica/Annual-Perennial Herb	CCBLM493
Gutierrezia californica/Annual-Perennial Herb	CCBLM488
Gutierrezia californica/Annual-Perennial Herb	CCBLM495
Upland Annual-Perennial Herb	CCBLM490
Upland Annual-Perennial Herb	CCBLM494
Upland Annual-Perennial Herb	CCBLM498
Atriplex spinifera/Annual Herb	CCBLM497
Achnatherum hymenoides (Alliance only)	CCBLM475
Rumex hymenosepalus (Alliance only)	CCBLM476
Gutierrezia californica/Annual-Perennial Herb	CCBLM479
Gutierrezia californica/Annual-Perennial Herb	CCBLM481
Ephedra californica/Annual-Perennial Herb	CCBLM482
Ephedra californica/Annual-Perennial Herb	CCBLM486

**Figure 5.** Example of the cluster analysis output showing (from right to left) the arrangement and relationship of surveys in the clustering diagram and their final association names. In the diagram, splits closest to left are ecologically more closely related than splits to right, and the different colors in the diagram indicate the alliance.

#### **CLASSIFICATION**

The final analysis substantiated 85 vegetation types to the alliance level or below. Specifically, 49 different alliances and 3 habitat types were classified, including 10 tree-dominated alliances, 29 shrubdominated alliances, and 10 herbaceous-dominated alliances. Of these alliances, 63 associations were additionally defined, including 17 tree-dominated associations, 37 shrub-dominated associations, 4 herbaceous-dominated associations, and 4 cryptogam-dominated or sparsely vegetated associations. See complete list of alliances and associations in Table 2. While some alliances/associations may have little data available for the classification and description, they have been provisionally defined for three different reasons:

- 1. To be established as types *in situ* and compared to other areas where the plant community is more common,
- 2. To be represented as rare communities to be compared to other similar locations, especially the wetland associations, and
- 3. So future projects can benefit from the definitions of alliances and associations in this project.

By providing as much information as possible in the classification and descriptions, it is hoped that future research and management efforts could build upon this framework of vegetation classification in the Central Coast and in other areas with serpentine outcrops.

This project has attempted to describe all the vegetation types in the study area, though it is possible that additional alliance and association characteristics could come out through further research after this project. Additional sampling and classification could be allocated to vegetation with an abundant herbaceous component, especially during a spring that follows early and continuous winter rains along with cool temperatures. At this time, some associations included the terms "Annual-Perennial Herb" or "Annual Herb" to denote the significantly herbaceous nature to the understory of certain associations. These common names have been similarly defined in other existing classifications (e.g., Allen et al. 1989), using a general term for grasses and herbs in the understory.

In reviewing the classification, a number of rare vegetation types exist in the region with respect to the state and national classification. Rarity in vegetation is primarily based on the number of occurrences worldwide and statewide and/or the amount of area covered worldwide and statewide. Table 3 provides a list of 39 vegetation types that are of highest rarity in the study area, including 9 tree associations, 24 shrub alliances/associations, and 3 herbaceous alliances/associations, and 3 sparsely vegetated associations. This accounts for around 45% of the vegetation types described in this project.

Regardless of rarity, almost 90% of the plant communities in the study area have impact by off-road vehicles and/or non-native plant species (Table 4). The most common impact is competition from non-native plant species, though off-road vehicles have observably impacted at least 35% of the vegetation type. Figure 6 provides a descriptive view of the impact of off-road vehicles, including disturbance of native plant species and erosion, which occurred particularly within the rare serpentine habitats

**Table 2.** Vegetation classification and geology in the study area of Clear Creek Management Area, Joaquin Ridge, and Monocline Ridge in San Benito and W Fresno Counties, California. Geology codes where vegetation types occur are translated as follows: ALLU = alluvium, SAND = sandstone, SETU = sedimentary (type unknown), SERP = serpentine, SHAL = shale, SLAT = slate

Alliance	Association	n-samples	Geology
Tree-Overstory			
Conifer Alliances			
Pinus coulteri			
	Pinus coulteri-Calocedrus decurrens/Quercus durata- Arctostaphylos glauca	14	SERP
	Pinus coulteri-Calocedrus decurrens/Rhamnus tomentella/Aquilegia eximia	5	SERP, SETU
	Pinus coulteri-Calocedrus decurrens-Pinus jeffreyi/Quercus durata	6	SERP
	Pinus coulteri-Pinus sabiniana/Quercus durata- Arctostaphylos pungens	20	SERP
	Pinus coulteri/Arctostaphylos glauca Pinus coulteri/Quercus durata	4 7	SERP, SETU SERP
Dinus soultori Ou		1	SERP
Pinus coulteri-Que		2	CEDD CETH
Pinus ioffrovi	Alliance only	2	SERP, SETU
Pinus jeffreyi	Alliance only	2	SERP
Pinus sabiniana	Pinus sabiniana/Juniperus californica/Annual-Perennial Herb	7	SETU
Hardwood Evergro			
Quercus chrysole	•		
	Alliance only	7	SERP, SETU
Quercus wislizeni	Alliance only	1	SETU
Quercus wislizeni	-Quercus chrysolepis		OLIO
Quereus Wishzein	Quercus wislizeni-Quercus chrysolepis	5	SERP, SETU, SHAL
Hardwood Decidu	ous Alliances		OT II ALL
Populus fremontii			'
•	Alliance only	1	ALLU
Quercus douglasi			
_	Quercus douglasii-Pinus sabiniana/Cercocarpus betuloides	6	SETU
	Quercus douglasii-Quercus wislizeni-Pinus sabiniana	1	SERP
	Quercus douglasii/Annual-Perennial Herb	3	SERP, SETU
	Quercus douglasii/Ceanothus cuneatus	4	SETU
	Quercus douglasii/Ericameria linearifolia-Juniperus	37	SERP, SETU
	californica Quercus douglasii/Eriogonum fasciculatum/Annual-Perennial	4	SETU
	Herb Quercus douglasii/Juniperus californica-Cercocarpus	14	SETU
	betuloides Quercus douglasii/Juniperus californica-Quercus john- tuckeri	11	SERP, SETU
Quercus lobata			
	Alliance only	1	SERP
Shrub-Overstory			
Chaparral Alliance			
Adenostoma fasc			
	Adenostoma fasciculatum (pure)	17	SETU

Alliance	Association	n-samples	Geology
	Adenostoma fasciculatum Serpentine	12	SERP
Adenostoma fasc	iculatum-Arctostaphylos glauca		
	Adenostoma fasciculatum-Arctostaphylos glauca Serpentine	10	SERP
	Adenostoma fasciculatum-Arctostaphylos glauca-Salvia	3	SETU
A .l (	mellifera		
Adenostoma tasc	iculatum-Salvia mellifera	4	05711
A ( = - ( = -                                     -   -                       -                       -	Alliance only	1	SETU
Arctostaphylos g		47	OEDD
0	Arctostaphylos glauca-Quercus durata/Pinus sabiniana	17	SERP
Ceanothus cunea		0	OFTU
0	Alliance only	2	SETU
Ceanothus leuco			05711
	Alliance only	2	SETU
Cercocarpus betu			
	Cercocarpus betuloides-Ceanothus cuneatus-Quercus john-	10	SERP, SETU
	tuckeri Cercocarpus betuloides-Juniperus californica/Annual-	11	SERP, SETU
	Perennial Herb	11	JENI, JEIU
Cercocarpus betu	lloides-Eriogonum fasciculatum		
	Alliance only	1	SERP
Prunus ilicifolia	· ····································		
. rando monona	Alliance only	2	SETU
Prunus virginiana		_	OLIO
Tranco viiginiano	Alliance only	0	SETU
Quercus berberid		O	OLIO
Quercus berberia	Alliance only	1	SETU
Quercus john-tuc	·	'	SLIU
Quercus joini-tuc	Alliance only	2	SLAT
	Quercus john-tuckeri-Adenostoma fasciculatum	5	SERP, SETU
		22	SERP, SETU SETU
	Quercus john-tuckeri-Juniperus californica-Ericameria linearifolia	22	SEIU
	Quercus john-tuckeri-Juniperus californica-Fraxinus dipetala	5	SERP, SETU
	Quercus john-tuckeri-Quercus wislizeni-Garrya flavescens	6	SETU, SHAL
	<b>, ,</b>		, -
Quercus durata			
	Quercus durata/Pinus sabiniana	8	SERP
	Quercus durata-Adenostoma fasciculatum-Quercus wislizeni	4	SETU
	Quercus durata-Arctostaphylos glauca/Pinus sabiniana	29	SERP
	Quercus durata-Arctostaphylos glauca/Pinus sabiniana	29	SETU
	Quercus durata-Arctostaphylos glauca-Garrya	1	SERP
	congdonii/Melica torreyana		
	Quercus durata-Arctostaphylos pungens/Pinus sabiniana	11	SERP
	Quercus durata-Cercocarpus betuloides	4	SERP
Coastal Sage Scr	ub Alliances		
Artemisia californ	nica		
	Artemisia californica-Lepidospartum squamatum/Annual Herb	2	ALLU, SETU
	Artemisia californica-Malacothamnus aboriginum	1	SETU
	Artemisia californica/Annual Herb	4	SETU
Artemisia californ	nica-Eriogonum fasciculatum	7	52.0
Ai terrisia tamen	Artemisia californica-Eriogonum fasciculatum-Ephedra	8	SETU
	californica	J	OLIO
Artemisia californ	nica-Salvia mellifera		
	Alliance only	1	SETU
	•		=

Alliance	Association	n-samples	Geology
Lotus scoparius		_	
	Alliance only	1	SETU
Lupinus albifrons		4	OFTU
Salvia mellifera	Alliance only	1	SETU
Saivia illellilera	Salvia mellifera-Eriogonum fasciculatum var. foliolosum -	5	SETU
	Eriodictyon tomentosum	3	OLIO
Desert Scrub And	Desert Transition Alliances		
Atriplex spinifera			
	Atriplex spinifera/Annual Herb	4	SAND, SETU
Chrysothamnus r			
	Alliance only	1	SERP
	Chrysothamnus nauseosus-Juniperus californica/Annual- Perennial Herb	11	SETU
Ephedra californi		_	
	Ephedra californica/Annual-Perennial Herb	2	SETU SAND SETU
	Ephedra californica-Gutierrezia californica/Eriastrum pluriflorum	6	SAND, SETU
	Eriogonum fasciculatum var. foliolosum /Annual Herb	13	SERP, SETU
	Eriogonum fasciculatum var. foliolosum-Juniperus	17	SERP, SETU
	californica/Annual-Perennial Herb		
	Eriogonum fasciculatum var. foliolosum-Yucca	28	SERP, SETU
	whipplei/Annual-Perennial Herb Eriogonum fasciculatum var. polifolium/Eriastrum pluriflorum	4	SETU
Eriogonum heern		•	00
· ·	Alliance only	1	ALLU
Eriogonum wrigh			
	Eriogonum wrightii-Eriophyllum confertiflorum/Monardella	3	SERP, SETU
	antonina subsp. benitensis	_	OEDD OETH
	Eriogonum wrightii-Juniperus californica/Annual-Perennial Herb	5	SERP, SETU
Gutierrezia califo			
	Gutierrezia californica/Annual-Perennial Herb	5	SETU, SLAT
Juniperus califori			
	Juniperus californica-Ericameria linearifolia/Annual- Perennial Herb	13	SETU
	Juniperus californica-Fraxinus dipetala-Ericameria	5	SETU
	linearifolia/Annual-Perennial Herb	Ü	02.0
Riparian Scrub Al			
Baccharis salicifo			
	Baccharis salicifolia-Lepidospartum squamatum-Hazardia	2	SETU, ALLU
Salix breweri	squarrosa		
Jana Diewen	Salix breweri/Muhlenbergia asperifolia	12	SERP, SETU
Tamarix sp.	Gain Di Gwel (riviariich) bergia asperii Olia	12	JEINI, JEIU
	Alliance only	1	ALLU
Herbaceous			
	nd Coast Range Grasslands		
Elymus multisetu			
	Alliance only	1	SERP
Eriogonum nudui			
	Eriogonum nudum var. indictum-Eriogonum vestitum	5	SETU, SLAT

Upland Annual-Perennial Herbaceous		
Habitat only	18	SERP, SETU, SLAT
Vulpia microstachys		
Vulpia microstachys-Plantago erecta	1	SETU
Upland Desert Grasslands		
Achnatherum hymenoides		_
Alliance only	1	DUNE
Rumex hymenosepalus		
Alliance only	1	SETU
Wet Meadow Alliances		
Carex sp.		_
Carex spJuncus mexicanus-Leymus triticoides	3	SERP, SETU
Eleocharis macrostachya		
Alliance only	2	SERP
Juncus mexicanus		
Juncus mexicanus	2	SERP, SETU
Phragmites australis		
Alliance only	1	SERP
Typha latifolia		
Alliance only	2	SERP, SETU
Serpentine Vernal Pool		
Habitat only (placeholder)	0	SERP
Rock/Barren		
Lichen-Moss		
Habitat only	2	SERP, SETU
Sparsely Vegetated		
Pinus coulteri Barren	2	SERP
Pinus jeffreyi-Pinus sabiniana Barren	7	SERP
Pinus sabiniana-Pinus coulteri Barren	4	SERP

**Table 3.** List of high priority vegetation types in the study area based on their global and state rankings. See section on description writing for an explanation of the rankings.

Lifeform	Rank	Alliance or Association Name
Tree-Overs		
	G2S2	Pinus coulteri-Calocedrus decurrens/Rhamnus tomentella/Aquilegia eximia Association
	G2S2	Pinus coulteri-Calocedrus decurrens-Pinus jeffreyi/Quercus durata Association
	G3S3	Pinus coulteri/Arctostaphylos glauca Association
	G3S3	Pinus coulteri/Quercus durata Association
	G3S3	Pinus coulteri-Calocedrus decurrens/Quercus durata-Arctostaphylos glauca Association
	G3S3	Pinus coulteri-Pinus sabiniana/Quercus durata-Arctostaphylos pungens Association
	G3S3	Pinus sabiniana/Juniperus californica/Annual-Perennial Herb Association
	G3S3	Quercus douglasii/Juniperus californica-Cercocarpus betuloides Association
	G3S3	Quercus douglasii/Juniperus californica-Quercus john-tuckeri Association
Shrub-Ove	erstory	
	G2S2	Artemisia californica-Malacothamnus aboriginum Association
	G2S2	Ephedra californica-Gutierrezia californica/Eriastrum pluriflorum Association
	G2S2	Eriogonum fasciculatum var. polifolium/Eriastrum pluriflorum Association
	G2S2	Eriogonum heermannii Alliance
	G2S2	Eriogonum wrightii-Eriophyllum confertiflorum/Monardella antonina subsp. benitensis Association
	G2S2	Quercus durata-Arctostaphylos pungens/Pinus sabiniana Association
	G2S2	Salix breweri/Muhlenbergia asperifolia Association
	G3S3	Adenostoma fasciculatum-Arctostaphylos glauca Serpentine Association
	G3S3	Arctostaphylos glauca-Quercus durata/Pinus sabiniana Association
	G3S3	Artemisia californica-Lepidospartum squamatum/Annual grass-herb Association
	G3S3	Artemisia californica-Eriogonum fasciculatum-Ephedra californica Association
	G3S3	Atriplex spinifera/Annual Herb Association
	G3S3	Baccharis salicifolia-Lepidospartum squamatum-Hazardia squarrosa Association
	G3S3	Cercocarpus betuloides-Ceanothus cuneatus-Quercus john-tuckeri Association
	G3S3	Ephedra californica/Annual-Perennial Herb Association
	G3S3	Eriogonum fasciculatum var. foliolosum-Juniperus californica/Annual-Perennial Herb Association
	G3S3	Eriogonum wrightii-Juniperus californica/Annual-Perennial Herb Association
	G3S3	Juniperus californica-Fraxinus dipetala-Ericameria linearifolia/Annual-Perennial Herb Association
	G3S3	Quercus durata-Arctostaphylos glauca-Garrya congdonii/Melica torreyana Association
	G3S3	Quercus john-tuckeri-Adenostoma fasciculatum Association
	G3S3	Quercus john-tuckeri-Juniperus californica-Ericameria linearifolia Association
	G3S3	Quercus john-tuckeri-Juniperus californica-Fraxinus dipetala Association
	G3S3	Quercus john-tuckeri-Quercus wislizeni-Garrya flavescens Association
	G3S3	Salvia mellifera-Eriogonum fasciculatum var. foliolosum-Eriodictyon tomentosum Association
Herbaceou	ıs	
	G2S2	Eriogonum nudum var. indictum-Eriogonum vestitum Association
	G2S2	Rumex hymenosepalus Alliance
	G2S2-	Upland Annual-Perennial Herbaceous Habitat
	G4S4	Caray an Junaya mayiganya Laymya tritigaidaa Acacajatian
Rock/Barre		Carex spJuncus mexicanus-Leymus triticoides Association
	G2S2	Pinus coulteri Barren Association
	G2S2	Pinus jeffreyi-Pinus sabiniana Barren Association
	G2S2	Pinus sabiniana-Pinus coulteri Barren Association

**Table 4.** Vegetation types impacted by off-road vehicle (ORV) and non-native species impacts in the study area including Clear Creek Management Area, Joaquin Ridge, and Monocline Ridge.

Alliance	Association	ORV	Non- Native
Tree-Overstory			
Pinus coulteri	Pinus coulteri-Calocedrus decurrens/Quercus durata-Arctostaphylos glauca	Х	
Pinus coulteri	Pinus coulteri-Calocedrus decurrens/Rhamnus tomentella/Aquilegia eximia	X	Χ
Pinus coulteri	Pinus coulteri-Calocedrus decurrens-Pinus jeffreyi/Quercus durata	X	
Pinus coulteri	Pinus coulteri-Pinus sabiniana/Quercus durata-Arctostaphylos pungens	X	
Pinus coulteri	Pinus coulteri/Arctostaphylos glauca	X	
Pinus coulteri	Pinus coulteri/Quercus durata	X	
Pinus jeffreyi	Alliance only	X	
Pinus sabiniana	Pinus sabiniana/Juniperus californica/Annual-Perennial Herb		Χ
Populus fremontii	Alliance only		Χ
Quercus chrysolepis	Alliance only	X	Χ
Quercus douglasii	Quercus douglasii-Pinus sabiniana/Cercocarpus betuloides		Χ
Quercus douglasii	Quercus douglasii-Quercus wislizeni-Pinus sabiniana		Χ
Quercus douglasii	Quercus douglasii/Annual-Perennial Herb		Χ
Quercus douglasii	Quercus douglasii/Ceanothus cuneatus		Χ
Quercus douglasii	Quercus douglasii/Ericameria linearifolia-Juniperus californica	X	Χ
Quercus douglasii	Quercus douglasii/Eriogonum fasciculatum/Annual-Perennial Herb		Χ
Quercus douglasii	Quercus douglasii/Juniperus californica-Cercocarpus betuloides		Χ
Quercus douglasii	Quercus douglasii/Juniperus californica-Quercus john-tuckeri	X	Χ
Quercus lobata	Alliance only		Χ
Quercus wislizeni-Quercus chrysolepis	Quercus wislizeni-Quercus chrysolepis	X	Χ
Shrub-Overstory			
Adenostoma fasciculatum	Adenostoma fasciculatum		Х
Adenostoma fasciculatum	Adenostoma fasciculatum Serpentine	X	Χ
Adenostoma fasciculatum-Arctostaphylos glauca	Adenostoma fasciculatum-Arctostaphylos glauca Serpentine	X	X
Adenostoma fasciculatum-Arctostaphylos glauca	Adenostoma fasciculatum-Arctostaphylos glauca-Salvia mellifera		Χ
Arctostaphylos glauca	Arctostaphylos glauca-Quercus durata/Pinus sabiniana	X	
Artemisia californica	Artemisia californica-Lepidospartum squamatum/Annual Herb		Χ
Artemisia californica	Artemisia californica-Malacothamnus aboriginum		Χ
Artemisia californica	Artemisia californica/Annual Herb		Χ
Artemisia californica-Eriogonum fasciculatum	Artemisia californica-Eriogonum fasciculatum-Ephedra californica		Χ
Artemisia californica-Salvia mellifera	Alliance only		Χ

Alliance	Association	ORV	Non- Native
Atriplex spinifera	Atriplex spinifera/Annual Herb	Х	Х
Baccharis salicifolia	Baccharis salicifolia-Lepidospartum squamatum-Hazardia squarrosa		Χ
Ceanothus cuneatus	Alliance only		Χ
Ceanothus leucodermis	Alliance only	Χ	Χ
Cercocarpus betuloides	Cercocarpus betuloides-Ceanothus cuneatus-Quercus john-tuckeri		Χ
Cercocarpus betuloides	Cercocarpus betuloides-Juniperus californica/Annual-Perennial Herb		Χ
Cercocarpus betuloides-Eriogonum fasciculatum	Alliance only		Χ
Chrysothamnus nauseosus	Chrysothamnus nauseosus-Juniperus californica/Annual-Perennial Herb	Χ	Χ
Ephedra californica	Ephedra californica/Annual-Perennial Herb		Χ
Ephedra californica	Ephedra californica-Gutierrezia californica/Eriastrum pluriflorum	Χ	Χ
Eriogonum fasciculatum	Eriogonum fasciculatum var. foliolosum/Annual Herb	Χ	Χ
Eriogonum fasciculatum	Eriogonum fasciculatum var. foliolosum-Juniperus californica/Annual-Perennial Herb		Χ
Eriogonum fasciculatum	Eriogonum fasciculatum var. foliolosum-Yucca whipplei/Annual-Perennial Herb		Χ
Eriogonum fasciculatum	Eriogonum fasciculatum var. polifolium/Eriastrum pluriflorum	Х	Χ
Eriogonum heermannii	Alliance only		Χ
Eriogonum wrightii	Eriogonum wrightii-Eriophyllum confertiflorum/Monardella antonina subsp. benitensis		Χ
Eriogonum wrightii	Eriogonum wrightii-Juniperus californica/Annual-Perennial Herb		Χ
Gutierrezia californica	Gutierrezia californica/Annual-Perennial Herb		Χ
Juniperus californica	Juniperus californica-Ericameria linearifolia/Annual-Perennial Herb		Χ
Juniperus californica	Juniperus californica-Fraxinus dipetala-Ericameria linearifolia/Annual-Perennial Herb		Χ
Lotus scoparius	Alliance only		Χ
Lupinus albifrons	Alliance only		Χ
Prunus ilicifolia	Alliance only		Χ
Quercus durata	Quercus durata/Pinus sabiniana	Х	
Quercus durata	Quercus durata-Adenostoma fasciculatum-Quercus wislizeni	Χ	
Quercus durata	Quercus durata-Arctostaphylos glauca/Pinus sabiniana	Х	Χ
Quercus durata	Quercus durata-Arctostaphylos pungens/Pinus sabiniana	Х	
Quercus durata	Quercus durata-Cercocarpus betuloides		Χ
Quercus john-tuckeri	Quercus john-tuckeri-Adenostoma fasciculatum	X	Χ
Quercus john-tuckeri	Quercus john-tuckeri-Juniperus californica-Ericameria linearifolia		Χ
Quercus john-tuckeri	Quercus john-tuckeri-Juniperus californica-Fraxinus dipetala	Х	Х
Quercus john-tuckeri	Quercus john-tuckeri-Quercus wislizeni-Garrya flavescens	X	X
Salix breweri	Salix breweri/Muhlenbergia asperifolia	X	
Salvia mellifera	Salvia mellifera-Eriogonum fasciculatum var. foliolosum -Eriodictyon tomentosum	•	Х
Tamarix	Alliance only		X

Alliance	Association	ORV	Non- Native
Achnatherum hymenoides	Alliance only		Х
Carex sp.	Carex spJuncus mexicanus-Leymus triticoides		Χ
Elymus multisetus	Alliance only		Χ
Eriogonum nudum	Eriogonum nudum var. indictum-Eriogonum vestitum		Χ
Juncus mexicanus	Juncus mexicanus		Χ
Rumex hymenosepalus	Alliance only		Χ
Upland Annual-Perennial Herbaceous	Habitat only		Χ
Serpentine Vernal Pool Habitat	Habitat only		Χ
Vulpia microstachys	Vulpia microstachys-Plantago erecta		Χ
Rock/Barren			
Lichen-Moss	Habitat only		Х
Sparsely vegetated	Pinus coulteri Barren	X	
Sparsely vegetated	Pinus jeffreyi-Pinus sabiniana Barren	X	
Sparsely vegetated	Pinus sabiniana-Pinus coulteri Barren	X	



**Figure 6.** Off-road vehicle impacts in study area, particularly in the sparsely vegetated areas of the Foothill Pine - Coulter Pine Barrens.

#### **CROSSWALKS TO OTHER CLASSIFICATIONS**

The term "crosswalk" is commonly used in vegetation classification and mapping, referring to the development of relationships between different classification systems. The need for crosswalks arises when there is more than one classification system in use for a given area. The crosswalk produced for this project (Appendix 3) relates the principle state and national classification (c.f. Sawyer and Keeler-Wolf 1995) to the US Forest Service classification of CalVeg (USFS 2002) and to the California Wildlife Habitat Relationships or CWHR (Mayer and Laudenslayer 1988). The CalVeg classification was used in the medium-scale mapping effort, and the CWHR is a common habitat typing system that is used in the state.

It is important to note that crosswalks are never exactly precise. Assuming that classifications arise independently, the meaning of one classification unit may not always completely encompass or be nested within the other classification unit(s) to which it is being related. Choices need to be made about those classification units that are partially included within two or more types of another classification system. For example, CalVeg's classification type of "ultramafic mixed shrub" includes many associations and alliances of serpentine chaparral of the National Vegetation Classification. Likewise, the Wildlife Habitat Relationships (WHR) classification unit of "coastal sage scrub" actually includes many vegetation alliances.

The complexity and uncertainty of such relationships arise not only from independent evolution of classifications, but also from their imprecise definitions, without quantitative rules for proper interpretation. The best crosswalks are those that have been developed with a good understanding of the meaning and definitions of each classification system.

### ASSESSMENT OF THE ASSOCIATED MAPPING EFFORTS

Table 5 provides a general summary of the types of vegetation attributed in each mapping effort within the two test areas. In comparing the vegetation or habitat types attributed, the medium-scale effort had fewer delineations of polygon and fewer types of vegetation as compared to the fine-scale effort. Specifically, the medium-scale effort had 10 habitat types that were mapped in 525 polygons of the two test areas, while the fine-scale effort had 35 alliances or habitats within which 42 associations (divisions of alliances) were mapped in 1231 polygons. Since the two test areas have a combined area of 6,501 acres, the size of the polygons representing vegetation is around 12.4 acres per polygon for the medium-scale in these two test areas, versus 5.3 acres per polygon of vegetation for the fine-scale (more than two times the size for polygons in the medium-scale).

**Table 5.** The type and number of vegetation attributes (habitats, alliances, and/or associations) used in the two mapping efforts within the test areas of Congdon Peaks and Joaquin Rocks.

USFS CalVeg	Count	AIS Alliance	Association	Count
Barren	17	Barren	Barren with Lichen and Moss	42
Chamise	42	Barren	Barren with Pinus sabiniana-Pinus coulteri	54
Lower Montane	41			104
Mixed Chaparral		Bigberry Manzanita	Arctostaphylos glauca-Quercus durata/Pinus sabiniana	
Annual Grasses/Forbs	56	Birchleaf Mountain Mahogany	Cercocarpus betuloides Alliance	4
Coulter Pine	15	Birchleaf Mountain Mahogany	Cercocarpus betuloides-Ceanothus cuneatus- Quercus john-tuckeri	32
Gray Pine	19	Black Sage	Salvia mellifera-Eriogonum fasciculatum var. foliolosum-Eriodictyon tomentosum	3
Blue Oak	275	Blue Oak	Quercus douglasii Alliance	6
California Sagebrush	50	Blue Oak	Quercus douglasii/Annual-Perennial Herb	27
Water	1	Blue Oak	Quercus douglasii/Ceanothus cuneatus	21
Unknown	9	Blue Oak	Quercus douglasii/Ericameria linearifolia- Juniperus californica	108
Total polygon number	525	Blue Oak	Quercus douglasii/Eriogonum fasciculatum/Annual-Perennial Herb	39
		Blue Oak	Quercus douglasii/Juniperus californica- Cercocarpus betuloides	2
		Blue Oak	Quercus douglasii/Juniperus californica- Quercus john-tuckeri	52
		Blue Oak	Quercus douglasii-Pinus sabiniana/Cercocarpus betuloides	3
		Blue Oak	Quercus douglasii-Quercus wislizeni-Pinus sabiniana	2
		Brewer Willow	Salix breweri/Muhlenbergia asperifolia	1
		California	Eriogonum fasciculatum var.	36
		Buckwheat	foliolosum/Annual Herb	
		California	Eriogonum fasciculatum var. foliolosum-	78
		Buckwheat	Juniperus californica/Annual-Perennial Herb	40
		California Buckwheat	Eriogonum fasciculatum var. foliolosum-Yucca whipplei/Annual-Perennial Herb	43
		California Juniper	Juniperus californica-Ericameria linearifolia/Annual-Perennial Herb	38
		California Juniper	Juniperus californica-Fraxinus dipetala- Ericameria linearifolia/Annual-Perennial Herb	10
		California Sagebrush	Artemisia californica/Annual Herb	2
		California Sagebrush - Buckwheat	Artemisia californica-Eriogonum fasciculatum- Ephedra californica	5
		Canyon Live Oak	Quercus chrysolepis Alliance only	2
		Chamise	Adenostoma fasciculatum Alliance	2
		Chamise	Adenostoma fasciculatum	9
		Chamise	Adenostoma fasciculatum Serpentine	19
		Chamise - Bigberry Manzanita	Adenostoma fasciculatum-Arctostaphylos glauca Serpentine	93

USFS CalVeg	Count	AIS Alliance	Association	Count
		Chamise - Bigberry	Adenostoma fasciculatum-Arctostaphylos	64
		Manzanita	glauca-Salvia mellifera	
		Coulter Pine	Pinus coulteri/Arctostaphylos glauca	13
		Coulter Pine	Pinus coulteri/Quercus durata	9
		Coulter Pine	Pinus coulteri-Calocedrus decurrens/Quercus durata-Arctostaphylos glauca	2
		Gray Pine	Pinus sabiniana/Juniperus californica/Annual- Perennial Herb	9
		Hollyleaf Cherry	Prunus ilicifolia Alliance only	4
		Interior Live Oak	Quercus wislizeni Alliance	4
		Interior Live Oak - Canyon Live Oak	Quercus wislizeni-Quercus chrysolepis	20
		Leather Oak	Quercus durata Alliance	1
		Leather Oak	Quercus durata/Pinus sabiniana	5
		Leather Oak	Quercus durata-Adenostoma fasciculatum- Quercus wislizeni	13
		Leather Oak	Quercus durata-Arctostaphylos glauca/Pinus sabiniana	49
		Leather Oak	Quercus durata-Arctostaphylos pungens/Pinus sabiniana	8
		Lichen-Moss	Lichen Moss Habitat only	1
		Mexican Rush	Juncus mexicanus	1
		Mulefat	Baccharis salicifolia-Lepidium squamatum- Hazardia squarrosa	1
		River- Lake Flats	Riverine - Lacustrine Habitat only	2
		Rubber Rabbitbrush	Chrysothamnus nauseosus-Juniperus californica/Annual-Perennial Herb	17
		Serpentine Barrens	Serpentine Barrens Habitat only	10
		Silver Bush Lupine	Lupinus albifrons Alliance only	1
		Small Fescue	Vulpia microstachys-Plantago erecta	1
		Tucker Oak	Quercus john-tuckeri Alliance	3
		Tucker Oak	Quercus john-tuckeri-Adenostoma fasciculatum	10
		Tucker Oak	Quercus john-tuckeri-Juniperus californica- Ericameria linearifolia	38
		Tucker Oak	Quercus john-tuckeri-Juniperus californica- Fraxinus dipetala	13
		Tucker Oak	Quercus john-tuckeri-Quercus wislizeni- Garrya flavescens	6
		Annual-Perennial Herbaceous	Upland Annual-Perennial Herbaceous Habitat only	67
		Urban - Developed	Urban - Developed	3
		Vacant	Disturbed bare ground	2
		Vernal Pool	Vernal Pool Habitat only	1
		Water	Water	1
		Buckbrush	Ceanothus cuneatus Alliance only	11
		Chaparral	Ceanothus leucodermis Alliance only	2
		Whitethorn		
		Whitethorn Wright's Buckwheat	Eriogonum wrightii-Juniperus californica/Annual-Perennial Herb	2

Since the medium-scale effort used coarser vegetation and habitat types to attribute the map (alliance or habitat level), the accuracy comparisons for vegetation attributes were done at the alliance and habitat level for the fine-scale map (and not the more detailed association level). In interpreting the field data collected for accuracy assessment, lower scores of accuracy resulted for vegetation attributes used in the medium-scale mapping as compared to the vegetation attributes used in the fine-scale mapping.

Table 6 provides the average accuracy scores (on a scale from 1 to 5) for vegetation attribution per method. In looking basically at vegetation attribution, the fine-scale effort showed a higher accuracy within simple lifeform categories (tree, shrub, and herb) with values around 4.3 (or 86% accuracy), while the medium-scale effort showed values around 3.1 (or 72% accuracy). The fine-scale effort also shows significantly greater accuracy for many of the habitat categories presented in the table (e.g., Blue Oak - Foothill Pine, Ultramafic Chaparral, Coastal Scrub, and Juniper).

In further comparison of vegetation attribution, Table 7 provides a summary of the vegetation types confirmed in the ground-surveys (at the alliance level) as compared to the vegetation types that were represented within the two mapping methods. For example, the Blue Oak (*Quercus douglasii*) Alliance was identified in seven surveys. For polygons overlapping with these surveys, the medium-scale map attributed 2 of 7 survey areas as Blue Oak Alliance and the rest were attributed as Lower Montane Mixed Chaparral Habitat. In contrast, the fine-scale effort attributed 6 of 7 surveys as Blue Oak Alliance and the remaining one as Tucker Oak Alliance.

In a more complex example, the California Buckwheat (*Eriogonum fasciculatum*) Alliance was identified in 19 accuracy assessment surveys. For polygons overlapping with these surveys, the medium-scale map did not represent California Buckwheat Alliance in any attributions; instead this map used attributes representing five other vegetation alliances or habitats: California Sagebrush, Annual Grasses/Forbs, Lower Montane Mixed Chaparral, Chamise, and Blue Oak. In contrast, the fine-scale map represented 15 of the 19 polygons as California Buckwheat Alliance, and this map rarely used other vegetation attributes, including Rubber Rabbitbrush, California Juniper, and Blue Oak.

Figure 7 provides a visual comparison of the two mapping efforts, whereby the medium-scale coarsely represented Blue Oak Alliance in four polygons. An accuracy assessment survey overlaps with the left-hand polygon (see red dot found in open vegetation at edge of the polygon), and the surveys was identified as California Buckwheat Alliance. In contrast, the fine-scale effort represented 28 polygons of vegetation in the same area, of which 11 were represented as Blue Oak Alliance. The additional 17 polygons were represented as nine other vegetation types, such as California Buckwheat Alliance (including the polygon overlapping with the red dot).

**Table 6.** Accuracy assessment comparisons for Habitat type scores between the medium-scale (USFS-CalVeg) and fine-scale (AIS-Heads-up) methods. The "\*" means that a paired t-test showed a significant difference (<0.05) between the two means of samples.


**Average Accuracy for Vegetation Coding** 

		USFS-	AIS-
Lifeform	# Surveys	CalVeg	Heads-up
Tree (T)	13	3.0*	4.3*
Closed-cone Pine - Cypress	3	2.7	3.0
Blue Oak - Foothill Pine	7	2.9*	4.7*
Montane Hardwood	3	3.7	4.7
Shrub (S)	63	3.1*	4.2*
Chamise – Mixed Chaparral	12	3.1	3.7
Ultramafic Mixed Chaparral	14	3.0*	4.4*
Coastal Scrub	23	3.1*	4.6*
Desert Scrub	6	3.0	3.7
Juniper	8	3.0*	4.3*
Herb (H)	4	3.8	4.8
Annual - Perennial Grassland	4	3.8	4.8
All types (H, S, T)	80	3.1*	4.3*

**Table 7.** Comparison of the vegetation types attributed in the two mapping efforts, organized by the Alliance names identified in the accuracy assessment (AA) surveys. Within the alliances identified by the AA surveys, the USFS medium-scale (CalVeg) vegetation types and the AIS fine-scale (Alliance) types are listed with the count of times that they were used.

AA Alliance	USFS CalVeg Attributes	Count	AIS Alliance Attributes	Count		
Tree-Overstory	Alliances					
Blue Oak (Quero	cus douglasii)					
	Blue Oak	2	Blue Oak	6		
	Lower Montane Mixed Chaparral	5	Tucker Oak	1		
Gray Pine (Pinus	s sabiniana)					
	Blue Oak	2	Blue Oak	3		
	Annual Grasses/Forbs	1				
Interior Live Oak - Canyon Live Oak (Quercus wislizeni-Quercus chrysolepis)						
	Blue Oak	1	Interior Live Oak - Canyon Live Oak	2		
	Lower Montane Mixed Chaparral	2	Leather Oak	1		
Shrub-Overstory	y Alliances					
Bigberry Manza	nita (Arctostaphylos glauca)					
	Lower Montane Mixed Chaparral	6	Bigberry Manzanita	2		
	Chamise	1	Chamise - Bigberry Manzanita	3		
			Leather Oak	2		
Birchleaf Mount	ain Mahogany (Cercocarpus b	petuloides	s)			
	Chamise	2	Bigberry Manzanita	1		
	Gray Pine	1	Chamise - Bigberry Manzanita	1		

AA Alliance	USFS CalVeg Attributes	Count	AIS Alliance Attributes	Count
	Blue Oak	1	Blue Oak	1
			Interior Live Oak - Canyon Live Oak	1
California Buck	wheat (Eriogonum fasciculatu	m)		
	California Sagebrush	3	California Buckwheat	15
	Annual Grasses/Forbs	5	California Juniper	1
	Lower Montane Mixed Chaparral	5	Rubber Rabbitbrush	1
	Chamise	2	Blue Oak	2
	Blue Oak	4		
California Junip	er (Juniperus californica)			
-			California Juniper	2
	Blue Oak	12	Blue Oak	4
			Gray Pine	1
			Tucker Oak	1
California Sagel	brush - California Buckwheat (	(Artemisia	n californica-Eriogonum fascicula	tum)
J	Annual Grasses/Forbs	2	California Buckwheat	1
			California Sagebrush	1
California Sagel	brush (Artemisia californica)			
_	California Sagebrush	2	California Buckwheat	2
Chamise - Bigbe	erry Manzanita (Adenostoma f	asciculatı	um-Arctostaphylos glauca)	
_	Lower Montane Mixed Chaparral	1	Chamise - Bigberry Manzanita	1
Chamise (Aden	ostoma fasciculatum)			
	Chamise	1	Chamise	1
	Lower Montane Mixed Chaparral	3	Chamise - Bigberry Manzanita	3
Leather Oak (Qu	uercus durata)			
	Lower Montane Mixed Chaparral	2	Bigberry Manzanita	1
	Chamise	1	Chamise - Bigberry Manzanita	3
	Coulter Pine	1		
Rubber Rabbitb	rush <i>(Chrysothamnus naus</i> eo	sus)		
	Annual Grasses/Forbs	3	Upland Annual-Perennial	3
	Chamise	1	Herbaceous California Buckwheat	1
Tucker Oak (Qu	ercus john-tuckeri)	•		
ruoner oun (qu	erous joini tuokerij		Tucker Oak	2
	Blue Oak	5	Blue Oak	2
	Annual Grasses/Forbs	1	California Juniper	1
	Tumaa Grasses, Siss		Interior Live Oak - Canyon Live Oak	1
Wright's Ruckw	heat (Eriogonum wrightii)		moner zive can	•
Wilgin S Buckw	Blue Oak	2	Upland Annual-Perennial	2
	Blac Call	2	Herbaceous	
Herbaceous Alli	ance			
Upland Annual-	Perennial Herbaceous	<u> </u>		
	Lower Montane Mixed Chaparral	1	Annual-Perennial Herbaceous	3
	Annual Grasses/Forbs	2	Blue Oak	1
	California Sagebrush	1		



**Figure 7.** Example of medium-scale map with 4 polygons mapped as Blue Oak (blue polygons in first picture) within which the fine-scale map had 28 polygons with 11 mapped as Blue Oak (yellow polygons in second picture). Scale was 1:3,000 for the image

The examples discussed above also strike upon the issue of "under-delineation" for the medium-scale effort in representing the actual vegetation patterning, or the inherent "heterogeneity" of vegetation types within polygons depicted in the medium-scale effort. In comparing the two mapping efforts, the medium-scale effort clearly misrepresented the vegetation patterns and depicted the area too coarsely.

Polygons overlapping with the 80 AA surveys were scored on a scale of 0-4 for their "under-delineation" (or coarse misrepresentation) of obvious, observed vegetation patterns. The AA scores for the medium-scale effort were significantly lower for almost all lifeforms and habitat categories (see Table 8). This effort had average accuracy values of 1.9, while the fine-scale effort had average values of 3.6.

Figure 8 provides a pictorial comparison of the two mapping efforts for "under-delineation", whereby the medium-scale coarsely represented one large polygon mapped as Lower Elevation Mixed Chaparral. Nine accuracy assessment survey locations occur within this one polygon representing different stands of vegetation (see the red dots in Figure 8). In great contrast, the fine-scale effort represented 323 polygons with 21 different alliances and habitats within the same area. These included serpentine chaparral associations of Chamise, Chamise with Bigberry Manzanita, and Leather Oak with Bigberry Manzanita. They also included large areas of Blue Oak woodlands and Upland Annual - Perennial Grasslands as well as areas of Serpentine Barrens.

The circumstance of "over-delineation" was also assessed for the two mapping efforts, which in contrast to under-delineation, indicates an unnecessary over-representation of the landscape with one or more adjacent polygons that contain the same vegetation features as the neighboring polygon. In general, the mapping efforts had little difference in the scoring for over-delineation (see Table 9). The medium-scale effort had average accuracy values of 4.0, and the fine-scale effort had average values of 3.8. Further, scores for the medium-scale effort were significantly greater for only one habitat type (i.e., Blue Oak and Pine woodlands).


Figure 9 provides a pictorial comparison of the two mapping efforts for "over-delineation". The medium-scale divided the landscape too finely into 62 polygons, in which many neighboring polygons represented the same vegetation features but they were attributed with different vegetation types such as Coastal Scrub, Blue Oak woodland, Chamise, and Grassland. In contrast, the fine-scale effort more generally depicted the landscape into 7 polygons of Grassland and Coastal Scrub vegetation.

**Table 8.** Accuracy assessment comparisons for under-delineation (or heterogeneity) scores between the medium-scale (USFS-CalVeg) and fine-scale (AIS-Heads-up) methods. The "\*" means that a paired t-test showed a significant difference (<0.05) between the two means of samples.

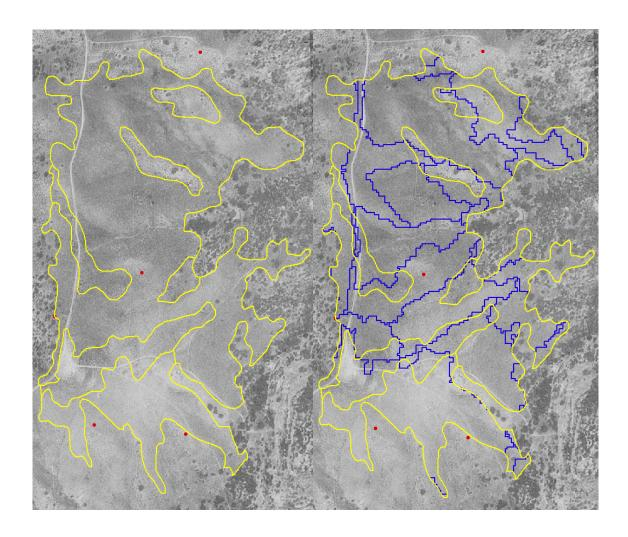
		USFS-	AIS-
Lifeform	# Surveys	CalVeg	Heads-up
Tree (T)	13	1.8*	3.4*
Closed-cone Pine - Cypress	3	3.0	4.0
Blue Oak - Foothill Pine	7	1.4*	3.4*
Montane Hardwood	3	1.3*	2.7*
Shrub (S)	63	2.0*	3.6*
Chamise - Mixed Chaparral	12	2.0*	3.7*
Ultramafic Mixed Chaparral	14	1.4*	3.7*
Coastal Scrub	23	1.7*	3.5*
Desert Scrub	6	2.7	2.8
Juniper	8	3.1*	4.0*
Herb (H)	4	2.0	3.8
Annual - Perennial Grassland	4	2.0	3.8
All types (H, S, T)	80	1.9*	3.6*

**Table 9.** Accuracy assessment comparisons for Over-delineation scores between the medium-scale (USFS-CalVeg) and fine-scale (AIS-Heads-up) methods. The "\*" means that a paired t-test showed a significant difference (<0.05) between the two means of samples.

		USFS-	AIS-
Lifeform	# Surveys	CalVeg	Heads-up
Tree (T)	13	4.0	3.5
Closed-cone Pine - Cypress	3	4.0	3.3
Blue Oak - Foothill Pine	7	4.0*	3.3*
Montane Hardwood	3	4.0	4.0
Shrub (S)	63	3.9	3.8
Chamise - Mixed Chaparral	12	3.7	3.8
Ultramafic Mixed Chaparral	14	4.0	3.9
Coastal Scrub	23	4.0	3.7
Desert Scrub	6	4.0	4.0
Juniper	8	4.0	3.8
Herb (H)	4	4.0	4.0
Annual - Perennial Grassland	4	4.0	4.0
All types (H, S, T)	80	4.0	3.8



**Figure 8.** Example of medium-scale map with one large polygon mapped as Lower Elevation Mixed Chaparral habitat (blue polygon in first picture) within which the fine-scale map had 323 polygons with 21 different alliances and habitats mapped (yellow polygons in second picture). Scale was 1:6,600.



**Figure 9.** Medium-scale map depicting 62 polygons with attributes of 5 vegetation types including Coastal Scrub, Blue Oak, and Chamise (picture on right with blue polygons) compared to the fine-scale map of 7 polygons including Herbaceous and Coastal Scrub (picture on left with yellow polygons). Scale was 1:5,000 for the images.

## Conclusions of Accuracy Assessment

Based on the comparisons made between the two mapping efforts, the fine-scale effort had more accurate and reliable representations of the natural vegetation patterns found in the landscape. First, the fine-scale effort has better resolution and accuracy in representing the vegetation types (as seen through the vegetation classification and the vegetation accuracy scores). Second, the fine-scale effort better defines the boundaries between different stands of vegetation (as seen through the underand over-delineation accuracy scores).

The validity of a vegetation map is accomplished when its accuracy is at least 80% or greater. The fine-scale map showed legitimate accuracy for its vegetation attribution, with accuracy values averaging around 86%. On the other hand, the medium-scale effort provided a coarse view of vegetation, with accuracy values for vegetation attributes lower than 80%. The lack of accuracy in the medium-scale effort is further verified in its "under-delineation" scores.

In order to acceptably represent the vegetation, the USFS mapping needs to implement a refined image-segmentation process. Their accuracy could be improved with a finer tuned process for delineating and attributing the natural patterns of vegetation. While a more detailed process would increase the USFS's overall cost, their overall product would become more valuable for multiple users of the map.

Assessment of Feasibility and Recommendations for the Interagency MOU Mapping Standards

Time spent for each method: The CalVeg method is far less labor intensive than the fine-scale approach. The total estimated cost for the equivalent area of overlap is difficult to calculate accurately. This is because the project area for CalVeg was more than 20 times more extensive than the overlapping study area and the amount of processing time involves "economies of scale". For example, the modeling of lifeform, terrain and other variables necessary to develop the delineation and labeling process would be relatively more costly per acre on a small area than over a large area. However, the only way to calculate costs and time spent on the project is to assess the total cost of the area mapped (2.2 million acres), its cost per acre (8.5 cents) and then calculate the percentage of the area actually assessed, approximately 100,000 acres (R. Warbington RSL, personal communication 2006). Thus, the estimated cost for the 100,000 acre study area would be around \$8,500. This compares with the cost of \$50,000 for field work, data analysis, and mapping at the fine-scale. Thus, the cost is almost six times greater for the fine-scale product. It is likely that the cost is actually closer to 3-4 times greater if the "economies of scale" are taken into account. Never-the-less it is clear there is substantial savings in using the medium-scale approach.

Time taken is clearly much greater for the fine-scale than the medium-scale. The estimate from start to finish for mapping of the entire south coast range area of 2.2 million acres was less than 6 months. While time from beginning of sampling to completion of mapping of the 100,000 acre fine-scale effort (subtracting out duplicate method testing by the photo interpreters) is approximately 18 months.

**Recommendation on Standards:** In general, the value of the fine-scale methodology includes two basic components - its level of detail in the classification and how it matches the actual vegetation classification defined from field work, and the more spatially accurate match of actual stand boundaries as delineated by life forms. Although relatively costly, this is the only methodology that has been able to address the need for detailed vegetation classification mapping and detailed attributes such as disturbance categories and other site quality categories. These qualities are those most needed in sub-regional and project level assessments.

On the other hand, the CalVeg medium-scale approach has been successful in covering large areas of the state in a systematic way using a relatively low cost production method that serves basic needs of regional or state-wide assessments. The CalVeg classification is tree-centric and its resolution is substantially reduced compared to the fine levels of the National Classification, thus it is not nearly as useful for assessing the detailed information of a relatively small site. Far fewer categories are used, and upon inspection, the mapping polygons are highly generalized both spatially and thematically compared to the detail that can be pulled out from interpretation of standard aerial photographs. For example, in this study only 5 main CalVeg categories were used while over 20 NVCS were used. Those 5 categories completely missed major types present in the area such as Juniper and California Buckwheat. Part of this problem would be alleviated if more money was allocated to field checking for these projects and less reliance were paid to the generic CalVeg classification, which assumes broad-scale distribution patterns of vegetation without adaptive modification from field checking.


**Improving Image Segmentation resolution:** One of the main values for collaboration between an AIS fine-scale and the USFS medium-scale approach to vegetation mapping is to investigate cost-savings through melding methodologies.

An independent test of an image segmentation approach to fine-scale mapping was also conducted in the study area (this will be discussed in more detail in a subsequent paper). At the beginning of the fine-scale mapping process, the USFS provided AIS, CDFG and CNPS with an example of a more detailed image-segmentation process. This additional USFS approach relied upon a more refined version of image segmentation, which was then attributed by photo interpreters.

With the refined USFS output, AIS tried attributing the image-segmentation polygons with vegetation codes in the four Test Areas that were established. The polygon sizes of the more refined segmentation approach were comparable to the heads-up delineations, and AIS spent a similar amount of time attributing these polygons as they did upon manually drawing and attributing their own fine-scale polygons. More importantly, the accuracy of labeling vegetation type, and all other attributes were comparable. Spatial heterogeneity and over-delineation were also tested between the two fine-scale methods. Although the segmentation approach commonly "over-delineated" sites, especially including vegetation that was not dominated by woody species, both methods had equivalent results for "under-delineation" or heterogeneity. This suggests that the segmentation approach could be used for both medium-scale and fine-scale mapping and the accuracy of the fine-scale segmentation could be improved by more time editing and aggregating polygons to match the actual vegetation on the ground.

Figure 10 provides a pictorial comparison of USFS's refined image-segmentation process and AIS's manual-delineation process. The resulting accuracy for vegetation attribution was around 80% or greater when using the refined image-segmentation process; thus, showing that refined processes of image-segmentation have their validity, as long as more time is spent creating and working with better segmentation outputs.

Overall accuracy in the fine-scale, manual delineation and the refined image-segmentation was enabled by the availability of reference data. With over 350 vegetation field surveys and a resolved floristic classification, AIS was able to determine repeatable signatures for the main vegetation types that they were attributing. Without these surveys, AIS would have had reduced repeatability and precision. Regardless of the mapping project, ground data and resolved classifications will provide validity to and increase the accuracy of the final map product.



**Figure 10.** Finer image segmentation by USFS as compared to the medium-scale polygon by USFS (black lines and blue polygon in first image) and as compared to the fine-scale delineation by AIS (yellow lines in second image).

Values of integrating fine-scale and medium-scale image segmentation for mapping would include a more standardized way of delineation throughout the entire state, cost-savings on labor for hand delineation, and better matching of projects when they abut at jurisdictional boundaries. For example, the boundary of a national park using a fine-scale approach surrounded by a national forest using a mid scale approach would be more comparable if the mapping methodology used by both agencies would rely on the same basic rules of image segmentation.

Improving compatibility in fine and mid scale vegetation classification: In order for this kind of comparability to occur there also needs to be more comparability in the actual mapping classification used for both methods. Traditionally, CalVeg, purveyed by the US Forest Service has focused on mapping tree-dominated vegetation with more details on tree stand characteristics. This is clear from the attributes such as size and density being applied only to tree types and not to all types of vegetation. However, the US Forest Service has huge areas of non-tree dominated vegetation under its jurisdiction, including shrublands, grasslands, and deserts. Understanding the vegetation resources of these areas has become greater over the years for managing fire and fuels, habitat for economically important and endangered species, and for predicting resource values other than trees. Matching a classification hierarchically for medium-scale and fine-scale assessment is important. Currently this effort is being undertaken by a working group developing a more ecologically representative classification hierarchy that could be applied to mid-scale mapping as well as fine-scale mapping (International Vegetation Hierarchy Working Group 2006).

Thus, maps from different producers could be improved if standard and calibrated attributes were instituted. The USFS along with CDFG and other agencies should agree upon a similar set of attributes to be used for all maps, which could include vegetation code, size, height and overstory cover attributes. Moreover, these attributes should be applied to all polygons that are delineated (i.e., size and height should be produced for shrub and herb polygons as well as for tree polygons). A completely attributed map will serve many important purposes beyond the assessment of available timber to the assessment of fire risk, conservation values, restoration potentials, etc., across all vegetation types.

Collaboration at the beginning of future mapping projects would provide a beneficial outcome for the main map producers and the state vegetation ecologists, whereby knowledge could be shared and attributes could be standardized in creating vegetation maps. Since collaboration is dependent upon funding cycles and current priorities, the Vegetation MOU group plans to identify future projects and locations where this may be possible.

#### **DIAGNOSTIC VEGETATION KEY AND DESCRIPTIONS**

Table 10 contains the key for distinguishing the classified vegetation types. Due to the diversity of vegetation in the fine-scale mapping area, and to avoid an excessively long document, a series of paired statements (or couplets) was not developed for each option. Instead, sets of characteristics with choices beneath them are provided. The key will first lead the user to the general options, and the individual selections for the vegetation associations will be listed beneath these options. The user will need to work through the numbered list of types from the more general to the most specific options until the best fit is reached. The choices are identified by a combination of alphanumeric codes, using capital letters, numerals, upper- and lowercase letters, and decimal points to distinguish the different key levels. The most basic, general levels in the key are on the left side of the alphanumeric code, and the most specific are on the right side. This coding system in the key relates to a series of left indentations.

Thus, down the left-hand side of the pages are the major groupings; nested within them are the subgroupings. The preliminary key will direct you to the major groups, such as forest/woodland, shrubland, and herbaceous, with the more specific choices beneath them. The more specific lists within these are generally based on presence/absence or dominance/sub-ordinance of species until arriving at the optimum choice. Please note: SINCE THERE MAY BE MORE THAN TWO ALTERNATIVES IN A GROUP, BE SURE TO WORK THROUGH ALL OF THE OPTIONS IN A LIST BEFORE YOU DECIDE ON THE BEST CHOICE.

Vegetation descriptions follow the key, in which the alliances and associations are nested within the following groupings: tee-overstory (forest/woodland), shrub-overstory, herbaceous, and rock outcrop/barren. The key and descriptions hopefully will afford further refinement to the understanding of the project area's vegetation, both from the standpoint of classification and mapping.

**Table 10.** Field key to the defined vegetation associations of the Clear Creek Management Area, Joaquin Ridge, and Monocline Ridge in the interior Central Coast, California

<u>Class A.</u> Vegetation with an overstory of trees (at least 5 m tall). Tree canopy may be as low as 10% over a denser understory of shrub and/or herbaceous species = <u>Tree-Overstory Vegetation</u>

<u>Class B.</u> Vegetation characterized by woody shrubs in the canopy. Tree species, if present, generally total less than 10% absolute cover. Herbaceous species may total higher cover than shrubs. Shrubs are always at least 10% cover = <u>Shrub-Overstory Vegetation</u>

<u>Class C.</u> Vegetation characterized by non-woody, herbaceous species in the canopy including grass, graminoid, and broad-leaved herbaceous species. Shrubs, if present, compose <10% of the vegetation, and trees, if present, generally compose <10% cover. Herbs are always at least 10% cover = **Herbaceous Vegetation** 

Class D. Vascular plant species are less than 8% cover in any layer = Rock Outcrops and Barrens

# **Class A.** Tree-Overstory Vegetation

<u>Group I:</u> Woodlands and forests characterized by needle or scale-leaved conifer trees, including pine (*Pinus* spp.) and incense cedar (*Calocedrus decurrens*). The conifers may only occur intermittently in the overstory associated with tree oaks or shrubs.

- **I.A.** Stands are mainly upland with pines alone in the overstory or with incense cedar or live oak in the overstory. The shrub understory may be higher in cover than the tree overstory.
  - **IA.1.** Foothill pine (*Pinus sabiniana*) occurs as the sole dominant conifer in the overstory, or it is the emergent dominant in the overstory...
    - **IA1.a.** Foothill pine occurs on non-serpentine substrates with California juniper and a well-developed herbaceous understory...

# Pinus sabiniana/Juniperus californica/Annual-Perennial Herb Association

- **IA1.b.** Foothill pine occurs on serpentine substrates with bigberry manzanita (*Arctostaphylos glauca*) and/or leather oak (*Quercus durata*)...
  - **IA1b.i.** Bigberry manzanita is the dominant shrub, and leather oak and gray pine are usually present and sub-dominant...

## Arctostaphylos glauca-Quercus durata/Pinus sabiniana Association

**IA1b.ii.** Pointleaf manzanita (*Arctostaphylos pungens*) is the dominant shrub, or it codominates with leather oak. If bigberry manzanita is present, it has cover is similar to or less than pointleaf manzanita...

## Quercus durata-Arctostaphylos pungens/Pinus sabiniana Association

**IA1b.iii.** Leather oak co-dominates with bigberry manzanita, and other common chaparral shrubs may also co-dominate such as chamise (*Adenostoma fasciculatum*) or wedgeleaf ceanothus or buckbrush (*Ceanothus cuneatus*)...

Quercus durata-Arctostaphylos glauca/Pinus sabiniana Association

**IA1b.iii.** Leather oak is dominant while other, common chaparral shrubs may occur at low cover such as wedgleaf ceanothus...

#### Quercus durata/Pinus sabiniana Association

**IA.2.** Blue oak (*Quercus douglasii*) occurs with foothill pine and interior live oak in the overstory, where blue oak is usually highest in cover...

## Quercus douglasii Alliance (see Group II below)

**IA.3.** Canyon live oak (*Quercus chrysolepis*) occurs with Coulter pine the overstory, where they both usually co-dominate...

## Pinus coulteri-Quercus chrysolepis Alliance

**IA.4.** Coulter pine occurs as sole dominant conifer or it co-occurs with foothill pine, incense cedar or Jeffrey pine in the overstory conifer cover is at least 10%...

#### Pinus coulteri Alliance

**IA4.a.** Jeffrey pine and/or incense cedar provide at least 5% cover in combined cover. Foothill pine is often present at less cover than these two conifers combined...

**IA4a.i.** Jeffrey pine and incense cedar are both present and together provide 5% or greater cover in the overstory and understory, and Jeffrey pine contributes is at least 2% cover or greater. The shrub understory contains leather oak and other shrubs...

# Pinus coulteri-Calocedrus decurrens-Pinus jeffreyi/Quercus durata Association

**IA4a.ii.** Jeffrey pine is relatively absent (1% or less) in the overstory. Incense cedar provides 5% or greater combined cover in overstory and understory. The shrub understory contains leather oak and other shrubs...

## Pinus coulteri-Calocedrus decurrens/Quercus durata Association

**IA4.b.** Jeffrey pine and/or incense cedar, if present, are <5% cover in combined cover. Foothill pine is usually present as a sub-dominant to co-dominant with Coulter pine...

**IA4b.i.** Bigberry manzanita is the dominant shrub, and leather oak (if present) is sub-dominant....

# Pinus coulteri/Arctostaphylos glauca Association

**IA4b.ii.** Leather oak is the dominant shrub or it co-dominates with bigberry manzanita and other chaparral shrubs including chamise and wedgeleaf ceanothus (*Ceanothus cuneatus*), and pointleaf manzanita is <1% cover...

# Pinus coulteri/Quercus durata Association

**IA4b.iii.** Leather oak shares dominance with wedgeleaf ceanothus and pointleaf manzanita, which is an indicator species (cover >1%)...

# Pinus coulteri-Pinus sabiniana/Quercus durata-Arctostaphylos pungens Association

**I.B.** Stands are mainly riparian with incense cedar and pines in the overstory, including Coulter, Jeffrey and/or foothill pine. Shrub understory may be sporadic or higher in cover than the tree overstory...

# Pinus coulteri-Calocedrus decurrens/Rhamnus tomentella/Aquilegia eximia Association

**I.C.** Stands are mainly montane uplands with Jeffrey pine as the dominant conifer, or with Jeffrey pine co-dominating with foothill pine. The understory shrub layer may be well-developed, and greater in cover than the tree layer...

<u>Group II.</u> Woodlands and forests characterized mainly by broad-leaved evergreen and/or deciduous tree species such as oaks (*Quercus*), cottonwood (*Populus*), etc.

- **II.A.** Stands are mainly upland with oaks, foothill pine, etc, in the overstory...
  - **IIA.1.** Stands are dominated by an evergreen oak, which can occur as overstory trees and sometimes regenerating in the understory...
    - IIA1.a. Stands are dominated by canyon live oak (Quercus chrysolepis) ...

Quercus chrysolepis Alliance

**IIA1.b.** Stands are dominated by interior live oak (Quercus wislizeni)...

Quercus wislizeni Alliance

**IIA1.c.** Stands are co-dominated by interior live oak and canyon live oak ...

## Quercus wislizeni-Quercus chrysolepis Alliance

- **IIA.2.** Stands are dominated by a deciduous oak, which occur in the overstory and may also be regenerating in the understory, or the stands have a mixture of deciduous and evergreen oaks...
  - **IIA2.a.** The overstory is co-dominated by blue oak, interior live oak, and foothill pine. The understory may contain shrubs, including interior live oak, wedgeleaf ceanothus, and other chaparral species...

Quercus douglasii-Quercus wislizeni-Pinus sabiniana Association

**IIA2.b.** Stands are dominated by valley oak (Quercus lobata) in the overstory...

Quercus Iobata Alliance

**IIA2.c.** Stands are dominated by blue oak (*Quercus douglasii*) in the overstory. Foothill pine is often present in the overstory at relatively low cover. The herbaceous layer is usually well-developed with annual and perennial species, and the shrub layer may be well defined (i.e., >10% aerial cover)...

Quercus douglasii Alliance

**IIA2b.i.** The understory has a defined shrub layer that is dominated mainly by wedgeleaf ceanothus, while other shrubs also may be present...

Quercus douglasii/Ceanothus cuneatus Association

**IIA2b.ii** The understory has a defined shrub layer that is dominated mainly by mountain-mahogany, while other shrubs may be present...

Quercus douglasii-Pinus sabiniana/Cercocarpus betuloides Association

**IIA2b.iii.** The understory has a defined shrub layer that is co-dominated by mountain-mahogany and California juniper (*Juniperus californica*). Narrow leaf goldenbush is also usually present at low cover...

Quercus douglasii/Juniperus californica-Cercocarpus betuloides Association

**IIA2b.iv.** The understory has a defined shrub layer that is co-dominated by Tucker oak (*Quercus john-tuckeri*) and California juniper (*Juniperus californica*), or it is dominated mainly by Tucker oak. Narrow leaf goldenbush is also usually present at low cover...

Quercus douglasii/Juniperus californica-Quercus john-tuckeri Association

**IIA2b.v.** The understory has a defined shrub layer that is co-dominated by California juniper (*Juniperus californica*) and narrow leaf goldenbush, though sometimes one of the two species may be dominant. Other shrubs may be present in lower cover...

Quercus douglasii/Ericameria linearifolia-Juniperus californica Association

**IIA2b.vi.** The understory has a defined shrub layer that is dominated mainly by California buckwheat (*Eriogonum fasciculatum*)...

Quercus douglasii/Eriogonum fasciculatum/Annual-Perennial Herb Association

**IIA2b.vii.** The understory does not have a defined shrub layer but does have a defined herb layer that includes both grasses and herbs that are annual and perennial...

Quercus douglasii/Annual-Perennial Herb

II.B. Stands are mainly riparian with Fremont cottonwood as the dominant overstory tree...

Populus fremontii Alliance

# **Class B. Shrub-Overstory Vegetation**

<u>Group I:</u> Shrublands of sclerophyllous temperate broad-leaved shrubs that are usually typical chaparral shrub genera. Including chamise (*Adenostoma fasciculatum*), manzanita (*Arctostaphylos*), *Ceanothus*, scrub oaks (*Quercus*), mountain-mahogany (*Cercocarpus*), coffeeberry (*Rhamnus*), etc.

**I.A.** Chaparral in uplands where chamise is the dominant shrub as the canopy ...

#### Adenostoma fasciculatum Alliance

**IA1.** Chamise is the sole dominant shrub (at least 60% relative cover), while other shrub or herb species exhibit relatively little cover such as wedgeleaf ceanothus. Non-native and native herb species occur at low cover in the understory. Found off serpentine ...

#### Adenostoma fasciculatum (pure) Association

**IA2.** Chamise is the sole dominant shrub, yet other species are frequently present at low cover including wedgeleaf ceanothus and bigberry manzanita. Mainly native herb species occur in the understory. Found on serpentine ...

# Adenostoma fasciculatum Serpentine Association

- **I.B.** Chaparral in uplands where chamise shares dominance with other shrub species as the canopy...
  - **IB.1.** Black sage (*Salvia mellifera*) shares dominance with chamise, where both shrubs exhibit at least 30% relative cover in the shrub layer, usually off serpentine ...

# Adenostoma fasciculatum-Salvia mellifera Alliance

**IB.2.** Bigberry manzanita (*Arctostaphylos glauca*) shares dominance with chamise. While both shrubs exhibit at least 30% relative cover in the shrub layer...

# Adenostoma fasciculatum-Arctostaphylos glauca Alliance

**IB2.a.** Shrublands occur on serpentine where a variety of other chaparral species intermix at low cover with chamise and bigberry manzanita. They include leather oak, wedgeleaf ceanothus and hollyleaf redberry (*Rhamnus ilicifolia*)...

## Adenostoma fasciculatum-Arctostaphylos glauca Serpentine Shrubland

**IB2.b.** Shrublands occur off serpentine where black sage (*Salvia mellifera*) usually occurs at lower cover with chamise and bigberry manzanita. Other chaparral species may occur at low cover such as wedgeleaf ceanothus and scrub oak (*Quercus* spp.)...

## Adenostoma fasciculatum-Arctostaphylos glauca-Salvia mellifera Shrubland

**IC.** Chaparral in uplands where leather oak (*Quercus durata*) is dominant or shares dominance with other sclerophyll shrubs (such as bigberry manzanita) in the shrub canopy. Found usually on serpentine substrates but sometimes off serpentine...

#### Quercus durata Alliance

**IC.1.** Leather oak is the sole dominant (>60% relative cover), while other shrubs are usually present at low cover such as wedgeleaf ceanothus, bigberry manzanita, hoaryleaf coffeeberry, and California yerba santa (*Eriodictyon californicum*). Foothill pine is present at varying cover (0.2-15%)...

# Quercus durata/Pinus sabiniana Association

**IC.2.** Leather oak is co-dominant with bigberry manzanita in the shrub layer, while other shrubs are also present at low cover such as silktassel and toyon. Native grasses are usually abundant in cover, especially Torrey's melic grass (*Melica torreyana*). Foothill pine, if present, has trace cover. Substrate usually serpentine ...

## Quercus durata-Arctostaphylos glauca-Garrya congdoniil Melica torreyana Shrubland

**IC.3.** Bigberry manzanita is co-dominant with leather oak in the shrub layer. Native grasses and forbs are usually low in cover (if present). Foothill pine is usually present at varying cover (0.2-15%). Substrate usually serpentine...

## Quercus durata-Arctostaphylos glauca/Pinus sabiniana Association

**IC.4.** Pointleaf manzanita (*Arctostaphylos pungens*) is dominant or co-dominant with leather oak in the shrub layer. If bigberry manzanita is present, it has cover is similar to or less than pointleaf manzanita. Native grasses and forbs are usually present at low cover. *Pinus sabiniana* is consistently present in the tree layer with cover at less than 20%...

## Quercus durata-Arctostaphylos pungens/Pinus sabiniana Association

**IC.5.** Leather oak shares dominance with chamise, interior live oak, and wedgeleaf ceanothus in the shrub layer, and interior live oak is sub-dominant. Trees and native herbs are frequently present at sparse cover. Usually found usually off serpentine ...

## Quercus durata-Adenostoma fasciculatum-Quercus wislizeni Association

**IC.6.** Leather oak shares dominance with birchleaf mountain-mahogany in the shrub layer, and wedgeleaf ceanothus, silk tassel, and flannelbush (*Fremontodendron californicum*) are frequently present at low cover. Trees and native herbs may be present at trace cover. Usually found usually off serpentine ...

# Quercus durata-Cercocarpus betuloides Association

**I.D.** Chaparral in serpentine and non-serpentine uplands where bigberry manzanita (*Arctostaphylos glauca*) is the dominant sclerophyll species, while other soft-leaved shrub species may be present and sub-dominant ...

### Arctostaphylos glauca Alliance

**ID.1.** Bigberry manzanita is usually the dominant shrub (at least 60% relative cover) in serpentine uplands, while leather oak and chamise are usually present and sub-dominant. *Pinus sabiniana* is consistently present at less than 15% cover, and native grasses and forbs occur at trace cover...

## Arctostaphylos glauca-Quercus durata/Pinus sabiniana Association

**I.F.** Chaparral in mostly exposed, south-facing non-serpentine uplands where chaparral whitethorn (*Ceanothus leucodermis*) is the sole dominant sclerophyll species, while other chaparral species such as wedgeleaf ceanothus or coastal sage species such as California buckwheat may be present...

## Ceanothus leucodermis Alliance

**I.G.** Chaparral on varied non-serpentine uplands where wedgeleaf ceanothus is the sole dominant sclerophyll species....

#### Ceanothus cuneatus Alliance

**I.H.** Chaparral on rocky, serpentine or non-serpentine uplands where hollyleaf cherry (*Prunus ilicifolia*) is dominant or co-dominant as a shrub in the canopy, and sometimes rock gooseberry (*Ribes quercetorum*) may co-dominate...

### Prunus ilicifolia Alliance

**I.I.** Chaparral on cool, north-facing uplands where western chokecherry is dominant, while other shrubs may be present at lower cover...

## Prunus virginiana Alliance

- **I.J.** Chaparral on cool, north-faces or neutral slopes where birchleaf mountain-mahogany is dominant or it is co-dominant with other shrubs such as scrub oak, California buckwheat, or California juniper...
  - **IJ.1.** California buckwheat is co-dominant with birchleaf mountain-mahogany, and other chaparral and coastal sage species are lower in cover...

## Cercocarpus betuloides-Eriogonum fasciculatum Alliance

**IJ.2.** Birchleaf mountain mahogany is dominant, or it is co-dominant with more than one other shrub in the overstory...

## Cercocarpus betuloides Alliance

**IJ2.a.** California juniper is sub-dominant with birchleaf mountain-mahogany, and other chaparral or soft-leaved species are usually present with lower cover, including narrowleaf goldenbush...

# Cercocarpus betuloides-Juniperus californica/Annual-Perennial Herb Association

**IJ2.b.** Wedgeleaf ceanothus and Tucker oak are co-dominant with birchleaf mountain-mahogany...

#### Cercocarpus betuloides-Ceanothus cuneatus-Quercus john-tuckeri Association

I.K. Chaparral on north-facing uplands where scrub oak (Quercus berberidifolia) is dominant...

#### Quercus berberidifolia Alliance

**I.L.** Chaparral on north-facing or variable slopes and flats where Tucker oak is dominant, though a variety of other shrubs occur as sub-dominants...

# Quercus john-tuckeri Alliance

**IL.1.** California juniper, Narrowleaf goldenbush, and golden yarrow (*Eriophyllum confertiflorum*) are characteristically present and usually sub-dominant to Tucker oak. Other shrubs may be present at low cover, including mountain-mahogany, bigberry manzanita, or California buckwheat...

# Quercus john-tuckeri-Juniperus californica-Ericameria linearifolia Association

**IL.2.** California juniper and Foothill ash are characteristically present and usually subdominant to Tucker oak. Mountain-mahogany and pipestem clematis (*Clematis lasiantha*) are also usually present at low cover...

# Quercus john-tuckeri-Juniperus californica-Fraxinus dipetala Association

**IL.3.** Chamise and wedgeleaf ceanothus are characteristically present and subdominant to Tucker oak. A variety of other shrubs may be present at low cover, including California juniper, bigberry manzanita, and California buckwheat...

# Quercus john-tuckeri-Adenostoma fasciculatum Association

**IL.4.** Interior live oak and ashy silk tassel are characteristically present and subdominant to Tucker oak. A variety of other shrubs may be present at low cover, including wedgeleaf ceanothus and ashy silk tassel...

# Quercus john-tuckeri-Quercus wislizeni-Garrya flavescens Association

**I.M.** Riparian shrubland mainly serpentine habitats where hoary coffeeberry (*Rhamnus tomentella*) is co-dominant with Brewer's willow (*Salix breweri*). A variety of wetland herbs occur in the understory including alkali muhly (*Muhlenbergia asperifolia*) and Guirado's goldenrod (*Solidago guiradonis*)...

Salix breweri/Muhlenbergia asperifolia Association

Group II. Scrub dominated mainly by scale-like or microphyllous leaved shrubs generally considered in desert-transition habitats. Including California juniper, California ephedra (Ephedra californica), or rubber rabbitbrush (Chrysothamnus nauseosus). Chaparral or coastal sage scrub species may be present as sub-dominants.

**II.A.** Rubber rabbitbrush occurs at the dominant in the shrub understory. In the active growing season, a variety of herbs can abundantly occur in the understory...

Chrysothamnus nauseosus Alliance

- IIA.1. California juniper occurs at low cover while rubber rabbitbrush is usually dominant...

  Chrysothamnus nauseosus-Juniperus californica/Annual-Perennial Herb Association
- **II.B.** California juniper is the dominant in the shrub overstory, though a variety of soft-leaved, drought-deciduous shrubs also occur in the shrub layer. In the active growing season, a variety of herbs can abundantly occur in the understory...

# Juniperus californica Alliance

**IIB.1.** Foothill ash and narrowleaf goldenbush co-occur with California juniper as sub-dominants or co-dominants. Found primarily on north-facing slopes...

Juniperus californica-Fraxinus dipetala-Ericameria linearifolia/Annual-Perennial Herb
Association

**IIB.2.** Narrowleaf goldenbush co-occurs with California juniper at low cover without foothill ash. Found on all aspects...

Juniperus californica-Ericameria linearifolia/Annual-Perennial Herb Association

**II.C.** California ephedra is the dominant in the shrub overstory, though it may co-dominate with California matchweed (*Gutierrezia californica*). In the active growing season, an abundant herb understory can occur...

Ephedra californica Alliance

**IIC.1.** California ephedra is the sole dominant species in the shrub overstory...

Ephedra californical Annual-Perennial Herb Association

**IIC.2.** California ephedra is co-dominant with California matchweed...

Ephedra californica-Gutierrezia californica/Eriastrum pluriflorum Association

- II.D. California juniper or California ephedra are co-dominant with other shrubs in the overstory...
  - IID.1. California juniper is co-dominant with birchleaf mountain-mahogany...

Cercocarpus betuloides-Juniperus californica/Annual-Perennial Herb Association

IID.2. California juniper is co-dominant with California buckwheat...

Eriogonum fasciculatum var. foliolosum-Juniperus californica/Annual-Perennial Herb Association

IID.3. California ephedra is co-dominant with California sagebrush and buckwheat...

Artemisia californica-Eriogonum fasciculatum-Ephedra californica Association

**II.F.** California matchweed is the sole dominant overstory species. In the active growing season, an abundant herb understory occurs...

Gutierrezia californical Annual-Perennial Herb Association

**II.G.** Spinescale is the sole dominant overstory species. A variety of herbs occur in the understory... **Atriplex spiniferal** Annual grass-herb

Group III. Shrublands dominated mainly by soft-leaved or succulent shrubs that are microphyllus or broad-leaved, including cactus, drought-deciduous, and cold-deciduous species. These are generally considered to be part of coastal sage scrub, montane deciduous scrub, or other more soft-leaved shrub habitats. Chaparral species may be present but not dominant. Includes California sagebrush (Artemisia californica), buckwheat (Eriogonum), sage (Salvia), chokecherry (Prunus) species, baccharis (Baccharis), shrub willow (Salix), etc.

- **III.A.** Riparian stands dominated mainly by one or more wetland species, including mulefat (*Baccharis salicifolia*), scalebroom (*Lepidospartum squamatum*), tamarisk, and/or willow...
  - **IIIA.1.** Mulefat dominates in the overstory, while other shrubs are usually present at low cover including saw-toothed goldenbush (*Hazardia squarrosa*) and scalebroom. The understory may have an abundance of grasses and herbs...

Baccharis salicifolia-Lepidospartum squamatum-Hazardia squarrosa Association

**IIIA.2** Tamarisk dominates in the overstory, while other shrubs may be present and sub-dominant such as (*Baccharis pilularis*), California yerba santa (*Eriodictyon californicum*), saw-toothed goldenbush, etc...

**Tamarix** Alliance

**IIIA.3** Brewer's willow (*Salix breweri*) is dominant in the shrub layer, or it is co-dominant with other shrubs such as hoary coffeeberry (*Rhamnus tomentella*) and rubber rabbitbrush (*Chrysothamnus nauseosus*). A variety of wetland herbs occur in the understory including alkali muhly (*Muhlenbergia asperifolia*) and Guirado's goldenrod (*Solidago guiradonis*)...

Salix breweri/Muhlenbergia asperifolia Association

III.B. Coastal sage scrub stands dominated by California sagebrush, or California sagebrush is codominant with disturbance-following species such as bushmallow (*Malacothamnus*) or scalebroom...

Artemisia californica Alliance

**IIIB.1.** California sagebrush is the sole dominant, while other shrubs may occur at low cover. A variety of herbs occur in the understory...

Artemisia californica/Annual Herb

IIIB.2. Indian Valley Bush Mallow is co-dominant with California sagebrush...

Artemisia californica-Malacothamnus aboriginum Unique Stand

**IIIB.3.** Scalebroom is sub-dominant to co-dominant with California sagebrush. Other shrubs may also occur at low cover, while annual herbs including non-native grasses and native forbs may be higher in cover than the shrub overstory...

## Artemisia californica-Lepidospartum squamatum/Annual grass-herb

III.C. Coastal sage scrub stands co-dominated by California sagebrush and black sage...

## Artemisia californica-Salvia mellifera Alliance

**III.D.** Coastal sage scrub stands dominated by black sage, while other shrubs may occur at lower cover...

### Salvia mellifera Alliance

**IIID.1.** A variety of shrubs occur as sub-dominants to black sage, including California sagebrush, California buckwheat, and wooly yerba santa (*Eriodictyon tomentosum*)...

# Salvia mellifera-Eriogonum fasciculatum var. foliolosum-Eriodictyon tomentosum Association

- **III.E.** Coastal sage or montane scrub stands dominated buckwheat species or co-dominated by buckwheat and other shrub species...
  - **IIIE.1.** California buckwheat is co-dominant with other coastal sage or chaparral shrub species such as California sagebrush, birch-leaf mountain mahogany, etc...
    - **IIIE1.a.** California sagebrush is co-dominant with California buckwheat, and California ephedra is sub-dominant to co-dominant with these two coastal sage scrub species...

# Artemisia californica-Eriogonum fasciculatum-Ephedra californica Association

**IIIE1.b.** Birchleaf mountain-mahogany is present and co-dominant with California buckwheat, and other chaparral and coastal sage species may be present at low cover...

## Cercocarpus betuloides-Eriogonum fasciculatum Alliance

**IIIE.2.** California buckwheat is the dominant shrub species while other species may be present, including California juniper, California ephedra, chaparral yucca (*Yucca whipplei*)...

# Eriogonum fasciculatum Alliance

**IIIE2.a.** Chaparral yucca is present with at least 5% cover, and it is sometimes co-dominates with California buckwheat. If California juniper is present, it has lower absolute cover than chaparral yucca...

# Eriogonum fasciculatum-Yucca whipplei/Annual-Perennial Herb Association

**IIIE2.b.** California juniper is present with at least 1% cover, and it is sub-dominant to California buckwheat. If chaparral yucca is present, it has trace cover...

# Eriogonum fasciculatum var. foliolosum-Juniperus californica/Annual-Perennial Herb Association

**IIIE2.c.** Microphyllous leaved shrubs may be present at low cover, including California ephedra, spinescale, and yellow mock aster (*Eastwoodia elegans*). Herbaceous understory usually includes native herbs such as *Chorizanthe* spp., many-flowered eriastrum (*Eriastrum pluriflorum*), and chia (*Salvia columbariae*) at low cover with non-native grass Spanish brome (*Bromus madritensis*)...

## Eriogonum fasciculatum var. polifolium/Eriastrum pluriflorum Association

**IIIE2.d.** Stands are solely dominated by California buckwheat. If California juniper or chaparral yucca is present, their cover is not like above. Herbaceous understory is usually well-developed with native and non-native species such as California melicgrass (*Melica* 

californica), one-sided bluegrass (*Poa secunda*), soft chess (*Bromus hordeaceus*), chia, *Avena* spp., etc...

## Eriogonum fasciculatum var. foliolosum/Annual Herb Association

**III.F.** Heermann's buckwheat is dominant in the overstory as an open shrubland (cover may be <10%). On rocky, non-serpentine surfaces...

# Eriogonum heermannii Alliance

**III.G.** Wright's buckwheat dominates in the overstory as a sub-shrub, or it may be co-dominated by Wright's buckwheat and other sub-shrubs. In serpentine or non-serpentine, montane locations....

## Eriogonum wrightii Alliance

**IIIG.1.** Other sub-shrubs co-occur with Wright's buckwheat and may be sub-dominant to co-dominant, including golden yarrow (*Eriophyllum confertiflorum*) and chaparral yucca. A variety of herbaceous species also occur, including San Benito monardella (*Monardella antonina* subsp. *benitensis*), one-sided bluegrass, and *Avena* spp...

Eriogonum wrightii-Eriophyllum confertiflorum/Monardella antonina subsp. benitensis
Association

**IIIG.2.** California juniper is sub-dominant with Wright's buckwheat dominant. Other shrubs may occur at low cover, including California buckwheat and golden yarrow. The understory is usually well developed with non-native and native species of grasses and forbs...

# Eriogonum wrightii-Juniperus californica/Annual-Perennial Herb Association

- **III.H.** Rocky and sandy, non-serpentine surfaces dominated or co-dominated by California matchweed. In the active growing season, an abundant herb understory occurs...
  - **IIIH.1.** California matchweed is sole dominant shrub in the overstory...

## Gutierrezia californica/Annual-Perennial Herb Association

IIIH.2. California matchweed is co-dominant with California ephedra in the overstory...

## Ephedra californica-Gutierrezia californica/Eriastrum pluriflorum Association

**III.I.** Stands with recent disturbance dominated by deerweed (*Lotus scoparius*) in the overstory, and other disturbance-following shrubs may be sub-dominant such as California yerba santa. The herbaceous layer may be higher in cover than the overstory, especially with non-native grasses and native forbs...

## Lotus scoparius Alliance

**III.J.** Usually steep or alluvial, rocky surfaces dominated by (*Lupinus albifrons*) in the overstory. The herbaceous layer may be diverse and high in cover with native and non-native species...

Lupinus albifrons Alliance

# **Class C.** Herbaceous Vegetation

<u>Group I.</u> Vegetation is dominated by mainly wetland forb species, including cattail (*Typha*), rush (*Juncus*), sedge (*Carex*), spikerush (*Eleocharis*), and common reedgrass (*Phragmites australis*). Woody species cover <10% of the ground surface.

**I.A.** Stands are dominated by wetland grasses and graminoids that are tall (generally > 1 m), including cattails (*Typha*), bulrushes and tules (*Scirpus*), and common reed (*Phragmites australis*), though there may sometimes be greater cover of shorter herbs and graminoids.

**IA.1.** Vegetation dominated by cattail species...

## Typha spp. Alliance

**IA2.a.** Broad-leafed cattail (*Typha latifolia*) is strongly dominant, while other wetland grasses, graminoids, or forbs may be present at low cover...

# Typha latifolia Association

**IA.2.** Vegetation is mainly dominated by common reedgrass, while other graminoids such as rushes and spikerushes may be present and sub-dominant...

# Phragmites australis Alliance

- **I.B.** Stands are strongly dominated (>60% relative cover) by grasses and graminoids that are generally between 0.1-1 m tall, including rushes (*Juncus*) and sedges (*Carex*)...
  - **IB.1.** Vegetation dominated by the stoloniferous (clonal) rush *Juncus mexicanus* (and including individuals more closely resembling *Juncus balticus*), often associated with other taller or shorter herbaceous species. Of usually temporarily saturated wetlands not inundated for extensive periods...

#### Juncus balticus-Juncus mexicanus Alliance

**IB1.a.** Stands strongly dominated by Mexican rush (*Juncus mexicanus*) with low cover of other herbaceous species...

#### Juncus mexicanus Association

**IB.2.** Vegetation dominated by pale spikerush, though other spikerush or rush species may be present at low cover with variable forb component. Of usually periodically inundated and saturated wetlands with aboveground water present through the growing season...

#### Eleocharis macrostachya Alliance

**IB.3.** Vegetation is usually dominated by sedges (e.g., *Carex serratodens, Carex praegracilis*), though Mexican rush and creeping ryegrass (*Leymus triticoides*) are also present and subdominant. Of usually temporarily saturated soils...

## Carex sp.-Juncus mexicanus-Leymus triticoides Association

- **I.C.** Stands dominated by annual and perennial wetland forbs and graminoids...
  - **IC.1.** Vegetation comprised of forb and herb species in periodically inundated pools, including *Eryngium castrense*, *Eleocharis* spp., and *Psilocarphus* sp. No samples were taken to describe this habitat further, though it occurs in at least four different areas of the Spanish Lakes...

### **Serpentine Vernal Pool Habitat**

<u>Group II.</u> Vegetation dominated mainly by upland and mesic herbaceous species, including native and exotic grasses, forbs, and cryptogrammic species. If woody species are present, they cover <10% of the ground surface.

- **II.A.** Vegetation is predominantly forbs that are annual or perennial, including buckwheat (*Eriogonum*)...
  - **IIA.1.** Wild rhubarb (*Rumex hymenosepalus*) is dominant, or other forbs and grasses may sometimes be co-dominant. Occurring on sand dunes...

## Rumex hymenosepalus Alliance

**IIA.2.** Nude Buckwheat (*Eriogonum nudum*) is dominant or is co-dominant with other herbaceous species. Shrubs such as California buckwheat or golden yarrow may be present at <10% cover...

# Eriogonum nudum

**IIA2.i.** Nude buckwheat is dominant or co-dominant with red brome (*Bromus madritensis* subsp. *rubens*), while Idria Buckwheat is characteristically present. Occurring on rock-derived sedimentary substrates and slate...

## Eriogonum nudum var. indictum-Eriogonum vestitum Association

- **II.B.** Vegetation is predominantly grasses that are annual or perennial, though forbs may also be present...
  - **IIB.1.** Indian ricegrass (*Achnatherum hymenoides*) is dominant or co-dominant with bromes (*Bromus* spp.) on sand dunes...

## Achnatherum hymenoides Alliance

**IIB.2.** Big squirreltail (*Elymus multisetus*) is dominant or co-dominant with bromes (*Bromus* spp.). Torrey's melic grass (*Melica torreyana*) may also be present and sub-dominant...

## Elymus multisetus Alliance

**IIB.3.** Small Fescue (*Vulpia microstachys*) is dominant or co-dominant with other annual grasses (including *Bromus* spp.) and California Plantain (*Plantago erecta*)...

# Vulpia microstachys-Plantago erecta Association

**IIB.4.** An abundance of annual non-native grasses such as bromes (e.g., *Bromus hordeaceus, B. madritensis, B. diandrus, B. arenarius*), annual fescue (*Vulpia myuros*), or wild oats (*Avena barbata* or *A. fatua*) occurs with a variety of annual forbs (e.g., *Erodium* spp., *Achillea millefolium, Amsinckia menziesii, Micropus californica*) as well as perennial native grasses (e.g., *Poa secunda, Nassella pulchra*)...

# **Upland Annual-Perennial Herbaceous Habitat**

## Class D. Rock Outcrops and Barrens

Group I. Stands are open barrens of serpentine with sparse cover of mainly vascular species...

**I.A.** Jeffrey pine and foothill pine co-occur at relatively low cover in the overstory and understory (<10%), and shrubs may also be present at relatively low cover (<10%). Overall vegetation cover is less than 15%...

# Pinus jeffreyi-Pinus sabiniana Barren Association

- **I.B.** Coulter pine occurs alone or with foothill pine at relatively low cover in the overstory and understory (<10%). Shrubs and herbs may also be present at relatively low cover (<5% in each layer)...
  - **IB.1.** Coulter pine occurs without foothill pine at elevations usually above 4500 feet...

## Pinus coulteri Barren Association

IB.2. Coulter pine occurs with foothill pine at elevations usually below 4500 feet...

# Pinus sabiniana-Pinus coulteri Barren Association

**I.C.** Heermann's buckwheat is dominant in the overstory as an open shrubland (cover may be <10%)...

## Eriogonum heermannii Alliance

**Group II.** Stands are open rock outcrops with predominant cover by non-vascular vegetation and sparse cover by vascular vegetation...

**II.A.** Various species of lichen co-occur as well as moss on rock outcrops of serpentine or sedimentary substrate...

**Lichen-Moss Type** 

#### TREE-OVERSTORY VEGETATION

### Pinus coulteri-Calocedrus decurrens/Quercus durata Association Coulter Pine - Incense-cedar / Leather Oak Association

#### LOCAL VEGETATION DESCRIPTION

Stands of *Pinus coulteri-Calocedrus decurrens/Quercus durata* Woodland form an open to intermittent tree layer (8-45%, mean 30.2%), with conifers at 5-20m tall and hardwoods at 5-10m tall. *Calocedrus decurrens* is sub-dominant to or co-dominant with *Pinus coulteri* in the tree overstory. *Calocedrus decurrens* is most frequently regenerating in the understory. The shrub layer is open to continuous (15-70%, mean 48.9%) at 0-5 m tall, and the herbaceous layer is open (0.2-3%, mean 0.5%) at 0-0.5m tall. Total vegetation cover is 38-85%, mean 65.6%.

In this association, *Pinus sabiniana* often occurs in the mixed tree overstory and may be regenerating in the understory. In the shrub layer, *Quercus durata* and *Arctostaphylos glauca* are consistently present as co-dominants, while *Rhamnus tomentella* often intermixes as a sub-dominant. The herb layer is sparse and comprised of native forb and grass species, including *Galium andrewsii*, *Viola purpurea* subsp. *quercetorum*, and *Galium porrigens*.

Monardella antonina subsp. benitensis, a CNPS List 4 species, was found in 2 of the 14 stands sampled. *Eriogonum umbellatum* was found in 3 of 14 stands, though there are no vouchers to confirm its variety designation. *Eriogonum umbellatum* var. *bahiiforme*, a CNPS List 4 species, occurs frequently on serpentinite soils and may occur within this association.

#### LOCAL ENVIRONMENTAL DESCRIPTION

Elevation: mid, range 3986-4827ft, mean 4497ft

Aspect: NE, NW

Slope: moderate to steep, range 10-28 degrees, mean 20.4 degrees

Topography: most often undulating, less often convex or concave; lower to top slopes

Small Rock Cover: range 2-26%, mean 15.6% Large Rock Cover: range 0.2-3%, mean 1.1% Litter Cover: range 21.4-82%, mean 51.9% Bare Ground: range 10-59%, mean 27.5%

Parent Material: serpentine

Soil Texture: medium to very fine loamy sand, moderately coarse sandy loam, medium loam,

moderately fine sandy clay loam

This association was sampled in the Arroyo Leona, Clear Creek, East Fork San Carlos Creek, Larious Canyon and Sawmill Creek watersheds within the Serpentine portion of the study area.

### Samples used to describe association: (n=14)

CCBLM053, CCBLM077, CCBLM126, CCBLM127, CCBLM149, CCBLM156, CCBLM163, CCBLM196, CCBLM200, CCBLM291, CCBLM296, CCBLM307, CCBLM308, CCBLM309

Rank: G3S3

### **GLOBAL DISTRIBUTION**

montane Central Coast Ranges

**REFERENCES CITED** Sawyer and Keeler-Wolf 1995

Stratum	Code	Species Name	Con	Avg	Min	Max	
<b>Tree Overstory</b>	PICO3-t	Pinus coulteri	100	19.1	8	30	
	CADE27-t	Calocedrus decurrens	100	8.9	2	22	
	PISA2-t	Pinus sabiniana	64	2.1	0.2	15	
	PIJE-t	Pinus jeffreyi	14	0.1	1	1	
Tree Understory	CADE27-m	Calocedrus decurrens	64	8.0	0.2	4	
	PISA2-m	Pinus sabiniana	29	0.2	0.2	1	
	PICO3-I	Pinus coulteri	14	0.1	0.2	1	
	PICO3-m	Pinus coulteri	14	0.0	0.2	0.2	
	PISA2-I	Pinus sabiniana	14	0.0	0.2	0.2	
Shrub	QUDU4	Quercus durata	100	28.0	7	46	
	ARGL4	Arctostaphylos glauca	93	16.3	1	40	
	RHTO6	Rhamnus tomentella	64	0.7	0.2	3	
	CECU	Ceanothus cuneatus	50	2.6	1	11	
	ARPU5	Arctostaphylos pungens	43	2.0	1	10	
	CHNAM	Chrysothamnus nauseosus subsp. mohavensis	29	0.6	0.2	8	
	GARRY	Garrya	29	0.2	0.2	1	
	TODI	Toxicodendron diversilobum	29	0.1	0.2	0.2	
	ERCA6	Eriodictyon californicum	21	0.0	0.2	0.2	
	RHIL	Rhamnus ilicifolia	14	0.0	0.2	0.2	
Herb	GAAN	Galium andrewsii	57	0.2	0.2	1	
	GAPO	Galium porrigens	36	0.1	0.2	0.2	
	VIPUQ	Viola purpurea subsp. quercetorum	36	0.1	0.2	0.2	
	ELMU3	Elymus multisetus	29	0.1	0.2	1	
	LIBI	Linanthus bicolor	14	0.0	0.2	0.2	
	LUCO	Lupinus concinnus	14	0.0	0.2	0.2	
	MOANB	Monardella antonina subsp. benitensis	14	0.0	0.2	0.2	
	ERUM	Eriogonum umbellatum	21	0.0	0.2	0.2	

## Pinus coulteri-Calocedrus decurrens/Rhamnus tomentella/Aquilegia eximia Association Coulter Pine - Incense Cedar / Hoary Coffeeberry / Van Houtte's Columbine Association

#### LOCAL VEGETATION DESCRIPTION

Stands of *Pinus coulteri-Calocedrus decurrens/Rhamnus tomentella/Aquilegia eximia* Woodland form an open to intermittent tree layer (8-42%, mean 20.4%) at 5-20m tall. *Pinus coulteri* or *Calocedrus decurrens* usually dominates in the tree overstory, and they are frequently regenerating in the understory. The shrub layer is open to intermittent (20-55%, mean 33.0%) at 0.5-2m tall, and the herbaceous layer is open (8-25%, mean 14.8%) at 0-0.5m tall. Total vegetation cover is 45-70%, mean 54.6%.

In this association, *Pinus coulteri* or *Calocedrus decurrens* are usually the dominant trees. Other conifer species such as *Pinus sabiniana* or *Pinus jeffreyi* may intermix in the tree overstory and understory, and they could be co-dominant to dominant. *Chrysothamnus nauseosus* subsp. *mohavensis* and *Rhamnus tomentella* are characteristically present, and they may be co-dominant or one may be dominant. Native grass and forb species that are characteristic in the understory include *Muhlenbergia asperifolia*, *Aquilegia eximia*, *Sisyrinchium bellum*, *Achillea millefolium*, *Solidago guiradonis*, and *Castilleja miniata* subsp. *miniata*.

Solidago guiradonis, a CNPS List 4 species, was found in 4 of 5 stands sampled. *Trichostema rubisepalum* and *Calystegia collina* subsp. *venusta*, which are also CNPS List 4 species, were found in 2 of 5 stands sampled.

### LOCAL ENVIRONMENTAL DESCRIPTION

Elevation: mid, range 3708-4651ft, mean 4244ft Aspect: most often NW, sometimes variable

Slope: gentle, range 1-2 degrees, mean 1.7 degrees

Topography: concave or undulating; bottom Small Rock Cover: range 35-55%, mean 46.2% Large Rock Cover: range 0.2-21%, mean 7.9% Litter Cover: range 1-25%, mean 11.4%

Bare Ground: range 22-35%, mean 29.3%

Parent Material: most often serpentine, less often sedimentary

Soil Texture: medium sand, moderately coarse sandy loam, or medium loam

This association was sampled in the Clear Creek, East Fork San Carlos Creek and Sawmill Creek watersheds within the Serpentine portion of the study area.

Samples used to describe association: (n=5)

CCBLM155, CCBLM192, CCBLM274, CCBLM299, CCBLM566

Rank: G2S2

**GLOBAL DISTRIBUTION** 

montane Central Coast Ranges

**REFERENCES CITED** 

Sawyer and Keeler-Wolf 1995

## Pinus coulteri-Calocedrus decurrens/Rhamnus tomentella/Aquilegia eximia Association

Stratum	Code	Species Name	Con	Avg	Min	Max
Tree Overstory	CADE27-t	Calocedrus decurrens	100	5.6	0.2	20
	PICO3-t	Pinus coulteri	80	10.0	1	35
	PISA2-t	Pinus sabiniana	80	3.2	0.2	10
	PIJE-t	Pinus jeffreyi	80	2.2	0.2	5
Tree Understory	PICO3-m	Pinus coulteri	40	0.1	0.2	0.2
	CADE27-m	Calocedrus decurrens	20	0.0	0.2	0.2
	PICO3-I	Pinus coulteri	20	0.0	0.2	0.2
	PISA2-m	Pinus sabiniana	20	0.0	0.2	0.2
Shrub	RHTO6	Rhamnus tomentella	120	17.5	0.2	33
	CHNAM	Chrysothamnus nauseosus subsp. mohavensis	80	10.0	6	20
	ARGL4	Arctostaphylos glauca	80	3.2	0.2	10
	SABR2	Salix breweri	80	1.6	0.2	5
	ERCA6	Eriodictyon californicum	40	0.1	0.2	0.2
	ARPU5	Arctostaphylos pungens	20	8.0	4	4
	QUDU4	Quercus durata	20	0.4	2	2
Herb	MUAS	Muhlenbergia asperifolia	100	6.0	1	15
	AQEX	Aquilegia eximia	100	0.7	0.2	2
	SIBE	Sisyrinchium bellum	100	0.4	0.2	1
	ACMI2	Achillea millefolium	80	2.0	0.2	6
	SOGU	Solidago guiradonis	80	2.0	1	3
	CAMIM5	Castilleja miniata subsp.	80	0.3	0.2	1
		miniata				
	LETR5	Leymus triticoides	40	8.0	2	2
	CACOV	Calystegia collina subsp. venusta	40	0.1	0.2	0.2
	ELMU3	Elymus multisetus	40	0.1	0.2	0.2
	TRRU	Trichostema rubisepalum	40	0.1	0.2	0.2
	ELGL	Elymus glaucus	20	0.6	3	3
	STPY	Stachys pycnantha	20	0.2	1	1
	AICA	Aira caryophyllea	20	0.0	0.2	0.2
	CLPE	Claytonia perfoliata	20	0.0	0.2	0.2
	ELTRT2	Elymus trachycaulus subsp. teslinensis	20	0.0	0.2	0.2
	EPMI	Epilobium minutum	20	0.0	0.2	0.2
	ERCO17	Eriogonum covilleanum	20	0.0	0.2	0.2
	ESCA2	Eschscholzia californica	20	0.0	0.2	0.2
	MIGU	Mimulus guttatus	20	0.0	0.2	0.2
	POMO5	Polypogon monspeliensis	20	0.0	0.2	0.2
	ZIVEV	Zigadenus venenosus var. venenosus	20	0.0	0.2	0.2

### Pinus coulteri-Calocedrus decurrens-Pinus jeffreyi/Quercus durata Association Coulter Pine - Incense-cedar - Jeffrey Pine / Leather Oak Association

#### LOCAL VEGETATION DESCRIPTION

Stands of *Pinus coulteri-Calocedrus decurrens-Pinus jeffreyi/Quercus durata* Woodland form an open tree layer (10-25%, mean 19.3%), with conifers at 5-15m tall. *Pinus coulteri, Calocedrus decurrens* and *Pinus jeffreyi* are generally co-dominating in the tree overstory and are frequently regenerating in the understory. The shrub layer is open to continuous (0-68%, mean 21.7%) with low shrubs at 0-2m tall and medium to tall shrubs at 1-5m tall. The herbaceous layer is open (0-0.2%, mean 0.2%) at 0-0.5m tall. Total vegetation cover is 18-75%, mean 39.6%.

In this association, *Pinus sabiniana* characteristically intermixes in the mixed conifer overstory as a sub-dominant tree and is occasionally regenerating in the understory. In the shrub layer, *Quercus durata* and *Arctostaphylos glauca* are consistently present as co-dominants, and *Arctostaphylos pungens* is characteristic at sparse cover. *Rhamnus tomentella* often intermixes as a sub-dominant. The herb layer is sparse and comprised of native forb and grass species, including *Galium andrewsii*, *Cordylanthus rigidus*, and *Lupinus concinnus*.

*Eriogonum umbellatum* was found in 1 of 6 stands, though there are no vouchers to confirm its variety designation. *Eriogonum umbellatum* var. *bahiiforme*, a CNPS List 4 species, occurs frequently on serpentinite soils and may occur within this association.

### LOCAL ENVIRONMENTAL DESCRIPTION

Elevation: mid, range 4057-4868ft, mean 4366ft Aspect: most often NW or NE, less often SE

Slope: moderate to somewhat steep, range 8-22 degrees, mean 17.4 degrees

Topography: most often undulating, less often convex or concave; lower to upper slopes

Small Rock Cover: range 5-40%, mean 25.8% Large Rock Cover: range 0.2-10%, mean 3.2% Litter Cover: range 15-70%, mean 32.8% Bare Ground: range 15-73%, mean 35%

Parent Material: serpentine

Soil Texture: coarse sand to moderately coarse to very fine sandy loam

This association was sampled in the East Fork San Carlos Creek and Sawmill Creek watersheds within the Serpentine portion of the study area.

### Samples used to describe association: (n=6)

CCBLM018, CCBLM060, CCBLM279, CCBLM280, CCBLM281, CCBLM301

Rank: G2S2

### **GLOBAL DISTRIBUTION**

montane Central Coast Ranges

### **REFERENCES CITED**

Sawyer and Keeler-Wolf 1995

## Pinus coulteri-Calocedrus decurrens-Pinus jeffreyi/Quercus durata Association

Stratum	Code	Species Name	Con	Avg	Min	Max
<b>Tree Overstory</b>	PIJE-t	Pinus jeffreyi	100	8.7	3	18
	PICO3-t	Pinus coulteri	100	5.7	2	10
	CADE27-t	Calocedrus decurrens	100	4.3	1	10
	PISA2-t	Pinus sabiniana	83	2.4	0.2	11
Tree Understory	CADE27-m	Calocedrus decurrens	83	1.0	0.2	5
	PIJE-m	Pinus jeffreyi	83	0.6	0.2	1
	PISA2-m	Pinus sabiniana	67	1.4	0.2	8
	PICO3-m	Pinus coulteri	50	1.3	1	5
	PIJE-I	Pinus jeffreyi	50	0.1	0.2	0.2
	PISA2-I	Pinus sabiniana	50	0.1	0.2	0.2
	CADE27-I	Calocedrus decurrens	17	0.0	0.2	0.2
	PICO3-I	Pinus coulteri	17	0.0	0.2	0.2
Shrub	ARGL4	Arctostaphylos glauca	100	14.3	1	33
	QUDU4	Quercus durata	100	8.9	0.2	23
	ARPU5	Arctostaphylos pungens	83	1.4	0.2	4
	RHTO6	Rhamnus tomentella	67	1.5	0.2	6
	CECU	Ceanothus cuneatus	33	0.5	0.2	3
	CHNAM	Chrysothamnus nauseosus subsp. mohavensis	17	0.0	0.2	0.2
	RHIL	Rhamnus ilicifolia	17	0.0	0.2	0.2
Herb	GAAN	Galium andrewsii	33	0.1	0.2	0.2
	CORI2	Cordylanthus rigidus	17	0.0	0.2	0.2
	ERUM	Eriogonum umbellatum	17	0.3	2	2
	LUCO	Lupinus concinnus	17	0.0	0.2	0.2
	VIPUQ	Viola purpurea subsp. quercetorum	17	0.0	0.2	0.2
Cryptogam	MOSS	Moss	17	0.2	1	1

## Pinus coulteri-Pinus sabiniana/Quercus durata-Arctostaphylos pungens Association Coulter Pine - Foothill Pine / Leather Oak - Pointleaf Manzanita Association

#### LOCAL VEGETATION DESCRIPTION

Stands of *Pinus coulteri-Pinus sabiniana/Quercus durata-Arctostaphylos pungens* Woodland form an open to intermittent tree layer (6-55%, mean 24%), with conifers at 5-20m tall. *Pinus coulteri* dominates or co-dominates with *Pinus sabiniana* in the tree overstory, and both species are sometimes regenerating in the understory. The shrub layer is open to continuous (25-82%, mean 59.2%) at 0-5m tall, and the herbaceous layer is open (0-1%, mean 0.2%) at 0-0.5m tall. Total vegetation cover is 32-90%, mean 72.0 %.

In this association, *Pinus coulteri* is dominant and *P. sabiniana* is sub-dominant to co-dominant, while other conifers such as *Calocedrus decurrens* and *Pinus jeffreyi* may occur in the tree overstory at sparse cover and may be regenerating in the understory. In the shrub layer, *Quercus durata* dominates or co-dominates with other shrubs. *Arctostaphylos pungens* is characteristically present and may be low in cover to co-dominant with *Quercus durata*. *Ceanothus cuneatus* is also characteristically present as a sub-dominant. The sparse understory herb layer is comprised of mostly native grasses and forbs, including *Galium andrewsii* and *Elymus multisetus*.

Monardella antonina subsp. benitensis, a CNPS List 4 species, was found in 2 of 20 stands sampled. Calystegia collina subsp. venusta, also a CNPS List 4 species, was found in 1 of 20 stands sampled.

### LOCAL ENVIRONMENTAL DESCRIPTION

Elevation: mid, range 4192-5235ft, mean 4736ft

Aspect: all aspects (except flat)

Slope: most often somewhat steep, less often gentle to moderately steep, range 5-25 degrees,

mean 16.7 degrees

Topography: most often undulating, less often convex or concave; bottom to top slopes, most often

middle to top slopes

Small Rock Cover: range 1-55%, mean 17.2% Large Rock Cover: range 0-6%, mean 1.3% Litter Cover: range 19-89%, mean 60.2% Bare Ground: range 3-48%, mean 17.2%

Parent Material: serpentine

Soil Texture: varies from coarse loamy sand to moderately fine, sandy clay loam to silty clay loam

This association was sampled in the Canada Azul, Clear Creek, East Fork San Carlos Creek and Sawmill Creek watersheds within the Serpentine portion of the study area.

### Samples used to describe association: (n=20)

CCBLM013, CCBLM057, CCBLM058, CCBLM071, CCBLM075, CCBLM107, CCBLM154, CCBLM161, CCBLM194, CCBLM201, CCBLM202, CCBLM283, CCBLM284, CCBLM285, CCBLM286, CCBLM310, CCBLM311, CCBLM313, CCBLM314, CCBLM315

Rank: G3S3

### **GLOBAL DISTRIBUTION**

montane Central Coast Ranges

### **REFERENCES CITED**

Sawyer and Keeler-Wolf 1995

### Pinus coulteri-Pinus sabiniana/Quercus durata-Arctostaphylos pungens Association

Stratum	Code	Species Name	Con	Avg	Min	Max	
Tree Overstory	PICO3-t	Pinus coulteri	100	17.1	1	50	
	PISA2-t	Pinus sabiniana	90	6.9	0.2	30	
	CADE27-t	Calocedrus decurrens	65	0.4	0.2	3	
Tree Understory	PISA2-m	Pinus sabiniana	50	8.0	0.2	5	
	PICO3-m	Pinus coulteri	40	1.5	0.2	12	
	CADE27-m	Calocedrus decurrens	15	0.0	0.2	0.2	
Shrub	QUDU4	Quercus durata	100	36.6	5	80	
	ARPU5	Arctostaphylos pungens	100	12.8	1	35	
	CECU	Ceanothus cuneatus	90	3.1	0.2	10	
	RHTO6	Rhamnus tomentella	80	8.0	0.2	3	
	ARGL4	Arctostaphylos glauca	70	6.7	0.2	25	
	GARRY	Garrya	50	0.6	0.2	3	
	ERCA6	Eriodictyon californicum	40	0.1	0.2	1	
	CHNAM	Chrysothamnus nauseosus subsp. mohavensis	35	0.2	0.2	2	
	RHIL	Rhamnus ilicifolia	20	0.0	0.2	0.2	
	ERCO25	Eriophyllum confertiflorum	15	0.0	0.2	0.2	
	ADFA	Adenostoma fasciculatum	10	0.2	0.2	4	
Herb	GAAN	Galium andrewsii	45	0.1	0.2	0.2	
	ELMU3	Elymus multisetus	25	0.1	0.2	0.2	
	MOANB	Monardella antonina subsp. benitensis	10	0.1	0.2	1	
	GAPO	Galium porrigens	10	0.0	0.2	0.2	
	LUCO	Lupinus concinnus	10	0.0	0.2	0.2	

### Pinus coulteri/Arctostaphylos glauca Association Coulter Pine / Bigberry Manzanita Association

### LOCAL VEGETATION DESCRIPTION

Stands of *Pinus coulteri/Arctostaphylos glauca* Woodland form an open tree layer (12-25%, mean 17%), at 5-35m tall. *Pinus coulteri* dominates in the tree overstory and is frequently regenerating in the understory. The shrub layer is open to intermittent (12-55%, mean 32.5%) with low shrubs at 0-2m tall and with tall shrubs at 1-5m tall. The herbaceous layer is open (0.2-8%, mean 3.3%) at 0-0.5m tall. Total vegetation cover is 30-55%, mean 44.5%.

In the *Pinus coulteri/Arctostaphylos glauca* Association, *Pinus coulteri* is dominant though other conifer species such as *Pinus sabiniana*, *Calocedrus decurrens*, and *Pinus jeffreyi* frequently intermix at low cover in the tree overstory and understory. *Arctostaphylos glauca* is consistently present as the dominant shrub, while shrubs *Rhamnus tomentella*, *Chrysothamnus nauseosus* subsp. *mohavensis*, and *Eriodictyon californicum* are characteristically present at sparse cover. Native grass *Elymus multisetus* is characteristic in the herb understory, while a variety of other herbs may also occur (see species table).

*Eriogonum umbellatum* was found in 2 of 4 stands, though there are no vouchers to confirm its variety designation. *Eriogonum umbellatum* var. *bahiiforme*, a CNPS List 4 species, occurs frequently on serpentinite soils and may occur within this association.

### LOCAL ENVIRONMENTAL DESCRIPTION

Elevation: mid, range 4229-4481ft, mean 4379ft

Aspect: NE and SW

Slope: somewhat steep to steep, range 20-35 degrees, mean 26.5 degrees

Topography: undulating or flat; low to upper slopes Small Rock Cover: range 7-30%, mean 17% Large Rock Cover: range 0.2-12%, mean 3% Litter Cover: range 47-69%, mean 57% Bare Ground: range 5.8-30%, mean 19%

Parent Material: frequently serpentine, occasionally sedimentary

Soil Texture: medium sand, medium to very fine sandy loam, moderately fine sandy clay loam

This association was sampled in the East Fork San Carlos Creek and the Sawmill Creek watersheds within the Western Non-Serpentine and the Serpentine portions of the study area.

Samples used to describe association: (n=4) CCBLM070, CCBLM297, CCBLM300, CCBLM306

Rank: G3S3

GLOBAL DISTRIBUTION montane Central Coast Ranges

### REFERENCES CITED

Sawyer and Keeler-Wolf 1995

### Pinus coulteri/Arctostaphylos glauca Association

Stratum	Code	Species Name	Con	Avg	Min	Max
<b>Tree Overstory</b>	PICO3-t	Pinus coulteri	100	11.3	2	18
	PISA2-t	Pinus sabiniana	100	4.5	1	13
	CADE27-t	Calocedrus decurrens	75	0.6	0.2	2
	PIJE-t	Pinus jeffreyi	50	1.3	1	4
Tree Understory	PICO3-m	Pinus coulteri	75	8.0	0.2	2
	PISA2-m	Pinus sabiniana	50	0.3	0.2	1
	CADE27-m	Calocedrus decurrens	25	0.1	0.2	0.2
	PIJE-m	Pinus jeffreyi	25	0.1	0.2	0.2
Shrub	ARGL4	Arctostaphylos glauca	100	26.8	6	50
	RHTO6	Rhamnus tomentella	100	1.0	0.2	2
	CHNAM	Chrysothamnus nauseosus subsp. mohavensis	100	1.0	1	1
	ERCA6	Eriodictyon californicum	100	0.9	0.2	2
	QUDU4	Quercus durata	75	8.0	0.2	2
	ARPU5	Arctostaphylos pungens	50	2.0	0.2	8
	CECU	Ceanothus cuneatus	25	0.5	2	2
	BEAQD	Berberis aquifolium var. dictyota	25	0.1	0.2	0.2
	RHIL	Rhamnus ilicifolia	25	0.1	0.2	0.2
Herb	ELMU3	Elymus multisetus	100	2.8	0.2	8
	ERCA14	Erysimum capitatum	50	0.1	0.2	0.2
	GAAN	Galium andrewsii	50	0.1	0.2	0.2
	CORI2	Cordylanthus rigidus	25	0.5	2	2
	ASAC	Astragalus accidens	25	0.1	0.2	0.2
	ERIOG	Eriogonum	25	0.1	0.2	0.2
	SIBE	Sisyrinchium bellum	25	0.1	0.2	0.2
	ERUM	Eriogonum umbellatum	50	0.1	0.2	0.2

### Pinus coulteri/Quercus durata Association Coulter Pine / Leather Oak Association

#### LOCAL VEGETATION DESCRIPTION

Stands of *Pinus coulteri/Quercus durata* Woodland form an open tree layer (10-25%, mean 16.7%) at 5-20m tall. *Pinus coulteri* dominates in the tree overstory and is infrequently regenerating in the understory. The shrub layer is intermittent to continuous (35-75%, mean 57.4%) at low: 0-2, tall: 2-5m tall, and the herbaceous layer is open (0.2-7%, mean 1.2%) at 0-0.5m tall. Total vegetation cover is 48-75%, mean 65.4%.

In the *Pinus coulteri/Quercus durata* Association, *Pinus coulteri* is dominant though other conifer species such as *Pinus sabiniana*, *Pinus jeffreyi*, and *Calocedrus decurrens* may also occur at low cover in the tree overstory and understory. *Quercus durata* is consistently present as the dominant shrub species, while *Arctostaphylos glauca*, *Ceanothus cuneatus*, and *Rhamnus tomentella* are characteristically present as sub-dominant shrubs. The herb layer is sparse and may include species such as *Galium andrewsii*, *Achillea millefolium*, and *Monardella antonina* subsp. *benitensis*.

Monardella antonina subsp. benitensis, a CNPS List 4 species, was found on 2 of the 7 stands sampled.

#### LOCAL ENVIRONMENTAL DESCRIPTION

Elevation: mid, range 3369-4880ft, mean 4435ft Aspect: most often NE, less often NW, rarely SW

Slope: somewhat steep, range 15-26 degrees, mean 20.5 degrees Topography: frequently undulating, rarely convex; lower to top slopes

Small Rock Cover: range 5-60%, mean 25.4% Large Rock Cover: range 0.2-2.4%, mean 1% Litter Cover: range 12-74%, mean 47.7% Bare Ground: range 5-60%, mean 22.3%

Parent Material: serpentine

Soil Texture: coarse to very fine loamy sand, moderately coarse sandy loam, medium loam

This association was sampled in the Arroyo Leona, Canada Azul, Clear Creek, Larious Canyon and Sawmill Creek watersheds within the Serpentine portion of the study area.

### Samples used to describe association: (n=7)

CCBLM056, CCBLM068, CCBLM101, CCBLM105, CCBLM110, CCBLM151, CCBLM159

Rank: G3S3

#### **GLOBAL DISTRIBUTION**

montane Central Coast Ranges

### REFERENCES CITED

Sawyer and Keeler-Wolf 1995

### Pinus coulteri/Quercus durata Association

Stratum	Code	Species Name	Con	Avg	Min	Max
<b>Tree Overstory</b>	PICO3-t	Pinus coulteri	100	15.4	10	25
	PISA2-t	Pinus sabiniana	86	0.9	0.2	3
	CADE27-t	Calocedrus decurrens	43	0.5	0.2	2
	PIJE-t	Pinus jeffreyi	43	0.3	0.2	1
Tree Understory	PICO3-m	Pinus coulteri	14	0.7	5	5
	CADE27-m	Calocedrus decurrens	14	0.1	1	1
	PISA2-I	Pinus sabiniana	14	0.0	0.2	0.2
Shrub	QUDU4	Quercus durata	100	31.4	20	40
	ARGL4	Arctostaphylos glauca	100	13.7	2	30
	CECU	Ceanothus cuneatus	100	9.7	0.2	30
	RHTO6	Rhamnus tomentella	100	1.9	0.2	4
	ERCA6	Eriodictyon californicum	86	0.4	0.2	2
	CHNAM	Chrysothamnus nauseosus subsp. mohavensis	57	0.1	0.2	0.2
	GARRY	Garrya	57	0.1	0.2	0.2
	RHIL	Rhamnus ilicifolia	43	0.2	0.2	1
	ADFA	Adenostoma fasciculatum	14	0.0	0.2	0.2
	ARPU5	Arctostaphylos pungens	14	0.0	0.2	0.2
	BEAQD	Berberis aquifolium var. dictyota	14	0.0	0.2	0.2
	TODI	Toxicodendron diversilobum	14	0.0	0.2	0.2
Herb	GAAN	Galium andrewsii	71	0.1	0.2	0.2
	ACMI2	Achillea millefolium	29	0.3	0.2	2
	MOANB	Monardella antonina subsp. benitensis	29	0.2	0.2	1
	GAPO	Galium porrigens	14	0.0	0.2	0.2
	LUCO	Lupinus concinnus	14	0.0	0.2	0.2
	VIPUQ	Viola purpurea subsp. quercetorum	14	0.0	0.2	0.2

## *Pinus coulteri-Quercus chrysolepis* Alliance (no association defined) Coulter Pine - Canyon Live Oak Alliance

### LOCAL VEGETATION DESCRIPTION

Stands of *Pinus coulteri-Quercus chrysolepis* Woodland form an intermittent tree layer (48-50%, mean 49%), with conifers at 15-20m tall and hardwoods at 5-15m tall. In the two stands sampled, *Quercus chrysolepis* is dominant and *Pinus coulteri* is sub-dominant in the tree overstory, and both species can be regenerating in the understory. The shrub layer is open to intermittent (5-45%, mean 25%) with low shrubs at 0-0.5 tall and with tall shrubs at 2-5m tall. The herbaceous layer is open (0.2%, mean 0.2%) at 0-0.5m tall. Total vegetation cover is 53-85%, mean 69%.

In this alliance, *Calocedrus decurrens* and *Pinus sabiniana* may be present at sparse cover in the overstory tree layer, and they may be regenerating in the understory. The shrub layer may include species such as *Toxicodendron diversilobum*, *Quercus durata*, and *Ceanothus cuneatus*. The herb understory consists of native grasses and forbs such as *Claytonia perfoliata*, *Poa secunda*, and *Melica torreyana*.

### LOCAL ENVIRONMENTAL DESCRIPTION

Elevation: mid, range 4000-4497ft, mean 4249ft

Aspect: NE

Slope: steep, range 30-40 degrees, mean 35 degrees

Topography: convex; lower to upper slopes Small Rock Cover: range 13-15%, mean 14% Large Rock Cover: range 1-4%, mean 2.5% Litter Cover: range 72-74%, mean 73% Bare Ground: range 5-5%, mean 5% Parent Material: serpentine or sedimentary Soil Texture: moderately coarse sandy loam

This alliance was sampled in the East Fork San Carlos Creek and the Sawmill Creek watersheds within the Western Non-Serpentine and the Serpentine portions of the study area.

Samples used to describe alliance: (n=2)

CCBLM011, CCBLM303

Rank: G5S5

### **GLOBAL DISTRIBUTION**

montane Central Coast, montane Transverse Ranges, montane Peninsular Ranges, Baja CA

### REFERENCES CITED

Klein and Evens 2005, NatureServe 2005, Sawyer and Keeler-Wolf 1995, Holland 1986

## Pinus coulteri-Quercus chrysolepis Alliance (no association defined)

Stratum	Code	Species Name	Con	Avg	Min	Max
<b>Tree Overstory</b>	QUCH2-t	Quercus chrysolepis	100	46.0	40	52
	PICO3-t	Pinus coulteri	100	7.5	7	8
	CADE27-t	Calocedrus decurrens	100	0.2	0.2	0.2
	PISA2-t	Pinus sabiniana	50	0.5	1	1
Tree Understory	PICO3-m	Pinus coulteri	50	2.5	5	5
	PICO3-I	Pinus coulteri	50	0.1	0.2	0.2
	PISA2-m	Pinus sabiniana	50	0.1	0.2	0.2
Shrub	TODI	Toxicodendron diversilobum	100	2.1	0.2	4
	QUDU4	Quercus durata	100	1.1	0.2	2
	CECU	Ceanothus cuneatus	100	0.2	0.2	0.2
	CELE2	Ceanothus leucodermis	50	11.5	23	23
	FRCA6	Fremontodendron californicum	50	1.0	2	2
	RHTO6	Rhamnus tomentella	50	1.0	2	2
	BEAQD	Berberis aquifolium var. dictyota	50	0.1	0.2	0.2
	CHNAM	Chrysothamnus nauseosus subsp. mohavensis	50	0.1	0.2	0.2
	PRVID2	Prunus virginiana subsp. demissa	50	0.1	0.2	0.2
	RICAC	Ribes californicum var. californicum	50	0.1	0.2	0.2
Herb	CLPE	Claytonia perfoliata	50	1.0	2	2
	METO	Melica torreyana	50	0.1	0.2	0.2
	POSE	Poa secunda	50	0.1	0.2	0.2

## *Pinus jeffreyi* Alliance (no association defined) Jeffrey Pine Alliance

### LOCAL VEGETATION DESCRIPTION

Stands of *Pinus sabiniana jeffreyi* Woodland form an open tree layer (13-17%, mean 15.0%), with conifers at 10-20m tall and hardwoods at 5-10m tall. *Pinus jeffreyi* dominates in the tree overstory, or it may co-dominate with *Pinus sabiniana*. The shrub layer is open to continuous (25-70%, mean 47.5%) with low shrubs at 0-2m tall and with tall shrubs at 1-5m tall. The herbaceous layer is open to continuous (3-30%, mean 16.5%) at 0-0.5m tall. Total vegetation cover is 37-80%, mean 58.5%.

In this alliance, *Pinus jeffreyi* is dominant in the tree overstory, or it may sometimes co-dominate with *Pinus sabiniana*. Both tree species may be regenerating in the understory. The shrub layer has higher cover than the tree layer in the two stands sampled, with *Prunus virginiana* highly abundant in one stand and *Arctostaphylos glauca* dominant in the other. The herb understory exclusively contains native species, with *Viola purpurea* subsp. *quercetorum* characteristic in two stands and with *Claytonia perfoliata* highly abundant in one stand.

### LOCAL ENVIRONMENTAL DESCRIPTION

Elevation: mid, range 3675-4013ft, mean 3844ft

Aspect: NE or NW

Slope: moderate to somewhat steep, range 11-24 degrees, mean 17.5 degrees

Topography: concave; lower to upper slopes Small Rock Cover: range 20-24%, mean 22% Large Rock Cover: range 0-0.3%, mean 0.2% Litter Cover: range 45-64%, mean 54.5% Bare Ground: range 8-33%, mean 20.5%

Parent Material: sedimentary

Soil Texture: coarse loamy sand, medium loam

This association was sampled in the Clear Creek and Sawmill Creek watersheds within the Serpentine portion of the study area.

### Samples used to describe alliance: (n=2)

CCBLM001, CCBLM016

Rank: G4S4 (Alliance)

### **GLOBAL DISTRIBUTION**

montane North Coast Ranges, montane Central Coast Ranges, low elevations of the Klamath Ranges, montane Klamath Ranges, subalpine Klamath Ranges, inner montane Transverse Ranges, montane Peninsular Ranges, Baja CA

#### **REFERENCES CITED**

NatureServe 2005, Jimerson et al. 1995, Sawyer and Keeler-Wolf 1995, Holland 1986, Kruckeberg 1984

## Pinus jeffreyi Alliance

Stratum	Code	Species Name	Con	Avg	Min	Max
<b>Tree Overstory</b>	PIJE-t	Pinus jeffreyi	100	10.0	10	10
	PISA2-t	Pinus sabiniana	100	4.0	3	5
	CADE27-t	Calocedrus decurrens	50	1.0	2	2
Tree Understory	PISA2-m	Pinus sabiniana	50	1.5	3	3
	PIJE-m	Pinus jeffreyi	50	1.0	2	2
	PIJE-I	Pinus jeffreyi	50	0.1	0.2	0.2
Shrub	PRVID2	Prunus virginiana subsp. demissa	50	35.0	70	70
	ARGL4	Arctostaphylos glauca	50	9.0	18	18
	ERCA6	Eriodictyon californicum	50	1.5	3	3
	RHTO6	Rhamnus tomentella	50	1.5	3	3
	AMUT	Amelanchier utahensis	50	0.5	1	1
	CECU	Ceanothus cuneatus	50	0.5	1	1
	BEAQD	Berberis aquifolium var. dictyota	50	0.1	0.2	0.2
Herb	VIPUQ	Viola purpurea subsp. quercetorum	100	1.0	1	1
	CLPE	Claytonia perfoliata	50	15.0	30	30
	CRYPT	Cryptantha	50	0.5	1	1
	LILE3	Linum lewisii	50	0.5	1	1
	ACMI2	Achillea millefolium	50	0.1	0.2	0.2
	ALBU	Allium burlewii	50	0.1	0.2	0.2
	ARDO3	Artemisia douglasiana	50	0.1	0.2	0.2
	ELMU3	Elymus multisetus	50	0.1	0.2	0.2
	GAAN	Galium andrewsii	50	0.1	0.2	0.2
	GAPO	Galium porrigens	50	0.1	0.2	0.2
	SILE2	Silene lemmonii	50	0.1	0.2	0.2
Cryptogam	MOSS	Moss	50	1.0	2	2

## Pinus sabiniana/Juniperus californica/Annual-Perennial Herb Association Foothill Pine / California Juniper / Annual - Perennial Herb Association

#### LOCAL VEGETATION DESCRIPTION

Stands of *Pinus sabiniana/Juniperus californica/*Annual-Perennial Herb Woodland form an open tree layer (10-20%, mean 14.0%), with conifers at 10-20m tall and hardwoods at 5-10m tall. *Pinus sabiniana* dominates in the tree overstory and is infrequently regenerating in the understory. The shrub layer is open to intermittent (13-65%, mean 30.1%) with low shrubs at 0-2m tall and with tall shrubs at 1-5m tall. The herbaceous layer is open to continuous (20-70%, mean 45%) at 0-0.5m tall. Total vegetation cover is 45-90%, mean 69.7%.

In this association, *Pinus sabiniana* is dominant in the tree overstory, while *Quercus douglasii* is occasionally present in at lower cover in the overstory or understory. In the shrub layer, *Juniperus californica* and *Eriophyllum confertiflorum* are characteristically present at low cover, and *Eriogonum fasciculatum* var. *foliolosum* often occurs and may be dominant in this layer. Non-native grasses *Bromus madritensis* and *Avena* spp., and native grasses *Vulpia microstachys*, and *Poa secunda* are often present with a variety of other grass and forb species in the herb understory.

Eriogonum nudum var. indictum, Acanthomintha obovata subsp. obovata, Clarkia breweri and Monardella antonina subsp. benitensis are CNPS List 4 species. Each species was found in 1 of the 7stands sampled.

#### LOCAL ENVIRONMENTAL DESCRIPTION

Elevation: low to mid, range 1970-3768ft, mean 3203ft

Aspect: most often NW, less often SW or SE

Slope: somewhat steep to steep, range 25-40 degrees, mean 31.1 degrees

Topography: most often undulating, less often flat, concave or convex; lower to top slopes

Small Rock Cover: range 0-75%, mean 14.6% Large Rock Cover: range 0-7%, mean 1.3% Litter Cover: range 4.2-76%, mean 40.7% Bare Ground: range 7-91%, mean 39.8%

Parent Material: sedimentary

Soil Texture: coarse sand, moderately fine clay loam, moderately fine silty clay loam, fine sandy clay

This association was sampled in the Ne Hi Canyon, Pine Canyon and Urruttia Canyon watersheds within the Eastern Non-Serpentine portion of the study area.

#### Samples used to describe association: (n=7)

CCBLM420, CCBLM425, CCBLM467, CCBLM469, CCBLM507, CCBLM537, CCBLM549

Rank: G3S3

### **GLOBAL DISTRIBUTION**

Coast Ranges, western Transverse Ranges, Sierra Nevada

#### **REFERENCES CITED**

Holland 1986

### Pinus sabiniana/Juniperus californica/Annual-Perennial Herb Association

Stratum	Code	Species Name	Con	Avg	Min	Max
<b>Tree Overstory</b>	PISA2-t	Pinus sabiniana	100	11.4	9	15
	QUDO-t	Quercus douglasii	43	1.3	0.2	5
Tree Understory	QUDO-m	Quercus douglasii	29	1.1	2	6
	PISA2-m	Pinus sabiniana	14	0.4	3	3
	QUWI2-m	Quercus wislizeni	14	0.0	0.2	0.2
Shrub	JUCA7	Juniperus californica	86	4.6	1	10
	ERLI6	Ericameria linearifolia	71	1.7	0.2	7
	ERCO25	Eriophyllum confertiflorum	71	1.2	0.2	5
	ERFAF2	Eriogonum fasciculatum var. foliolosum	43	6.0	0.2	40
	QUJO3	Quercus john-tuckeri	29	2.6	5	13
	CHNAM	Chrysothamnus nauseosus subsp. mohavensis	29	1.1	1	7
	CEBE3	Cercocarpus betuloides	29	0.1	0.2	0.2
	LUAL4	Lupinus albifrons	29	0.1	0.2	0.2
	RHIL	Rhamnus ilicifolia	29	0.1	0.2	0.2
	YUWH	Yucca whipplei	14	2.9	20	20
	ERFAP	Eriogonum fasciculatum var. polifolium	14	0.7	5	5
	FRDI2	Fraxinus dipetala	14	0.7	5	5
	ARCA11	Artemisia californica	14	0.6	4	4
	CECU	Ceanothus cuneatus	14	0.1	1	1
	ERCA6	Eriodictyon californicum	14	0.1	1	1
	GUCA	Gutierrezia californica	14	0.1	1	1
	CELE2	Ceanothus leucodermis	14	0.0	0.2	0.2
	RIQU	Ribes quercetorum	14	0.0	0.2	0.2
	SAME5	Sambucus mexicana	14	0.0	0.2	0.2
	SYALL	Symphoricarpos albus var. laevigatus	14	0.0	0.2	0.2
	SYMO	Symphoricarpos mollis	14	0.0	0.2	0.2
Herb	BRMA3	Bromus madritensis	71	8.9	5	25
	AVENA	Avena	71	7.7	1	30
	VUMI	Vulpia microstachys	71	2.3	0.2	10
	POSE	Poa secunda	71	0.3	0.2	1
	BRHO2	Bromus hordeaceus	57	15.0	5	45
	VUMY	Vulpia myuros	57	5.3	0.2	25
	BRAR3	Bromus arenarius	57	2.9	0.2	20
	ERCI6	Erodium cicutarium	29	1.7	2	10
	BRDI3	Bromus diandrus	29	0.1	0.2	0.2
	GAPO	Galium porrigens	29	0.1	0.2	0.2
	CEME2	Centaurea melitensis	14	0.3	2	2
	PLER3	Plantago erecta	14	0.3	2	2

### Pinus sabiniana/Juniperus californica/Annual-Perennial Herb Association

Stratum	Code	Species Name	Con	Avg	Min	Max
Herb	ERNUI	Eriogonum nudum var. indictum	14	0.1	1	1
	MOVI2	Monardella villosa	14	0.1	1	1
	NAPU2	Navarretia pubescens	14	0.1	1	1
	ACOB	Acanthomintha obovata	14	0.0	0.2	0.2
	CLBR	Clarkia breweri	14	0.0	0.2	0.2
	CORI2	Cordylanthus rigidus	14	0.0	0.2	0.2
	GAAN	Galium andrewsii	14	0.0	0.2	0.2
	LINAN2	Linanthus	14	0.0	0.2	0.2
	LOUT	Lomatium utriculatum	14	0.0	0.2	0.2
	MECA2	Melica californica	14	0.0	0.2	0.2
	MEIM	Melica imperfecta	14	0.0	0.2	0.2
	MOANB	Monardella antonina subsp. benitensis	14	0.0	0.2	0.2
	MODO	Monardella douglasii	14	0.0	0.2	0.2
	NAPR2	Navarretia prostrata	14	0.0	0.2	0.2
	TRWI3	Trifolium willdenowii	14	0.0	0.2	0.2
	LUPIN	Lupinus	14	0.0	0.2	0.2

### Populus fremontii Alliance (no association defined)

### **Fremont Cottonwood Alliance**

#### LOCAL VEGETATION DESCRIPTION

In one stand of *Populus fremontii* Woodland, the tree layer is open (12%), with hardwoods at 10-15m tall. *Populus fremontii* dominates in the tree overstory. The shrub layer is open (20%) with low shrubs at 0.5-1, and tall shrubs at 2-5m tall. The herbaceous layer is open (5%) at 0-0.5m tall. Total vegetation cover is 16%.

In one stand of this alliance, *Tamarix* sp. is present in the tree understory. A combination of xeric and riparian shrubs may occur in the shrub layer (see species table), with *Baccharis salicifolia* dominant. A variety of non-native herbs occupy the herb understory, including various grasses such as *Bromus* spp., *Distichlis spicata*, and *Vulpia myuros*, and the forb *Centaurea melitensis*.

### LOCAL ENVIRONMENTAL DESCRIPTION

Elevation: 1672ft Aspect: SW

Slope: gentle, 2 degrees

Topography: undulating; bottom Small Rock Cover: 65.4% Large Rock Cover: 4.4%

Litter Cover: range 10.9% Bare Ground: range 17.4% Parent Material: sandy alluvium

Soil Texture: medium to very fine sandy loam

This alliance was sampled in the Pine Canyon watershed within the Eastern Non-Serpentine portion of the study area.

### Samples used to describe alliance: (n=1)

CCBLM506

Rank: G5S5 (Alliance)

### **GLOBAL DISTRIBUTION**

North Coast, northern Central Coast, Central Valley, Klamath foothills, Cascade Range foothills, Sierra Nevada foothills, South Coast, inner montane Transverse Ranges, montane Peninsular Ranges, Great Basin, Mojave Desert, Colorado Desert, Baja CA

### REFERENCES CITED

Klein and Evens 2005, NatureServe 2005, Thomas et al. 2004, Sawyer and Keeler-Wolf 1995

### Populus fremontii Alliance (no association defined)

Stratum	Code	Species Name	Con	Avg	Min	Max
<b>Tree Overstory</b>	POFR2-t	Populus fremontii	100	10.0	10	10
Tree Understory	TAMAR2	Tamarix	100	0.2	0.2	0.2
Shrub	BASA4	Baccharis salicifolia	100	18.0	18	18
	JUCA7	Juniperus californica	100	2.0	2	2
	HASQ2	Hazardia squarrosa	100	1.0	1	1
	ARCA11	Artemisia californica	100	0.2	0.2	0.2
	GUCA	Gutierrezia californica	100	0.2	0.2	0.2
	NIGL	Nicotiana glauca	100	0.2	0.2	0.2
Herb	BRDI3	Bromus diandrus	100	3.0	3	3
	BRHO2	Bromus hordeaceus	100	2.0	2	2
	BRMA3	Bromus madritensis	100	1.0	1	1
	CEME2	Centaurea melitensis	100	0.2	0.2	0.2
	DISP	Distichlis spicata	100	0.2	0.2	0.2
	VUMY	Vulpia myuros	100	0.2	0.2	0.2

## **Quercus chrysolepis Alliance** (no association defined) Canyon Live Oak Alliance

### LOCAL VEGETATION DESCRIPTION

Stands of *Quercus chrysolepis* Woodland and Forest form an open to continuous tree layer (9-75%, mean 44.3%), with conifers at 10-20m tall and hardwoods at 5-10m tall. *Quercus chrysolepis* dominates the overstory and may be regenerating in the understory. The shrub layer is open to continuous (3-70%, mean 30.4%) with low shrubs at 0-2m and tall shrubs at 0.5-5m tall. The herbaceous layer is open to intermittent (1-60%, mean 19.3%) at 0-0.5m tall. Total vegetation cover is 65-80%, mean 74.4%.

In this alliance, *Quercus chrysolepis* is dominant as an overstory tree or as a regenerating, understory tree. *Pinus sabiniana, Quercus douglasii,* and *Pinus jeffreyi* may occur in the tree canopy and in the understory at low cover. In the shrub layer, *Symphoricarpos albus* var. *laevigatus* and *Garrya (flavescens)* are often present at low cover, and they co-occur with a variety of other chaparral species (see species table). Mixtures of native and non-native forbs and grasses occupy the herb understory.

Acanthomintha obovata subsp. obovata, a CNPS list 4 species, was found in 1 of the 7 stands sampled.

#### LOCAL ENVIRONMENTAL DESCRIPTION

Elevation: mid, range 3290-4644ft, mean 4090ft Aspect: most often NE, less often NW, rarely none/flat

Slope: somewhat steep to steep (rarely flat), range (0)26-35 degrees, mean 25 degrees Topography: most often convex, less often flat, concave or undulating; mid to top slopes

Small Rock Cover: range 0.2-20%, mean 11.5% Large Rock Cover: range 1-23%, mean 7.8% Litter Cover: range 38-85%, mean 62% Bare Ground: range 3-39%, mean 15.3%

Parent Material: most often sedimentary, less often serpentine

Soil Texture: varies from coarse loamy sand to moderately fine clay loam

This alliance was sampled in the Arroyo Leona and Urruttia Canyon watersheds in the Eastern Non-Serpentine portion of the study area; the Duckworth Canyon and Larious Canyon watersheds within the western non-serpentine portion of the study area; and the Sawmill Creek and East Fork San Carlos Creek watersheds within the Serpentine portion of the study area.

### Samples used to describe alliance: (n=7)

CCBLM017, CCBLM024, CCBLM121, CCBLM124, CCBLM 380, CCBLM545, CCBLM553

Rank: G5S4 (Alliance)

#### **GLOBAL DISTRIBUTION**

outer North Coast, montane North Coast, montane Central Coast Ranges, low elevations of the Klamath Ranges, montane Klamath Ranges, montane Cascade Range, montane Sierra Nevada, montane Transverse Ranges, montane Peninsular Ranges, Baja CA

### **REFERENCES CITED**

Klein and Evens 2005, NatureServe 2005, Borchert 2004, Ertter and Bowerman 2002, Sawyer and Keeler-Wolf 1995, Gordon & White 1994, Holland 1986

Quercus chrysolepis Alliance (no association defined)

Stratum	Code	Species Name	Con	Avg	Min	Max
Tree Overstory	QUCH2-t	Quercus chrysolepis	86	47.7	25	75
	PISA2-t	Pinus sabiniana	71	1.5	0.2	8
	QUWI2-t	Quercus wislizeni	14	0.7	5	5
	QUDO-t	Quercus douglasii	14	0.1	1	1
	PIJE-t	Pinus jeffreyi	14	0.0	0.2	0.2
Tree Understory	y PISA2-m	Pinus sabiniana	43	0.2	0.2	1
	QUWI2-m	Quercus wislizeni	29	1.2	0.2	8
	QUCH2-m	Quercus chrysolepis	14	8.6	60	60
	PISA2-I	Pinus sabiniana	14	0.0	0.2	0.2
Shrub	SYALL	Symphoricarpos albus var. laevigatus	57	2.7	0.2	18
	GARRY	Garrya	57	1.6	0.2	10
	FRDI2	Fraxinus dipetala	43	0.9	0.2	4
	CEBE3	Cercocarpus betuloides	43	0.7	0.2	3
	QUJO3	Quercus john-tuckeri	43	0.2	0.2	1
	TODI	Toxicodendron diversilobum	29	3.1	2	20
	CLLA3	Clematis lasiantha	29	0.3	0.2	2
	LUAL4	Lupinus albifrons	29	0.1	0.2	0.2
	RHIL	Rhamnus ilicifolia	29	0.1	0.2	0.2
	ERCO25	Eriophyllum confertiflorum	14	0.6	4	4
	HEAR5	Heteromeles arbutifolia	14	0.6	4	4
	RICAC	Ribes californicum var. californicum	14	0.1	1	1
	ARGL4	Arctostaphylos glauca	14	0.0	0.2	0.2
	CECU	Ceanothus cuneatus	14	0.0	0.2	0.2
	ERWR	Eriogonum wrightii	14	0.0	0.2	0.2
	FRCA6	Fremontodendron californicu	m14	0.0	0.2	0.2
	JUCA7	Juniperus californica	14	0.0	0.2	0.2
	KEBRB	Keckiella breviflora subsp. breviflora	14	0.0	0.2	0.2
	LOSUD	Lonicera subspicata var. denudata	14	0.0	0.2	0.2
	PRIL	Prunus ilicifolia	14	0.0	0.2	0.2
	RHTO6	Rhamnus tomentella	14	0.0	0.2	0.2
Shrub	YUWH	Yucca whipplei	14	0.0	0.2	0.2
Herb	BRDI3	Bromus diandrus	57	6.4	5	30
	BRMA3	Bromus madritensis	57	2.3	0.2	10
	VUMI	Vulpia microstachys	43	0.3	0.2	1
	POSE	Poa secunda	43	0.2	0.2	1
	GAAN	Galium andrewsii	43	0.1	0.2	0.2

### Quercus chrysolepis Alliance (no association defined)

Stratum	Code	Species Name	Con	Avg	Min	Max
Herb	BRHO2	Bromus hordeaceus	29	5.7	5	35
	GALIU	Galium	29	0.3	0.2	2
	GAPO	Galium porrigens	29	0.3	0.2	2
	CLUN	Clarkia unguiculata	29	0.2	0.2	1
	BRCA5	Bromus carinatus	29	0.1	0.2	0.2
	OSBR	Osmorhiza brachypoda	29	0.1	0.2	0.2
	VUMY	Vulpia myuros	14	1.4	10	10
	BRTE	Bromus tectorum	14	0.7	5	5
	CLPE	Claytonia perfoliata	14	0.3	2	2
	ACOBO	Acanthomintha obovata subsp. obovata	14	0.0	0.2	0.2
	APAN	Apiastrum angustifolium	14	0.0	0.2	0.2
	COHE	Collinsia heterophylla	14	0.0	0.2	0.2
	DEHEP	Delphinium hesperium subsp. pallescens	14	0.0	0.2	0.2
	LEFI11	Lessingia filaginifolia	14	0.0	0.2	0.2
	MEIM	Melica imperfecta	14	0.0	0.2	0.2
	ZIVEV	Zigadenus venenosus var. venenosus	14	0.0	0.2	0.2
Cryptogam	LICHEN	Lichen	14	0.7	5	5
	MOSS	Moss	14	0.3	2	2
Epiphyte	PHVI9	Phoradendron villosum	14	0.1	1	1
	CASTI2	Castilleja	14	0.0	0.2	0.2

### Quercus douglasii-Pinus sabiniana/Cercocarpus betuloides Association Blue Oak - Foothill Pine / Birchleaf Mountain-mahogany Association

### LOCAL VEGETATION DESCRIPTION

Stands of *Quercus douglasii-Pinus sabiniana/Cercocarpus betuloides* Woodland form an open to continuous tree layer (34-55%, mean 41.7%), with conifers at 5-20m tall and hardwoods at 5-15m tall. *Quercus douglasii* is usually dominant while *Pinus sabiniana* is sub-dominant to co-dominant in the tree overstory. Both species are sometimes regenerating in the understory. The shrub layer is open to intermittent (9-50%, mean 23.2%) at low: 0-2, tall: 2-5m tall, and the herbaceous layer is open to intermittent (8-60%, mean 33.3%) at 0-1m tall. Total vegetation cover is 53-90%, mean 76.7%.

In this association, *Cercocarpus betuloides* is consistently present in the understory usually as the dominant shrub. Shrubs *Fraxinus dipetala*, *Rhamnus ilicifolia*, *Ericameria linearifolia* and *Juniperus californica* are often present at relatively low cover. *Bromus hordeaceus*, *Avena* sp., and *Poa secunda* consistently occur in the herb layer with a variety of other native and non-native grass and forb species.

Monardella antonina subsp. benitensis, a CNPS list 4 species, was found on 1 of 6 stands sampled. Calystegia collina subsp. venusta, a CNPS list 4 species, was found on 1 of 6 stands sampled.

#### LOCAL ENVIRONMENTAL DESCRIPTION

Elevation: low to mid, range 2684-4320ft, mean 3492ft

Aspect: NE, NW and variable

Slope: somewhat steep to steep, range 23-40 degrees, mean 29.7 degrees

Topography: undulating; lower to upper slopes Small Rock Cover: range 1-15%, mean 7.7% Large Rock Cover: range 0.2-20%, mean 4.4% Litter Cover: range 17-84%, mean 61%

Bare Ground: range 2-68%, mean 22.5%

Parent Material: sedimentary

Soil Texture: most often moderately fine sandy clay loam, less often moderately fine clay

This association was sampled in the Arroyo Leona, Duckworth Canyon and Sawmill Creek watersheds within the Eastern and Western Non-Serpentine portions of the study area.

### Samples used to describe association: (n=6)

CCBLM047, CCBLM166, CCBLM176, CCBLM220, CCBLM237, CCBLM246

Rank: G4S4

### **GLOBAL DISTRIBUTION**

Inner North Coast, montane Central coast, South Coast, Central Valley, Sierra Nevada foothills

### **REFERENCES CITED**

Allen et al. 1989, Holland 1986

### Quercus douglasii-Pinus sabiniana/Cercocarpus betuloides Association

Stratum	Code	Species Name	Con	Avg	Min	Max
Tree Overstory	QUDO-t	Quercus douglasii	100	32.7	30	40
	PISA2-t	Pinus sabiniana	100	9.0	4	20
	AECA-t	Aesculus californica	17	0.0	0.2	0.2
Tree Understory	QUDO-m	Quercus douglasii	50	1.0	2	2
	PISA2-m	Pinus sabiniana	33	0.3	1	1
	QUWI2-m	Quercus wislizeni	17	0.0	0.2	0.2
Shrub	CEBE3	Cercocarpus betuloides	100	12.0	2	25
	FRDI2	Fraxinus dipetala	67	2.0	0.2	5
	RHIL	Rhamnus ilicifolia	67	1.0	1	3
	ERLI6	Ericameria linearifolia	67	0.7	0.2	2
	JUCA7	Juniperus californica	67	0.4	0.2	1
	CECU	Ceanothus cuneatus	33	4.2	0.2	25
	SYALL	Symphoricarpos albus var. laevigatus	33	0.3	1	1
	ERCO25	Eriophyllum confertiflorum	33	0.1	0.2	0.2
	ADFA	Adenostoma fasciculatum	17	0.3	2	2
	CEIN3	Ceanothus integerrimus	17	0.3	2	2
	CLLA3	Clematis lasiantha	17	0.2	1	1
	LOSUD	Lonicera subspicata var. denudata	17	0.2	1	1
	ERFAF2	Eriogonum fasciculatum var. foliolosum	17	0.0	0.2	0.2
	HEAR5	Heteromeles arbutifolia	17	0.0	0.2	0.2
	QUAL2	Quercus xalvordiana	17	0.0	0.2	0.2
	QUJO3	Quercus john-tuckeri	17	0.0	0.2	0.2
	RIQU	Ribes quercetorum	17	0.0	0.2	0.2
	TODI	Toxicodendron diversilobum	17	0.0	0.2	0.2
Herb	BRHO2	Bromus hordeaceus	83	9.5	0.2	30
	AVENA	Avena	83	9.2	0.2	35
	POSE	Poa secunda	83	0.6	0.2	1
	VUMI	Vulpia microstachys	67	0.4	0.2	1
	BRAR3	Bromus arenarius	50	0.7	0.2	3
	MADIA	Madia	33	0.5	0.2	3
	BRMA3	Bromus madritensis	33	0.5	1	2
	MICAC2	Micropus californicus var. californicus	33	0.2	0.2	1
	ELMU3	Elymus multisetus	33	0.1	0.2	0.2
	BRDI3	Bromus diandrus	17	0.5	3	3
	ACMI2	Achillea millefolium	17	0.0	0.2	0.2
	BLCR	Bloomeria crocea	17	0.0	0.2	0.2
	BRCA5	Bromus carinatus	17	0.0	0.2	0.2

## Quercus douglasii-Pinus sabiniana/Cercocarpus betuloides Association

Stratum	Code	Species Name	Con	Avg	Min	Max
Herb	CACOV	Calystegia collina subsp. venusta	17	0.0	0.2	0.2
	CLUN	Clarkia unguiculata	17	0.0	0.2	0.2
	GAAN	Galium andrewsii	17	0.0	0.2	0.2
	GAAN2	Galium angustifolium	17	0.0	0.2	0.2
	MECA2	Melica californica	17	0.0	0.2	0.2
	MOANB	Monardella antonina subsp. benitensis	17	0.0	0.2	0.2
	NAPU4	Nassella pulchra	17	0.0	0.2	0.2
	NAVAR	Navarretia	17	0.0	0.2	0.2

### Quercus douglasii-Quercus wislizeni-Pinus sabiniana Association Blue Oak - Interior Live Oak - Foothill Pine Association

### LOCAL VEGETATION DESCRIPTION

In one stand of *Quercus douglasii-Quercus wislizeni-Pinus sabiniana* Woodland, the tree layer is intermittent (40%) with conifers at 10-15m tall and hardwoods at 5-10m tall. *Quercus douglasii* and *Pinus sabiniana* dominate in the tree overstory and may be regenerating in the understory. *Quercus wislizeni* occurs as a sub-dominant in the tree overstory. The shrub layer is intermittent (40%) with low shrubs at 0-0.5m tall and tall shrubs at 2-5m tall, and the herbaceous layer is open (10%) at 0-0.5m tall. Total vegetation cover is 65%.

In the one stand sampled, *Quercus wislizeni* dominates the shrub layer while other shrubs occur at low cover including *Ceanothus cuneatus*, *Rhamnus ilicifolia*, *Cercocarpus betuloides*, and *Rhamnus ilicifolia*. The herb understory may include a variety of native and non-native forbs and grasses.

### LOCAL ENVIRONMENTAL DESCRIPTION

Elevation: mid, 4462ft

Aspect: SE

Slope: steep, 30 degrees

Topography: undulating, upper slope

Small Rock Cover: 16% Large Rock Cover: 0.2% Litter Cover: range 70.8%

Bare Ground: 8%

Parent Material: serpentine

Soil Texture: moderately fine sandy clay loam

This association was sampled in the Duckworth Canyon watershed within the Serpentine portion of the study area.

### Samples used to describe association: (n=1)

CCBLM037

Rank: G4S4

### **GLOBAL DISTRIBUTION**

inner North Coast, Central Coast, South Coast, Sierra Nevada foothills

### **REFERENCES CITED**

NatureServe 2005, Ertter and Bowerman 2002, Allen et al. 1989, Holland 1986

### Quercus douglasii-Quercus wislizeni-Pinus sabiniana Association

Stratum	Code	Species Name	Con	Avg	Min	Max
<b>Tree Overstory</b>	PISA2-t	Pinus sabiniana	100	10.0	10	10
	QUDO-t	Quercus douglasii	100	10.0	10	10
	QUWI2-t	Quercus wislizeni	100	5.0	5	5
Tree Understory	QUWI2-m	Quercus wislizeni	100	20.0	20	20
Shrub	CECU	Ceanothus cuneatus	100	4.0	4	4
	CEBE3	Cercocarpus betuloides	100	1.0	1	1
	RHIL	Rhamnus ilicifolia	100	1.0	1	1
	ERWR	Eriogonum wrightii	100	0.2	0.2	0.2
Herb	BRHO2	Bromus hordeaceus	100	8.0	8	8
	BRAR3	Bromus arenarius	100	1.0	1	1
	BRDI3	Bromus diandrus	100	1.0	1	1
	GAAN	Galium andrewsii	100	1.0	1	1
	VIPUQ	Viola purpurea subsp. quercetorum	100	1.0	1	1
	COHE	Collinsia heterophylla	100	0.2	0.2	0.2
	ELMU3	Elymus multisetus	100	0.2	0.2	0.2
	MECA2	Melica californica	100	0.2	0.2	0.2
	POSE	Poa secunda	100	0.2	0.2	0.2

# Quercus douglasii/Ceanothus cuneatus Association Blue Oak / Wedgeleaf Ceanothus Association

### LOCAL VEGETATION DESCRIPTION

Stands of *Quercus douglasii/Ceanothus cuneatus* Woodland form an open tree layer (12-21%, mean 16%), with conifers at 5-20m tall and hardwoods at 5-10m tall. *Quercus douglasii* dominates in the tree overstory and is sometimes regenerating in the understory. The shrub layer is open to intermittent (14-60%, mean 38.5%) with low shrubs at 0-2m tall and tall shrubs at 1-5m tall, and the herbaceous layer is open (0.2-25%, mean 17.0%) at 0-0.5m tall. Total vegetation cover is 45-80%, mean 63.2%.

In this association, *Quercus douglasii* dominates in the tree overstory while other hardwood and conifer species such as *Quercus wislizeni* and *Pinus sabiniana* can be found. In the shrub layer, *Ceanothus cuneatus* is consistently present as the dominant (or co-dominant with *Ceanothus leucodermis*), and it also intermixes with a variety of other species (see species table). Native and non-native grasses occupy the open herb understory.

#### LOCAL ENVIRONMENTAL DESCRIPTION

Elevation: mid, range 3609-4366ft, mean 3932ft

Aspect: neutral, mainly NW, SE

Slope: moderate to steep, range 7-32 degrees, mean 19.3 degrees Topography: convex, concave, or undulating; middle to top slopes

Small Rock Cover: range 5-55%, mean 22% Large Rock Cover: range 0.2-4%, mean 1.4% Litter Cover: range 25-79%, mean 49.8% Bare Ground: range 10-40%, mean 20.5%

Parent Material: sedimentary

Soil Texture: coarse loamy sand, moderately fine clay loam, moderately fine sandy clay loam

This association was sampled in the Domengine Creek and Pine Canyon watersheds within the Eastern Non-Serpentine portion of the study area and Duckworth Canyon watershed in the Western Non-Serpentine portion of the study area.

Samples used to describe association: (n=4) CCBLM239, CCBLM385, CCBLM533, CCBLM535

Rank: G4S4

**GLOBAL DISTRIBUTION**Central Coast, Central Valley

REFERENCES CITED

Allen et al. 1989

### Quercus douglasii/Ceanothus cuneatus Association

Stratum	Code	Species Name	Con	Avg	Min	Max
<b>Tree Overstory</b>	QUDO-t	Quercus douglasii	100	12.3	8	20
	PISA2-t	Pinus sabiniana	100	6.0	1	11
	QUWI2-t	Quercus wislizeni	25	0.5	2	2
Tree Understory	QUDO-m	Quercus douglasii	25	8.0	3	3
Shrub	CECU	Ceanothus cuneatus	100	19.8	6	45
	ERLI6	Ericameria linearifolia	75	2.8	2	5
	QUJO3	Quercus john-tuckeri	75	2.0	1	5
	JUCA7	Juniperus californica	75	0.3	0.2	1
	ERCO25	Eriophyllum confertiflorum	50	1.3	2	3
	ERFAF2	Eriogonum fasciculatum var. foliolosum	50	0.3	0.2	1
	CELE2	Ceanothus leucodermis	25	7.5	30	30
	ERWR	Eriogonum wrightii	25	1.5	6	6
	ADFA	Adenostoma fasciculatum	25	1.3	5	5
	ERFA2	Eriogonum fasciculatum	25	0.5	2	2
	CEBE3	Cercocarpus betuloides	25	0.3	1	1
	ERCA6	Eriodictyon californicum	25	0.3	1	1
	ERTO	Eriodictyon tomentosum	25	0.3	1	1
	ARGL4	Arctostaphylos glauca	25	0.1	0.2	0.2
	ARTR2	Artemisia tridentata	25	0.1	0.2	0.2
	RIQU	Ribes quercetorum	25	0.1	0.2	0.2
	SAME5	Sambucus mexicana	25	0.1	0.2	0.2
	TODI	Toxicodendron diversilobum	25	0.1	0.2	0.2
	YUWH	Yucca whipplei	25	0.1	0.2	0.2
Herb	BRAR3	Bromus arenarius	75	4.3	2	12
	BRMA3	Bromus madritensis	75	2.3	1	7
	NAPU4	Nassella pulchra	50	0.5	1	1
	POSE	Poa secunda	50	0.1	0.2	0.2
	BRHO2	Bromus hordeaceus	25	2.5	10	10
	VUMY	Vulpia myuros	25	2.0	8	8
	AVFA	Avena fatua	25	1.3	5	5
	VUMI	Vulpia microstachys	25	1.3	5	5
	AVENA	Avena	25	8.0	3	3
	KOMA	Koeleria macrantha	25	0.3	1	1
	CHORI2	Chorizanthe	25	0.1	0.2	0.2
	LICI	Linanthus ciliatus	25	0.1	0.2	0.2
	MEIM	Melica imperfecta	25	0.1	0.2	0.2
	SNAG	Standing snag	25	0.1	0.2	0.2

### Quercus douglasii/Ericameria linearifolia-Juniperus californica Association Blue Oak / Narrowleaf Goldenbush - California Juniper Association

### **LOCAL VEGETATION DESCRIPTION**

Stands of *Quercus douglasii/Ericameria linearifolia-Juniperus californica* Woodland form an open to intermittent tree layer (10-57%, mean 26.4%), with conifers at 5-20m tall and hardwoods at 5-15m tall. *Quercus douglasii* dominates in the tree overstory and is often regenerating in the understory. The shrub layer is open to intermittent (0.2-45%, mean 18.5%) with low shrubs at 0-2m and tall shrubs at 1-5m tall, and the herbaceous layer is open to intermittent (10-60%, mean 34%) at 0-1m tall. Total vegetation cover is 30-85%, mean 65.2%.

In this association, *Quercus douglasii* is dominant, and *Pinus sabiniana* is characteristically present in the tree overstory at low cover. Both of these trees are often regenerating in the understory, especially *Quercus douglasii*. *Ericameria linearifolia* and *Juniperus californica* are the two main shrub species that are characteristically present at low cover to moderate cover in the shrub layer. Nonnative grasses *Bromus hordeaceus* and *Avena* spp., and native grass *Poa secunda* are characteristically present in the herb understory.

Monardella antonina subsp. benitensis, a CNPS list 4 species, was found in 8 of 37 stands sampled. Lessingia occidentalis, a CNPS List 4 species, was found in 1 of 37 stands sampled.

### LOCAL ENVIRONMENTAL DESCRIPTION

Elevation: low to mid, range 2060-4139ft, mean 3506ft

Aspect: all aspects (except none/flat)

Slope: gentle to steep, range 5-40 degrees, mean 22.1 degrees

Topography: most often undulating, less often convex, rarely flat; lower to top slopes

Small Rock Cover: range 0-33%, mean 8.2% Large Rock Cover: range 0-8%, mean 0.9% Litter Cover: range 16.5-94%, mean 57.7% Bare Ground: range 1-73%, mean 28.7%

Parent Material: frequently sedimentary, rarely serpentine

Soil Texture: most often moderately fine sandy clay loam, moderately fine clay loam or medium to fine

silty clay loam; less often medium loamy sand, medium loam, fine sandy clay or fine silty clay

This association was sampled in Byles Canyon, Hernandez Reservoir, Larious Canyon, Lopez Creek and Picacho Creek watersheds in the Western Non-Serpentine portion of the study area; the Domengine Creek, Duckworth Canyon, Ne Hi Canyon, Pine Canyon, Twentyfive Canyon, Upper White Creek and Urruttia Canyon watersheds within the Eastern Non-Serpentine portion of the study area; and Duckworth Creek and Picacho Creek watersheds in the Serpentine portion of the study area.

### Samples used to describe association: (n=37)

CCBLM025, CCBLM034, CCBLM042, CCBLM100, CCBLM129, CCBLM130, CCBLM134, CCBLM139, CCBLM142, CCBLM203, CCBLM214, CCBLM230, CCBLM319, CCBLM322, CCBLM333, CCBLM336, CCBLM337, CCBLM343, CCBLM344, CCBLM358, CCBLM361, CCBLM364, CCBLM366, CCBLM367, CCBLM374, CCBLM379, CCBLM509, CCBLM510, CCBLM515, CCBLM516, CCBLM531, CCBLM536, CCBLM540, CCBLM542, CCBLM560, CCBLM562, CCBLM565

Rank: G4S4?

### **GLOBAL DISTRIBUTION**

Low to mid elevations of the Central Coast, and possibly extending into Central Valley, Sierra Nevada foothills, and Cascade Range foothills

### **REFERENCES CITED**

Allen et al. 1989

Stratum	Code	nearifolia-Juniperus californi Species Name	Con	Avg	Min	May
		•		_		
Tree Overstory	QUDO-t	Quercus douglasii		22.5	6	55
	PISA2-t	Pinus sabiniana	97	3.8	0.2	25
Tree Understory		Quercus douglasii	57	2.2	0.2	25
	PISA2-m	Pinus sabiniana	41	0.2	0.2	1
	QUDO-I	Quercus douglasii	27	0.1	0.2	2
	PISA2-I	Pinus sabiniana	19	0.0	0.2	0.2
Shrub	JUCA7	Juniperus californica	97	8.6	0.2	25
	ERLI6	Ericameria linearifolia	95	4.6	0.2	15
	ERFAF2	Eriogonum fasciculatum var. foliolosum	54	1.8	0.2	20
	ERCO25	Eriophyllum confertiflorum	46	1.0	0.2	10
	CECU	Ceanothus cuneatus	32	0.5	0.2	5
	QUJO3	Quercus john-tuckeri	32	0.5	0.2	3
	CEBE3	Cercocarpus betuloides	32	0.3	0.2	3
	RHIL	Rhamnus ilicifolia	27	0.1	0.2	3
	SYALL	Symphoricarpos albus var. laevigatus	24	0.0	0.2	0.2
	CHNAM	Chrysothamnus nauseosus subsp. mohavensis	19	0.5	0.2	6
	YUWH	Yucca whipplei	14	0.7	0.2	15
	LOSUD	Lonicera subspicata var. denudata	14	0.0	0.2	0.2
	ADFA	Adenostoma fasciculatum	11	0.1	0.2	3
Herb	BRHO2	Bromus hordeaceus	92	13.4	1	38
	AVENA	Avena	89	8.3	0.2	45
	POSE	Poa secunda	86	1.3	0.2	7
	BRMA3	Bromus madritensis	68	2.0	0.2	10
	VUMI	Vulpia microstachys	62	3.8	0.2	25
	BRDI3	Bromus diandrus	43	0.9	0.2	10
	MICAC2	Micropus californicus var. californicus	43	0.6	0.2	5
	GAAN	Galium andrewsii	43	0.2	0.2	1
	VUMY	Vulpia myuros	41	1.6	0.2	30
	ERCI6	Erodium cicutarium	30	0.5	0.2	7
	BRAR3	Bromus arenarius	27	0.7	0.2	10
	CORI2	Cordylanthus rigidus	27	0.4	0.2	5
		_				
	NAPU4	Nassella pulchra	27	0.2	0.2	3

### Quercus douglasii/Ericameria linearifolia-Juniperus californica Association

Stratum	Code	Species Name	Con	Avg	Min	Max
Herb	MOANB	Monardella antonina subsp. benitensis	22	0.1	0.2	1
	GAPO	Galium porrigens	22	0.0	0.2	0.2
	MECA2	Melica californica	19	0.1	0.2	1
	PLER3	Plantago erecta	14	0.2	0.2	4
	NAPR2	Navarretia prostrata	11	0.1	0.2	4
	BLCR	Bloomeria crocea	11	0.0	0.2	0.2
	ELMU3	Elymus multisetus	11	0.0	0.2	0.2

## Quercus douglasii/Eriogonum fasciculatum/Annual-Perennial Herb Association Blue Oak / California Buckwheat / Annual - Perennial Herb Association

#### LOCAL VEGETATION DESCRIPTION

Stands of *Quercus douglasii/Eriogonum fasciculatum/*Annual-Perennial Herb Woodland form an open tree layer (2-36%, mean 16.8%), with conifers at 5-20m tall and hardwoods at 5-15m tall. *Quercus douglasii* dominates in the tree overstory and is sometimes regenerating in the understory. The shrub layer is open to intermittent (12-45%, mean 25.5%) at low: 0-1, tall: 1-5m tall, and the herbaceous layer is intermittent (35-45%, mean 40%) at 0-0.5m tall. Total vegetation cover is 70-85%, mean 78.8%.

In this association, *Pinus sabiniana* is characteristically present as a sub-dominant in the tree overstory. In the understory, *Eriogonum fasciculatum* var. *foliolosum* is characteristically present as the dominant shrub, while *Rhamnus ilicifolia* is characteristically sub-dominant. A variety of native and non-native grasses intermix in the moderately dense herb layer (see species table).

### LOCAL ENVIRONMENTAL DESCRIPTION

Elevation: mid, range 2869-3855ft, mean 3410ft

Aspect: SE, SW

Slope: moderate to steep, range 8-30 degrees, mean 21.3 degrees

Topography: most often undulating, less often convex; lower to upper slopes

Small Rock Cover: range 0-30%, mean 10.5% Large Rock Cover: range 0.2-35%, mean 10.1%

Litter Cover: range 35-70%, mean 55.6% Bare Ground: range 10-28%, mean 19.5%

Parent Material: sedimentary

Soil Texture: medium to very fine loamy sand to moderately fine sandy clay loam

This association was sampled in the Arroyo Leona and Ne Hi Canyon watersheds within the Eastern Non-Serpentine portion of the study area and the Clear Creek watershed within the Western non-serpentine portion of the study area.

Samples used to describe association: (n=4) CCBLM181, CCBLM225, CCBLM236, CCBLM416

Rank: G4S4?

#### **GLOBAL DISTRIBUTION**

Inner Central Coast - only known from this study area but potentially found in other areas

#### REFERENCES CITED

No reference citations

## Quercus douglasii/Eriogonum fasciculatum/Annual-Perennial Herb

 Stratum	Code	Species Name	Con	Avg	Min	Max
<b>Tree Overstory</b>	QUDO-t	Quercus douglasii	100	18.0	10	35
	PISA2-t	Pinus sabiniana	100	1.8	0.2	4
<b>Tree Understory</b>	QUWI2-m	Quercus wislizeni	50	0.1	0.2	0.2
	PISA2-I	Pinus sabiniana	25	0.1	0.2	0.2
	QUDO-I	Quercus douglasii	25	0.1	0.2	0.2
Shrub	ERFAF2	Eriogonum fasciculatum var. foliolosum	100	25.3	10	40
	RHIL	Rhamnus ilicifolia	100	0.6	0.2	1
	ERLI6	Ericameria linearifolia	75	1.5	0.2	5
	ERCO25	Eriophyllum confertiflorum	50	0.6	0.2	2
	ARTR2	Artemisia tridentata	25	5.0	20	20
	QUJO3	Quercus john-tuckeri	25	1.5	6	6
	CEBE3	Cercocarpus betuloides	25	0.5	2	2
	JUCA7	Juniperus californica	25	0.5	2	2
	CECU	Ceanothus cuneatus	25	0.3	1	1
	FRDI2	Fraxinus dipetala	25	0.3	1	1
	PRIL	Prunus ilicifolia	25	0.3	1	1
	ADFA	Adenostoma fasciculatum	25	0.1	0.2	0.2
	ERTO	Eriodictyon tomentosum	25	0.1	0.2	0.2
	GARRY	Garrya	25	0.1	0.2	0.2
	KEBRB	Keckiella breviflora subsp. breviflora	25	0.1	0.2	0.2
	LUAL4	Lupinus albifrons	25	0.1	0.2	0.2
	SAME5	Sambucus mexicana	25	0.1	0.2	0.2
	SYALL	Symphoricarpos albus var. laevigatus	25	0.1	0.2	0.2
	YUWH	Yucca whipplei	25	0.1	0.2	0.2
Herb	BRMA3	Bromus madritensis	100	3.3	1	5
	AVENA	Avena	75	13.8	5	25
	BRHO2	Bromus hordeaceus	75	10.5	10	20
	POSE	Poa secunda	75	0.2	0.2	0.2
	VUMY	Vulpia myuros	50	12.5	25	25
	BRAR3	Bromus arenarius	50	4.0	1	15
	BRDI3	Bromus diandrus	50	8.0	1	2
	MECA2	Melica californica	50	0.6	0.2	2
	NAPU4	Nassella pulchra	50	0.3	0.2	1
	NAPR2	Navarretia prostrata	50	0.1	0.2	0.2
	MICAC2	Micropus californicus var. californicus	25	0.5	2	2
	BRTE	Bromus tectorum	25	0.3	1	1
	ERCI6	Erodium cicutarium	25	0.3	1	1
	AMME	Amsinckia menziesii	25	0.1	0.2	0.2

# Quercus douglasii/Eriogonum fasciculatum/Annual-Perennial Herb

Stratum	Code	Species Name	Con	Avg	Min	Max
Herb	SACO6	Salvia columbariae	25	0.1	0.2	0.2
Cryptogam	LICHEN	Lichen	25	2.5	10	10
	MOSS	Moss	25	1.3	5	5

# Quercus douglasii/Juniperus californica-Cercocarpus betuloides Association Blue Oak / California Juniper - Birchleaf Mountain-mahogany Association

#### LOCAL VEGETATION DESCRIPTION

Stands of *Quercus douglasii/Juniperus californica-Cercocarpus betuloides* Woodland form an open to intermittent tree layer (6-45%, mean 21.1%), with conifers at 5-20m tall and hardwoods at 5-15m tall. *Quercus douglasii* dominates in the tree overstory and is sometimes regenerating in the understory. The shrub layer is open to intermittent (20-60%, mean 35.0%) at low: 0.5-2, tall: 1-5m tall, and the herbaceous layer is open to intermittent (5-65%, mean 30.3%) at 0-1m tall. Total vegetation cover is 48-90%, mean 70.4%.

In this association, *Quercus douglasii* is dominant, and *Pinus sabiniana* is characteristically present in the tree overstory at low cover. *Juniperus californica* and *Cercocarpus betuloides* are usually codominant in the shrub layer, and *Ericameria linearifolia* is characteristically present as a sub-dominant. There usually is a variety of chaparral species that also occur (see species table). Mixtures of native and non-native species occupy the herb understory, including characteristically present grasses *Poa secunda*. *Bromus hordeaceus*, and *Vulpia microstachys*.

Monardella antonina subsp. benitensis, a CNPS list 4 species, was found in 2 of the 14 stands sampled.

#### LOCAL ENVIRONMENTAL DESCRIPTION

Elevation: low to mid, range 2526-4117ft, mean 3675ft

Aspect: most often NE, less often NW or SE

Slope: moderate to steep, range 13-40 degrees, mean 26.9 degrees

Topography: undulating, convex or flat; lower to upper slopes

Small Rock Cover: range 0.2-15%, mean 6.0% Large Rock Cover: range 0-10%, mean 0.9% Litter Cover: range 24-90%, mean 59.8% Bare Ground: range 3-66%, mean 28.7%

Parent Material: sedimentary

Soil Texture: most often moderately fine sandy clay loam, less often moderately fine clay loam,

moderately fine silty clay loam, fine silty clay

This association was sampled in the Arroyo Leona, Ne Hi Canyon, Pine Canyon, Twentyfive Canyon, Upper White Creek and Urruttia Canyon watersheds within the Eastern non-serpentine portion of the study area and Byles Canyon and Larious Canyon watersheds in the Western Non-Serpentine portions of the study area.

## Samples used to describe association: (n=14)

CCBLM135, CCBLM136, CCBLM247, CCBLM318, CCBLM320, CCBLM321, CCBLM370, CCBLM511, CCBLM518, CCBLM528, CCBLM539, CCBLM541, CCBLM551, CCBLM552

Rank: G3S3

## **GLOBAL DISTRIBUTION**

Inner Central Coast - only known from this study area but potentially found in other areas

## **REFERENCES CITED**

No reference citations

# Quercus douglasii/Juniperus californica-Cercocarpus betuloides Association

Stratum	Code	Species Name	Con	Avg	Min	Max
Tree Overstory	QUDO-t	Quercus douglasii	100	16.0	3	38
	PISA2-t	Pinus sabiniana	86	3.2	0.2	12
Tree Understory	QUDO-m	Quercus douglasii	43	2.2	0.2	15
	PISA2-m	Pinus sabiniana	14	0.1	0.2	1
	PISA2-I	Pinus sabiniana	14	0.0	0.2	0.2
Shrub	JUCA7	Juniperus californica	100	14.9	2	40
	CEBE3	Cercocarpus betuloides	100	10.9	3	30
	ERLI6	Ericameria linearifolia	93	5.2	0.2	16
	ERCO25	Eriophyllum confertiflorum	64	0.7	0.2	3
	QUJO3	Quercus john-tuckeri	43	1.1	0.2	8
	RHIL	Rhamnus ilicifolia	43	0.4	0.2	4
	FRDI2	Fraxinus dipetala	29	0.3	1	1
	CECU	Ceanothus cuneatus	21	0.7	3	4
	ERFAF2	Eriogonum fasciculatum var. foliolosum	21	0.5	0.2	5
	LOSUD	Lonicera subspicata var. denudata	21	0.0	0.2	0.2
	ERWR	Eriogonum wrightii	14	0.6	3	6
	SAME5	Sambucus mexicana	14	0.0	0.2	0.2
Herb	POSE	Poa secunda	100	2.7	0.2	9
	BRHO2	Bromus hordeaceus	86	8.1	1	20
	VUMI	Vulpia microstachys	86	6.6	0.2	20
	BRMA3	Bromus madritensis	71	1.4	0.2	5
	AVENA	Avena	57	3.4	1	15
	BRDI3	Bromus diandrus	50	0.9	0.2	6
	GAPO	Galium porrigens	36	0.1	0.2	0.2
	LICI	Linanthus ciliatus	29	1.0	0.2	10
	BRAR3	Bromus arenarius	29	0.4	0.2	3
	MICAC2	Micropus californicus var. californicus	29	0.3	0.2	3
	ELMU3	Elymus multisetus	29	0.1	0.2	1
	MECA2	Melica californica	29	0.1	0.2	1
	GAAN	Galium andrewsii	29	0.1	0.2	0.2
	MADIA	Madia	21	0.3	0.2	4
	MAFA3	Marah fabaceus	21	0.0	0.2	0.2
	VUMY	Vulpia myuros	14	0.3	2	2
	DAPU3	Daucus pusillus	14	0.1	0.2	1
	AMME	Amsinckia menziesii	14	0.0	0.2	0.2
	CLARK	Clarkia	14	0.0	0.2	0.2
	CLUN	Clarkia unguiculata	14	0.0	0.2	0.2
	COHE	Collinsia heterophylla	14	0.0	0.2	0.2

# Quercus douglasii/Juniperus californica-Cercocarpus betuloides association

Stratum	Code	Species Name	Con	Avg	Min	Max
Herb	CORI2	Cordylanthus rigidus	14	0.0	0.2	0.2
	MOANB	Monardella antonina subsp. benitensis	14	0.0	0.2	0.2
Cryptogam	MOSS	Moss	29	8.0	0.2	5

# Quercus douglasii/Juniperus californica-Quercus john-tuckeri Association Blue Oak / California Juniper - Tucker Oak Association

### LOCAL VEGETATION DESCRIPTION

Stands of *Quercus douglasii/Juniperus californica-Quercus john-tuckeri* Woodland form an open to intermittent tree layer (5.2-36%, mean 20.8%), with conifers at 5-20m tall and hardwoods at 5-10m tall. *Quercus douglasii* dominates in the tree overstory and is sometimes regenerating in the understory. The shrub layer is open to intermittent (12-75%, mean 34.0%) with low shrubs at 0-2m tall and tall shrubs at 1-5m tall. The herbaceous layer is open to intermittent (1-65%, mean 31.9%) at 0-0.5m tall. Total vegetation cover is 45-85%, mean 70.4%.

In this association, *Pinus sabiniana* is characteristically present in the tree overstory and may be regenerating in the understory. *Juniperus californica* and *Quercus john-tuckeri* are usually co-dominant and characteristically present with *Ericameria linearifolia* in the shrub layer, and mixtures of other shrubs also occur in this layer (see species table). A variety of native and non-native grass and forb species can be found in the herb understory, including characteristically present *Bromus hordeaceus*, *B. madritensis* and *Poa secunda* and often present *Avena* sp. and *Vulpia microstachys*.

Monardella antonina subsp. benitensis, a CNPS list 4 species, was found in 2 of 11 stands sampled. Calystegia collina subsp. venusta and Eriogonum nudum var. indictum, also CNPS list 4 species, were both found in 1 of 11 stands sampled.

## LOCAL ENVIRONMENTAL DESCRIPTION

Elevation: low to mid, range 3008-4210ft, mean 3475ft Aspect: most often NE or NW, rarely SE or variable

Slope: somewhat steep to steep, range 18-30 degrees, mean 23.4 degrees

Topography: most often undulating, less often convex or concave; most often lower to middle slopes,

rarely upper to top slopes

Small Rock Cover: range 0-30%, mean 6.5% Large Rock Cover: range 0-1%, mean 0.2% Litter Cover: range 30-90%, mean 62.3% Bare Ground: range 5-66%, mean 26.4%

Parent Material: frequently sedimentary, rarely serpentine

Soil Texture: most often moderately fine sandy clay loam, less often moderately coarse sandy loam

and moderately fine silty clay loam, rarely fine silty clay

This association was sampled in the Arroyo Leona, Ne Hi Canyon and Urruttia Canyon watersheds within the Eastern Non-Serpentine portion of the study area; Byles Canyon, Hernandez Reservoir and Larious Canyon in the Western Non-Serpentine portion of the study area; and East Fork San Carlos Creek watershed in the Serpentine portion of the study area.

#### Samples used to describe association: (n=11)

CCBLM108, CCBLM133, CCBLM179, CCBLM221, CCBLM325, CCBLM330, CCBLM339, CCBLM359, CCBLM426, CCBLM428, CCBLM513

Rank: G3S3

### **GLOBAL DISTRIBUTION**

Inner Central Coast - only known from this study area but potentially found in other areas

# **REFERENCES CITED**

No reference citations

# Quercus douglasii/Juniperus californica-Quercus john-tuckeri Association

Stratum	Code	Species Name	Con	Avg	Min	Max
<b>Tree Overstory</b>	QUDO-t	Quercus douglasii	100	19.6	5	35
	PISA2-t	Pinus sabiniana	73	0.7	0.2	1
Tree Understory	PISA2-m	Pinus sabiniana	45	0.2	0.2	1
	QUDO-m	Quercus douglasii	27	0.5	1	2
	PISA2-I	Pinus sabiniana	27	0.1	0.2	1
Shrub	JUCA7	Juniperus californica	100	5.3	0.2	30
	QUJO3	Quercus john-tuckeri	91	11.7	5	25
	ERLI6	Ericameria linearifolia	91	3.1	0.2	8
	CEBE3	Cercocarpus betuloides	73	1.5	0.2	5
	ERCO25	Eriophyllum confertiflorum	55	3.3	0.2	15
	RHIL	Rhamnus ilicifolia	45	0.2	0.2	1
	CECU	Ceanothus cuneatus	36	1.2	0.2	8
	ERFAF2	Eriogonum fasciculatum var. foliolosum	27	1.0	0.2	8
	GARRY	Garrya	27	0.2	0.2	1
	LUAL4	Lupinus albifrons	27	0.1	0.2	1
	LOSUD	Lonicera subspicata var. denudata	27	0.1	0.2	0.2
	SYALL	Symphoricarpos albus var. laevigatus	27	0.1	0.2	0.2
	FRDI2	Fraxinus dipetala	18	0.5	1	5
Herb	BRHO2	Bromus hordeaceus	91	12.1	2	25
	BRMA3	Bromus madritensis	82	4.1	2	8
	POSE	Poa secunda	82	0.7	0.2	2
	AVENA	Avena	64	10.3	1	50
	VUMI	Vulpia microstachys	64	2.6	0.2	7
	MECA2	Melica californica	45	0.1	0.2	0.2
	BRAR3	Bromus arenarius	36	1.2	0.2	10
	CORI2	Cordylanthus rigidus	36	0.6	0.2	3
	GAAN	Galium andrewsii	36	0.1	0.2	0.2
	VUMY	Vulpia myuros	27	0.5	0.2	5
	GAPO	Galium porrigens	27	0.1	0.2	0.2
	MICAC2	Micropus californicus var. californicus	18	0.2	0.2	2
	LICI	Linanthus ciliatus	18	0.1	0.2	1
	ACMI2	Achillea millefolium	18	0.0	0.2	0.2
	MOANB	Monardella antonina subsp. benitensis	18	0.0	0.2	0.2

# Quercus douglasii/Annual-Perennial Herb Association Blue Oak / Annual - Perennial Herb Association

#### LOCAL VEGETATION DESCRIPTION

Stands of *Quercus douglasii*/Annual-Perennial Herb Woodland form an open tree layer (8.2-27%, mean 20.1%), with conifers at 5-15m tall and hardwoods at 5-10m tall. *Quercus douglasii* dominates the tree overstory and is frequently regenerating in the understory. The shrub layer is open (0-0.2%, mean 0.2%) with low shrubs at 1-2m tall, and the herbaceous layer is open to continuous (32-70%, mean 57.3%) at 0-0.5m tall. Total vegetation cover is 35-85%, mean 66.7%.

In this association, hardwood and conifer species such as *Pinus sabiniana* and *Quercus lobata* can be found in the tree overstory at low cover, and they may be regenerating in the understory. Shrubs occur in the understory at sparse cover, including *Symphoricarpos albus*. Non-native grasses *Bromus hordeaceus* and *Avena* spp. may be abundant, though a variety of native grasses often occur such as *Vulpia microstachys, Melica californica*, and *Nassella pulchra*. Forb species vary depending on yearly rainfall, and they may be diverse (see species table for partial list).

Calystegia collina subsp. venusta, a CNPS list 4 species, was found in 1 of the 3 stands sampled.

#### LOCAL ENVIRONMENTAL DESCRIPTION

Elevation: low to mid, range 2489-3028ft, mean 2810ft

Aspect: SW or variable

Slope: somewhat steep, range 15-20 degrees, mean 17.5 degrees

Topography: undulating; lower to upper slopes Small Rock Cover: range 0.2-34%, mean 13.9% Large Rock Cover: range 0-9%, mean 3% Litter Cover: range 5.1-92%, mean 34.3% Bare Ground: range 7-86%, mean 47.8% Parent Material: sedimentary, serpentine Soil Texture: moderately fine sandy clay loam

This association was sampled in the Clear Creek and Duckworth Canyon watersheds within the Serpentine and Western Non-Serpentine portions of the study area.

Samples used to describe association: (n=3)

CCBLM021, CCBLM023, CCBLM045

Rank: G5S5

#### **GLOBAL DISTRIBUTION**

Inner North Coast, South Coast, Sierra Nevada foothills

### **REFERENCES CITED**

Allen et al. 1989, Holland 1986

# Quercus douglasii/Annual-Perennial Herb Association

Stratum	Code	Species Name	Con	Avg	Min	Max
Tree Overstory	QUDO-t	Quercus douglasii	100	19.0	7	25
	PISA2-t	Pinus sabiniana	67	0.1	0.2	0.2
	QULO-t	Quercus lobata	33	0.7	2	2
Tree Understory	QUDO-m	Quercus douglasii	100	1.0	1	1
	QUDO-I	Quercus douglasii	67	0.7	1	1
	PISA2-m	Pinus sabiniana	33	0.3	1	1
Shrub	SYALL	Symphoricarpos albus var. laevigatus	67	0.1	0.2	0.2
	CHNAM	Chrysothamnus nauseosus subsp. mohavensis	33	0.1	0.2	0.2
	ERFAF2	Eriogonum fasciculatum var. foliolosum	33	0.1	0.2	0.2
	ERCO25	Eriophyllum confertiflorum	33	0.1	0.2	0.2
	SAME5	Sambucus mexicana	33	0.1	0.2	0.2
Herb	BRHO2	Bromus hordeaceus	100	18.0	9	30
	AVENA	Avena	100	15.1	0.2	30
	VUMI	Vulpia microstachys	67	1.7	1	4
	MECA2	Melica californica	67	0.1	0.2	0.2
	NAPU4	Nassella pulchra	67	0.1	0.2	0.2
	NAPU2	Navarretia pubescens	67	0.1	0.2	0.2
	PLER3	Plantago erecta	67	0.1	0.2	0.2
	ERCI6	Erodium cicutarium	33	6.7	20	20
	CESO3	Centaurea solstitialis	33	5.0	15	15
	TACA8	Taeniatherum caput- medusae	33	3.3	10	10
	BRAR3	Bromus arenarius	33	2.7	8	8
	BRMA3	Bromus madritensis	33	0.3	1	1
	ESCA2	Eschscholzia californica	33	0.3	1	1
	MADIA	Madia	33	0.3	1	1
	ACMO2	Achyrachaena mollis	33	0.1	0.2	0.2
	AMME	Amsinckia menziesii	33	0.1	0.2	0.2
	CACOV	Calystegia collina subsp. venusta	33	0.1	0.2	0.2
	KOMA	Koeleria macrantha	33	0.1	0.2	0.2
	LOPU3	Lotus purshianus	33	0.1	0.2	0.2
	SABI3	Sanicula bipinnatifida	33	0.1	0.2	0.2
Epiphyte	PHVI9	Phoradendron villosum	67	0.1	0.2	0.2

#### Quercus lobata Alliance (no association defined)

# Valley Oak Alliance

### LOCAL VEGETATION DESCRIPTION

In one stand of *Quercus lobata* Woodland Alliance, the tree layer is open (20.2%) with hardwoods at 5-10m tall. *Quercus lobata* dominates in the tree overstory, and no oak regeneration was found. The shrub layer is open (1%) at 1-2m tall, and the herbaceous layer is intermittent (40%) at 0-0.5m tall. Total vegetation cover is 55%.

In the one stand sampled, *Quercus douglasii* is present at sparse cover in the tree overstory while *Quercus lobata* is dominant. The understory has no shrub species, though it includes a variety of native and non-native grasses and forbs (see species table).

## LOCAL ENVIRONMENTAL DESCRIPTION

Elevation: low, 2484ft Aspect: none/flat Slope: flat, 0 degrees

Topography: undulating; bottom

Small Rock Cover: 5% Large Rock Cover: 0.2% Litter Cover: range 64.8% Bare Ground: range 25% Parent Material: serpentine

Soil Texture: moderately fine sandy clay loam

This alliance was sampled in the Byles Canyon watershed within the Serpentine portion of the study area.

#### Samples used to describe alliance: (n=1)

CCBLM028

Rank: G4S4 (Alliance)

## **GLOBAL DISTRIBUTION**

North Coast, Central Coast, Central Valley, Klamath foothills, Cascade Range foothills, Sierra Nevada foothills, South Coast

### **REFERENCES CITED**

NatureServe 2005, Sawyer and Keeler-Wolf 1995, Allen et al. 1989, Shuford and Timossii 1989, Holland 1986

# Quercus lobata Alliance (no association defined)

Stratum	Code	Species Name	Con	Avg	Min	Max
Tree Overstory	QULO-t	Quercus lobata	100	20.0	20	20
	QUDO-t	Quercus douglasii	100	0.2	0.2	0.2
Herb	BRHO2	Bromus hordeaceus	100	25.0	25	25
	ELGL	Elymus glaucus	100	5.0	5	5
	POSE	Poa secunda	100	1.0	1	1
	AVENA	Avena	100	0.2	0.2	0.2
	CHENO	Chenopodium	100	0.2	0.2	0.2
	CIOCV	Cirsium occidentale var. venustum	100	0.2	0.2	0.2
	HIIN3	Hirschfeldia incana	100	0.2	0.2	0.2
	MECA2	Melica californica	100	0.2	0.2	0.2
	MEIM	Melica imperfecta	100	0.2	0.2	0.2

# Quercus wislizeni Alliance (no association defined)

**Interior Live Oak Alliance** 

#### LOCAL VEGETATION DESCRIPTION

In one stand of *Quercus wislizeni* Woodland Alliance, the tree layer is intermittent to continuous (60.2%) with conifers at 15-20m tall and hardwoods at 10-15m tall. *Quercus wislizeni* dominates in the tree overstory and may be regenerating in the understory. The shrub layer is intermittent (33%) with low shrubs at 1-2m and tall shrubs at 2-5m tall. The herbaceous layer is open (20%) at 0-0.5m tall. Total vegetation cover is 70%.

In one stand of this alliance, *Quercus douglasii*, *Populus fremontii*, and *Pinus sabiniana* occur at low cover in the tree overstory while *Quercus wislizeni* is dominant. A variety of chaparral shrubs and native and non-native herbs occur in the understory (see species table).

#### LOCAL ENVIRONMENTAL DESCRIPTION

Elevation: low, 2586ft Aspect: none/flat Slope: flat, 0 degrees

Topography: flat; lower slope Small Rock Cover: 20% Large Rock Cover: 1% Litter Cover: 44% Bare Ground: 30%

Parent Material: sedimentary

Soil Texture: moderately fine sandy clay loam

This alliance was sampled in the Arroyo Leona watershed within the Eastern Non-Serpentine portion of the study area.

# Samples used to describe alliance: (n=1)

CCBLM175

Rank: G5S5 (Alliance)

## **GLOBAL DISTRIBUTION**

southern part of outer North Coast, inner North Coast, Central Coast, Klamath foothills, Cascade Range foothills, Sierra Nevada foothills, inner montane Transverse Ranges, montane Peninsular Ranges

#### REFERENCES CITED

Klein and Evens 2005, NatureServe 2005, Borchert 2004, Sawyer and Keeler-Wolf 1995, Gordon & White 1994, Allen et al. 1989, Holland 1986

# Quercus wislizeni Alliance (no association defined)

Stratum	Code	Species Name	Con	Avg	Min	Max
Tree Overstory	QUWI2-t	Quercus wislizeni	100	60.0	60	60
	QUDO-t	Quercus douglasii	100	1.0	1	1
	PISA2-t	Pinus sabiniana	100	0.2	0.2	0.2
	POFR2-t	Populus fremontii	100	0.2	0.2	0.2
Shrub	RHTO6	Rhamnus tomentella	100	32.0	32	32
	CEIN3	Ceanothus integerrimus	100	1.0	1	1
	FRDI2	Fraxinus dipetala	100	1.0	1	1
	TODI	Toxicodendron diversilobum	100	1.0	1	1
	SYALL	Symphoricarpos albus var. laevigatus	100	0.2	0.2	0.2
Herb	ARDO3	Artemisia douglasiana	100	5.0	5	5
	BRMA3	Bromus madritensis	100	5.0	5	5
	POMO5	Polypogon monspeliensis	100	5.0	5	5
	CIVU	Cirsium vulgare	100	0.2	0.2	0.2
	GNLU	Gnaphalium luteoalbum	100	0.2	0.2	0.2
	JUXI	Juncus xiphioides	100	0.2	0.2	0.2
	MICA3	Mimulus cardinalis	100	0.2	0.2	0.2
	RUMEX	Rumex	100	0.2	0.2	0.2

# **Quercus wislizeni-Quercus chrysolepis** Association Interior Live Oak - Canyon Live Oak Association

#### LOCAL VEGETATION DESCRIPTION

Stands of *Quercus wislizeni-Quercus chrysolepis* Woodland form an open to continuous tree layer (0.2-82%, mean 30.5%), with conifers at 5-20m tall and hardwoods at 5-10m tall. *Quercus chrysolepis* is dominant and *Quercus wislizeni* is sub-dominant in the tree overstory. Both species are often regenerating in the understory. The shrub layer is open to continuous (10-90%, mean 51%) at low: 1-2, tall: 1-5m tall, and the herbaceous layer is open (0.2-30%, mean 6.2%) at 0-1m tall. Total vegetation cover is 65-90%, mean 80%.

In this association, *Quercus chrysolepis* and *Quercus wislizeni* may have moderate to high cover in the understory as well as in the overstory. *Pinus sabiniana* is often present in the tree layer and understory at sparse cover. *Cercocarpus betuloides* is often present in the shrub layer. The herb layer consists of native and non-native forbs and grasses, including occasionally present *Bromus hordeaceus*, *Poa secunda*, and *Galium andrewsii*.

#### LOCAL ENVIRONMENTAL DESCRIPTION

Elevation: mid, range 3871-4822ft, mean 4412ft

Aspect: most often NE, less often SW

Slope: somewhat steep, range 20-25 degrees, mean 22.8 degrees Topography: undulating, convex or concave; mid to top slopes

Small Rock Cover: range 5-35%, mean 14.5% Large Rock Cover: range 0.2-30%, mean 6.3% Litter Cover: range 29-84%, mean 59.6% Bare Ground: range 5-30%, mean 15.6%

Parent Material: most often sedimentary, sometimes shale or serpentine

Soil Texture: most often moderately coarse sandy loam, less often coarse to very fine loamy sand

This association was sampled in the Domengine Creek and Sawmill Creek watersheds within the Eastern Non-Serpentine portion of the study area; the Clear Creek and East Fork San Carlos Creek watersheds in the Western Non-Serpentine portion of the study area; and the Duckworth Canyon watershed in the Serpentine portion of the study area.

#### Samples used to describe association: (n=5)

CCBLM041, CCBLM050, CCBLM204, CCBLM263, CCBLM412

Rank: G4S4

#### **GLOBAL DISTRIBUTION**

Transverse Ranges, montane Peninsular Ranges

#### REFERENCES CITED

Klein and Evens 2005, NatureServe 2005, Gordon & White 1994, Holland 1986

# Quercus wislizeni-Quercus chrysolepis Association

Stratum	Code	Species Name	Con	Avg	Min	Max
Tree Overstory	QUCH2-t	Quercus chrysolepis	60	23.0	30	50
	PISA2-t	Pinus sabiniana	60	1.0	0.2	3
	QUWI2-t	Quercus wislizeni	40	7.4	2	35
Tree Understory	QUWI2-m	Quercus wislizeni	100	28.2	5	55
	QUCH2-m	Quercus chrysolepis	40	11.2	26	30
	PISA2-m	Pinus sabiniana	40	0.1	0.2	0.2
	PISA2-I	Pinus sabiniana	20	0.0	0.2	0.2
Shrub	CEBE3	Cercocarpus betuloides	60	2.2	0.2	10
	QUJO3	Quercus john-tuckeri	40	4.0	5	15
	CECU	Ceanothus cuneatus	40	2.0	0.2	10
	QUAL2	Quercus xalvordiana	20	1.0	5	5
	ARGL4	Arctostaphylos glauca	20	0.4	2	2
	CELE2	Ceanothus leucodermis	20	0.4	2	2
	ERFAF2	Eriogonum fasciculatum var. foliolosum	20	0.2	1	1
	FRCA6	Fremontodendron californicum	20	0.2	1	1
	TODI	Toxicodendron diversilobum	20	0.2	1	1
	ERCUS	Ericameria cuneata var. spathulata	20	0.0	0.2	0.2
	ERLI6	Ericameria linearifolia	20	0.0	0.2	0.2
	ERCA6	Eriodictyon californicum	20	0.0	0.2	0.2
	ERCO25	Eriophyllum confertiflorum	20	0.0	0.2	0.2
	GUCA	Gutierrezia californica	20	0.0	0.2	0.2
	JUCA7	Juniperus californica	20	0.0	0.2	0.2
	KEBRB	Keckiella breviflora subsp. breviflora	20	0.0	0.2	0.2
	LOSUD	Lonicera subspicata var. denudata	20	0.0	0.2	0.2
	RHIL	Rhamnus ilicifolia	20	0.0	0.2	0.2
Herb	BRHO2	Bromus hordeaceus	40	3.0	0.2	15
	POSE	Poa secunda	40	0.6	0.2	3
	GAAN	Galium andrewsii	40	0.1	0.2	0.2
	BRDI3	Bromus diandrus	20	2.0	10	10
	BRAR3	Bromus arenarius	20	0.0	0.2	0.2
	CLARK	Clarkia	20	0.0	0.2	0.2
Herb	ERFO2	Erigeron foliosus	20	0.0	0.2	0.2
	GANU	Galium nuttallii	20	0.0	0.2	0.2
	MENTZ	Mentzelia	20	0.0	0.2	0.2
	MIFR2	Mimulus fremontii	20	0.0	0.2	0.2
	VIPUQ	Viola purpurea subsp. quercetorum	20	0.0	0.2	0.2

#### SHRUB-OVERSTORY VEGETATION

# Adenostoma fasciculatum Association Chamise Association

### LOCAL VEGETATION DESCRIPTION

Stands of *Adenostoma fasciculatum* Shrubland form an intermittent to continuous shrub layer (45-90%, mean 75.2%), where *Adenostoma fasciculatum* dominates. Shrubs frequently occur in two different strata, with lo shrubs at 0-2m tall and tall shrubs at 1-5m tall. The herbaceous layer is open (0.2-12%, mean 2.3%) at 0-1m tall. Trees occur frequently as emergents (0-4% cover, mean 0.7%) with hardwoods at 5-10m tall and conifers at 5-15m tall. Total vegetation cover is 45-90%, mean 75.7%.

In this association, Adenostoma fasciculatum is the obvious dominant in the shrub layer. Other chaparral species can intermix at low cover, including *Ceanothus cuneatus* which is often present. *Pinus sabiniana* and *Quercus douglasii* are often present at sparse cover as emergent trees. Annual non-native grass *Bromus madritensis* is often present in the herb layer with other native and non-native grass and forb species.

### LOCAL ENVIRONMENTAL DESCRIPTION

Elevation: low to mid, range 2360-4496ft, mean 3480ft Aspect: frequently SE to SW, infrequently NW or variable

Slope: moderate to somewhat steep, range 12-33degrees, mean 19.8 degrees

Topography: convex or undulating; bottom to top slopes; most often middle to top slopes

Small Rock Cover: range 1-71%, mean 17.8% Large Rock Cover: range 0-11%, mean 2.6% Litter Cover: range 10.7-90%, mean 44.5% Bare Ground: range 5-77%, mean 30.8%

Parent Material: sedimentary

Soil Texture: most often moderately fine clay loam or sandy clay loam; can vary from coarse sand to

fine silty clay

This association was sampled in the Arroyo Leona, Byles Canyon, Canada Azul, Duckworth Canyon, East Fork San Carlos Creek, Hernandez Reservoir, Larious Canyon and Pine Canyon watersheds within the Eastern and Western Non-Serpentine portions of the study area.

### Samples used to describe association: (n=17)

CCBLM029, CCBLM046, CCBLM087, CCBLM164, CCBLM219, CCBLM234, CCBLM238, CCBLM240, CCBLM242, CCBLM302, CCBLM334, CCBLM341, CCBLM345, CCBLM353, CCBLM355, CCBLM362, CCBLM559

Rank: G5S5

#### **GLOBAL DISTRIBUTION**

inner North Coast, Central Coast, inner Klamath Ranges, South Coast, Sierra Nevada foothills, inner Transverse Ranges, Peninsular Ranges

### **REFERENCES CITED**

Klein and Evens 2005, NatureServe 2005, Borchert 2004, Evens and San 2004, Gordon & White 1994, Shuford and Timossii 1989, Holland 1986

# Adenostoma fasciculatum Association

 Stratum	Code	Species Name	Con	Avg	Min	Max
Tree Overstory	PISA2-t	Pinus sabiniana	59	0.3	0.2	3
_	QUDO-t	Quercus douglasii	53	0.4	0.2	3
Tree Understory	PISA2-m	Pinus sabiniana	18	0.1	0.2	1
	QUDO-m	Quercus douglasii	18	0.0	0.2	0.2
Shrub	ADFA	Adenostoma fasciculatum	100	68.6	42	84
	CECU	Ceanothus cuneatus	65	3.9	0.2	18
	ERTO	Eriodictyon tomentosum	47	1.4	0.2	15
	ARGL4	Arctostaphylos glauca	47	0.6	0.2	5
	JUCA7	Juniperus californica	41	0.3	0.2	3
	YUWH	Yucca whipplei	35	0.2	0.2	2
	ERFAF2	Eriogonum fasciculatum var. foliolosum	35	0.2	0.2	1
	QUJO3	Quercus john-tuckeri	29	0.3	0.2	2
	ERCO25	Eriophyllum confertiflorum	29	0.1	0.2	1
	ERLI6	Ericameria linearifolia	24	0.1	0.2	1
	CEBE3	Cercocarpus betuloides	18	0.2	0.2	3
	ERCA6	Eriodictyon californicum	18	0.1	0.2	1
	RHIL	Rhamnus ilicifolia	18	0.0	0.2	0.2
	ARCA11	Artemisia californica	12	0.1	0.2	2
	SYALL	Symphoricarpos albus var. laevigatus	12	0.1	0.2	1
	LOSUD	Lonicera subspicata var. denudata	12	0.0	0.2	0.2
	LOSC2	Lotus scoparius	12	0.0	0.2	0.2
Herb	BRMA3	Bromus madritensis	65	1.0	0.2	8
	BRHO2	Bromus hordeaceus	35	0.4	0.2	5
	VUMY	Vulpia myuros	24	0.1	0.2	1
	GAAN	Galium andrewsii	24	0.0	0.2	0.2
	NAPU4	Nassella pulchra	24	0.0	0.2	0.2
	POSE	Poa secunda	18	0.0	0.2	0.2
	VUMI	Vulpia microstachys	12	0.1	0.2	1
	APAN	Apiastrum angustifolium	12	0.0	0.2	0.2
Cryptogam	MOSS	Moss	18	0.2	1	2
	LICHEN	Lichen	12	0.1	0.2	1

# Adenostoma fasciculatum Serpentine Association Chamise Serpentine Association

#### LOCAL VEGETATION DESCRIPTION

Stands of *Adenostoma fasciculatum* Serpentine Shrubland form an intermittent to continuous shrub layer (65-90%, mean 77.7%), where *Adenostoma fasciculatum* dominates. Shrubs often occur in two different strata, with low shrubs at 0-2m tall and tall shrubs at 1-5m tall. The herbaceous layer is open (0-3%, mean 0.8%) at 0-0.5m tall. Trees occur frequently as emergents (0-7% cover, mean 1.7%) with hardwoods at 5-10m tall and conifers at 5-20m tall. Total vegetation cover is 65-90%, mean 77.8%.

In this association, *Adenostoma fasciculatum* is the obvious dominant in the shrub layer while *Ceanothus cuneatus* and *Arctostaphylos glauca* are characteristically present with a variety of other chaparral species. *Pinus sabiniana* is frequently found in the tree layer at trace cover. Native forbs and grasses predominate in the sparse herb layer, including *Galium andrewsii*.

#### LOCAL ENVIRONMENTAL DESCRIPTION

Elevation: mid, range 3001-4393ft, mean 3705ft Aspect: frequently SE or SW, rarely NW or variable

Slope: moderate to steep, range 10-33 degrees, mean 18.3 degrees

Topography: most often undulating, less often convex; middle to top slopes

Small Rock Cover: range 15-77%, mean 41.3% Large Rock Cover: range 0.2-4%, mean 1.5% Litter Cover: range 1.2-71%, mean 29.75% Bare Ground: range 3-60%, mean 22.1%

Parent Material: serpentine

Soil Texture: most often moderately fine sandy clay loam, though also varies from coarse loamy sand

to fine sandy clay

This association was sampled in the Clear Creek, Duckworth Canyon, Picacho Creek and Upper White Creek watersheds within the Serpentine portion of the study area.

# Samples used to describe association: (n=12)

CCBLM005, CCBLM027, CCBLM030, CCBLM091, CCBLM095, CCBLM096, CCBLM099, CCBLM114, CCBLM116, CCBLM172, CCBLM251, CCBLM258

Rank: G4S4

#### **GLOBAL DISTRIBUTION**

North Coast, Central Coast

#### REFERENCES CITED

Holland 1986, Kruckeberg 1984

# Adenostoma fasciculatum Serpentine Association

Stratum	Code	Species Name	Con	Avg	Min	Max
<b>Tree Overstory</b>	PISA2-t	Pinus sabiniana	75	0.9	0.2	4
Tree Understory	PISA2-m	Pinus sabiniana	25	0.1	0.2	1
Shrub	ADFA	Adenostoma fasciculatum	100	68.8	50	90
	CECU	Ceanothus cuneatus	100	2.5	0.2	15
	ARGL4	Arctostaphylos glauca	92	2.6	0.2	15
	ERCA6	Eriodictyon californicum	67	1.1	0.2	10
	HEAR5	Heteromeles arbutifolia	50	0.5	0.2	4
	ERCO25	Eriophyllum confertiflorum	50	0.4	0.2	4
	YUWH	Yucca whipplei	50	0.3	0.2	2
	ARPU5	Arctostaphylos pungens	42	2.4	0.2	25
	RHIL	Rhamnus ilicifolia	33	0.1	0.2	0.2
	QUDU4	Quercus durata	25	0.6	0.2	7
	GARRY	Garrya	25	0.1	0.2	1
	CEBE3	Cercocarpus betuloides	25	0.1	0.2	0.2
	QUJO3	Quercus john-tuckeri	17	0.2	1	1
	ERTO	Eriodictyon tomentosum	17	0.1	0.2	1
	CHNAM	Chrysothamnus nauseosus subsp. mohavensis	17	0.0	0.2	0.2
	ERFAF2	Eriogonum fasciculatum var. foliolosum	17	0.0	0.2	0.2
Herb	GAAN	Galium andrewsii	42	0.1	0.2	0.2
	HEDI4	Hesperolinon disjunctum	33	0.1	0.2	0.2
	LODA	Lomatium dasycarpum	25	0.3	0.2	3
	MECA2	Melica californica	25	0.1	0.2	1
	BRMA3	Bromus madritensis	17	0.1	0.2	1
Cryptogam	LICHEN	Lichen	17	0.2	1	1

# Adenostoma fasciculatum-Arctostaphylos glauca Serpentine Association Chamise - Bigberry Manzanita Serpentine Association

#### LOCAL VEGETATION DESCRIPTION

Stands of *Adenostoma fasciculatum-Arctostaphylos glauca* Serpentine Shrubland form an intermittent to continuous shrub layer (52-85%, mean 72.2%), where *Adenostoma fasciculatum* and *Arctostaphylos glauca* co-dominate. Shrubs frequently occur in two different strata, with low shrubs at 0-2m tall and tall shrubs at 1-5m tall. The herbaceous layer is open (0.2-2%, mean 0.5%) at 0-0.5m tall. Trees occur consistently as emergents (0.2-5% cover, mean 2.7%) at 5-15m tall. Total vegetation cover is 55-85%, mean 73.1%.

In this association, a variety of chaparral species intermix at low cover in the shrub layer, including characteristically present *Garrya* sp., *Quercus durata, Ceanothus cuneatus*, and *Rhamnus ilicifolia*, while *Adenostoma fasciculatum* and *Arctostaphylos glauca* are the most abundant, co-dominant species. *Pinus sabiniana* and *Pinus coulteri* may occur in the tree layer at trace cover. *Monardella antonina* subsp. *benitensis*, *Galium andrewsii*, and *Elymus multisetus* are often to occasionally present in the herb layer with other native forbs and grasses.

Monardella antonina subsp. benitensis, a CNPS List 4 species, was found on 5 of 10 stands sampled.

#### LOCAL ENVIRONMENTAL DESCRIPTION

Elevation: mid, range 3200-4443ft, mean 3792ft Aspect: most often SW, less often SE, NE or variable

Slope: somewhat steep to steep, range 20-35 degrees, mean 25 degrees Topography: most often undulating, less often convex; lower to top slopes

Small Rock Cover: range 16.1-66%, mean 45.4% Large Rock Cover: range 0-12%, mean 2.3% Litter Cover: range 0-64%, mean 23.6% Bare Ground: range 13-36%, mean 24.3%

Parent Material: serpentine

Soil Texture: often coarse loamy sand or moderately coarse sandy loam, less often medium loam to moderately fine silty clay loam

This association was sampled in the Clear Creek, Larious Canyon and Upper White Creek watersheds within the Serpentine portion of the study area.

### Samples used to describe association: (n=10)

CCBLM004, CCBLM090, CCBLM103, CCBLM111, CCBLM112, CCBLM173, CCBLM209, CCBLM210, CCBLM213, CCBLM257

Rank: G3S3

## **GLOBAL DISTRIBUTION**

Scattered in Central and Northern California, where serpentine occurs

## **REFERENCES CITED**

Holland 1986

# Adenostoma fasciculatum-Arctostaphylos glauca Serpentine Association

Stratum	Code	Species Name	Con	Avg	Min	Max
<b>Tree Overstory</b>	PISA2-t	Pinus sabiniana	80	2.1	0.2	5
	PICO3-t	Pinus coulteri	20	0.4	1	3
Tree Understory	PISA2-m	Pinus sabiniana	60	0.2	0.2	1
	PISA2-I	Pinus sabiniana	10	0.0	0.2	0.2
	QUDO-m	Quercus douglasii	10	0.0	0.2	0.2
Shrub	ADFA	Adenostoma fasciculatum	100	35.7	20	55
	ARGL4	Arctostaphylos glauca	100	33.5	15	45
	GARRY	Garrya	90	0.2	0.2	0.2
	QUDU4	Quercus durata	80	3.2	0.2	12
	CECU	Ceanothus cuneatus	80	1.3	0.2	5
	RHIL	Rhamnus ilicifolia	80	0.2	0.2	0.2
	HEAR5	Heteromeles arbutifolia	60	0.2	0.2	1
	ERCA6	Eriodictyon californicum	60	0.1	0.2	0.2
	YUWH	Yucca whipplei	40	0.1	0.2	0.2
	RHTO6	Rhamnus tomentella	30	0.1	0.2	0.2
	ERCO25	Eriophyllum confertiflorum	20	0.2	0.2	2
	QUBE5	Quercus berberidifolia	20	0.1	0.2	1
	ARPU5	Arctostaphylos pungens	20	0.0	0.2	0.2
	CHNAM	Chrysothamnus nauseosus subsp. mohavensis	20	0.0	0.2	0.2
	CEBE3	Cercocarpus betuloides	10	0.0	0.2	0.2
	ERLI6	Ericameria linearifolia	10	0.0	0.2	0.2
	ERFAF2	Eriogonum fasciculatum var. foliolosum	10	0.0	0.2	0.2
	GUCA	Gutierrezia californica	10	0.0	0.2	0.2
	JUCA7	Juniperus californica	10	0.0	0.2	0.2
Herb	MOANB	Monardella antonina subsp. benitensis	50	0.2	0.2	1
	GAAN	Galium andrewsii	50	0.1	0.2	0.2
	ELMU3	Elymus multisetus	30	0.1	0.2	1
	HEDI4	Hesperolinon disjunctum	20	0.0	0.2	0.2
	LODA	Lomatium dasycarpum	10	0.1	1	1
	BRMA3	Bromus madritensis	10	0.0	0.2	0.2

# Adenostoma fasciculatum–Arctostaphylos glauca-Salvia mellifera Association Chamise - Bigberry Manzanita - Black Sage Association

#### LOCAL VEGETATION DESCRIPTION

Stands of *Adenostoma fasciculatum - Arctostaphylos glauca* Shrubland form an intermittent to continuous shrub layer (60-90%, mean 75%) off of serpentine, where *Adenostoma fasciculatum* and *Arctostaphylos glauca* co-dominate. Shrubs often occur in two different strata, with low shrubs at 0-2m tall and tall shrubs at 2-5m tall. The herbaceous layer is open (0-6%, mean 2.4%) at 0-0.5m tall. Trees occur sometimes as emergents (0-1.2% cover, mean 0.5%) with conifers at 5-15m tall. Total vegetation cover is 65-90%, mean 76.7%.

In the shrub layer, Adenostoma fasciculatum and Arctostaphylos glauca are co-dominant, and Salvia mellifera is characteristically present and sub-dominant with a variety of other chaparral species. Pinus sabiniana and Quercus douglasii can be found in the tree layer at trace cover. Native forbs and grasses often occur in the herb layer at sparse cover, and non-native Bromus madritensis also may regularly occur at low cover.

## LOCAL ENVIRONMENTAL DESCRIPTION

Elevation: mid, range 2350-2964ft, mean 2565ft

Aspect: SE

Slope: moderate, range 17-18 degrees, mean 17.5 degrees

Topography: undulating; lower to upper slopes Small Rock Cover: range 2-5%, mean 3.5% Large Rock Cover: range 1-1%, mean 1% Litter Cover: range 58-69%, mean 63.5% Bare Ground: range 20-34%, mean 27%

Parent Material: sedimentary

Soil Texture: medium loamy sand to fine silty clay

This alliance was sampled in the Duckworth Canyon and Upper White Creek watersheds within the Western and Eastern Non-Serpentine portions of the study area.

## Samples used to describe association: (n=3)

CCBLM048, CCBLM215, CCBLM570

Rank: G4S4?

#### **GLOBAL DISTRIBUTION**

Central Coast, possibly to the South Coast, inner montane Transverse Ranges, montane Peninsular Ranges, and Baja CA

## **REFERENCES CITED**

Klein and Evens 2005, Borchert 2004, Evens and San 2004, Ertter and Bowerman 2002, Sawyer and Keeler-Wolf 1995, Gordon & White 1994, Holland 1986

# Adenostoma fasciculatum-Arctostaphylos glauca-Salvia mellifera Association

		, , ,				
Stratum	Code	Species Name	Con	Avg	Min	Max
<b>Tree Overstory</b>	PISA2-t	Pinus sabiniana	33	0.3	1	1
Shrub	ADFA	Adenostoma fasciculatum	100	39.3	33	45
	ARGL4	Arctostaphylos glauca	100	27.7	18	35
	SAME3	Salvia mellifera	100	7.0	1	12
	CECU	Ceanothus cuneatus	67	3.7	1	10
	JUCA7	Juniperus californica	67	0.1	0.2	0.2
	QUJO3	Quercus john-tuckeri	67	0.1	0.2	0.2
	ERFAF2	Eriogonum fasciculatum var. foliolosum	33	0.3	1	1
	YUWH	Yucca whipplei	33	0.1	0.2	0.2
Herb	BRMA3	Bromus madritensis	67	1.4	0.2	4
	GAAN	Galium andrewsii	67	0.1	0.2	0.2
	POSE	Poa secunda	67	0.1	0.2	0.2
	APAN	Apiastrum angustifolium	33	0.1	0.2	0.2
	CAGR14	Camissonia graciliflora	33	0.1	0.2	0.2
	CORI2	Cordylanthus rigidus	33	0.1	0.2	0.2
	FIGA	Filago gallica	33	0.1	0.2	0.2
	HEDI4	Hesperolinon disjunctum	33	0.1	0.2	0.2
	LOWR2	Lotus wrangelianus	33	0.1	0.2	0.2
	NALE2	Nassella lepida	33	0.1	0.2	0.2

# Adenostoma fasciculatum - Salvia mellifera Alliance (no association defined) Chamise - Black Sage Association

### LOCAL VEGETATION DESCRIPTION

One stand of *Adenostoma fasciculatum - Salvia mellifera* Shrubland forms an intermittent shrub layer (50%), where *Adenostoma fasciculatum* and *Salvia mellifera* co-dominate. Shrubs occur in two different strata, with low shrubs at 0-1m tall and tall shrubs at 1-5m tall. The herbaceous layer is open (7%) at 0-0.5m tall. Trees may occur as emergents (0.5% cover) with hardwoods at 5-10m tall. Total vegetation cover is 55%.

In this stand, the dominant shrub species are the Adenostoma fasciculatum and Salvia mellifera. Other shrubs such as Arctostaphylos glauca or Eriodictyon tomentosum may be present but at low cover. Emergent trees, particularly *Quercus douglasii*, may be present at sparse cover. Non-native and native grasses and herbs are present, including *Bromus madritensis*, *Castilleja foliolosa*, and *Lotus* spp.

#### LOCAL ENVIRONMENTAL DESCRIPTION

Elevation: low, 2270 ft

Aspect: most often SE to SW

Slope: somewhat steep, usually >25 degrees (26 degrees in one stand)

Topography: concave to convex, lower to upper slopes

Small Rock Cover: 15% Large Rock Cover: 5% Litter Cover: 6% Bare Ground: 70%

Parent Material: sedimentary

Soil Texture: no data

This alliance was sampled in the Upper White Creek watershed within the Eastern Non-Serpentine portions of the study area.

## Samples used to describe alliance: (n=1)

CCBLM569

Rank: G4S4 (Alliance)

### **GLOBAL DISTRIBUTION**

Central Coast, Southern CA

## **REFERENCES CITED**

Klein and Evens 2005, Evens and San 2004, Sawyer and Keeler-Wolf 1995, Gordon & White 1994, Holland 1986

# Adenostoma fasciculatum-Salvia mellifera Alliance (no association defined)

Stratum	Code	Species Name	Con	Avg	Min	Max
<b>Tree Overstory</b>	QUDO-t	Quercus douglasii	100	0.2	0.2	0.2
Tree Understory	QUDO-m	Quercus douglasii	100	0.2	0.2	0.2
Shrub	ADFA	Adenostoma fasciculatum	100	23.0	23	23
	SAME3	Salvia mellifera	100	23.0	23	23
	ARGL4	Arctostaphylos glauca	100	5.0	5	5
	ERLI6	Ericameria linearifolia	100	1.0	1	1
	ERFA2	Eriogonum fasciculatum	100	1.0	1	1
	ERTO	Eriodictyon tomentosum	100	0.2	0.2	0.2
Herb	BRMA3	Bromus madritensis	100	6.0	6	6
	LOSAS	Lotus salsuginosus var. salsuginosus	100	1.0	1	1
	CAFO2	Castilleja foliolosa	100	0.2	0.2	0.2
	POSE	Poa secunda	100	0.2	0.2	0.2

# Arctostaphylos glauca-Quercus durata/Pinus sabiniana Association Bigberry Manzanita - Leather Oak / Foothill Pine Association

### LOCAL VEGETATION DESCRIPTION

Stands of *Arctostaphylos glauca-Quercus durata/Pinus sabiniana* Shrubland form an open to continuous shrub layer (11-87%, mean 62.4%), where *Arctostaphylos glauca* is dominant. Shrubs frequently occur in two different strata, with low shrubs at 0-2m tall and tall shrubs at 1-5m tall. The herbaceous layer is open (0-1%, mean 0.2%) at 0-0.5m tall. Trees occur consistently as emergents (0.2-12% cover, mean 7.8%) at 5-20m tall. Total vegetation cover is 15-90%, mean 65.8%.

In this association, *Quercus durata* is usually present at low cover while *Arctostaphylos glauca* is dominant. Other shrubs often intermix in the shrub layer, including *Adenostoma fasciculatum*, *Ceanothus cuneatus*, and *Eriodictyon californicum*. *Pinus sabiniana* is consistently present in the tree layer at less than 15% cover. Other trees occurring at low cover include *Pinus coulteri*, *Calocedrus decurrens*, and *Pinus jeffreyi*. Native grasses and forbs occur at trace cover in the simple herb layer.

## LOCAL ENVIRONMENTAL DESCRIPTION

Elevation: mid, range 3419-4542ft, mean 3956ft Aspect: most often SW, less often NW, NE or variable

Slope: moderate to steep, range 10-40 degrees, mean 19.4 degrees

Topography: most often undulating, less often concave or convex; mid to top slopes

Small Rock Cover: range 3-45%, mean 22.8% Large Rock Cover: range 0.2-10%, mean 2.5%

Litter Cover: range 5-88%, mean 49.7% Bare Ground: range 2-62%, mean 21.1%

Parent Material: serpentine

Soil Texture: varies from coarse sand to moderately fine silty clay loam

This association was sampled in the Clear Creek, Picacho Creek, Sawmill Creek and Upper White Creek watersheds within the Serpentine portion of the study area.

## Samples used to describe association: (n=17)

CCBLM098, CCBLM243, CCBLM245, CCBLM249, CCBLM252, CCBLM254, CCBLM255, CCBLM259, CCBLM260, CCBLM261, CCBLM264, CCBLM265, CCBLM266, CCBLM268, CCBLM269, CCBLM270, CCBLM317

Rank: G3S3

#### **GLOBAL DISTRIBUTION**

montane Central Coast Ranges

#### REFERENCES CITED

Sawyer and Keeler-Wolf 1995, Holland 1986

# Arctostaphylos glauca-Quercus durata/Pinus sabiniana Association

Stratum	Code	Species Name	Con	Avg	Min	Max
Tree Overstory	PISA2-t	Pinus sabiniana	100	6.4	0.2	12
	PICO3-t	Pinus coulteri	35	0.9	0.2	7
	CADE27-t	Calocedrus decurrens	18	0.0	0.2	0.2
	PIJE-t	Pinus jeffreyi	12	0.5	1	8
Tree Understory	PISA2-m	Pinus sabiniana	76	1.4	0.2	5
	PISA2-I	Pinus sabiniana	29	0.1	0.2	1
Shrub	ARGL4	Arctostaphylos glauca	100	43.5	10	63
	QUDU4	Quercus durata	88	8.5	0.2	25
	ADFA	Adenostoma fasciculatum	76	5.4	0.2	33
	CECU	Ceanothus cuneatus	71	1.2	0.2	5
	ERCA6	Eriodictyon californicum	65	0.1	0.2	0.2
	ARPU5	Arctostaphylos pungens	59	3.5	0.2	24
	HEAR5	Heteromeles arbutifolia	47	0.4	0.2	3
	RHTO6	Rhamnus tomentella	35	0.3	0.2	3
	CHNAM	Chrysothamnus nauseosus subsp. mohavensis	35	0.1	0.2	0.2
	GARRY	Garrya	12	0.0	0.2	0.2
	YUWH	Yucca whipplei	12	0.0	0.2	0.2
Herb	ELMU3	Elymus multisetus	35	0.1	0.2	0.2
	GAAN	Galium andrewsii	24	0.0	0.2	0.2
	METO	Melica torreyana	12	0.2	0.2	3
	GAPO	Galium porrigens	12	0.0	0.2	0.2

# Artemisia californica-Lepidospartum squamatum/Annual Herb Association California Sagebrush - Scalebroom Scrub / Annual Herb Association

### LOCAL VEGETATION DESCRIPTION

Stands of *Artemisia californica-Lepidospartum squamatum/Annual Herb* Shrubland form an open shrub layer (18-18%, mean 18%), where *Artemisia californica* is dominant. Shrubs may occur in two different strata, with low shrubs at 0-1m tall and tall shrubs at 1-5m tall. The herbaceous layer is open to intermittent (30-38%, mean 34%) at 0-0.5m tall. Total vegetation cover is 45-52%, mean 48.5%.

In this association, *Artemisia californica* is dominant in the shrub layer while *Lepidospartum* squamatum is sub-dominant. *Eriodictyon californica* and *Hazardia squarrosa* also often occur. Nonnative grasses and forbs (e.g., *Bromus hordeaceus*, *Bromus madritensis*, and *Centaurea melitensis*) frequent the herb layer.

#### LOCAL ENVIRONMENTAL DESCRIPTION

Elevation: low, range 1712-1755ft, mean 1734ft

Aspect: none/flat or SW

Slope: flat to somewhat steep, range 0-25 degrees, mean 12.5 degrees

Topography: undulating; bottom to mid slope Small Rock Cover: range 1-3%, mean 2% Large Rock Cover: range 0.2-0.2%, mean 0.2% Litter Cover: range 62-65%, mean 63.5% Bare Ground: range 30-30%, mean 30%

Bare Ground: range 30-30%, mean 30%
Parent Material: sedimentary, sandy alluvium

Soil Texture: medium to very fine sandy loam, moderately fine sandy clay loam

This association was sampled in the Ne Hi Canyon and Pine Canyon watersheds within the Eastern Non-Serpentine portion of the study area.

# Samples used to describe association: (n=2)

CCBLM505, CCBLM524

Rank: G3S3

## **GLOBAL DISTRIBUTION**

Inner Central Coast - only known from this study area but potentially found in other areas

# **REFERENCES CITED**

No reference citations

# Artemisia californica-Lepidospartum squamatum/Annual Herb Association

Stratum	Code	Species Name	Con	Avg	Min	Max
Shrub	ARCA11	Artemisia californica	100	10.5	10	11
	LESQ	Lepidospartum squamatum	100	3.1	0.2	6
	ERCA6	Eriodictyon californicum	100	0.6	0.2	1
	HASQ2	Hazardia squarrosa	100	0.2	0.2	0.2
	JUCA7	Juniperus californica	50	3.0	6	6
	ERLI6	Ericameria linearifolia	50	1.5	3	3
	ERFAP	Eriogonum fasciculatum var. polifolium	50	0.5	1	1
	EPCA2	Ephedra californica	50	0.1	0.2	0.2
	GUCA	Gutierrezia californica	50	0.1	0.2	0.2
	SAME3	Salvia mellifera	50	0.1	0.2	0.2
Herb	BRHO2	Bromus hordeaceus	100	25.0	20	30
	BRMA3	Bromus madritensis	100	4.0	3	5
	CEME2	Centaurea melitensis	50	3.0	6	6
	AMME	Amsinckia menziesii	50	0.1	0.2	0.2
	AVENA	Avena	50	0.1	0.2	0.2
	POSE	Poa secunda	50	0.1	0.2	0.2

# Artemisia californica-Malacothamnus aboriginum Unique Stand California Sagebrush - Indian Valley Bush Mallow Unique Stand

#### LOCAL VEGETATION DESCRIPTION

In one stand of *Artemisia californica-Malacothamnus aboriginum* Shrubland, the shrub layer is open (14%), where *Artemisia californica* and *Malacothamnus aboriginum* co-dominate. Shrubs occur in two different strata, with low shrubs at 0.5-1m tall and tall shrubs at 1-2m tall. The herbaceous layer is open (33%) at 0-0.5m tall. Total vegetation cover is 37%.

In the one stand sampled, *Malacothamnus aboriginum* is co-dominant with *Artemisia californica* in the shrub layer. *Gutierrezia californica* and *Ephedra californica* also occur at low cover. Non-native grasses predominate in the simple understory.

*Malacothamnus aboriginum*, a CNPS list 1B species, was found in the stand. *Eriogonum nudum* var. *indictum*, a CNPS list 4 species, also was found in the stand.

### LOCAL ENVIRONMENTAL DESCRIPTION

Elevation: low, 1675ft

Aspect: NE

Slope: steep, 28 degrees

Topography: undulating; low to upper slope

Small Rock Cover: 1% Large Rock Cover: 15% Litter Cover: 20% Bare Ground: 60%

Parent Material: sedimentary Soil Texture: medium loam

This association was sampled in the Ne Hi Canyon watershed within the Eastern Non-Serpentine portion of the study area.

Samples used to describe association: (n=1)

CCBLM523

Rank: G2S2?

## **GLOBAL DISTRIBUTION**

Inner Central Coast - only known from this study area but potentially found in other areas

## **REFERENCES CITED**

No reference citations

# Artemisia californica-Malacothamnus aboriginum Association

Stratum	Code	Species Name	Con	Avg	Min	Max
Shrub	MAAB2	Malacothamnus aboriginum	100	6.0	6	6
	ARCA11	Artemisia californica	100	4.0	4	4
	GUCA	Gutierrezia californica	100	2.0	2	2
	EPCA2	Ephedra californica	100	1.0	1	1
	ERLI6	Ericameria linearifolia	100	0.2	0.2	0.2
	ERFAP	Eriogonum fasciculatum var. polifolium	100	0.2	0.2	0.2
	LOSC2	Lotus scoparius	100	0.2	0.2	0.2
Herb	BRHO2	Bromus hordeaceus	100	20.0	20	20
	BRMA3	Bromus madritensis	100	5.0	5	5
	ERNUI	Eriogonum nudum var. indictum	100	0.2	0.2	0.2
	PEAN2	Pellaea andromedifolia	100	0.2	0.2	0.2
	PETR7	Pentagramma triangularis	100	0.2	0.2	0.2
	POSE	Poa secunda	100	0.2	0.2	0.2
Cryptogam	MOSS	Moss	100	2.0	2	2

# Artemisia californica/Annual Herb Association California Sagebrush / Annual Herb Association

#### LOCAL VEGETATION DESCRIPTION

Stands of *Artemisia californica*/Annual Herb Shrubland form an open to continuous shrub layer (25-75%, mean 48.8%), where *Artemisia californica* is dominant. Shrubs frequently occur in two different strata, with low shrubs at 0-1m tall and tall shrubs at 0.5-5m tall. The herbaceous layer is open to intermittent (0.2-45%, mean 21.3%) at 0-0.5m tall. Trees occur often as emergents (0-1% cover, mean 0.4%) with hardwoods at 5-10m tall and conifers at 5-10m tall. Total vegetation cover is 35-85%, mean 65%.

In this association, *Artemisia californica* is dominant in the shrub layer. *Eriogonum fasciculatum* var. *foliolosum* is also frequently present but al low cover. *Juniperus californica* is characteristically present at trace cover in the four plots sampled, and *Quercus douglasii* and *Pinus sabiniana* are often present at trace cover in the tree layer. Various non-native and native grasses and forbs occupy the herb understory, including often present *Avena* sp., *Bromus hordeaceus* and *Bromus madritensis*.

#### LOCAL ENVIRONMENTAL DESCRIPTION

Elevation: low to mid, range 2378-3203ft, mean 2965ft

Aspect: SE, SW

Slope: gentle to steep, range 4-45 degrees, mean 24.3 degrees

Topography: undulating or concave; bottom to mid slopes

Small Rock Cover: range 0.2-52%, mean 16% Large Rock Cover: range 0.3-4%, mean 1.8% Litter Cover: range 1.2-43%, mean 14.5% Bare Ground: range 39-90%, mean 63.1%

Parent Material: sedimentary

Soil Texture: moderately fine clay loam, moderately fine silty clay loam

This association was sampled in the Canada Azul, Duckworth Canyon and Ne Hi Canyon watersheds within the Eastern Non-Serpentine portion of the study area.

Samples used to describe association: (n=4) CCBLM036, CCBLM088, CCBLM397, CCBLM398

Rank: G5S5

**GLOBAL DISTRIBUTION** 

inner South Coast

**REFERENCES CITED** 

Klein and Evens 2005

# Artemisia californica/Annual Herb Association

Stratum	Code	Species Name	Con	Avg	Min	Max
Tree Overstory	QUDO-t	Quercus douglasii	50	0.3	0.2	1
	PISA2-t	Pinus sabiniana	50	0.1	0.2	0.2
Tree Understory	QUDO-m	Quercus douglasii	25	0.1	0.2	0.2
Shrub	ARCA11	Artemisia californica	100	43.3	23	60
	JUCA7	Juniperus californica	100	0.2	0.2	0.2
	ERFAF2	Eriogonum fasciculatum var. foliolosum	75	8.0	0.2	2
	YUWH	Yucca whipplei	50	3.3	3	10
	GUCA	Gutierrezia californica	50	0.6	0.2	2
	ERFAP	Eriogonum fasciculatum var. polifolium	50	0.1	0.2	0.2
	ISME5	Isocoma menziesii	50	0.1	0.2	0.2
	ERLI6	Ericameria linearifolia	25	1.3	5	5
	CECU	Ceanothus cuneatus	25	0.1	0.2	0.2
	ISACB	Isocoma acradenia var. bracteosa	25	0.1	0.2	0.2
Herb	AVENA	Avena	75	0.6	0.2	2
	BRHO2	Bromus hordeaceus	50	6.3	10	15
	BRMA3	Bromus madritensis	50	3.8	0.2	15
	ERCI6	Erodium cicutarium	25	5.0	20	20
	BRDI3	Bromus diandrus	25	1.3	5	5
	ERNU3	Eriogonum nudum	25	0.5	2	2
	CAMIS	Camissonia	25	0.1	0.2	0.2
	CAEXE	Castilleja exserta subsp.	25	0.1	0.2	0.2
	CEME2	Centaurea melitensis	25	0.1	0.2	0.2
	CLPUQ	Clarkia purpurea subsp. quadrivulnera	25	0.1	0.2	0.2
	POSE	Poa secunda	25	0.1	0.2	0.2
	TRWI3	Trifolium willdenowii	25	0.1	0.2	0.2
Cryptogam	MOSS	Moss	25	0.1	0.2	0.2

# Artemisia californica-Eriogonum fasciculatum-Ephedra californica Association California Sagebrush - California Buckwheat - California Ephedra Association

#### LOCAL VEGETATION DESCRIPTION

Stands of *Artemisia californica-Eriogonum fasciculatum-Ephedra californica* Shrubland form an open to intermittent shrub layer (18-60%, mean 42.3%), where *Artemisia californica* co-dominates with *Eriogonum fasciculatum*. Shrubs frequently occur in two different strata, with low shrubs at 0-1m tall and tall shrubs at 1-5m tall. The herbaceous layer is open to intermittent (9-50%, mean 29.6%) at 0-1m tall. Trees occur infrequently as emergents (0-0.2% cover, mean 0.1%) with hardwoods at 5-10m tall and conifers at 5-15m tall. Total vegetation cover is 35-75%, mean 58.8%.

In this association, *Ephedra californica* is sub-dominant to co-dominant with *Artemisia californica* and *Eriogonum fasciculatum* in the shrub layer, and *Yucca whipplei* is also characteristically present. *Quercus douglasii* occurs infrequently in the tree layer at sparse cover. Non-native annual grasses such as *Avena* spp., *Bromus hordeaceus*, and *Bromus madritensis* occur characteristically in the herb understory, and a variety of native grasses and forbs often intermix such as *Poa secunda*, *Nassella pulchra*, and *Salvia columbariae*.

Eriogonum nudum var. indictum, a CNPS list 4 species, was found on 1 of the 8 stands sampled.

#### LOCAL ENVIRONMENTAL DESCRIPTION

Elevation: low to mid, range 1720-3731ft, mean 2680ft

Aspect: all aspects (except none/flat)

Slope: somewhat steep to steep, range 20-36 degrees, mean 28 degrees

Topography: most often undulating, less often convex or concave; lower to upper slopes

Small Rock Cover: range 0.3-77%, mean 23.3% Large Rock Cover: range 0.3-10%, mean 4.4% Litter Cover: range 0.3-75%, mean 29.6% Bare Ground: range 15-84%, mean 39.6%

Parent Material: sedimentary

Soil Texture: most often moderately fine sandy clay loam however, varies from coarse loamy sand to

fine silty clay

This association was sampled in the Arroyo Leona, Ne Hi Canyon, Oil Canyon, Pine Canyon, Urruttia Canyon watersheds within the Eastern Non-Serpentine portion of the study area.

## Samples used to describe association: (n=8)

CCBLM178, CCBLM387, CCBLM435, CCBLM436, CCBLM504, CCBLM512, CCBLM526, CCBLM556

Rank: G3S3?

#### **GLOBAL DISTRIBUTION**

Inner Central Coast - only known from this study area but potentially found in other areas

#### **REFERENCES CITED**

No reference citations

#### Artemisia californica-Eriogonum fasciculatum-Ephedra californica Association Stratum Code **Species Name** Con Avg Min Max Tree Overstory QUDO-t Quercus douglasii 13 0.0 0.2 0.2 **Shrub** ARCA11 Artemisia californica 100 16.9 8 35 EPCA2 Ephedra californica 88 4.6 0.2 25 YUWH Yucca whipplei 88 0.9 0.2 3 ERLI6 Ericameria linearifolia 75 2.3 0.2 10 **GUCA** Gutierrezia californica 63 0.1 0.2 0.2 ERFAF2 Eriogonum fasciculatum var. 50 11.0 3 35 foliolosum **ERFAP** Eriogonum fasciculatum var. 50 7.4 2 25 polifolium JUCA7 Juniperus californica 50 1.8 0.2 5 4 SAME3 Salvia mellifera 25 0.9 3 **ERTO** 5 Eriodictyon tomentosum 25 0.8 1 ERCA6 Eriodictyon californicum 25 0.1 0.2 0.2 LOSC2 0.2 Lotus scoparius 25 0.1 0.2 CELE2 Ceanothus leucodermis 13 0.4 3 3 1 1 ERCO25 Eriophyllum confertiflorum 13 0.1 **ERCUS** Ericameria cuneata var. 13 0.0 0.2 0.2 spathulata QUJO3 Quercus john-tuckeri 13 0.0 0.2 0.2 Herb **AVENA** 100 3.2 0.2 12 Avena BRHO2 Bromus hordeaceus 88 13.5 0.2 40 BRMA3 Bromus madritensis 88 10.3 30 **POSE** 7 Poa secunda 63 1.4 0.2 ERCI6 2.8 1 10 Erodium cicutarium 50 NAPU4 Nassella pulchra 38 0.1 0.2 0.2 SACO6 Salvia columbariae 25 0.3 0.2 2 BRAR3 Bromus arenarius 25 0.2 0.2 1 DAPU3 0.2 1 Daucus pusillus 25 0.2 MICAC2 Micropus californicus var. 25 0.2 0.2 1 californicus BRDI3 Bromus diandrus 0.2 25 0.1 0.2 CAFO2 0.1 1 1 Castilleja foliolosa 13 **AMME** 0.2 0.2 Amsinckia menziesii 13 0.0 **BRTE** 0.2 0.2 Bromus tectorum 13 0.0 **CAMIS** Camissonia 13 0.0 0.2 0.2 CAAPD 0.2 Castilleja applegatei subsp. 13 0.0 0.2 disticha CHME2 Chorizanthe membranacea 13 0.0 0.2 0.2 ERSP3 Eriastrum sparsiflorum 13 0.0 0.2 0.2 **ERNUI** Eriogonum nudum var. 13 0.0 0.2 0.2

indictum

# Artemisia californica-Eriogonum fasciculatum-Ephedra californica Association

Stratum	Code	Species Name	Con	Avg	Min	Max
Herb	FICA2	Filago californica	13	0.0	0.2	0.2
	MEIM	Melica imperfecta	13	0.0	0.2	0.2
	NALE2	Nassella lepida	13	0.0	0.2	0.2
	VUMI	Vulpia microstachys	13	0.0	0.2	0.2
	VUMY	Vulpia myuros	13	0.0	0.2	0.2
Cryptogam	CRYPTO	Cryptogamic crust	13	1.9	15	15
	MOSS	Moss	13	0.6	5	5

# Artemisia californica-Salvia mellifera Alliance (no association defined) California Sagebrush - Black Sage Alliance

#### LOCAL VEGETATION DESCRIPTION

In one stand of *Artemisia californica-Salvia mellifera* Shrubland the shrub layer is intermittent (55%), where *Artemisia californica* and *Salvia mellifera* co-dominate. Shrubs occur in two different strata, with low shrubs at 1-2m tall and tall shrubs at 2-5m tall. The herbaceous layer is intermittent (35%) at 0-0.5m tall. Total vegetation cover is 75%.

In one stand of this alliance, the shrub layer is co-dominated by *Artemisia californica* and *Salvia mellifera*, while a mixture of other shrubs also occur at low cover (see species table). Native and non-native grasses and forbs occupy the herb understory, including *Bromus madritensis*, *Bromus hordeaceus*, and the uncommon species *Eriogonum vestitum*.

Eriogonum vestitum, a CNPS list 4 species, was found in the one stand sampled.

## LOCAL ENVIRONMENTAL DESCRIPTION

Elevation: low, 2355ft

Aspect: SE

Slope: somewhat steep, 25 degrees Topography: undulating; mid-slope

Small Rock Cover: 5% Large Rock Cover: 8% Litter Cover: range 64% Bare Ground: range 18% Parent Material: sedimentary

Soil Texture: moderately fine silty clay loam

This alliance was sampled in the Canada Azul watershed within the Eastern Non-Serpentine portion of the study area.

## Samples used to describe alliance: (n=1)

CCBLM086

Rank: G5S5 (Alliance)

### **GLOBAL DISTRIBUTION**

Central Coast, South Coast, inner montane Transverse Ranges, montane Peninsular Ranges, Mojave Desert

#### **REFERENCES CITED**

Klein and Evens 2005, NatureServe 2005, Evens and San 2004, Sawyer and Keeler-Wolf 1995, Gordon & White 1994, Holland 1986

## Artemisia californica-Salvia mellifera Alliance (no association defined)

Stratum	Code	Species Name	Con	Avg	Min	Max
Shrub	SAME3	Salvia mellifera	100	30.0	30	30
	ARCA11	Artemisia californica	100	25.0	25	25
	ERCA6	Eriodictyon californicum	100	1.0	1	1
	ADFA	Adenostoma fasciculatum	100	0.2	0.2	0.2
	ERLI6	Ericameria linearifolia	100	0.2	0.2	0.2
	ERFAP	Eriogonum fasciculatum var. polifolium	100	0.2	0.2	0.2
	GUCA	Gutierrezia californica	100	0.2	0.2	0.2
	ISACB	Isocoma acradenia var. bracteosa	100	0.2	0.2	0.2
Herb	BRMA3	Bromus madritensis	100	20.0	20	20
	BRHO2	Bromus hordeaceus	100	5.0	5	5
	ERCI6	Erodium cicutarium	100	5.0	5	5
	VUMY	Vulpia myuros	100	5.0	5	5
	AVENA	Avena	100	0.2	0.2	0.2
	ERVE4	Eriogonum vestitum	100	0.2	0.2	0.2
	FICA2	Filago californica	100	0.2	0.2	0.2
	MAFA3	Marah fabaceus	100	0.2	0.2	0.2
	NAPU4	Nassella pulchra	100	0.2	0.2	0.2
	NAPU2	Navarretia pubescens	100	0.2	0.2	0.2
	TRLA4	Trichostema lanceolatum	100	0.2	0.2	0.2

## Atriplex spinifera/Annual Herb Association Spinescale / Annual Herb Association

#### LOCAL VEGETATION DESCRIPTION

Stands of *Atriplex spinifera*/Annual Herb Shrubland form an open to intermittent shrub layer (15-60%, mean 27.3%), where *Atriplex spinifera* dominates. Shrubs frequently occur in two different strata, with low shrubs at 0-2m tall and tall shrubs at 1-5m tall. The herbaceous layer is open to intermittent (25-60%, mean 36.3%) at 0-0.5m tall. Total vegetation cover is 40-90%, mean 60.5%.

In this association, *Atriplex spinifera* is the sole dominant species in a simple shrub overstory. Shrubs *Isocoma acradenia* var. *bracteosa* and *Gutierrezia californica* occur occasionally at trace cover. Nonnative annual grasses such as *Bromus madritensis*, *Bromus hordeaceus*, and *Avena* spp. are most frequent in the herb understory, while a variety of other native grasses and forbs also occur (see species table).

#### LOCAL ENVIRONMENTAL DESCRIPTION

Elevation: low, range 1203-1819ft, mean 1437ft

Aspect: NE, SE, SW, or none/flat

Slope: flat to steep, range 0-40 degrees, mean 17.5 degrees Topography: undulating, convex, or flat; bottom to upper slopes

Small Rock Cover: range 1-72%, mean 41.8% Large Rock Cover: range 0-1%, mean 0.4% Litter Cover: range 0-29%, mean 9.5% Bare Ground: range 24-65%, mean 44.9% Parent Material: sedimentary, sandstone

Soil Texture: moderately fine sandy clay loam, fine silty clay

This association was sampled in the Monocline Ridge watershed within the Monocline Ridge portion of the study area.

Samples used to describe association: (n=4) CCBLM473, CCBLM489, CCBLM492, CCBLM497

Rank: G3S3

#### **GLOBAL DISTRIBUTION**

Central Coast, Central Valley, Mojave Desert

#### **REFERENCES CITED**

Thomas et al. 2004, Holland 1986

## Atriplex spinifera/Annual Herb Association

Stratum	Code	Species Name	Con	Avg	Min	Max
Shrub	ATSP	Atriplex spinifera	100	27.8	15	60
	GUCA	Gutierrezia californica	25	0.1	0.2	0.2
	ISACB	Isocoma acradenia var. bracteosa	25	0.1	0.2	0.2
Herb	BRMA3	Bromus madritensis	100	26.3	15	40
	BRHO2	Bromus hordeaceus	75	2.8	0.2	10
	AVENA	Avena	75	0.2	0.2	0.2
	LENI	Lepidium nitidum	50	0.3	0.2	1
	POSE	Poa secunda	50	0.1	0.2	0.2
	ERCI6	Erodium cicutarium	25	1.5	6	6
	BRDI3	Bromus diandrus	25	8.0	3	3
	VUMY	Vulpia myuros	25	8.0	3	3
	ACSP12	Achnatherum speciosum	25	0.1	0.2	0.2
	AMME	Amsinckia menziesii	25	0.1	0.2	0.2
	HOMUL	Hordeum murinum subsp. leporinum	25	0.1	0.2	0.2
	POAN	Poa annua	25	0.1	0.2	0.2

## Baccharis salicifolia-Lepidospartum squamatum-Hazardia squarrosa Association Mulefat - Scalebroom - Saw-toothed Goldenbush Association

#### LOCAL VEGETATION DESCRIPTION

Stands of *Baccharis salicifolia-Lepidospartum squamatum-Hazardia squarrosa* Shrubland form an open shrub layer (15-19%, mean 17%), where *Baccharis salicifolia* is dominant. Shrubs may occur in two different strata, with low shrubs at 0.5-1m tall and tall shrubs at 2-5m tall. The herbaceous layer is open (15-27%, mean 21%) at 0-0.5m tall. Trees may occur as emergents (0-0.2% cover, mean 0.1%) with hardwoods at 5-10m tall and conifers at 5-15m tall. Total vegetation cover is 29-45%, mean 37%.

In this association, *Baccharis salicifolia* is dominant while *Lepidospartum squamatum* and *Hazardia squarrosa* are characteristically present at low cover. *Artemisia californica* is often present at trace cover in the shrub overstory. *Pinus sabiniana* and *Quercus douglasii* may occur as emergent trees. Non-native annual grasses and forbs such as *Bromus madritensis*, *Bromus hordeaceus*, *Vulpia myuros*, and *Medicago polymorpha* occur in the herb understory, and native species may include *Eremocarpus setigerus* and *Heliotropium curassavicum*.

#### LOCAL ENVIRONMENTAL DESCRIPTION

Elevation: low to mid, range 1728-4134ft, mean 2931ft

Aspect: SE or SW

Slope: gentle, range 3-3 degrees, mean 3 degrees

Topography: concave or undulating; bottom Small Rock Cover: range 17-45%, mean 31% Large Rock Cover: range 35-37%, mean 36%

Litter Cover: range 2-30%, mean 16% Bare Ground: range 12-15%, mean 13.5% Parent Material: sedimentary, silty alluvium Soil Texture: coarse sand, medium silt

This association was sampled in the Pine Canyon watershed within the Eastern Non-Serpentine portion of the study area.

Samples used to describe association: (n=2)

CCBLM525, CCBLM548

Rank: G3S3

**GLOBAL DISTRIBUTION** 

South Coast, Peninsular Ranges

REFERENCES CITED

Klein and Evens 2005

Baccharis salicifolia-Lepidospartum squamatum-Hazardia squarrosa Association										
Stratum	Code	Species Name	Con	Avg	Min	Max				
Shrub	BASA4	Baccharis salicifolia	100	14.0	13	15				
	HASQ2	Hazardia squarrosa	100	2.5	2	3				
	LESQ	Lepidospartum squamatum	100	0.6	0.2	1				
	ARCA11	Artemisia californica	100	0.2	0.2	0.2				
	ERCA6	Eriodictyon californicum	50	0.1	0.2	0.2				
	ERFAF2	Eriogonum fasciculatum var. foliolosum	50	0.1	0.2	0.2				
	GUCA	Gutierrezia californica	50	0.1	0.2	0.2				
	JUCA7	Juniperus californica	50	0.1	0.2	0.2				
	NIGL	Nicotiana glauca	50	0.1	0.2	0.2				
Herb	BRMA3	Bromus madritensis	100	9.5	9	10				
	BRHO2	Bromus hordeaceus	100	5.0	2	8				
	VUMY	Vulpia myuros	100	1.0	1	1				
	MEPO3	Medicago polymorpha	100	0.6	0.2	1				
	AVENA	Avena	50	2.5	5	5				
	BRAR3	Bromus arenarius	50	0.1	0.2	0.2				
	CEME2	Centaurea melitensis	50	0.1	0.2	0.2				
	CYDA	Cynodon dactylon	50	0.1	0.2	0.2				
	ERSE3	Eremocarpus setigerus	50	0.1	0.2	0.2				
	ERCI6	Erodium cicutarium	50	0.1	0.2	0.2				
	HECU3	Heliotropium curassavicum	50	0.1	0.2	0.2				

## Ceanothus cuneatus Alliance (no association defined) Wedgeleaf Ceanothus Alliance

#### LOCAL VEGETATION DESCRIPTION

In two stands of *Ceanothus cuneatus* Shrubland Alliance, the shrub layer is intermittent to continuous (62-80%, mean 71%), where *Ceanothus cuneatus* dominates. Shrubs occur in two different strata, with low shrubs at 0.5-1m tall and tall shrubs at 2-5m tall. The herbaceous layer is open (10-20%, mean 15%) at 0-0.5m tall. Trees occur as emergents (0.2-0.4%, mean 0.3%) at 5-15m tall. Total vegetation cover is 75-85%, mean 80%.

While the dominant shrub is *Ceanothus cuneatus* in the overstory, other shrubs such as *Juniperus californica*, *Quercus john-tuckeri* and *Q. wislizeni* also occur at low cover. Emergent trees, particularly *Pinus sabiniana* and *Quercus douglasii*, may occur at trace cover. A variety of herbs occur in the understory, including *Bromus hordeaceus*, *B. madritensis*, *Marah fabaceus*, and *Poa secunda*.

#### LOCAL ENVIRONMENTAL DESCRIPTION

Elevation: mid, range 3875-3884ft, mean 3880ft

Aspect: NE, SE

Slope: 20-22 degrees, mean 22 degrees Topography: flat; middle to upper slopes

Small Rock Cover: 16% Large Rock Cover: 0% Litter Cover: 75% Bare Ground: 5%

Parent Material: sedimentary Soil Texture: medium loam

This alliance was sampled in the Ne Hi Canyon watershed within the Eastern Non-Serpentine portion of the study area.

### Samples used to describe alliance: (n=2)

CCBLM514, CCBLM567

Rank: G5S5 (Alliance)

#### **GLOBAL DISTRIBUTION**

North Coast, montane Central Coast Ranges, Klamath Ranges, Cascade Ranges, Sierra Nevada, outer montane Transverse Ranges, Peninsular Ranges, OR, Baja CA

#### **REFERENCES CITED**

Klein and Evens 2005, NatureServe 2005, Borchert 2004, Sawyer and Keeler-Wolf 1995, Holland 1986

### Ceanothus cuneatus Alliance (no association defined)

Stratum	Code	Species Name	Con	Avg	Min	Max
<b>Tree Overstory</b>	QUDO-t	Quercus douglasii	100	0.6	0.2	1
	PISA2-t	Pinus sabiniana	50	0.1	0.2	0.2
Tree Understory	QUWI2-m	Quercus wislizeni	100	1.6	0.2	3
	QUDO-m	Quercus douglasii	100	1.1	0.2	2
Shrub	CECU	Ceanothus cuneatus	100	65.0	55	75
	JUCA7	Juniperus californica	100	0.6	0.2	1
	ERLI6	Ericameria linearifolia	50	2.5	5	5
	QUJO3	Quercus john-tuckeri	50	2.5	5	5
	ERFAF2	Eriogonum fasciculatum var. foliolosum	50	0.5	1	1
	ERCA6	Eriodictyon californicum	50	0.1	0.2	0.2
	YUWH	Yucca whipplei	50	0.1	0.2	0.2
Herb	BRMA3	Bromus madritensis	100	6.5	5	8
	BRHO2	Bromus hordeaceus	100	3.0	1	5
	POSE	Poa secunda	100	1.1	0.2	2
	MAFA3	Marah fabaceus	100	0.6	0.2	1
	AMME	Amsinckia menziesii	50	0.5	1	1
	BRAR3	Bromus arenarius	50	0.5	1	1
	MAVU	Marrubium vulgare	50	0.5	1	1
	VUMY	Vulpia myuros	50	0.5	1	1
	BRDI3	Bromus diandrus	50	0.1	0.2	0.2
	CRYPT	Cryptantha	50	0.1	0.2	0.2
	LICI	Linanthus ciliatus	50	0.1	0.2	0.2

### Ceanothus leucodermis Alliance (no association defined)

### **Chaparral Whitethorn Alliance**

#### LOCAL VEGETATION DESCRIPTION

Stands of *Ceanothus leucodermis* Shrubland form an intermittent to continuous shrub layer (60-85%, mean 72.5%), where *Ceanothus leucodermis* dominates. Shrubs may occur in two different strata, with low shrubs at 0.5-1m tall and tall shrubs at 2-5m tall. The herbaceous layer is open (5-15%, mean 10%) at 0-1m tall. Trees may occur as emergents (1-1% cover, mean 1%) at 5-20m tall. Total vegetation cover is 65-85%, mean 75%.

In two stands sampled, *Ceanothus leucodermis* is predominant while other shrubs may occur as subdominants such as *Eriogonum fasciculatum* var. *foliolosum*, *Quercus john-tuckeri*, and *Ceanothus cuneatus*. *Quercus douglasii* occurs at trace cover in the tree layer. Non-native and native grasses and forbs occupy the herb understory (see species table).

#### LOCAL ENVIRONMENTAL DESCRIPTION

Elevation: mid, range 3474-3773ft, mean 3624ft

Aspect: SW

Slope: moderate, range 12-12 degrees, mean 12 degrees

Topography: flat or undulating; upper slopes Small Rock Cover: range 2-10%, mean 6% Large Rock Cover: range 1-15%, mean 8% Litter Cover: range 60-70%, mean 65% Bare Ground: range 15-22%, mean 18.5%

Parent Material: sedimentary

Soil Texture: moderately fine sandy clay loam to clay loam

This alliance was sampled in the Coyote Canyon and Ne Hi Canyon watersheds within the Eastern Non-Serpentine portion of the study area.

#### Samples used to describe alliance: (n=2)

CCBLM383, CCBLM410

Rank: G5S5 (Alliance)

#### **GLOBAL DISTRIBUTION**

Sierra Nevada foothills, montane Central Coast Ranges, Transverse Ranges, Peninsular Ranges, Baja CA

#### REFERENCES CITED

Klein and Evens 2005, NatureServe 2005, Sawyer and Keeler-Wolf 1995, Gordon & White 1994, Holland 1986

### Ceanothus leucodermis Alliance (no association defined)

Stratum	Code	Species Name	Con	Avg	Min	Max
<b>Tree Overstory</b>	QUDO-t	Quercus douglasii	50	0.1	0.2	0.2
Shrub	CELE2	Ceanothus leucodermis	100	60.0	45	75
	ERFAF2	Eriogonum fasciculatum var. foliolosum	100	7.6	0.2	15
	QUJO3	Quercus john-tuckeri	100	3.5	1	6
	CECU	Ceanothus cuneatus	50	5.0	10	10
	GUCA	Gutierrezia californica	50	0.5	1	1
	KEBRB	Keckiella breviflora subsp. breviflora	50	0.5	1	1
	ARCA11	Artemisia californica	50	0.1	0.2	0.2
	ARTR2	Artemisia tridentata	50	0.1	0.2	0.2
	ERCUS	Ericameria cuneata var. spathulata	50	0.1	0.2	0.2
	ERLI6	Ericameria linearifolia	50	0.1	0.2	0.2
	ERTO	Eriodictyon tomentosum	50	0.1	0.2	0.2
	LOSC2	Lotus scoparius	50	0.1	0.2	0.2
Herb	AVENA	Avena	50	2.5	5	5
	BRHO2	Bromus hordeaceus	50	0.5	1	1
	BRMA3	Bromus madritensis	50	0.5	1	1
	EREL6	Eriogonum elongatum	50	0.5	1	1
	POSE	Poa secunda	50	0.5	1	1
	BRDI3	Bromus diandrus	50	0.1	0.2	0.2

## Cercocarpus betuloides-Ceanothus cuneatus-Quercus john-tuckeri Association Birchleaf Mountain-mahogany - Wedgeleaf Ceanothus - Tucker Oak Association

#### LOCAL VEGETATION DESCRIPTION

Stands of *Cercocarpus betuloides-Ceanothus cuneatus-Quercus john-tuckeri* Shrubland form an open to continuous shrub layer (33-85%, mean 69.5%), where *Cercocarpus betuloides* co-dominates with *Ceanothus cuneatus* and *Quercus john-tuckeri*. Shrubs consistently occur in two different strata, with low shrubs at 0-2m tall and tall shrubs at 2-5m tall. The herbaceous layer is open to intermittent (1-40%, mean 13.9%) at 0-1m tall. Trees occur frequently as emergents (0-3% cover, mean 0.4%) with at hardwoods at 2-10m tall and conifers at 5-20m tall. Total vegetation cover is 43-86%, mean 75.6%.

In this association, *Cercocarpus betuloides, Ceanothus cuneatus* and *Quercus john-tuckeri* generally co-dominate though one may sometimes be higher in cover than the other two. A mixture of other shrubs also occur in this layer, including *Garrya* spp., *Adenostoma fasciculatum*, and *Rhamnus ilicifolia*. Hardwood and conifers such as *Pinus sabiniana* and *Quercus douglasii* can be found as emergents at trace cover. A variety of non-native and native grasses and forbs occur in the herb understory (see species table).

*Eriogonum umbellatum* was found in 1 of 10 stands sampled, though there are no vouchers to confirm its variety designation. *Eriogonum umbellatum* var. *bahiiforme*, a CNPS List 4 species, occurs frequently on serpentinite soils and may occur within this association.

#### LOCAL ENVIRONMENTAL DESCRIPTION

Elevation: mid, range 3078-4679ft, mean 4176ft

Aspect: all aspects (sometimes none/flat), most often SE Slope: gentle to steep, range 1-34 degrees, mean 20 degrees

Topography: most often convex, less often undulating or flat; lower to top slopes

Small Rock Cover: range 2-23%, mean 8.3% Large Rock Cover: range 0.2-20%, mean 3.8% Litter Cover: range 32-85%, mean 67.7% Bare Ground: range 5-36%, mean 14.9%

Parent Material: most often sedimentary, less often serpentine

Soil Texture: moderately coarse sandy loam, moderately fine sandy clay loam or silty clay loam

This association was sampled in Domengine Creek, Oil Canyon and Urruttia Canyon watersheds within the Eastern Non-Serpentine portion of the study area; the East Fork San Carlos Creek watershed in the Western Non-Serpentine portion of the study area; and Arroyo Leona and Larious Canyon watersheds in the Serpentine portion of the study area.

#### Samples used to describe association: (n=10)

CCBLM063, CCBLM066, CCBLM082, CCBLM122, CCBLM304, CCBLM305, CCBLM386, CCBLM406, CCBLM413, CCBLM465

Rank: G3S3?

#### **GLOBAL DISTRIBUTION**

Inner Central Coast - only known from this study area but potentially found in other areas.

#### **REFERENCES CITED**

#### Cercocarpus betuloides-Ceanothus cuneatus-Quercus john-tuckeri Association **Stratum** Code **Species Name** Con Avg Min Max Tree Overstory PISA2-t Pinus sabiniana 50 0.1 0.2 0.2 QUDO-t Quercus douglasii 10 0.0 0.2 0.2 Tree Understory QUCH2-m Quercus chrysolepis 20 0.6 0.2 6 QUWI2-m Quercus wislizeni 10 0.2 2 2 PICO3-m Pinus coulteri 10 0.0 0.2 0.2 QUDO-m Quercus douglasii 10 0.0 0.2 0.2 **Shrub CECU** Ceanothus cuneatus 100 23.0 2 45 CEBE3 Cercocarpus betuloides 100 16.3 35 8 2 QUJO3 Quercus john-tuckeri 80 16.4 50 **GARRY** Garrya 60 1.9 0.2 10 **ADFA** Adenostoma fasciculatum 50 3.4 30 1 ERCO25 Eriophyllum confertiflorum 1.4 6 50 0.2 2 **RHIL** Rhamnus ilicifolia 50 0.2 0.4 YUWH 8 Yucca whipplei 30 1.4 2 ARGL4 2 7 Arctostaphylos glauca 30 1.1 7 ERLI6 Ericameria linearifolia 30 0.9 0.2 ARTR2 Artemisia tridentata 30 0.6 0.2 5 JUCA7 3 Juniperus californica 30 0.3 0.2 FRCA6 Fremontodendron 0.3 0.2 2 30 californicum QUBE5 Quercus berberidifolia 3.1 20 1 30 Eriogonum fasciculatum var. 1.7 7 10 ERFAF2 20 foliolosum CELE2 Ceanothus leucodermis 20 1 0.1 0.2 SYMO Symphoricarpos mollis 20 0.0 0.2 0.2 LOSUD Lonicera subspicata var. 10 0.2 2 2 denudata QUDU4 Quercus durata 10 0.1 1 1 0.2 **CHNAM** Chrysothamnus nauseosus 10 0.0 0.2 subsp. mohavensis ERCA6 Eriodictyon californicum 10 0.0 0.2 0.2 **ERTO** 0.2 Eriodictyon tomentosum 10 0.0 0.2 RIQU Ribes quercetorum 10 0.0 0.2 0.2 SAME5 Sambucus mexicana 10 0.0 0.2 0.2 **SYALL** Symphoricarpos albus var. 0.2 0.2 10 0.0

laevigatus

### Cercocarpus betuloides-Ceanothus cuneatus-Quercus john-tuckeri Association

•		•				
Stratum	Code	Species Name	Con	Avg	Min	Max
Herb	BRMA3	Bromus madritensis	60	3.9	1	20
	POSE	Poa secunda	40	1.7	0.2	15
	VUMY	Vulpia myuros	20	3.5	5	30
	BRDI3	Bromus diandrus	20	1.4	4	10
	VUMI	Vulpia microstachys	20	1.0	0.2	10
	BRAR3	Bromus arenarius	20	8.0	0.2	8
	MAFA3	Marah fabaceus	20	0.0	0.2	0.2
	MECA2	Melica californica	20	0.0	0.2	0.2
	BRHO2	Bromus hordeaceus	10	2.0	20	20
	AVENA	Avena	10	0.1	1	1
	CLRH	Clarkia rhomboidea	10	0.0	0.2	0.2
	CORI2	Cordylanthus rigidus	10	0.0	0.2	0.2
	ELMU3	Elymus multisetus	10	0.0	0.2	0.2
	GAAN2	Galium angustifolium	10	0.0	0.2	0.2
	LODA	Lomatium dasycarpum	10	0.0	0.2	0.2
	MEIM	Melica imperfecta	10	0.0	0.2	0.2
	NASSE	Nassella	10	0.0	0.2	0.2
	PHACE	Phacelia	10	0.0	0.2	0.2
Epiphyte	PHVI9	Phoradendron villosum	10	0.0	0.2	0.2
	SNAG	Standing snag	10	0.9	9	9
Herb	ERUM	Eriogonum umbellatum	10	0.1	1	1

### Cercocarpus betuloides-Juniperus californica/Annual-Perennial Herb Association Birchleaf Mountain-mahogany - California Juniper / Annual - Perennial Herb Association

#### LOCAL VEGETATION DESCRIPTION

Stands of *Cercocarpus betuloides-Juniperus californica*/Annual-Perennial Herb Shrubland form an intermittent to continuous shrub layer (35-80%, mean 51.8%), where *Cercocarpus betuloides* is dominant. Shrubs consistently occur in two different strata, with low shrubs at 0-2m tall and tall shrubs at 2-5m tall. The herbaceous layer is open to intermittent (4-40%, mean 28.6%) at 0-0.5m tall. Trees occur frequently as emergents (0.2-6.2% cover, mean 2.6%) with hardwoods at 5-10m tall and conifers at 5-20m tall. Total vegetation cover is 50-80%, mean 71.6%.

In this association, *Juniperus californica* is sub-dominant while *Cercocarpus betuloides* is dominant in the shrub overstory. *Ericameria linearifolia* and *Rhamnus ilicifolia* often intermix as sub-dominant shrubs. *Pinus sabiniana* and *Quercus douglasii* are often present in the tree layer at trace cover. Native and non-native grasses *Poa secunda*, *Bromus hordeaceus*, *Bromus madritensis*, and *Vulpia microstachys* often occur in the herb understory.

#### LOCAL ENVIRONMENTAL DESCRIPTION

Elevation: low to mid, range 2451-4440ft, mean 3601ft

Aspect: NE, NW

Slope: somewhat steep to steep, range 22-40 degrees, mean 26.4 degrees Topography: most often undulating, less often convex or flat; low to top slopes

Small Rock Cover: range 0-50%, mean 13.1% Large Rock Cover: range 0-45%, mean 4.7% Litter Cover: range 5.5-84%, mean 44.2% Bare Ground: range 5-66%, mean 33.7%

Parent Material: frequently sedimentary, infrequently serpentine

Soil Texture: moderately coarse to very fine sandy loam, moderately fine sandy clay loam, moderately

fine silty clay loam, fine sandy clay

This association was sampled in the Arroyo Leona, Ne Hi Canyon, Pine Canyon and Upper White Creek watersheds within the Eastern Non-Serpentine portion of the study area; Byles Canyon, Larious Canyon, Lopez Creek watersheds within the Western Non-Serpentine portion of the study area; and Duckworth Canyon watershed within the Serpentine portion of the study area.

#### Samples used to describe association: (n=11)

CCBLM026, CCBLM137, CCBLM141, CCBLM184, CCBLM226, CCBLM273, CCBLM338, CCBLM368, CCBLM424, CCBLM520, CCBLM561

Rank: G4S4?

#### **GLOBAL DISTRIBUTION**

Inner Central Coast - only known from this study area but potentially found in other areas

#### REFERENCES CITED

#### Cercocarpus betuloides-Juniperus californica/Annual-Perennial Herb Association **Stratum** Code **Species Name** Con Avg Min Max Tree Overstory PISA2-t Pinus sabiniana 82 0.9 0.2 2 QUDO-t Quercus douglasii 64 1.6 0.2 5 Tree Understory QUDO-m Quercus douglasii 18 8.0 1 8 Shrub CEBE3 Cercocarpus betuloides 100 38.5 80 15 JUCA7 Juniperus californica 91 5.2 0.2 25 ERLI6 Ericameria linearifolia 64 2.0 0.2 7 RHIL Rhamnus ilicifolia 64 0.5 0.2 4 QUJO3 Quercus john-tuckeri 55 4.3 0.2 20 ERCO25 Eriophyllum confertiflorum 55 0.5 0.2 5 5 **CECU** Ceanothus cuneatus 45 1.6 1 FRDI2 Fraxinus dipetala 27 0.6 1 5 ERFAF2 Eriogonum fasciculatum var. 27 0.2 0.2 1 foliolosum **SYALL** Symphoricarpos albus var. 27 0.1 0.2 0.2 laevigatus FRCA6 Fremontodendron 18 0.8 4 5 californicum **CHNAM** Chrysothamnus nauseosus 18 0.3 0.2 3 subsp. mohavensis SAME5 0.2 1 1 Sambucus mexicana 18 1 RIQU Ribes quercetorum 18 0.1 0.2 **GARRY** Garrya 18 0.0 0.2 0.2 **RICAC** Ribes californicum var. 18 0.0 0.2 0.2 californicum POSE Herb Poa secunda 100 2.0 0.2 8 BRHO2 Bromus hordeaceus 14.8 0.2 35 91 BRMA3 Bromus madritensis 82 2.7 0.2 12 **VUMI** Vulpia microstachys 73 3.8 0.2 25 **GAPO** Galium porrigens 45 0.2 0.2 1 **VUMY** 36 1.2 0.2 10 Vulpia myuros **BRDI3** Bromus diandrus 0.9 1 5 36 **AVENA** 5 Avena 36 8.0 0.2 MAFA3 Marah fabaceus 36 0.1 0.2 1 **MADIA** Madia 2.0 5 27 10 MECA2 Melica californica 27 0.1 0.2 0.2 LICI Linanthus ciliatus 18 0.6 2 5 Herb BRAR3 Bromus arenarius 0.2 1 18 1 SACR2 0.2 Sanicula crassicaulis 18 0.0 0.2 Cryptogam **MOSS** 18 1.8 5 15 Moss

### Cercocarpus betuloides-Eriogonum fasciculatum Alliance (no association defined) Birchleaf Mountain-mahogany - California Buckwheat Alliance

#### LOCAL VEGETATION DESCRIPTION

One stand of *Cercocarpus betuloides-Eriogonum fasciculatum* Shrubland forms an intermittent shrub layer (3535%), where *Eriogonum fasciculatum* var. *foliolosum* is co-dominant with *Cercocarpus betuloides*. Shrubs consistently occur in two different strata, with low shrubs at 0-1m tall and tall shrubs at 1-5m tall. The herbaceous layer is open (25%) at 0-0.5m tall. Trees occur sometimes as emergents (0.4%) with hardwoods at 2-5m tall and conifers at 5-10m tall. Total vegetation cover is 60%.

In the shrub overstory, *Cercocarpus betuloides* co-dominates with *Eriogonum fasciculatum. Pinus sabiniana*, *Quercus chrysolepis*, and *Quercus douglasii* may be found in the tree layer at trace cover. Non-native and native grasses may predominate in the herb understory, including *Avena* spp., *Bromus* spp., and *Poa secunda*.

#### LOCAL ENVIRONMENTAL DESCRIPTION

Elevation: mid, 4372ft Aspect: variable

Slope: steep, 40 degrees Topography: undulating Small Rock Cover: 40% Large Rock Cover: 2% Litter Cover: 38% Bare Ground: 15%

Parent Material: serpentine

Soil Texture: moderately coarse sandy loam

This alliance was sampled in the Duckworth Canyon watershed within the Serpentine portion of the study area.

#### Samples used to describe alliance: (n=1)

CCBLM032

Rank: G4S4

#### **GLOBAL DISTRIBUTION**

South Coast, inner montane Transverse Ranges, Peninsular Ranges, western Mojave Desert, western Colorado Desert

#### **REFERENCES CITED**

Klein and Evens 2005, Sawyer and Keeler-Wolf 1995, Gordon & White 1994

## Cercocarpus betuloides-Eriogonum fasciculatum Alliance (no association defined)

Stratum	Code	Species Name	Con	Avg	Min	Max
<b>Tree Overstory</b>	PISA2-t	Pinus sabiniana	100	0.2	0.2	0.2
	QUCH2-t	Quercus chrysolepis	100	0.2	0.2	0.2
Shrub	ERFAF2	Eriogonum fasciculatum var. foliolosum	100	25.0	25	25
	CEBE3	Cercocarpus betuloides	100	15.0	15	15
	CECU	Ceanothus cuneatus	100	2.0	2	2
	FRCA6	Fremontodendron californicum	100	1.0	1	1
	JUCA7	Juniperus californica	100	1.0	1	1
	ERLI6	Ericameria linearifolia	100	0.2	0.2	0.2
	YUWH	Yucca whipplei	100	0.2	0.2	0.2
Herb	AVENA	Avena	100	22.0	22	22
	BRDI3	Bromus diandrus	100	1.0	1	1
	LICI	Linanthus ciliatus	100	1.0	1	1
	POSE	Poa secunda	100	1.0	1	1
	BRHO2	Bromus hordeaceus	100	0.2	0.2	0.2
	BRMA3	Bromus madritensis	100	0.2	0.2	0.2
	CLPUQ	Clarkia purpurea subsp. quadrivulnera	100	0.2	0.2	0.2
	LENI	Lepidium nitidum	100	0.2	0.2	0.2

### Chrysothamnus nauseosus-Juniperus californica/Annual-Perennial Herb Association Rubber Rabbitbrush - California Juniper / Annual - Perennial Herb Association

#### LOCAL VEGETATION DESCRIPTION

Stands of *Chrysothamnus nauseosus-Juniperus californica*/Annual-Perennial Herb Shrubland form an open shrub layer (7-30%, mean 17.9%), where *Chrysothamnus nauseosus* is dominant. Shrubs consistently occur in two different strata, with low shrubs at 0-1m tall and tall shrubs at 1-5m tall. The herbaceous layer is intermittent to continuous (35-80%, mean 60.9%) at 0-0.5m tall. Trees occur infrequently as emergents (0-2% cover, mean 0.2%) at 10-35m tall. Total vegetation cover is 55-85%, mean 73.3%.

In this association, *Chrysothamnus nauseosus* is dominant in the shrub overstory while *Juniperus californica* is characteristically present at low cover, and *Ericameria linearifolia* often intermixes at trace cover. *Pinus sabiniana* is infrequently present as an emergent tree at sparse cover. The herb layer is moderately dense to dense and is comprised of a variety of native and non-native grass and forb species, including *Bromus hordeaceus*, *Poa secunda*, *Avena* spp., *Vulpia microstachys*, and *Navarretia prostrata*.

Acanthomintha obovata subsp. obovata, Eriogonum nudum var. indictum and Monardella antonina subsp. benitensis are CNPS list 4 species. Acanthomintha obovata subsp. obovata was found in 3 of 11 stands sampled. Eriogonum nudum var. indictum was found on 2 of 11 stands sampled. Monardella antonina subsp. benitensis was found on 1 of 11 stands sampled.

#### LOCAL ENVIRONMENTAL DESCRIPTION

Elevation: mid, range 3178-3768ft, mean 3509ft

Aspect: all aspects (sometimes none/flat)

Slope: moderate to steep, range 8-28 degrees, mean 19 degrees

Topography: most often undulating, less often concave or convex; middle to top slopes

Small Rock Cover: range 0-3%, mean 0.9% Large Rock Cover: range 0-0.2%, mean 0.1% Litter Cover: range 1.3-87%, mean 49.8% Bare Ground: range 8-91%, mean 44.3%

Parent Material: sedimentary

Soil Texture: most often moderately fine silty clay loam, infrequently moderately fine clay loam or fine

sandy clay

This association was sampled in Coyote Canyon, Domengine Creek, Ne Hi Canyon, Twentyfive Canyon and Urruttia Canyon watersheds within the Eastern Non-Serpentine portion of the study area and Hernandez Reservoir within the Western Non-Serpentine portion of the study area.

#### Samples used to describe association: (n=11)

CCBLM357, CCBLM388, CCBLM399, CCBLM402, CCBLM403, CCBLM423, CCBLM427, CCBLM454, CCBLM464, CCBLM529, CCBLM530

Rank: G4S4

#### **GLOBAL DISTRIBUTION**

Inner Central Coast - only known from this study area but potentially found in other areas

#### **REFERENCES CITED**

## Chrysothamnus nauseosus-Juniperus californica/Annual-Perennial Herb Association

Stratum	Code	Species Name	Con	Avg	Min	Max	
Shrub	CHNAM	Chrysothamnus nauseosus subsp. mohavensis	100	16.2	6	27	
	JUCA7	Juniperus californica	100	1.6	0.2	5	
	ERLI6	Ericameria linearifolia	55	0.2	0.2	1	
	ERCO25	Eriophyllum confertiflorum	27	0.1	0.2	0.2	
	GUCA	Gutierrezia californica	18	0.0	0.2	0.2	
Herb	BRHO2	Bromus hordeaceus	100	15.9	2	35	
	POSE	Poa secunda	100	8.0	0.2	4	
	AVENA	Avena	91	27.2	3	52	
	VUMI	Vulpia microstachys	91	9.5	0.2	30	
	NAPR2	Navarretia prostrata	82	0.6	0.2	3	
	BRAR3	Bromus arenarius	73	2.0	0.2	15	
	AMME	Amsinckia menziesii	64	0.3	0.2	2	
	BRMA3	Bromus madritensis	55	1.2	0.2	5	
	BLCR	Bloomeria crocea	55	0.2	0.2	1	
	BRDI3	Bromus diandrus	55	0.2	0.2	1	
	ERCI6	Erodium cicutarium	45	0.6	0.2	5	
	VUMY	Vulpia myuros	36	0.7	0.2	5	
	MICAC2	Micropus californicus var. californicus	36	0.6	0.2	3	
	PLER3	Plantago erecta	36	0.2	0.2	2	
	CLPUQ	Clarkia purpurea subsp. quadrivulnera	36	0.1	0.2	0.2	
	ACOB	Acanthomintha obovata	27	0.1	0.2	1	
	ACMO2	Achyrachaena mollis	27	0.1	0.2	1	
	LODA	Lomatium dasycarpum	27	0.1	0.2	0.2	
	BRTE	Bromus tectorum	18	1.4	0.2	15	
	ERNUI	Eriogonum nudum var. indictum	18	0.2	0.2	2	
	ALPE	Allium peninsulare	18	0.0	0.2	0.2	
	CASUS2	Calystegia subacaulis subsp. subacaulis	18	0.0	0.2	0.2	
	LASE	Lactuca serriola	18	0.0	0.2	0.2	
	NAPU4	Nassella pulchra	18	0.0	0.2	0.2	
	TRWI3	Trifolium willdenowii	18	0.0	0.2	0.2	

## Ephedra californica/Annual-Perennial Herb Association California Ephedra / Annual - Perennial Herb Association

#### LOCAL VEGETATION DESCRIPTION

Stands of *Ephedra californica*/Annual-Perennial Herb Shrubland form an open shrub layer (7-7%, mean 7%), where *Ephedra californica* dominates. Shrubs may occur in two different strata, with low shrubs at 0.5-1m tall and tall shrubs at 1-2m tall. The herbaceous layer is continuous (70-75%, mean 72.5%) at 0-0.5m tall. Total vegetation cover is 75-80%, mean 77.5%.

In this association, *Ephedra californica* is dominant in open shrub stands, and other xeromorphic shrubs such as *Gutierrezia californica*, *Atriplex spinifera*, and *Eriogonum fasciculatum* var. *polifolium* may intermix at trace cover in the overstory. The understory is dense and comprised of a variety of native and non-native grasses and forbs, where grasses such as *Bromus diandrus* may occur at high cover.

#### LOCAL ENVIRONMENTAL DESCRIPTION

Elevation: low, range 1277-1320ft, mean 1299ft

Aspect: NW

Slope: steep, range 30-36 degrees, mean 33 degrees

Topography: undulating; low to upper slopes Small Rock Cover: range 0.2-2%, mean 1.1% Large Rock Cover: range 0.2-0.2%, mean 0.2% Litter Cover: range 63-82%, mean 72.5% Bare Ground: range 15-32%, mean 23.5%

Parent Material: sedimentary

Soil Texture: coarse loamy sand, moderately fine sandy clay loam

This association was sampled in the Monocline Ridge watershed within the Monocline Ridge portion of the study area.

#### Samples used to describe association: (n=2)

CCBLM482, CCBLM486

Rank: G3S3?

#### **GLOBAL DISTRIBUTION**

Inner Central Coast - only known from this study area but potentially found in other areas

#### **REFERENCES CITED**

### Ephedra californica/Annual-Perennial Herb Association

Stratum	Code	Species Name	Con	Avg	Min	Max	
Shrub	EPCA2	Ephedra californica	100	7.0	7	7	
	ATSP	Atriplex spinifera	100	0.2	0.2	0.2	
	GUCA	Gutierrezia californica	100	0.2	0.2	0.2	
	ERFAP	Eriogonum fasciculatum var. polifolium	50	0.1	0.2	0.2	
Herb	BRDI3	Bromus diandrus	100	70.0	70	70	
	BRHO2	Bromus hordeaceus	100	3.0	1	5	
	AMME	Amsinckia menziesii	100	0.6	0.2	1	
	CLUN	Clarkia unguiculata	100	0.2	0.2	0.2	
	ERIOG	Eriogonum	100	0.2	0.2	0.2	
	MAFA3	Marah fabaceus	100	0.2	0.2	0.2	
	POSE	Poa secunda	100	0.2	0.2	0.2	
	SATR12	Salsola tragus	100	0.2	0.2	0.2	
	TRWI3	Trifolium willdenowii	100	0.2	0.2	0.2	
	BRMA3	Bromus madritensis	50	1.0	2	2	
	LOSC6	Loeseliastrum schottii	50	0.5	1	1	
	CAEXE	Castilleja exserta subsp. exs	erta	50	0.1	0.2	0.2
	CEME2	Centaurea melitensis	50	0.1	0.2	0.2	
	ERSE3	Eremocarpus setigerus	50	0.1	0.2	0.2	
	MENTZ	Mentzelia	50	0.1	0.2	0.2	
	PHCIH2	Phacelia cicutaria var. hispida	a 50	0.1	0.2	0.2	

## Ephedra californica-Gutierrezia californica/Eriastrum pluriflorum Association California Ephedra - California Matchweed / Many-flowered Eriastrum Association

#### LOCAL VEGETATION DESCRIPTION

Stands of *Ephedra californica-Gutierrezia californica/Eriastrum pluriflorum* Shrubland form an open to intermittent shrub layer (10-35%, mean 22.2%), where *Ephedra californica* and *Gutierrezia californica* co-dominate. Shrubs consistently occur in two different strata, with low shrubs at 0-1m tall and tall shrubs at 0.5-2m tall. The herbaceous layer is open to intermittent (5-42%, mean 22.3%) at 0-0.5m tall. Total vegetation cover is 17-75%, mean 43.3%.

In this association, shrubs such as *Eriogonum fasciculatum* var. *polifolium* and *Eastwoodia elegans* characteristically intermix in the overstory while *Ephedra californica* and *Gutierrezia californica* are most abundant and co-dominant. The herb understory is comprised of a variety of native and nonnative grasses and forbs. *Bromus madritensis* and *Eriastrum pluriflorum* are including characteristically present while *Erodium cicutarium*, *Chorizanthe membranacea*, and *Phacelia cicutaria* var. *hispida* are often present.

#### LOCAL ENVIRONMENTAL DESCRIPTION

Elevation: low, range 1103-1800ft, mean 1539ft

Aspect: variable (NW, NE, SW)

Slope: gentle to steep, range 0-40 degrees, mean 18.2 degrees

Topography: convex or undulating; low to top slopes Small Rock Cover: range 3-36%, mean 15.4% Large Rock Cover: range 0-11%, mean 4.5%

Litter Cover: range 0-14%, mean 4.2% Bare Ground: range 55-85%, mean 71.7% Parent Material: sedimentary, sandstone

Soil Texture: most often coarse loamy sand, less often medium sand or moderately fine sandy clay

loam

This association was sampled in the Monocline Ridge watershed within the Monocline Ridge portion of the study area.

### Samples used to describe association: (n=6)

CCBLM472, CCBLM477, CCBLM478, CCBLM480, CCBLM485, CCBLM500

Rank: G2S2?

#### **GLOBAL DISTRIBUTION**

Inner Central Coast - only known from this study area but potentially found in other areas

#### REFERENCES CITED

Ephedra californica-Gutierrezia californica/Eriastrum pluriflorum Association

Stratum	Code	Species Name		Avg		 Max
Shrub	GUCA	Gutierrezia californica	100	10.0	1	20
	EPCA2	Ephedra californica	100	9.3	2	15
	ERFAP	Eriogonum fasciculatum var. polifolium		1.1	0.2	5
	EAEL	Eastwoodia elegans	83	0.3	0.2	1
	ERIOP2	Eriophyllum	33	0.1	0.2	0.2
	ATSP	Atriplex spinifera	17	1.2	7	7
Herb	BRMA3	Bromus madritensis	100	10.5	2	30
	ERPL2	Eriastrum pluriflorum	100	6.9	0.2	38
	ERCI6	Erodium cicutarium	67	5.3	1	19
	CHME2	Chorizanthe membranacea	67	0.6	0.2	3
	PHCIH2	Phacelia cicutaria var. hispid	a 67	0.1	0.2	0.2
	BRDI3	Bromus diandrus	50	0.7	0.2	2
	POAN	Poa annua	50	0.4	0.2	1
	ACHY	Achnatherum hymenoides	50	0.1	0.2	0.2
	AMME	Amsinckia menziesii	50	0.1	0.2	0.2
	VUMY	Vulpia myuros	50	0.1	0.2	0.2
	CHPE4	Chorizanthe perfoliata	33	0.1	0.2	0.2
	OEDEC2	Oenothera deltoides subsp. cognata	33	0.1	0.2	0.2
	POSE	Poa secunda	33	0.1	0.2	0.2
	SACO6	Salvia columbariae	33	0.1	0.2	0.2
	URLI5	Uropappus lindleyi	33	0.1	0.2	0.2
	VUMI	Vulpia microstachys	33	0.1	0.2	0.2
	BRHO2	Bromus hordeaceus	17	0.0	0.2	0.2
	CLUN	Clarkia unguiculata	17	0.0	0.2	0.2
	ERCO17	Eriogonum covilleanum	17	0.0	0.2	0.2
	LEGLG	Lessingia glandulifera var. glandulifera	17	0.0	0.2	0.2
	MAFA3	Marah fabaceus	17	0.0	0.2	0.2
	MICAC2	Micropus californicus var. californicus	17	0.0	0.2	0.2
	PHLOX	Phlox	17	0.0	0.2	0.2
	RUHY	Rumex hymenosepalus	17	0.0	0.2	0.2
Cryptogam	LICHEN	Lichen	33	0.2	0.2	1
	MOSS	Moss	17	0.0	0.2	0.2

## Eriogonum fasciculatum var. foliolosum/Annual Herb Association California Buckwheat / Annual Herb Association

#### LOCAL VEGETATION DESCRIPTION

Stands of *Eriogonum fasciculatum* var. *foliolosum* /Annual Herb Shrubland form an open to intermittent shrub layer (25-60%, mean 41.9%), where *Eriogonum fasciculatum* var. *foliolosum* dominates. Shrubs frequently occur in two different strata, with low shrubs at 0-1m tall and tall shrubs at 0.5-6m tall. The herbaceous layer is open to intermittent (5-57%, mean 23.2%) at 0-1m tall. Trees occur sometimes as emergents (0-1.2% cover, mean 0.2%) with hardwoods at 5-10m tall and conifers at 10-20m tall. Total vegetation cover is 30-80%, mean 58.5%.

In this association, *Eriogonum fasciculatum* var. *foliolosum* is dominant though other shrubs may occur in low cover including *Ericameria linearifolia*, *Artemisia californica*, *Ceanothus cuneatus*, and *Juniperus californica*. *Pinus sabiniana* and *Quercus douglasii* can be found in the tree layer at trace cover. A variety of forbs and grasses occupy the herb layer, the most abundant species being nonnative annual grasses (e.g., *Avena* spp., *Bromus madritensis*, and *Bromus hordeaceus*).

Acanthomintha lanceolata, a CNPS list 4 species, was found on 1 of 13 stands sampled. Calystegia collina subsp. venusta, a CNPS list 4 species was found on 2 of 13 stands sampled.

#### LOCAL ENVIRONMENTAL DESCRIPTION

Elevation: low to mid, range 2533-4832ft, mean 3500ft Aspect: most often SW, less often SE or none/flat

Slope: gentle to steep, range 1-35 degrees, mean 24.9 degrees

Topography: most often undulating, less often convex or flat; lower to upper slopes

Small Rock Cover: range 0.2-86%, mean 24.7% Large Rock Cover: range 0-11.5%, mean 2.9% Litter Cover: range 0.2-85%, mean 30.9% Bare Ground: range 0.2-78%, mean 37.1%

Parent Material: frequently sedimentary, infrequently serpentine

Soil Texture: most often moderately fine clay loam, less often coarse loamy sand, moderately coarse to very fine sandy loam, moderately fine silty clay loam, fine silty clay

This association was sampled in the Byles Canyon, Hernandez Reservoir and Duckworth Canyon watersheds in the Western Non-Serpentine portion of the study area; Coyote Canyon and Ne Hi Canyon watersheds within the Eastern Non-Serpentine portion of the study area; and Duckworth Canyon watershed within the Serpentine portion of the study area.

#### Samples used to describe association: (n=13)

CCBLM031, CCBLM038, CCBLM131, CCBLM244, CCBLM324, CCBLM329, CCBLM349, CCBLM365, CCBLM378, CCBLM382, CCBLM384, CCBLM389, CCBLM438

Rank: G4S4

#### **GLOBAL DISTRIBUTION**

South Coast and Peninsular Ranges

#### **REFERENCES CITED**

Klein and Evens 2005

## Eriogonum fasciculatum var. foliolosum/Annual Herb Association

Stratum	Code	Species Name	Con	Avg	Min	Max
<b>Tree Overstory</b>	PISA2-t	Pinus sabiniana	38	0.1	0.2	0.2
Shrub	ERFAF2	Eriogonum fasciculatum var. foliolosum	100	38.6	20	60
	ERLI6	Ericameria linearifolia	62	1.5	0.2	10
	JUCA7	Juniperus californica	62	0.2	0.2	1
	YUWH	Yucca whipplei	46	0.5	0.2	2
	CECU	Ceanothus cuneatus	38	0.5	0.2	2
	RHIL	Rhamnus ilicifolia	31	0.3	0.2	2
	CEBE3	Cercocarpus betuloides	31	0.2	0.2	1
	QUJO3	Quercus john-tuckeri	31	0.1	0.2	1
	ARCA11	Artemisia californica	23	0.2	0.2	1
	ERCO25	Eriophyllum confertiflorum	23	0.1	0.2	1
	ERCA6	Eriodictyon californicum	15	0.2	0.2	2
	CHNAM	Chrysothamnus nauseosus subsp. mohavensis	15	0.1	0.2	1
Herb	AVENA	Avena	92	8.3	0.2	27
	BRMA3	Bromus madritensis	92	2.9	0.2	15
	BRHO2	Bromus hordeaceus	85	9.6	0.2	30
	MECA2	Melica californica	54	0.1	0.2	0.2
	ERCI6	Erodium cicutarium	38	1.1	0.2	10
	POSE	Poa secunda	38	0.1	0.2	1
	SACO6	Salvia columbariae	31	0.4	0.2	4
	BRDI3	Bromus diandrus	23	0.5	1	5
	MICAC2	Micropus californicus var. californicus	15	8.0	5	5
	BRTE	Bromus tectorum	15	0.4	0.2	5
	CACOV	Calystegia collina subsp. venusta	15	0.2	0.2	2
	CLUN	Clarkia unguiculata	15	0.0	0.2	0.2
	DEPA2	Delphinium parryi	15	0.0	0.2	0.2
	ELMU3	Elymus multisetus	15	0.0	0.2	0.2
	GAAN	Galium andrewsii	15	0.0	0.2	0.2
	NAPU4	Nassella pulchra	15	0.0	0.2	0.2
	CLUN DEPA2 ELMU3 GAAN	Bromus tectorum Calystegia collina subsp. venusta Clarkia unguiculata Delphinium parryi Elymus multisetus Galium andrewsii	15 15 15 15 15	0.2 0.0 0.0 0.0 0.0	0.2 0.2 0.2 0.2 0.2	2 0.2 0.2 0.2 0.2

## Eriogonum fasciculatum var. foliolosum-Juniperus californica/Annual-Perennial Herb Association

California Buckwheat - California Juniper / Annual - Perennial Herb Association

#### LOCAL VEGETATION DESCRIPTION

Stands of *Eriogonum fasciculatum* var. *foliolosum-Juniperus californica*/Annual-Perennial Herb Shrubland form an open to intermittent shrub layer (18-55%, mean 38.5%), where *Eriogonum fasciculatum* var. *foliolosum* is dominant and *Juniperus californica* is sub-dominant. Shrubs frequently occur in two different strata, with low shrubs at 0-1m tall and tall shrubs at 1-5m tall. The herbaceous layer is open to intermittent (8-65%, mean 27.6%) at 0-0.5m tall. Trees occur often as emergents (0-6% cover, mean 1.2%) with hardwoods at 5-10m tall and conifers at 5-20m tall. Total vegetation cover is 40-90%, mean 58.8%.

In this association, *Eriogonum fasciculatum* var. *foliolosum* is usually dominant in the shrub layer, though *Juniperus californica* is characteristically present as a sub-dominant to co-dominant. A variety of other species intermix at low cover, where *Eriophyllum confertiflorum*, *Ericameria linearifolia*, and *Quercus john-tuckeri* are often present. *Pinus sabiniana* and *Quercus douglasii* can be found in the tree layer at trace cover. In the herb understory, non-natives species *Avena* spp., *Bromus madritensis*, *Erodium cicutarium*, and *Bromus hordeaceus* and native species *Poa secunda* are characteristically present.

Acanthomintha lanceolata and Monardella antonina subsp. benitensis are CNPS list 4 species. Acanthomintha lanceolata was found on 3 of 17 stands sampled, and Monardella antonina subsp. benitensis was found on 1 of 17 stands sampled.

#### LOCAL ENVIRONMENTAL DESCRIPTION

Elevation: low to mid, range 2081-4803ft, mean 3358ft

Aspect: most often SE or SW, less often NW

Slope: steep, range 23-45 degrees, mean 31.6 degrees

Topography: most often undulating, less often flat; bottom to top slopes

Small Rock Cover: range 0.3-60%, mean 14.6% Large Rock Cover: range 0-7%, mean 1.1% Litter Cover: range 0.2-63%, mean 23.6% Bare Ground: range 25-92%, mean 55.8%

Parent Material: frequently sedimentary, rarely serpentine

Soil Texture: most often moderately fine sandy clay loam, less often medium to very fine sandy loam, medium silt loam, moderately fine silty clay loam, moderately fine clay loam, fine silty clay

This association was sampled in Byles Canyon, Hernandez Reservoir and Larious Canyon watersheds within the Western Non-Serpentine portion of the study area; Ne Hi Canyon watershed within the Eastern Non-Serpentine portion of the study area; and Duckworth Canyon watershed within the Serpentine portion of the study area.

### Samples used to describe association: (n=17)

CCBLM040, CCBLM326, CCBLM331, CCBLM332, CCBLM335, CCBLM342, CCBLM369, CCBLM372, CCBLM375, CCBLM396, CCBLM401, CCBLM432, CCBLM442, CCBLM456, CCBLM461, CCBLM468, CCBLM527

Rank: G3S3

#### **GLOBAL DISTRIBUTION**

Inner South Coast, Transverse Ranges, Peninsular Ranges, bordering the Mojave and Colorado Deserts

### **REFERENCES CITED**

Holland 1986

## Eriogonum fasciculatum var. foliolosum-Juniperus californica/Annual-Perennial Herb Association

Stratum	Code	Species Name	Con	Avg	Min	Max
Tree Overstory	PISA2-t	Pinus sabiniana	65	1.0	0.2	6
	QUDO-t	Quercus douglasii	24	0.2	0.2	2
Tree Understory	QUDO-m	Quercus douglasii	12	0.1	0.2	1
	PISA2-m	Pinus sabiniana	12	0.0	0.2	0.2
Shrub	JUCA7	Juniperus californica	100	8.6	1	25
	ERFAF2	Eriogonum fasciculatum var. foliolosum	94	27.5	10	45
	ERLI6	Ericameria linearifolia	65	1.0	0.2	8
	ERCO25	Eriophyllum confertiflorum	59	0.9	0.2	8
	QUJO3	Quercus john-tuckeri	53	8.0	0.2	5
	ARCA11	Artemisia californica	35	0.7	0.2	5
	EPCA2	Ephedra californica	35	0.7	0.2	8
	GUCA	Gutierrezia californica	35	0.2	0.2	1
	YUWH	Yucca whipplei	29	0.2	0.2	2
	ADFA	Adenostoma fasciculatum	24	0.2	0.2	3
	CECU	Ceanothus cuneatus	24	0.2	0.2	3
	CEBE3	Cercocarpus betuloides	24	0.2	0.2	1
	RHIL	Rhamnus ilicifolia	18	0.0	0.2	0.2
	ARGL4	Arctostaphylos glauca	12	0.1	0.2	2
	CHNAM	Chrysothamnus nauseosus subsp. mohavensis	12	0.1	0.2	2
	LUAL4	Lupinus albifrons	12	0.0	0.2	0.2
Herb	AVENA	Avena	94	7.7	0.2	30
	BRMA3	Bromus madritensis	94	5.7	0.2	25
	POSE	Poa secunda	94	1.3	0.2	10
	BRHO2	Bromus hordeaceus	71	10.6	2	65
	ERCI6	Erodium cicutarium	71	1.9	0.2	8
	MECA2	Melica californica	47	0.2	0.2	1
	MICAC2	Micropus californicus var. californicus	41	0.1	0.2	0.2
	SACO6	Salvia columbariae	41	0.1	0.2	0.2
	VUMI	Vulpia microstachys	35	2.2	0.2	30
	VUMY	Vulpia myuros	24	0.6	1	6
	GAAN2	Galium angustifolium	24	0.0	0.2	0.2
	BRTE	Bromus tectorum	18	0.5	1	5

# Eriogonum fasciculatum var. foliolosum-Juniperus californica/Annual-Perennial Herb Association

Stratum	Code	Species Name	Con	Avg	Min	Max
Herb	PLER3	Plantago erecta	18	0.1	0.2	2
	ACLA2	Acanthomintha lanceolata	18	0.0	0.2	0.2
	CAAPD	Castilleja applegatei subsp. disticha	18	0.0	0.2	0.2
	CORI2	Cordylanthus rigidus	18	0.0	0.2	0.2
	LOMI	Lotus micranthus	18	0.0	0.2	0.2
	BRDI3	Bromus diandrus	12	0.5	3	5
	ELMU3	Elymus multisetus	12	0.1	0.2	1
	AMME	Amsinckia menziesii	12	0.0	0.2	0.2
	HESPE10	Hesperevax	12	0.0	0.2	0.2
	LOTUS	Lotus (argophyllus)	12	0.0	0.2	0.2
	LOHU2	Lotus humistratus	12	0.0	0.2	0.2
	NALE2	Nassella lepida	12	0.0	0.2	0.2
	NAPU4	Nassella pulchra	12	0.0	0.2	0.2
Cryptogam	MOSS	Moss	12	0.5	4	5
Epiphyte	PHJU	Phoradendron juniperinum	12	0.1	0.2	1

## Eriogonum fasciculatum-Yucca whipplei/Annual-Perennial Herb Association California Buckwheat - Chaparral Yucca / Annual - Perennial Herb Association

#### LOCAL VEGETATION DESCRIPTION

Stands of *Eriogonum fasciculatum - Yucca whipplei/Annual-*Perennial Herb Shrubland form an open to continuous shrub layer (30-75%, mean 51.5%), where *Eriogonum fasciculatum* var. *foliolosum* is dominant and *Yucca whipplei* is sub-dominant to co-dominant. Shrubs consistently occur in two different strata, with low shrubs at 0-2m tall and tall shrubs at 0.5-5m tall. The herbaceous layer is open to intermittent (4-45%, mean 16.8%) at 0-0.5m tall. Trees occur occasionally as emergents (0-8% cover, mean 1.1%) with hardwoods at 5-10m tall and conifers at 5-20m tall. Total vegetation cover is 39-83%, mean 63.5%.

In this association, *Eriogonum fasciculatum* and *Yucca whipplei* are usually the most abundant species in the shrub overstory, while *Juniperus californica* is characteristically present and can sometimes be similar in cover to *Yucca whipplei*. A variety of chaparral and drought deciduous species also occur in this layer at low cover, including *Ericameria linearifolia*. *Pinus sabiniana* and *Quercus douglasii* are sometimes present in the tree layer at sparse cover. Grasses are most abundant and frequent in the herb understory, including non-natives *Avena* spp., *Bromus madritensis*, and *Bromus hordeaceus*, and native *Poa secunda*.

Acanthomintha lanceolata was found in 1 of 28 stands sampled. Calystegia collina subsp. venusta and Monardella antonina subsp. benitensis was found in 2 of 28 stands. Both are CNPS list 4 species.

#### LOCAL ENVIRONMENTAL DESCRIPTION

Elevation: low to mid, range 2705-4306ft, mean 3559ft Aspect: most often SW, less often SE, NE or variable

Slope: somewhat steep to steep, range 15-40 degrees, mean 28.3 degrees

Topography: most often undulating, less often convex, flat or concave; lower to upper slopes

Small Rock Cover: range 1-75%, mean 17% Large Rock Cover: range 0-16%, mean 2.6% Litter Cover: range 2.8-72%, mean 33.3% Bare Ground: range 8-84%, mean 42.4%

Parent Material: frequently sedimentary, rarely serpentine

Soil Texture: most often moderately coarse sandy loam, moderately fine clay loam, or moderately fine sandy clay loam; less often medium loam to moderately fine silty clay loam, or fine silty clay

This association was sampled in the Arroyo Leona, Coyote Canyon, Domengine Creek, Duckworth Canyon, Ne Hi Canyon, Pine Canyon, Upper White Creek and Urruttia Canyon watersheds in the Eastern Non-Serpentine portion of the study area; Byles Canyon and Duckworth Canyon watersheds within the Western Non-Serpentine portion of the study area; Duckworth Canyon watershed in the Serpentine portion of the study area.

#### Samples used to describe association: (n=28)

CCBLM033, CCBLM035, CCBLM138, CCBLM177, CCBLM216, CCBLM222, CCBLM231, CCBLM232, CCBLM235, CCBLM390, CCBLM392, CCBLM395, CCBLM418, CCBLM421, CCBLM433, CCBLM443, CCBLM447, CCBLM450, CCBLM452, CCBLM462, CCBLM470, CCBLM471, CCBLM517, CCBLM521, CCBLM532, CCBLM534, CCBLM538, CCBLM564

Rank: G4S4?

#### **GLOBAL DISTRIBUTION**

Inner Central Coast - only known from this study area but potentially found in other areas

#### **REFERENCES CITED**

Stratum	Code	Species Name	Con	Avg	Min	Max
Tree Overstory	PISA2-t	Pinus sabiniana	43	0.5	0.2	4
,	QUDO-t	Quercus douglasii	18	0.1	0.2	2
Shrub	YUWH	Yucca whipplei	100	14.2	5	30
	ERFAF2	Eriogonum fasciculatum var. foliolosum		29.4	18	50
	ERLI6	Ericameria linearifolia	86	3.1	0.2	15
	JUCA7	Juniperus californica	82	3.5	0.2	15
	ERCO25	Eriophyllum confertiflorum	54	0.4	0.2	3
	GUCA	Gutierrezia californica	39	0.6	0.2	5
	CECU	Ceanothus cuneatus	29	0.2	0.2	1
	CEBE3	Cercocarpus betuloides	25	0.2	0.2	3
	RHIL	Rhamnus ilicifolia	21	0.1	0.2	1
	EPCA2	Ephedra californica	18	0.3	0.2	3
	ERCA6	Eriodictyon californicum	18	0.1	0.2	2
	QUJO3	Quercus john-tuckeri	18	0.1	0.2	1
	ERFAP	Eriogonum fasciculatum var. polifolium	14	2.8	5	26
	ARCA11	Artemisia californica	11	0.2	0.2	4
	CHNAM	Chrysothamnus nauseosus subsp. mohavensis	11	0.0	0.2	0.2
	LUAL4	Lupinus albifrons	11	0.0	0.2	0.2
Herb	AVENA	Avena	89	6.8	0.2	20
	BRMA3	Bromus madritensis	86	2.5	0.2	10
	BRHO2	Bromus hordeaceus	57	5.1	0.2	20
	POSE	Poa secunda	57	0.6	0.2	4
	ERCI6	Erodium cicutarium	36	0.4	0.2	5
	GAAN2	Galium angustifolium	32	0.1	0.2	1
	CAAPD	Castilleja applegatei subsp. disticha	25	0.1	0.2	1
	MECA2	Melica californica	25	0.1	0.2	1
	NAPU4	Nassella pulchra	25	0.1	0.2	1
	ERIOG	Eriogonum	21	0.0	0.2	0.2
	SACO6	Salvia columbariae	18	0.1	0.2	2
	MICAC2	Micropus californicus var. californicus	14	0.1	0.2	2
	VUMI	Vulpia microstachys	14	0.1	0.2	2
	VUMY	Vulpia myuros	11	0.4	0.2	10
	BRAR3	Bromus arenarius	11	0.4	2	5
	CORI2	Cordylanthus rigidus	11	0.0	0.2	0.2
	PEMU	Pellaea mucronata	11	0.0	0.2	0.2
	PLER3	Plantago erecta	11	0.0	0.2	0.2

## Eriogonum fasciculatum var. polifolium/Eriastrum pluriflorum Association California Buckwheat / Many-flowered Eriastrum Association

#### LOCAL VEGETATION DESCRIPTION

Stands of *Eriogonum fasciculatum* var. *polifolium/Eriastrum pluriflorum* Shrubland form an open shrub layer (12-22%, mean 17.8%), where *Eriogonum fasciculatum* var. *polifolium* dominates. Shrubs consistently occur in two different strata, with low shrubs at 0-2m tall and tall shrubs at 1-5m tall. The herbaceous layer is open (5-15%, mean 10%) at 0-0.5m tall. Total vegetation cover is 20-32%, mean 25.5%.

In this association, narrow-leaved and microphyllous species such as *Atriplex spinifera, Ephedra californica, Eastwoodia elegans*, and *Gutierrezia californica* frequently intermix in the shrub overstory as sub-dominants. Herbs *Bromus madritensis, Erodium cicutarium, Micropus californicus*, and *Eriastrum pluriflorum* are characteristically present in the understory at low cover.

#### LOCAL ENVIRONMENTAL DESCRIPTION

Elevation: low, range 1200-1840ft, mean 1520ft Aspect: most often SE, less often variable

Slope: somewhat steep to steep, range 19-35 degrees, mean 27.3 degrees

Topography: undulating; lower to upper slope Small Rock Cover: range 10-15%, mean 12.5% Large Rock Cover: range 1-5%, mean 3% Litter Cover: range 6-15%, mean 12.5% Bare Ground: range 60-73%, mean 67%

Parent Material: sedimentary

Soil Texture: medium sand, coarse loamy sand, moderately fine sandy clay loam

This association was sampled in the Monocline Ridge watershed within the Monocline Ridge portion of the study area.

Samples used to describe association: (n=4) CCBLM483, CCBLM484, CCBLM487, CCBLM501

Rank: G2S2

### **GLOBAL DISTRIBUTION**

Central Coast, San Joaquin Valley, Central Valley, inner South Coast

#### **REFERENCES CITED**

Holland 1986

## Eriogonum fasciculatum var. polifolium/Eriastrum pluriflorum Association

St	tratum	Code	Species Name	Con	Avg	Min	Max
SI	hrub	ERFAP	Eriogonum fasciculatum var. polifolium	100	14.3	7	20
		ATSP	Atriplex spinifera	75	1.5	0.2	5
		EPCA2	Ephedra californica	75	1.5	1	3
		EAEL	Eastwoodia elegans	75	0.6	0.2	1
		GUCA	Gutierrezia californica	75	0.3	0.2	1
Н	erb	BRMA3	Bromus madritensis	100	7.0	3	10
		ERCI6	Erodium cicutarium	100	2.8	1	5
		ERPL2	Eriastrum pluriflorum	100	0.2	0.2	0.2
		MICAC2	Micropus californicus var. californicus	100	0.2	0.2	0.2
		CHPE4	Chorizanthe perfoliata	75	0.3	0.2	1
		CHME2	Chorizanthe membranacea	75	0.2	0.2	0.2
		SACO6	Salvia columbariae	75	0.2	0.2	0.2
		CAMIS	Camissonia	50	0.1	0.2	0.2
		POAN	Poa annua	50	0.1	0.2	0.2
		ERIOG	Eriogonum	25	0.1	0.2	0.2
		OEDEC2	Oenothera deltoides subsp. cognata	25	0.1	0.2	0.2
		VUMY	Vulpia myuros	25	0.1	0.2	0.2

#### Eriogonum heermannii Alliance (no association defined)

#### **Heermann's Buckwheat Alliance**

#### LOCAL VEGETATION DESCRIPTION

In one stand of *Eriogonum heermannii* Shrubland, the shrub layer is open (6%), and *Eriogonum heermannii* dominates. Shrubs occur in one stratum, at 0.5-1m tall. The herbaceous layer is open (0.2%) at 0-0.5m tall. Trees occur as emergents (0.2%) at 5-10m tall. Total vegetation cover is 6%.

In one stand of this alliance, *Eriogonum heermannii* is the dominant species, and it occurs with *Arctostaphylos glauca* in the shrub layer. *Pinus sabiniana* is present at trace cover in the tree layer. Grasses and native forbs occupy a simple herb understory (see species table).

#### LOCAL ENVIRONMENTAL DESCRIPTION

Elevation: low, 2497ft Aspect: none/flat Slope: flat, 0 degrees

Topography: undulating; bottom

Small Rock Cover: 30% Large Rock Cover: 4% Litter Cover: 1% Bare Ground: 64%

Parent Material: sandy alluvium Soil Texture: coarse sand

This alliance was sampled in the Clear Creek watershed within the Western Non-Serpentine portion of the study area.

#### Samples used to describe alliance: (n=1)

CCBLM020

Rank: G2S2?

#### **GLOBAL DISTRIBUTION**

Inner Central Coast - only known from this study area but potentially found in other areas

#### **REFERENCES CITED**

## Eriogonum heermannii Alliance

Stratum	Code	Species Name	Con	Avg	Min	Max
Tree Overstory	PISA2-t	Pinus sabiniana	100	0.2	0.2	0.2
Tree Understory	PISA2-m	Pinus sabiniana	100	0.2	0.2	0.2
Shrub	ERHE	Eriogonum heermannii	100	5.0	5	5
	ARGL4	Arctostaphylos glauca	100	0.2	0.2	0.2
Herb	AVENA	Avena	100	0.2	0.2	0.2
	BRMA3	Bromus madritensis	100	0.2	0.2	0.2
	CABOD	Camissonia boothii subsp. decorticans	100	0.2	0.2	0.2
	ELMU3	Elymus multisetus	100	0.2	0.2	0.2
	ESCA2	Eschscholzia californica	100	0.2	0.2	0.2
	MUAS	Muhlenbergia asperifolia	100	0.2	0.2	0.2

## Eriogonum wrightii-Eriophyllum confertiflorum/Monardella antonina subsp. benitensis Association

Wright's Buckwheat - Golden Yarrow / San Benito Monardella Association

#### LOCAL VEGETATION DESCRIPTION

Stands of *Eriogonum wrightii-Eriophyllum confertiflorum/Monardella antonina* subsp. *benitensis* Shrubland form an intermittent shrub layer (35-52%, mean 40.7%), where *Eriogonum wrightii* dominates or co-dominates with *Eriophyllum confertiflorum*. Shrubs consistently occur in two different strata, with low shrubs at 0-0.5m tall and tall shrubs at 0.5-1m tall. The herbaceous layer is open (4-25%, mean 16.3%) at 0-0.5m tall. Trees occur sometimes as emergents (0-0.2% cover, mean 0.1%) at 10-15m tall. Total vegetation cover is 50-58%, mean 53.3%.

In this association, dwarf to low shrubs mainly occupy the overstory with *Eriophyllum confertiflorum* sub-dominant to co-dominant with *Eriogonum wrightii*, and *Yucca whipplei* also can intermix as a co-dominant or sub-dominant. The most frequent herbs in the understory include native species *Monardella antonina* subsp. *benitensis*, *Poa secunda* and *Achillea millefolium*.

Monardella antonina subsp. benitensis and Calystegia collina subsp. venusta are CNPS list 4 species. Monardella antonina subsp. benitensis was found on 3 of 3 stands sampled. Calystegia collina subsp. venusta was found on 2 of 3 stands sampled.

#### LOCAL ENVIRONMENTAL DESCRIPTION

Elevation: mid, range 4458-4565ft, mean 4520ft

Aspect: SW

Slope: somewhat steep to steep, range 22-30 degrees, mean 25.7 degrees

Topography: convex or undulating; upper to top slopes

Small Rock Cover: range 10-15%, mean 11.7% Large Rock Cover: range 1-20%, mean 8.7% Litter Cover: range 55-65%, mean 60% Bare Ground: range 10-24%, mean 14.7% Parent Material: sedimentary or serpentine

Soil Texture: coarse loamy sand

This association was sampled in the East Fork San Carlos Creek watershed within the Serpentine and Western Non-Serpentine portions of the study area.

#### Samples used to describe association: (n=3)

CCBLM052, CCBLM064, CCBLM065

Rank: G2S2?

#### **GLOBAL DISTRIBUTION**

Inner Central Coast - only known from this study area but potentially found in other areas

#### **REFERENCES CITED**

# Eriogonum wrightii-Eriophyllum confertiflorum/Monardella antonina subsp. benitensis Association

Stratum	Code	Species Name	Con	Avg	Min	Max
Shrub	ERWR	Eriogonum wrightii	100	20.7	7	28
	ERCO25	Eriophyllum confertiflorum	100	10.0	7	15
	YUWH	Yucca whipplei	67	9.3	3	25
	CHNAM	Chrysothamnus nauseosus subsp. mohavensis	33	0.1	0.2	0.2
	LUAL4	Lupinus albifrons	33	0.1	0.2	0.2
Herb	MOANB	Monardella antonina subsp. benitensis	100	2.3	1	5
	POSE	Poa secunda	100	1.1	0.2	2
	ACMI2	Achillea millefolium	100	0.5	0.2	1
	AVENA	Avena	67	13.3	20	20
	CACOV	Calystegia collina subsp. venusta	67	1.0	1	2
	VUMY	Vulpia myuros	67	0.7	1	1
	GAAN	Galium andrewsii	67	0.4	0.2	1
	BRHO2	Bromus hordeaceus	33	0.3	1	1
	BRAR3	Bromus arenarius	33	0.1	0.2	0.2
	BRCA5	Bromus carinatus	33	0.1	0.2	0.2
	CAVE3	Calochortus venustus	33	0.1	0.2	0.2
	CIOCV	Cirsium occidentale var. venustum	33	0.1	0.2	0.2
	CLPUQ	Clarkia purpurea subsp. quadrivulnera	33	0.1	0.2	0.2
	DEPA2	Delphinium parryi	33	0.1	0.2	0.2
	GILIA	Gilia	33	0.1	0.2	0.2
	LIBI	Linanthus bicolor	33	0.1	0.2	0.2
	MEIM	Melica imperfecta	33	0.1	0.2	0.2
	PHHE2	Phacelia heterophylla	33	0.1	0.2	0.2

## Eriogonum wrightii-Juniperus californica/Annual-Perennial Herb Association Wright's Buckwheat - California Juniper / Annual - Perennial Herb Association

#### LOCAL VEGETATION DESCRIPTION

Stands of *Eriogonum wrightii-Juniperus californica*/Annual-Perennial Herb Shrubland form an open to intermittent shrub layer (18-45%, mean 30.6%), where *Eriogonum wrightii* is usually dominant. Shrubs consistently occur in two different strata, with low shrubs at 0-1m tall and tall shrubs at 1-5m tall. The herbaceous layer is open to intermittent (15-65%, mean 44%) at 0-0.5m tall. Trees occur sometimes as emergents (0-4% cover, mean 0.8%) with hardwoods at 5-10m tall and conifers at 10-15m tall. Total vegetation cover is 60-80%, mean 70.2%.

In this association, *Eriogonum wrightii* is abundant in the shrub layer, and *Juniperus californica* is subdominant to co-dominant. Other soft-leaved and sclerophyllus species are infrequently to occasionally present in this layer at trace cover (see species table). *Pinus sabiniana* and *Quercus douglasii* may be present in the tree layer at trace cover. The herb understory is characterized by non-native annual grasses such as *Avena* sp., *Bromus hordeaceus*, and *Bromus madritensis*, though native herbs are often present such as *Micropus californicus*, *Plantago erecta*, *Poa secunda* and other grasses.

#### LOCAL ENVIRONMENTAL DESCRIPTION

Elevation: mid, range 3527-4598ft, mean 4139ft

Aspect: NE, SE, SW

Slope: moderate to somewhat steep, range 10-15 degrees, mean 14 degrees

Topography: undulating, convex, concave, or flat; bottom to top slopes

Small Rock Cover: range 0.4-60%, mean 24.7% Large Rock Cover: range 0-11%, mean 3.3% Litter Cover: range 0.4-80%, mean 30.1% Bare Ground: range 15-95%, mean 39.2% Parent Material: sedimentary or serpentine

Soil Texture: moderately coarse sandy loam, moderately fine clay loam, moderately fine sandy clay

loam, fine sandy clay

This association was sampled in the Domengine Creek and Ne Hi Canyon watersheds within the Eastern Non-Serpentine portion of the study area and Duckworth Canyon watershed within the Serpentine portion of the study area.

#### Samples used to describe association: (n=5)

CCBLM039, CCBLM043, CCBLM381, CCBLM415, CCBLM546

Rank: G3S3?

#### **GLOBAL DISTRIBUTION**

Inner Central Coast - only known from this study area but potentially found in other areas

#### **REFERENCES CITED**

Eriogonum wrightii-Juniperus californica/Annual-Perennial Herb Association									
Stratum	Code	Species Name	Con	Avg	Min	Max			
Tree Overstory	DICA2_t	Pinus sahinjana	40	0.6	0.2	3			

Stratum	Code	Species Name	Con	Avg	Min	Max
<b>Tree Overstory</b>	PISA2-t	Pinus sabiniana	40	0.6	0.2	3
	QUDO-t	Quercus douglasii	20	0.2	1	1
Tree Understory	PISA2-m	Pinus sabiniana	20	0.0	0.2	0.2
Shrub	ERWR	Eriogonum wrightii	100	24.4	15	45
	JUCA7	Juniperus californica	100	4.5	0.2	20
	ERFAF2	Eriogonum fasciculatum var. foliolosum	40	1.6	3	5
	ERCO25	Eriophyllum confertiflorum	40	0.6	0.2	3
	ADFA	Adenostoma fasciculatum	40	0.1	0.2	0.2
	QUAL2	Quercus xalvordiana	20	0.2	1	1
	CECU	Ceanothus cuneatus	20	0.0	0.2	0.2
	CEBE3	Cercocarpus betuloides	20	0.0	0.2	0.2
	CHNAM	Chrysothamnus nauseosus subsp. mohavensis	20	0.0	0.2	0.2
	ERLI6	Ericameria linearifolia	20	0.0	0.2	0.2
	ERCA6	Eriodictyon californicum	20	0.0	0.2	0.2
	FRCA6	Fremontodendron californicum	20	0.0	0.2	0.2
	QUJO3	Quercus john-tuckeri	20	0.0	0.2	0.2
	RHIL	Rhamnus ilicifolia	20	0.0	0.2	0.2
	YUWH	Yucca whipplei	20	0.0	0.2	0.2
Herb	AVENA	Avena	80	16.4	2	40
	BRHO2	Bromus hordeaceus	80	10.4	2	20
	BRMA3	Bromus madritensis	80	3.3	0.2	15
	MICAC2	Micropus californicus var. californicus	60	8.0	1	2
	POSE	Poa secunda	40	2.4	2	10
	NAPU4	Nassella pulchra	40	0.6	1	2
	ELMU3	Elymus multisetus	40	0.2	0.2	1
	PLER3	Plantago erecta	40	0.2	0.2	1
	BRDI3	Bromus diandrus	40	0.1	0.2	0.2
	LIBI	Linanthus bicolor	40	0.1	0.2	0.2
	VUMY	Vulpia myuros	20	4.0	20	20
	ERCI6	Erodium cicutarium	20	3.0	15	15
	BRTE	Bromus tectorum	20	2.0	10	10
	VIPUQ	Viola purpurea subsp. quercetorum	20	0.4	2	2
	RILE2	Rigiopappus leptocladus	20	0.2	1	1
	VUMI	Vulpia microstachys	20	0.2	1	1
	ACMO2	Achyrachaena mollis	20	0.0	0.2	0.2
	AGGR	Agoseris grandiflora	20	0.0	0.2	0.2
	BRAR3	Bromus arenarius	20	0.0	0.2	0.2

# Eriogonum wrightii-Juniperus californica/Annual-Perennial Herb Association

Stratum	Code	Species Name	Con	Avg	Min	Max
Herb	CESO3	Centaurea solstitialis	20	0.0	0.2	0.2
	CLPUQ	Clarkia purpurea subsp. quadrivulnera	20	0.0	0.2	0.2
	CLUN	Clarkia unguiculata	20	0.0	0.2	0.2
	DUCY	Dudleya cymosa	20	0.0	0.2	0.2
	GAAN	Galium andrewsii	20	0.0	0.2	0.2
	LEFI11	Lessingia filaginifolia	20	0.0	0.2	0.2
	LUBI	Lupinus bicolor	20	0.0	0.2	0.2
	MECA2	Melica californica	20	0.0	0.2	0.2

## Gutierrezia californica/Annual-Perennial Herb Association California Matchweed / Annual - Perennial Herb Association

#### LOCAL VEGETATION DESCRIPTION

Stands of *Gutierrezia californica*/Annual-Perennial Herb Shrubland form an open to intermittent shrub layer (5-35%, mean 16.6%), where *Gutierrezia californica* dominates. Shrubs infrequently occur in two different strata, with low shrubs at 0-0.5m tall and tall shrubs at 0-2m tall. The herbaceous layer is open to continuous (10-85%, mean 47%) at 0-0.5m tall. Total vegetation cover is 22-85%, mean 59%.

In this association, *Atriplex spinifera* and *Eriogonum fasciculatum* var. *polifolium* occasionally intermix in the shrub layer with other narrow-leaved species (see species table). Herbs that are characteristically present in the understory include non-natives *Bromus madritensis*, *Erodium cicutarium*, *Bromus hordeaceus*, and natives *Poa secunda* and *Amsinckia menziesii*.

#### LOCAL ENVIRONMENTAL DESCRIPTION

Elevation: low, range 1466-2112ft, mean 1678ft

Aspect: NW

Slope: somewhat steep to steep, range 23-35 degrees, mean 30.4 degrees

Topography: undulating or flat; lower to upper slopes Small Rock Cover: range 0-83%, mean 39.7%

Large Rock Cover: range 0-0.2%, mean 0.1% Litter Cover: range 0.2-24%, mean 8.3% Bare Ground: range 11-86%, mean 47.3%

Parent Material: slate, sedimentary

Soil Texture: coarse loamy sand, moderately fine sandy clay loam

This association was sampled in the Lower Tumey Gulch and Monocline Ridge watersheds within the Monocline Ridge portion of the study area.

#### Samples used to describe association: (n=5)

CCBLM479, CCBLM481, CCBLM488, CCBLM493, CCBLM495

Rank: G4S4?

#### **GLOBAL DISTRIBUTION**

Inner Central Coast - only known from this study area but potentially found in other areas

#### **REFERENCES CITED**

No reference citations

## Gutierrezia californica/Annual-Perennial Herb Association

Stratum	Code	Species Name	Con	Avg	Min	Max
Shrub	GUCA	Gutierrezia californica	100	9.6	5	15
	ATSP	Atriplex spinifera	40	1.0	0.2	5
	ERFAP	Eriogonum fasciculatum var. polifolium	40	0.1	0.2	0.2
	ERLI6	Ericameria linearifolia	20	4.0	20	20
	EAEL	Eastwoodia elegans	20	0.4	2	2
	ISME5	Isocoma menziesii	20	0.0	0.2	0.2
Herb	BRMA3	Bromus madritensis	100	11.6	1	45
	POSE	Poa secunda	100	1.1	0.2	3
	ERCI6	Erodium cicutarium	80	5.0	0.2	20
	BRHO2	Bromus hordeaceus	80	1.1	0.2	5
	AMME	Amsinckia menziesii	80	0.2	0.2	0.2
	BRDI3	Bromus diandrus	60	32.0	0.2	80
	CHME2	Chorizanthe membranacea	60	1.1	0.2	5
	PHCIH2	Phacelia cicutaria var. hispida	60	0.5	0.2	2
	VUMY	Vulpia myuros	60	0.3	0.2	1
	AVENA	Avena	60	0.1	0.2	0.2
	CLUN	Clarkia unguiculata	40	0.1	0.2	0.2
	CLPE	Claytonia perfoliata	40	0.1	0.2	0.2
	STREP2	Streptanthus	40	0.1	0.2	0.2
	TRICH9	Trichostema	40	0.1	0.2	0.2
	VUMI	Vulpia microstachys	40	0.1	0.2	0.2
	ESCA2	Eschscholzia californica	20	0.6	3	3
	CABOD	Camissonia boothii subsp. decorticans	20	0.2	1	1
	APAN	Apiastrum angustifolium	20	0.0	0.2	0.2
	CESO3	Centaurea solstitialis	20	0.0	0.2	0.2
	DEHEP	Delphinium hesperium subsp pallescens	. 20	0.0	0.2	0.2
	LEGLG	Lessingia glandulifera var. glandulifera	20	0.0	0.2	0.2
	LOWR2	Lotus wrangelianus	20	0.0	0.2	0.2
	MAVU	Marrubium vulgare	20	0.0	0.2	0.2
	OEDEC2	Oenothera deltoides subsp. cognata	20	0.0	0.2	0.2
Cryptogam	MOSS	Moss	20	0.2	1	1

# Juniperus californica-Ericameria linearifolia/Annual-Perennial Herb Association California Juniper - Narrowleaf Goldenbush / Annual - Perennial Herb Association

#### LOCAL VEGETATION DESCRIPTION

Stands of *Juniperus californica-Ericameria linearifolia*/Annual-Perennial Herb Shrubland form an open to intermittent shrub layer (8-58%, mean 27.2%), where *Juniperus californica* is dominant. Shrubs frequently occur in two different strata, with low shrubs at 0-2m tall and tall shrubs at 2-5m tall. The herbaceous layer is open to continuous (12-75%, mean 42.9%) at 0-1m tall. Trees occur sometimes as emergents (0-6% cover, mean 1%) with hardwoods at 5-10m tall and conifers at 5-20m tall. Total vegetation cover is 40-85%, mean 67.2%.

In this association, *Ericameria linearifolia* is characteristically present and sub-dominant while *Juniperus californica* is dominant in the shrub layer. *Eriogonum fasciculatum* also intermixes at low cover with a variety of other, less frequent, shrub species (see species table). *Quercus douglasii* and *Pinus sabiniana* occur infrequently in the tree layer at sparse cover. Grasses frequently occur in the herb understory, including non-native species *Bromus hordeaceus* and *Bromus madritensis* and native species *Poa secunda*.

#### LOCAL ENVIRONMENTAL DESCRIPTION

Elevation: low to mid, range 2060-3668ft, mean 3069ft

Aspect: all aspects (except none/flat)

Slope: moderate to steep, range 6-36 degrees, mean 22.4 degrees

Topography: most often undulating, less often convex; most often on low to mid slopes, less often on

upper to top slopes

Small Rock Cover: range 0.2-11%, mean 1.8% Large Rock Cover: range 0-1%, mean 0.2% Litter Cover: range 0.2-88%, mean 33.2% Bare Ground: range 7-96%, mean 60.4%

Parent Material: sedimentary

Soil Texture: most often moderately fine silty clay loam, less often moderately fine clay loam,

moderately fine sandy clay loam, fine silty clay

This association was sampled in the Byles Canyon and Hernandez Reservoir watersheds within the Western Non-Serpentine portion of the study area and the Ne Hi Canyon, Pine Canyon and Urruttia Canyon watersheds within the Eastern Non-Serpentine portion of the study area.

### Samples used to describe association: (n=13)

CCBLM360, CCBLM371, CCBLM400, CCBLM422, CCBLM430, CCBLM434, CCBLM439, CCBLM449, CCBLM457, CCBLM458, CCBLM459, CCBLM508, CCBLM563

Rank: G4S4

#### **GLOBAL DISTRIBUTION**

inner South Coast, Central Coast

#### **REFERENCES CITED**

Holland 1986

Jun	Juniperus californica-Ericameria linearifolia/Annual-Perennial Herb Association									
	Stratum	Code	Species Name	Con	Avg	Min	Max			
	<b>Tree Overstory</b>	QUDO-t	Quercus douglasii	23	0.9	0.2	6			
		PISA2-t	Pinus sabiniana	23	0.1	0.2	1			
	<b>Tree Understory</b>	PISA2-m	Pinus sabiniana	23	0.1	0.2	1			
		QUDO-m	Quercus douglasii	15	0.2	0.2	2			
	Shrub	JUCA7	Juniperus californica	100	24.2	5	50			
		ERLI6	Ericameria linearifolia	85	2.7	0.2	8			
		ERFAF2	Eriogonum fasciculatum var. foliolosum	54	0.4	0.2	2			
		ERCO25	Eriophyllum confertiflorum	38	1.8	1	12			
		GUCA	Gutierrezia californica	31	0.1	0.2	1			
		EPCA2	Ephedra californica	23	1.2	0.2	15			
		YUWH	Yucca whipplei	23	0.2	0.2	2			
		CHNAM	Chrysothamnus nauseosus subsp. mohavensis	23	0.2	0.2	2			
		QUJO3	Quercus john-tuckeri	15	0.1	0.2	1			
		RHIL	Rhamnus ilicifolia	15	0.0	0.2	0.2			
		SYALL	Symphoricarpos albus var. laevigatus	15	0.0	0.2	0.2			
	Herb	BRHO2	Bromus hordeaceus	100	24.1	2	50			
		BRMA3	Bromus madritensis	92	4.2	0.2	10			
		POSE	Poa secunda	77	1.5	0.2	15			
		AVENA	Avena	62	9.8	0.2	30			
		VUMI	Vulpia microstachys	62	3.2	0.2	20			
		ERCI6	Erodium cicutarium	54	3.5	0.2	20			
		PLER3	Plantago erecta	46	1.0	0.2	7			
		VUMY	Vulpia myuros	38	1.5	0.2	10			
		MICAC2	Micropus californicus var. californicus	38	0.3	0.2	2			
		BRAR3	Bromus arenarius	38	0.1	0.2	1			
		AMME	Amsinckia menziesii	31	0.1	0.2	1			
		MAFA3	Marah fabaceus	23	0.0	0.2	0.2			
		NAPR2	Navarretia prostrata	23	0.0	0.2	0.2			
		CORI2	Cordylanthus rigidus	15	0.2	1	2			
		BLCR	Bloomeria crocea	15	0.0	0.2	0.2			
		BRDI3	Bromus diandrus	15	0.0	0.2	0.2			
	Herb	CLARK	Clarkia	15	0.0	0.2	0.2			
		CLPUQ	Clarkia purpurea subsp. quadrivulnera	15	0.0	0.2	0.2			
		LINAN2	Linanthus	15	0.0	0.2	0.2			
		MECA2	Melica californica	15	0.0	0.2	0.2			
	Cryptogam	MOSS	Moss	15	8.0	1	10			
	Epiphyte	PHJU	Phoradendron juniperinum	31	0.1	0.2	0.2			

Juniperus californica-Fraxinus dipetala-Ericameria linearifolia/Annual-Perennial Herb Association

California Juniper - Foothill Ash - Narrowleaf Goldenbush / Annual - Perennial Herb Association

#### LOCAL VEGETATION DESCRIPTION

Stands of *Juniperus californica-Fraxinus dipetala-Ericameria linearifolia*/Annual-Perennial Herb Shrubland form an intermittent to continuous shrub layer (35-75%, mean 49%), where *Juniperus californica* is dominant and *Fraxinus dipetala* and *Ericameria linearifolia* are sub-dominant to codominant. Shrubs consistently occur in two different strata, with low shrubs at 0-0.5m tall and tall shrubs at 2-5m tall. The herbaceous layer is open to intermittent (25-55%, mean 39%) at 0-0.5m tall. Trees occur frequently as emergents (0.2-8% cover, mean 3.3%) with hardwoods at 5-10m tall and conifers at 10-15m tall. Total vegetation cover is 65-80%, mean 76%.

In this association, Fraxinus dipetala and Ericameria linearifolia are sub-dominant to co-dominant with Juniperus californica in the shrub overstory. A variety of chaparral and drought deciduous species are also characteristically present as subdominants including Eriophyllum confertiflorum, Rhamnus ilicifolia, and Eriogonum fasciculatum var. foliolosum. Quercus douglasii and Pinus sabiniana can be found in the tree layer at trace cover. Non-native and native grass species such as Bromus hordeaceus, Poa secunda, Vulpia microstachys, and Bromus madritensis characteristically occur in the understory.

Monardella antonina subsp. benitensis, a CNPS list 4 species, was found on 1 of 5 stands sampled.

#### LOCAL ENVIRONMENTAL DESCRIPTION

Elevation: low to mid, range 2896-3092ft, mean 2973ft

Aspect: NE or NW

Slope: somewhat steep to steep, range 25-28 degrees, mean 25.8 degrees

Topography: flat; lower to upper slopes Small Rock Cover: range 2-2%, mean 2% Large Rock Cover: range 0.2-0.2%, mean 0.2% Litter Cover: range 67.8-78%, mean 73.2% Bare Ground: range 15-25%, mean 19.6%

Parent Material: sedimentary

Soil Texture: moderately fine sandy clay loam

This association was sampled in the Ne Hi Canyon watershed within the Eastern Non-Serpentine portion of the study area.

Samples used to describe association: (n=5)

CCBLM444, CCBLM445, CCBLM446, CCBLM448, CCBLM451

Rank: G3S3

**GLOBAL DISTRIBUTION** 

inner South Coast, Central Coast

REFERENCES CITED

Holland 1986

# *Juniperus californica-Fraxinus dipetala-Ericameria linearifolia*/Annual-Perennial Herb Association

Sociation	_		_			
Stratum	Code	Species Name	Con	Avg	Min	Max
Tree Overstory	PISA2-t	Pinus sabiniana	80	3.1	0.2	8
	QUDO-t	Quercus douglasii	40	0.1	0.2	0.2
Shrub	JUCA7	Juniperus californica	100	22.6	3	60
	FRDI2	Fraxinus dipetala	100	12.6	8	20
	ERLI6	Ericameria linearifolia	100	9.0	5	12
	ERCO25	Eriophyllum confertiflorum	100	3.6	1	8
	RHIL	Rhamnus ilicifolia	80	1.6	1	5
	ERFAF2	Eriogonum fasciculatum var. foliolosum	80	1.4	0.2	3
	ARGL4	Arctostaphylos glauca	60	0.1	0.2	0.2
	CEBE3	Cercocarpus betuloides	40	0.2	0.2	1
	SAME5	Sambucus mexicana	40	0.1	0.2	0.2
	ARCA11	Artemisia californica	20	0.0	0.2	0.2
	ERTO	Eriodictyon tomentosum	20	0.0	0.2	0.2
	QUJO3	Quercus john-tuckeri	20	0.0	0.2	0.2
Herb	BRHO2	Bromus hordeaceus	100	24.4	12	35
	POSE	Poa secunda	100	3.2	2	5
	VUMI	Vulpia microstachys	100	2.8	1	5
	BRMA3	Bromus madritensis	80	5.0	4	10
	VUMY	Vulpia myuros	60	1.6	1	5
	AVENA	Avena	40	1.0	0.2	5
	BRAR3	Bromus arenarius	40	0.2	0.2	1
	LICI	Linanthus ciliatus	40	0.1	0.2	0.2
	MECA2	Melica californica	40	0.1	0.2	0.2
	MEIM	Melica imperfecta	40	0.1	0.2	0.2
	BRDI3	Bromus diandrus	20	0.2	1	1
	MOANB	Monardella antonina subsp. benitensis	20	0.2	1	1

# Lotus scoparius Alliance (no association defined)

#### **Deer Weed Alliance**

#### LOCAL VEGETATION DESCRIPTION

In one stand of *Lotus scoparius* Shrubland the shrub layer is open (20%), where *Lotus scoparius* dominates. Shrubs occur in two different strata, with low shrubs at 0.5-1m tall and tall shrubs at 1-2m tall. The herbaceous layer is intermittent (45%) at 0-0.5m tall. Total vegetation cover is 60%.

In one stand of this alliance, the most abundant shrub species is *Lotus scoparius*, occurring with *Eriodictyon californicum* and non-native grasses *Bromus* spp. Overall, there is more shrub diversity than herb diversity (see species table).

#### LOCAL ENVIRONMENTAL DESCRIPTION

Elevation: mid, 3292ft

Aspect: SW

Slope: somewhat steep, 18 degrees Topography: concave; upper slope

Small Rock Cover: 5% Large Rock Cover: 15% Litter Cover: 38% Bare Ground: 37%

Parent Material: sedimentary

Soil Texture: medium to very fine loamy sand

This alliance was sampled in the Arroyo Leona watershed within the Eastern Non-Serpentine portion of the study area.

#### Samples used to describe alliance: (n=1)

CCBLM180

Rank: G5S5 (Alliance)

#### **GLOBAL DISTRIBUTION**

South Coast and Peninsular Ranges, Anza-Borrego Desert, Sierra Nevada foothills (personal observation)

#### **REFERENCES CITED**

Klein and Evens 2005, CDFG 1998

# Lotus scoparius Alliance

Stratum	Code	Species Name	Con	Avg	Min	Max
Shrub	LOSC2	Lotus scoparius	100	12.0	12	12
	ERCA6	Eriodictyon californicum	100	5.0	5	5
	RIQU	Ribes quercetorum	100	2.0	2	2
	ARCA11	Artemisia californica	100	0.2	0.2	0.2
	EPCA2	Ephedra californica	100	0.2	0.2	0.2
	ERLI6	Ericameria linearifolia	100	0.2	0.2	0.2
	ERFAF2	Eriogonum fasciculatum var. foliolosum	100	0.2	0.2	0.2
Herb	BRHO2	Bromus hordeaceus	100	15.0	15	15
	BRDI3	Bromus diandrus	100	8.0	8	8
	BRAR3	Bromus arenarius	100	5.0	5	5

# Lupinus albifrons Alliance (no association defined) Silver Bush Lupine Alliance

#### LOCAL VEGETATION DESCRIPTION

In one stand of *Lupinus albifrons* Shrubland, the shrub layer is open (26%), where *Lupinus albifrons* dominates. Shrubs occur in one stratum, at 0.5-1m tall. The herbaceous layer is open (16%) at 0.5-1m tall. Total vegetation cover is 42%.

In one stand of this alliance, *Lupinus albifrons* is the sole dominant shrub in the overstory. The most abundant species in the herb understory are *Avena* spp., *Melica californica*, and *Eriogonum nudum* var. *indictum*.

Eriogonum nudum var. indictum, a CNPS list 4 species, was found in the one stand sampled.

#### LOCAL ENVIRONMENTAL DESCRIPTION

Elevation: low, 2128ft

Aspect: NE

Slope: steep, 28 degrees

Topography: concave; middle slope

Small Rock Cover: 61% Large Rock Cover: 29%

Litter Cover: 4% Bare Ground: 5%

Parent Material: sedimentary

Soil Texture: unknown

This alliance was sampled in the Pine Canyon watershed within the Eastern Non-Serpentine portion of the study area.

#### Samples used to describe alliance: (n=1)

CCBLM550

Rank: G4S4 (Alliance)

#### **GLOBAL DISTRIBUTION**

North Coast, Central Coast, Sierra Nevada

#### **REFERENCES CITED**

NatureServe 2005

# Lupinus albifrons Alliance

Stratum	Code	Species Name	Con	Avg	Min	Max
Shrub	LUAL4	Lupinus albifrons	100	19.0	19	19
	ERFAF2	Eriogonum fasciculatum var. foliolosum	100	1.0	1	1
	ARCA11	Artemisia californica	100	0.2	0.2	0.2
	ERLI6	Ericameria linearifolia	100	0.2	0.2	0.2
	YUWH	Yucca whipplei	100	0.2	0.2	0.2
Herb	AVENA	Avena	100	9.0	9	9
	ERNUI	Eriogonum nudum var. indictum	100	7.0	7	7
	MECA2	Melica californica	100	7.0	7	7
	BRHO2	Bromus hordeaceus	100	6.0	6	6
	CIOCV	Cirsium occidentale var. venustum	100	0.2	0.2	0.2
	PHACE	Phacelia	100	0.2	0.2	0.2

# **Prunus ilicifolia Alliance** (no association defined) **Hollyleaf Cherry Alliance**

#### LOCAL VEGETATION DESCRIPTION

Stands of *Prunus ilicifolia* Shrubland form an intermittent to continuous shrub layer (50-90%, mean 70%), where *Prunus ilicifolia* dominates. Shrubs may occur in two different strata, with low shrubs at 0.5-1m tall and tall shrubs at 2-5m tall. The herbaceous layer is open (0.2-15%, mean 7.6%) at 0-0.5m tall. Trees may occur as emergents (0-0.2%, mean 0.1%) at 2-10m tall. Total vegetation cover is 77.5%.

In this alliance, *Ribes quercetorum* and *Eriogonum fasciculatum* var. *foliolosum* are examples of species that may intermix in the shrub layer while *Prunus ilicifolia* is usually dominant. *Pinus sabiniana* may be present in the tree layer at trace cover. Grasses are most frequent in the herb understory, including non-natives *Bromus hordeaceus* and *Bromus madritensis* and native *Poa secunda*.

#### LOCAL ENVIRONMENTAL DESCRIPTION

Elevation: mid, range 3746-3867ft, mean 3807ft

Aspect: SE, SW

Slope: somewhat steep, range 15-24 degrees, mean 19.5 degrees

Topography: concave; middle to upper slopes Small Rock Cover: range 0.2-0.3%, mean 0.3% Large Rock Cover: range 10.7-42%, mean 26.4%

Litter Cover: range 28-54%, mean 40.8% Bare Ground: range 28-32%, mean 30%

Parent Material: sedimentary

Soil Texture: medium loam, moderately fine clay loam

This alliance was sampled in the Ne Hi Canyon watershed within the Eastern Non-Serpentine portion of the study area.

#### Samples used to describe alliance: (n=2)

CCBLM417, CCBLM419

Rank: G4S4 (Alliance)

#### **GLOBAL DISTRIBUTION**

North Coast, Central Coast, South Coast, inner montane Transverse Ranges, Peninsular Ranges, Channel Islands

#### **REFERENCES CITED**

Klein and Evens 2005, NatureServe 2005, Borchert 2004, Evens and San 2004, Sawyer and Keeler-Wolf 1995, Holland 1986

## Prunus ilicifolia Alliance

Stratum	Code	Species Name	Con	Avg	Min	Max
Tree Understory	PISA2-m	Pinus sabiniana	50	0.1	0.2	0.2
Shrub	PRIL	Prunus ilicifolia	100	47.5	45	50
	RIQU	Ribes quercetorum	50	22.5	45	45
	ERFAF2	Eriogonum fasciculatum var. foliolosum	50	1.0	2	2
	ARTR2	Artemisia tridentata	50	0.1	0.2	0.2
	GUCA	Gutierrezia californica	50	0.1	0.2	0.2
	JUCA7	Juniperus californica	50	0.1	0.2	0.2
	KEBRB	Keckiella breviflora subsp. breviflora	50	0.1	0.2	0.2
	SYALL	Symphoricarpos albus var. laevigatus	50	0.1	0.2	0.2
Herb	BRHO2	Bromus hordeaceus	100	0.2	0.2	0.2
	BRMA3	Bromus madritensis	100	0.2	0.2	0.2
	POSE	Poa secunda	100	0.2	0.2	0.2
	VUMY	Vulpia myuros	50	2.5	5	5
	AVENA	Avena	50	0.1	0.2	0.2
	NAPU4	Nassella pulchra	50	0.1	0.2	0.2
	PHACE	Phacelia	50	0.1	0.2	0.2
	SACO6	Salvia columbariae	50	0.1	0.2	0.2
	VUMI	Vulpia microstachys	50	0.1	0.2	0.2
Cryptogam	LICHEN	Lichen	50	7.5	15	15
	MOSS	Moss	50	2.5	5	5

# **Quercus berberidifolia Alliance** (no association defined) **Scrub Oak Alliance**

#### LOCAL VEGETATION DESCRIPTION

In one stand of *Quercus berberidifolia* Shrubland, the shrub layer is intermittent (37%), where *Quercus berberidifolia* dominates. Shrubs occur in one stratum, at 2-5m tall. The herbaceous layer is open (7%) at 0-0.5m tall. Trees occur as emergents (0.2%) at 5-10m tall. Total vegetation cover is 39%.

In one stand of this alliance, chaparral species such as *Fraxinus dipetala* and *Arctostaphylos glauca* intermix in the shrub overstory at low cover while *Quercus berberidifolia* is dominant. Native and nonnative forbs and grasses create a sparse herb understory (see species table).

#### LOCAL ENVIRONMENTAL DESCRIPTION

Elevation: mid, 3025ft

Aspect: NW

Slope: somewhat steep, 26 degrees

Topography: undulating; mid to upper slope

Small Rock Cover: 0.2% Large Rock Cover: 0.2% Litter Cover: 79% Bare Ground: 19%

Parent Material: sedimentary Soil Texture: fine sandy clay

This alliance was sampled in the Picacho Creek watershed within the Western Non-Serpentine portion of the study area.

#### Samples used to describe alliance: (n=1)

CCBLM022

Rank: G5S5 (Alliance)

#### **GLOBAL DISTRIBUTION**

inner North Coast, Central Coast, Cascade Range foothills, Sierra Nevada foothills, Southern CA, Baja CA

#### **REFERENCES CITED**

Klein and Evens 2005, Borchert 2004, Sawyer and Keeler-Wolf 1995, Gordon & White 1994, Allen et al. 1989, Holland 1986

## Quercus berberidifolia Alliance

Stratum	Code	Species Name	Con	Avg	Min	Max
Shrub	QUBE5	Quercus berberidifolia	100	32.0	32	32
	ERCO25	Eriophyllum confertiflorum	100	7.0	7	7
	FRDI2	Fraxinus dipetala	100	4.0	4	4
	ARGL4	Arctostaphylos glauca	100	3.0	3	3
	SYALL	Symphoricarpos albus var. Iaevigatus	100	0.2	0.2	0.2
Herb	BRMA3	Bromus madritensis	100	0.2	0.2	0.2
	GAAN	Galium andrewsii	100	0.2	0.2	0.2
	GAPO	Galium porrigens	100	0.2	0.2	0.2
	MEIM	Melica imperfecta	100	0.2	0.2	0.2
	VUMI	Vulpia microstachys	100	0.2	0.2	0.2

### Quercus durata/Pinus sabiniana Association Leather Oak / Foothill Pine Association

#### LOCAL VEGETATION DESCRIPTION

Stands of *Quercus durata/Pinus sabiniana* Shrubland form an intermittent to continuous shrub layer (50-85%, mean 70.6%), where *Quercus durata* is dominant. Shrubs frequently occur in two different strata, with low shrubs at 0-2m tall and tall shrubs at 1-5m tall. The herbaceous layer is open (0.2-2%, mean 0.4%) at 0-0.5m tall. Trees occur consistently as emergents (0.2-20% cover, mean 4.7%) at 2-15m tall. Total vegetation cover is 60-88%, mean 73.5%.

In this association, *Quercus durata* is dominant while other chaparral species may occur at low cover, including characteristic presence of *Ceanothus cuneatus*. *Pinus sabiniana* is frequently present in the tree layer at low cover (15% or less), and *Calocedrus decurrens* and *Pinus coulteri* infrequently intermix at trace cover. *Galium andrewsii* are characteristically present in the herb layer, and a variety of other native forbs or grasses may occur.

Monardella antonina subsp. benitensis and Calystegia collina subsp. venusta are CNPS list 4 species. Monardella antonina subsp. benitensis was found on 2 of 8 stands. Calystegia collina subsp. venusta was found on 1 of 8 stands sampled.

#### LOCAL ENVIRONMENTAL DESCRIPTION

Elevation: low to mid, range 3222-5018ft, mean 4389ft

Aspect: all aspects (except none/flat)

Slope: somewhat steep, range 18-26 degrees, mean 21.6 degrees

Topography: most often undulating, less often convex or flat; lower to top slopes

Small Rock Cover: range 10.7-60%, mean 23.8% Large Rock Cover: range 0-12%, mean 4% Litter Cover: range 1.5-80%, mean 49.2% Bare Ground: range 5.4-30%, mean 19.8%

Parent Material: serpentine

Soil Texture: medium to very fine sandy loam, medium loam, moderately fine sandy clay loam,

moderately fine clay loam

This association was sampled in the Canada Azul, Clear Creek and Sawmill Creek watersheds within the Serpentine portion of the study area.

#### Samples used to describe association: (n=8)

CCBLM007, CCBLM067, CCBLM069, CCBLM076, CCBLM092, CCBLM106, CCBLM289, CCBLM292

Rank: G4S4

#### **GLOBAL DISTRIBUTION**

montane Central Coast Ranges, and possibly other serpentine zones in California including North Coast Ranges

#### **REFERENCES CITED**

Sawyer and Keeler-Wolf 1995, Holland 1986

### Quercus durata/Pinus sabiniana Association

_	orouo aaratar ma	5 Subiriidiid	Association				
	Stratum	Code	Species Name	Con	Avg	Min	Max
	Tree Overstory	PISA2-t	Pinus sabiniana	88	4.0	0.2	15
		PICO3-t	Pinus coulteri	13	0.6	5	5
		CADE27-t	Calocedrus decurrens	13	0.0	0.2	0.2
	Tree Understory	PISA2-m	Pinus sabiniana	63	0.2	0.2	1
		CADE27-m	Calocedrus decurrens	13	0.0	0.2	0.2
	Shrub	QUDU4	Quercus durata	100	58.4	40	70
		CECU	Ceanothus cuneatus	100	5.6	1	15
		ARGL4	Arctostaphylos glauca	75	4.1	0.2	15
		RHTO6	Rhamnus tomentella	75	1.0	0.2	3
		ARPU5	Arctostaphylos pungens	63	0.9	0.2	5
		ERCA6	Eriodictyon californicum	63	0.5	0.2	3
		CHNAM	Chrysothamnus nauseosus subsp. mohavensis	63	0.3	0.2	1
		GARRY	Garrya	50	8.0	0.2	5
		TODI	Toxicodendron diversilobum	38	0.2	0.2	1
		SYALL	Symphoricarpos albus var. laevigatus	38	0.1	0.2	0.2
		ADFA	Adenostoma fasciculatum	25	0.6	1	4
		RHIL	Rhamnus ilicifolia	25	0.1	0.2	0.2
		CEBE3	Cercocarpus betuloides	13	0.0	0.2	0.2
		ERCO25	Eriophyllum confertiflorum	13	0.0	0.2	0.2
		HEAR5	Heteromeles arbutifolia	13	0.0	0.2	0.2
		RHCA	Rhamnus californica	13	0.0	0.2	0.2
	Herb	GAAN	Galium andrewsii	75	0.4	0.2	2
		ELMU3	Elymus multisetus	38	0.1	0.2	0.2
		GAPO	Galium porrigens	38	0.1	0.2	0.2
		MOANB	Monardella antonina subsp. benitensis	25	0.1	0.2	0.2
		BRMA3	Bromus madritensis	13	0.0	0.2	0.2
		CACOV	Calystegia collina subsp. venusta	13	0.0	0.2	0.2
		CIOCV	Cirsium occidentale var. venustum	13	0.0	0.2	0.2
		MECA2	Melica californica	13	0.0	0.2	0.2
		METO	Melica torreyana	13	0.0	0.2	0.2
		SCUTE	Scutellaria	13	0.0	0.2	0.2
	Cryptogam	LICHEN	Lichen	13	0.1	1	1

### Quercus durata-Adenostoma fasciculatum-Quercus wislizeni Association Leather Oak - Chamise - Interior Live Oak Association

#### LOCAL VEGETATION DESCRIPTION

Stands of *Quercus durata-Adenostoma fasciculatum-Quercus wislizeni* Shrubland form a continuous shrub layer (76-95%, mean 87.8%), where *Quercus durata* co-dominates with a variety of chaparral species off of serpentine. Shrubs infrequently occur in two different strata, with low shrubs at 1-2m tall and tall shrubs at 1-5m tall. The herbaceous layer is open (0.2%, mean 0.2%) at 0-0.5m tall. Trees occur frequently as emergents (0.2-3% cover, mean 1.1%) with hardwoods at 5-10m tall and conifers at 5-15m tall. Total vegetation cover is 76-95%, mean 87.8%.

In this association, a variety of shrubs intermix. Adenostoma fasciculatum and Ceanothus cuneatus co-dominate with Quercus durata in the overstory, and Quercus wislizeni is characteristically subdominant to co-dominant. A mixture of other chaparral species frequently occurs including Fremontodendron californicum (see species table). Pinus sabiniana and Quercus chrysolepis may occur in the tree layer at trace cover. Salvia columbariae is often present in the herb understory with other native forb and grass species.

#### LOCAL ENVIRONMENTAL DESCRIPTION

Elevation: mid, range 4628-4794ft, mean 4732ft

Aspect: SE, SW or variable

Slope: moderate to somewhat steep, range 12-15 degrees, mean 14 degrees

Topography: undulating or convex; mid to top slopes

Small Rock Cover: range 4-26%, mean 11.8% Large Rock Cover: range 0.2-8%, mean 2.4% Litter Cover: range 61-88%, mean 73.5% Bare Ground: range 3-21%, mean 8.6%

Parent Material: sedimentary

Soil Texture: moderately coarse sandy loam, moderately fine sandy clay loam, moderately fine silty

clay loam

This association was sampled in the Duckworth Canyon and Sawmill Creek watersheds within the Eastern and Western Non-Serpentine portions of the study area.

Samples used to describe association: (n=4) CCBLM044, CCBLM248, CCBLM275, CCBLM277

Rank: G4S4

#### **GLOBAL DISTRIBUTION**

montane Central Coast Ranges

#### **REFERENCES CITED**

Sawyer and Keeler-Wolf 1995, Holland 1986

## Quercus durata-Adenostoma fasciculatum-Quercus wislizeni Association

Stratum	Code	Species Name	Con	Avg	Min	Max
Tree Overstory	PISA2-t	Pinus sabiniana	75	8.0	0.2	2
	QUCH2-t	Quercus chrysolepis	25	0.1	0.2	0.2
Tree Understory	QUWI2-m	Quercus wislizeni	100	13.3	1	30
	QUCH2-m	Quercus chrysolepis	25	2.5	10	10
Shrub	CECU	Ceanothus cuneatus	100	26.3	5	45
	ADFA	Adenostoma fasciculatum	100	26.0	20	34
	QUDU4	Quercus durata	100	24.5	6	35
	FRCA6	Fremontodendron californicum	75	0.8	0.2	2
	CEBE3	Cercocarpus betuloides	50	3.3	5	8
	ERCA6	Eriodictyon californicum	50	0.3	0.2	1
	ARGL4	Arctostaphylos glauca	25	8.0	3	3
	GARRY	Garrya	25	0.1	0.2	0.2
	JUCA7	Juniperus californica	25	0.1	0.2	0.2
Herb	SACO6	Salvia columbariae	50	0.1	0.2	0.2
	EPBR3	Epilobium brachycarpum	25	0.1	0.2	0.2
	MIFR2	Mimulus fremontii	25	0.1	0.2	0.2
	PEGR8	Penstemon grinnellii	25	0.1	0.2	0.2
	POSE	Poa secunda	25	0.1	0.2	0.2
Cryptogam	LICHEN	Lichen	50	7.5	15	15

# Quercus durata-Arctostaphylos glauca/Pinus sabiniana Association Leather Oak - Bigberry Manzanita Association

#### LOCAL VEGETATION DESCRIPTION

Stands of *Quercus durata-Arctostaphylos glauca* Shrubland form an open to continuous shrub layer (25-88%, mean 69.5%), where *Quercus durata* and *Arctostaphylos glauca* co-dominate. Shrubs frequently occur in two different strata, with low shrubs at 0-2m tall and tall shrubs at 1-5m tall. The herbaceous layer is open (0-3%, mean 0.6%) at 0-0.5m tall. Trees occur consistently as emergents (0.2-15% cover, mean 5.5%) at 5-20m tall. Total vegetation cover is 25-90%, mean 71%.

In this association, *Quercus durata* and *Arctostaphylos glauca* co-dominate in the shrub overstory, though *Adenostoma fasciculatum* and/or *Ceanothus cuneatus* may also be co-dominant in this layer. *Rhamnus tomentella* and *Rhamnus ilicifolia* are characteristically present at sparse cover. *Pinus sabiniana* is characteristically present with cover up to 15% in the tree layer while *Pinus coulteri, Pinus jeffreyi*, and *Calocedrus decurrens* may be found at low cover. The simple herb layer is comprised of native forbs and grasses, including frequently present *Galium andrewsii*.

Monardella antonina subsp. benitensis, Calystegia collina subsp. venusta, and Trichostema rubisepalum are CNPS list 4 species. Monardella antonina subsp. benitensis was found on 11 of 29 stands sampled. Calystegia collina subsp. venusta was found on 2 of 29 stands sampled. Trichostema rubisepalum was found on 1 of 29 stands sampled.

#### LOCAL ENVIRONMENTAL DESCRIPTION

Elevation: mid, range 3187-4807ft, mean 4072ft

Aspect: all aspects (except none/flat)

Slope: somewhat steep to steep, range 12-38 degrees, mean 21.4 degrees Topography: most often undulating, less often convex; lower to top slopes

Small Rock Cover: range 0-65%, mean 27.3% Large Rock Cover: range 0-20%, mean 3.8% Litter Cover: range 10-86%, mean 42.5% Bare Ground: range 3-45%, mean 21.8%

Parent Material: serpentine (rarely sedimentary-1 sample)

Soil Texture: most often moderately coarse sandy loam; less often coarse sand, coarse to very fine loamy sand, medium loam, medium to very fine sandy loam, moderately fine clay loam, moderately fine sandy clay loam

This association was sampled in the Arroyo Leona, Byles Canyon, Clear Creek, East Fork San Carlos Creek, Larious Canyon, Picacho Creek, Sawmill Creek and Upper White Creek watersheds within the Serpentine portion of the study area. One sample was collected in the Upper White Creek watershed within the Eastern Non-Serpentine portion of the study area.

#### Samples used to describe association: (n=29)

CCBLM002, CCBLM003, CCBLM019, CCBLM059, CCBLM062, CCBLM097, CCBLM109, CCBLM115, CCBLM118, CCBLM123, CCBLM140, CCBLM143, CCBLM145, CCBLM146, CCBLM148, CCBLM160, CCBLM165, CCBLM168, CCBLM171, CCBLM188, CCBLM189, CCBLM191, CCBLM199, CCBLM212, CCBLM250, CCBLM253, CCBLM271, CCBLM288, CCBLM290

Rank: G4S4

#### **GLOBAL DISTRIBUTION**

montane Central Coast Ranges

#### **REFERENCES CITED**

Sawyer and Keeler-Wolf 1995

# Quercus durata-Arctostaphylos glauca/Pinus sabiniana Association

Stratum	Code	Species Name	Con	Avg	Min	Max
<b>Tree Overstory</b>	PISA2-t	Pinus sabiniana	83	4.6	0.2	15
	PICO3-t	Pinus coulteri	52	0.5	0.2	5
	CADE27-t	Calocedrus decurrens	28	0.1	0.2	1
	PIJE-t	Pinus jeffreyi	17	0.1	0.2	2
Tree Understory	PISA2-m	Pinus sabiniana	41	1.1	0.2	7
Shrub	QUDU4	Quercus durata	100	32.2	5	70
	ARGL4	Arctostaphylos glauca	100	28.8	3	48
	CECU	Ceanothus cuneatus	86	2.0	0.2	10
	ERCA6	Eriodictyon californicum	69	0.5	0.2	5
	ADFA	Adenostoma fasciculatum	62	5.9	0.2	28
	RHIL	Rhamnus ilicifolia	59	0.2	0.2	1
	ARPU5	Arctostaphylos pungens	45	0.5	0.2	7
	GARRY	Garrya	41	0.5	0.2	10
	RHTO6	Rhamnus tomentella	41	0.2	0.2	2
	CHNAM	Chrysothamnus nauseosus subsp. mohavensis	38	0.3	0.2	5
	HEAR5	Heteromeles arbutifolia	28	0.2	0.2	3
	ERCO25	Eriophyllum confertiflorum	17	0.1	0.2	3
	BEAQD	Berberis aquifolium var. dictyota	14	0.0	0.2	0.2
	YUWH	Yucca whipplei	10	0.0	0.2	0.2
Herb	GAAN	Galium andrewsii	55	0.1	0.2	0.2
	MOANB	Monardella antonina subsp. benitensis	38	0.3	0.2	3
	ELMU3	Elymus multisetus	17	0.1	0.2	1
	GAPO	Galium porrigens	14	0.0	0.2	0.2
	METO	Melica torreyana	14	0.0	0.2	0.2

## Quercus durata-Arctostaphylos glauca-Garrya congdonii/Melica torreyana Association Leather Oak - Bigberry Manzanita - Congdon Silktassel / Torrey's Melicgrass Association

#### LOCAL VEGETATION DESCRIPTION

In one stand of *Quercus durata-Arctostaphylos glauca-Garrya congdonii/Melica torreyana* Shrubland the shrub layer is intermittent (65%). *Quercus durata* and *Arctostaphylos glauca* are co-dominant. Shrubs occur in two different strata, with low shrubs at 1-2m tall and tall shrubs at 2-5m tall. The herbaceous layer is intermittent (45%) at 0-0.5m tall. Trees occur as emergents (1%) at 5-10m tall. Total vegetation cover is 75%.

In one stand of this association, *Garrya congdonii* is characteristically present while *Quercus durata* and *Arctostaphylos glauca* are co-dominant in the shrub overstory. *Pinus sabiniana* is present at trace cover in the tree layer. Native forbs and grasses comprise the herb understory, including an abundance of *Melica torreyana*.

Monardella antonina subsp. benitensis, a CNPS list 4 species, was found in the one stand sampled.

#### LOCAL ENVIRONMENTAL DESCRIPTION

Elevation: mid, 3149ft

Aspect: NW

Slope: somewhat steep, 26 degrees Topography: undulating; mid-slope

Small Rock Cover: 7% Large Rock Cover: 0.3%

Litter Cover: 84% Bare Ground: 7%

Parent Material: serpentine

Soil Texture: moderately coarse sandy loam

This association was sampled in the Larious Canyon watershed within the Serpentine portion of the study area.

Samples used to describe association: (n=1)

CCBLM207

Rank: G3S3

**GLOBAL DISTRIBUTION** 

Central Coast

REFERENCES CITED

Evens and San 2004

# Quercus durata-Arctostaphylos glauca-Garrya congdonii/Melica torreyana Association

Stratum	Code	Species Name	Con	Avg	Min	Max
<b>Tree Overstory</b>	PISA2-t	Pinus sabiniana	100	1.0	1	1
Shrub	QUDU4	Quercus durata	100	35.0	35	35
	ARGL4	Arctostaphylos glauca	100	30.0	30	30
	ADFA	Adenostoma fasciculatum	100	5.0	5	5
	HEAR5	Heteromeles arbutifolia	100	3.0	3	3
	ERCO25	Eriophyllum confertiflorum	100	1.0	1	1
	CLLA3	Clematis lasiantha	100	0.2	0.2	0.2
	GARRY	Garrya	100	0.2	0.2	0.2
	RHIL	Rhamnus ilicifolia	100	0.2	0.2	0.2
Herb	METO	Melica torreyana	100	30.0	30	30
	BRMA3	Bromus madritensis	100	5.0	5	5
	VUMY	Vulpia myuros	100	5.0	5	5
	VUMI	Vulpia microstachys	100	2.0	2	2
	MOANB	Monardella antonina subsp. benitensis	100	1.0	1	1
	AMME	Amsinckia menziesii	100	0.2	0.2	0.2
	ELMU3	Elymus multisetus	100	0.2	0.2	0.2
	GAAN	Galium andrewsii	100	0.2	0.2	0.2
	GAPO	Galium porrigens	100	0.2	0.2	0.2
	PHHE2	Phacelia heterophylla	100	0.2	0.2	0.2
	POSE	Poa secunda	100	0.2	0.2	0.2

## Quercus durata-Arctostaphylos pungens/Pinus sabiniana Association Leather Oak - Pointleaf Manzanita / Foothill Pine Association

#### LOCAL VEGETATION DESCRIPTION

Stands of *Quercus durata-Arctostaphylos pungens/Pinus sabiniana* Shrubland form an intermittent to continuous shrub layer (60-90%, mean 74.5%), where *Quercus durata* and *Arctostaphylos pungens* co-dominate. Shrubs often occur in two different strata, with low shrubs at 0-2m tall and tall shrubs at 0.5-5m tall. The herbaceous layer is open (0.2%, mean 0.2%) at 0-0.5m tall. Trees occur consistently as emergents (0.2-16% cover, mean 4.9%) at 5-20m tall. Total vegetation cover is 62-90%, mean 76.6%.

In this association, *Quercus durata* and *Arctostaphylos pungens* co-dominate in the shrub overstory, though *Arctostaphylos glauca* or *Ceanothus cuneatus* may also be co-dominant in this layer. *Eriodictyon californicum* is characteristically present at low cover. *Pinus sabiniana* is consistently present in the tree layer with cover at less than 20%, and *Pinus coulteri* and *Calocedrus decurrens* may also intermix at trace cover. Native forbs and grasses occupy the sparse herb understory.

Monardella antonina subsp. benitensis, a CNPS list 4 species, was found in 1 of the 11 stands sampled.

#### LOCAL ENVIRONMENTAL DESCRIPTION

Elevation: mid, range 3330-4834ft, mean 4373ft Aspect: most often SW, less often NE, SE or variable

Slope: gentle to somewhat steep, range 6-22 degrees, mean 13.7 degrees Topography: most often undulating, less often convex; middle to top slopes

Small Rock Cover: range 2-50%, mean 26.1% Large Rock Cover: range 0.2-4%, mean 1.6% Litter Cover: range 20-89%, mean 50% Bare Ground: range 3-40%, mean 17.8%

Parent Material: serpentine

Soil Texture: most often moderately fine sandy clay loam, less often coarse loamy sand, moderately coarse to very fine sandy loam, moderately fine silty clay loam

This association was sampled in the Arroyo Leona, Clear Creek, Picacho Creek, Sawmill Creek and Upper White Creek watersheds within the Serpentine portion of the study area.

#### Samples used to describe association: (n=11)

CCBLM093, CCBLM158, CCBLM167, CCBLM169, CCBLM170, CCBLM174, CCBLM195, CCBLM282, CCBLM294, CCBLM295, CCBLM316

Rank: G2S2

#### **GLOBAL DISTRIBUTION**

montane Central Coast Ranges

#### **REFERENCES CITED**

Sawyer and Keeler-Wolf 1995

# Quercus durata-Arctostaphylos pungens/Pinus sabiniana Association

Stratum	Code	Species Name	Con	Avg	Min	Max
<b>Tree Overstory</b>	PISA2-t	Pinus sabiniana	100	4.1	0.2	16
	PICO3-t	Pinus coulteri	18	0.7	3	5
	CADE27-t	Calocedrus decurrens	18	0.0	0.2	0.2
Tree Understory	PISA2-m	Pinus sabiniana	45	8.0	0.2	6
Shrub	QUDU4	Quercus durata	100	29.3	0.2	40
	ARPU5	Arctostaphylos pungens	100	23.5	8	50
	CECU	Ceanothus cuneatus	100	3.6	0.2	14
	ARGL4	Arctostaphylos glauca	91	10.9	1	35
	ERCA6	Eriodictyon californicum	91	0.4	0.2	2
	ADFA	Adenostoma fasciculatum	64	6.4	0.2	23
	ERCO25	Eriophyllum confertiflorum	36	0.1	0.2	1
	GARRY	Garrya	27	0.1	0.2	1
	CHNAM	Chrysothamnus nauseosus subsp. mohavensis	27	0.1	0.2	0.2
	RHTO6	Rhamnus tomentella	27	0.1	0.2	0.2
Herb	ELMU3	Elymus multisetus	36	0.1	0.2	0.2
	GAAN	Galium andrewsii	36	0.1	0.2	0.2
	METO	Melica torreyana	27	0.1	0.2	0.2
	MODO	Monardella douglasii	18	0.0	0.2	0.2

# **Quercus durata-Cercocarpus betuloides Association Leather Oak - Birchleaf Mountain-mahogany Association**

#### LOCAL VEGETATION DESCRIPTION

Stands of *Quercus durata-Cercocarpus betuloides* Shrubland form a continuous shrub layer (70-90%, mean 80%), where *Quercus durata* and *Cercocarpus betuloides* co-dominate. Shrubs consistently occur in two different strata, with low shrubs at 1-2m tall and tall shrubs at 2-5m tall. The herbaceous layer is open (0.2-1%, mean 0.6%) at 0-0.5m tall. Trees occur frequently as emergents (0.2-3% cover, mean 1.1%) with hardwoods at 5-10m tall and conifers at 10-20m tall. Total vegetation cover is 70-90%, mean 80%.

In this association, *Quercus durata* and *Cercocarpus betuloides* co-dominate in the shrub overstory. Other chaparral shrubs also frequently occur in this layer as sub-dominants, including *Ceanothus cuneatus*, *Garrya* sp., and *Fremontodendron californicum*. *Pinus sabiniana*, *Quercus chrysolepis*, and *Pinus coulteri* may occur in the tree layer at trace cover. The herb understory is virtually devoid of species, but occasionally includes natives *Viola purpurea* spp. *quercetorum* and *Sanicula crassicaulis*.

#### LOCAL ENVIRONMENTAL DESCRIPTION

Elevation: mid, range 3884-4920ft, mean 4408ft

Aspect: NE, SE, variable

Slope: moderate to somewhat steep, range 10-20 degrees, mean 15.3 degrees

Topography: most often undulating, less often convex; low to top slopes

Small Rock Cover: range 5-12%, mean 6.8% Large Rock Cover: range 0-1%, mean 0.6% Litter Cover: range 65-85%, mean 77% Bare Ground: range 5-25%, mean 10.8%

Parent Material: serpentine (especially at edge with sedimentary)

Soil Texture: coarse loamy sand, moderately coarse to very fine sandy loam, moderately fine sandy

clay loam

This association was sampled in the Arroyo Leona and East Fork San Carlos Creek watersheds within the Serpentine portion of the study area.

# Samples used to describe association: (n=4)

CCBLM051, CCBLM080, CCBLM081, CCBLM153

Rank: G4S4

#### **GLOBAL DISTRIBUTION**

montane Central Coast Ranges, scattered in Central and Northern California, where serpentine occurs

#### REFERENCES CITED

Sawyer and Keeler-Wolf 1995, Holland 1986

## Quercus durata-Cercocarpus betuloides Association

Stratum	Code	Species Name	Con	Avg	Min	Max
<b>Tree Overstory</b>	PISA2-t	Pinus sabiniana	75	1.0	0.2	3
	PICO3-t	Pinus coulteri	25	0.1	0.2	0.2
	QUCH2-t	Quercus chrysolepis	25	0.1	0.2	0.2
Tree Understory	PISA2-I	Pinus sabiniana	25	0.1	0.2	0.2
	QUWI2-m	Quercus wislizeni	25	0.1	0.2	0.2
Shrub	CEBE3	Cercocarpus betuloides	100	30.8	20	40
	QUDU4	Quercus durata	100	26.3	10	40
	CECU	Ceanothus cuneatus	75	5.0	3	10
	GARRY	Garrya	75	4.8	2	15
	FRCA6	Fremontodendron californicum	75	0.2	0.2	0.2
	ARGL4	Arctostaphylos glauca	50	3.8	0.2	15
	ADFA	Adenostoma fasciculatum	50	3.8	5	10
	HEAR5	Heteromeles arbutifolia	50	0.3	0.2	1
	SAME5	Sambucus mexicana	50	0.3	0.2	1
	SYALL	Symphoricarpos albus var. laevigatus	50	0.1	0.2	0.2
	TODI	Toxicodendron diversilobum	50	0.1	0.2	0.2
	QUJO3	Quercus john-tuckeri	25	3.8	15	15
	FRDI2	Fraxinus dipetala	25	0.3	1	1
	CLLA3	Clematis lasiantha	25	0.1	0.2	0.2
	JUCA7	Juniperus californica	25	0.1	0.2	0.2
	RHIL	Rhamnus ilicifolia	25	0.1	0.2	0.2
Herb	MAFA3	Marah fabaceus	25	0.1	0.2	0.2
	SACR2	Sanicula crassicaulis	25	0.1	0.2	0.2
	VIPUQ	Viola purpurea subsp. quercetorum	25	0.1	0.2	0.2

#### Quercus john-tuckeri-Adenostoma fasciculatum Association

#### **Tucker Oak - Chamise Association**

#### LOCAL VEGETATION DESCRIPTION

Stands of *Quercus john-tuckeri-Adenostoma fasciculatum* Shrubland form an intermittent to continuous shrub layer (50-80%, mean 65.8%), where *Quercus john-tuckeri* is dominant and *Adenostoma fasciculatum* is sub-dominant to co-dominant. Shrubs frequently occur in two different strata, with low shrubs at 0-0.5m tall and tall shrubs at 1-5m tall. The herbaceous layer is open (1-25%, mean 8.4%) at 0-0.5m tall. Trees occur consistently as emergents (0.2-11% cover, mean 4.9%) with hardwoods at 5-10m tall and conifers at 5-35m tall. Total vegetation cover is 57-85%, mean 73.2%.

In this association, *Adenostoma fasciculatum* is sub-dominant to co-dominant with *Quercus johntuckeri* in the shrub overstory. *Ceanothus cuneatus* and *Juniperus californica* also characteristically occur in this layer but at low cover. *Pinus sabiniana* is consistently present in the tree layer at low cover (<10%), and *Quercus douglasii* may also be present as an emergent tree. Non-native and native grasses and native forbs occupy the open herb understory (see species table).

#### LOCAL ENVIRONMENTAL DESCRIPTION

Elevation: low to mid, range 2852-3593ft, mean 3103ft

Aspect: variable, none/flat, or SE

Slope: flat or gentle to steep, range 1-30 degrees, mean 15.6 degrees

Topography: convex, flat or undulating; most often lower to middle slopes (sometimes to top slopes)

Small Rock Cover: range 1-17%, mean 6.5% Large Rock Cover: range 0.2-1.1%, mean 0.7% Litter Cover: range 22-88%, mean 65.6% Bare Ground: range 5-55%, mean 22.6% Parent Material: sedimentary or serpentine

Soil Texture: moderately fine sandy clay loam, moderately fine silty clay loam, fine silty clay

This association was sampled in the Byles Canyon watershed within the Western Non-Serpentine portion of the study area and the Clear Creek and Upper White Creek watersheds within the Serpentine portion of the study area.

Samples used to describe association: (n=5)

CCBLM094, CCBLM267, CCBLM327, CCBLM328, CCBLM363

Rank: G3S3

#### **GLOBAL DISTRIBUTION**

Coast Ranges, western Transverse Ranges

#### **REFERENCES CITED**

Holland 1986

# Quercus john-tuckeri-Adenostoma fasciculatum Association

Stratum	Code	Species Name	Con	Avg	Min	Max
<b>Tree Overstory</b>	PISA2-t	Pinus sabiniana	100	4.0	0.2	9
	QUDO-t	Quercus douglasii	60	8.0	0.2	3
Tree Understory	PISA2-m	Pinus sabiniana	60	0.8	0.2	3
	QUDO-m	Quercus douglasii	20	0.0	0.2	0.2
Shrub	QUJO3	Quercus john-tuckeri	100	24.2	20	31
	ADFA	Adenostoma fasciculatum	100	18.4	1	40
	CECU	Ceanothus cuneatus	100	2.8	0.2	8
	JUCA7	Juniperus californica	100	1.2	0.2	3
	ARGL4	Arctostaphylos glauca	60	13.2	0.2	36
	ERFAF2	Eriogonum fasciculatum var. foliolosum	60	2.6	0.2	12
	ERLI6	Ericameria linearifolia	60	8.0	0.2	3
	SYALL	Symphoricarpos albus var. Iaevigatus	60	0.4	0.2	1
	ERCO25	Eriophyllum confertiflorum	40	1.0	0.2	5
	HEAR5	Heteromeles arbutifolia	40	0.6	0.2	3
	CEBE3	Cercocarpus betuloides	40	0.6	1	2
	YUWH	Yucca whipplei	20	1.6	8	8
	ARPU5	Arctostaphylos pungens	20	0.2	1	1
	ERTO	Eriodictyon tomentosum	20	0.0	0.2	0.2
	FRDI2	Fraxinus dipetala	20	0.0	0.2	0.2
Herb	AVENA	Avena	60	3.6	0.2	15
	BRMA3	Bromus madritensis	60	3.0	4	6
	BRHO2	Bromus hordeaceus	20	0.2	1	1
	CAAPD	Castilleja applegatei subsp. disticha	20	0.0	0.2	0.2
	HEDI4	Hesperolinon disjunctum	20	0.0	0.2	0.2
	LODA	Lomatium dasycarpum	20	0.0	0.2	0.2
	MECA2	Melica californica	20	0.0	0.2	0.2
	POSE	Poa secunda	20	0.0	0.2	0.2
	VELA	Verbena lasiostachys	20	0.0	0.2	0.2
Epiphyte	PHVI9	Phoradendron villosum	40	0.1	0.2	0.2

# Quercus john-tuckeri-Juniperus californica-Ericameria linearifolia Association Tucker Oak - California Juniper - Narrowleaf Goldenbush Association

#### LOCAL VEGETATION DESCRIPTION

Stands of *Quercus john-tuckeri-Juniperus californica-Ericameria linearifolia* Shrubland form an intermittent to continuous shrub layer (12-75%, mean 52.2%), where *Quercus john-tuckeri* is dominant. Shrubs consistently occur in two different strata, with low shrubs at 0-2m tall and tall shrubs at 1-10m tall. The herbaceous layer is open to intermittent (5-50%, mean 24.7%) at 0-0.5m tall. Trees occur frequently as emergents (0-9% cover, mean 2.7%) with hardwoods at 5-10m tall and conifers at 5-20m tall. Total vegetation cover is 40-85%, mean 68.8%.

In this association, a diversity of species intermix in the shrub overstory, including a variety of chaparral species (see species table). *Ericameria linearifolia* and *Juniperus californica* are characteristically present at low cover while *Quercus john-tuckeri* is dominant. *Pinus sabiniana*, *Quercus douglasii*, *Quercus wislizeni*, and *Quercus chrysolepis* may occur in the tree layer at sparse cover. Grasses are most frequent in the herb understory, including native species *Poa secunda* and *Vulpia microstachys*, and non-native species *Bromus hordeaceus* and *Bromus madritensis*.

Acanthomintha obovata subsp. obovata and Eriogonum vestitum are CNPS list 4 species. Each species was found in 1 of 22 stands sampled.

#### LOCAL ENVIRONMENTAL DESCRIPTION

Elevation: low to mid, range 1888-3672ft, mean 3097ft Aspect: most often NW or NE, less often SW, SE or variable

Slope: moderate to steep, range 10-45 degrees, mean 22.9 degrees

Topography: most often undulating, less often convex or concave; bottom to top slopes

Small Rock Cover: range 0.2-24%, mean 4.2% Large Rock Cover: range 0-5%, mean 0.8% Litter Cover: range 15-88%, mean 57.5% Bare Ground: range 7-66%, mean 32.6%

Parent Material: sedimentary

Soil Texture: most often moderately fine silty clay loam, moderately fine clay loam, or fine silty clay;

less often medium loam, moderately fine sandy clay loam

This association was sampled in the Byles Canyon, Larious Canyon and Hernandez Reservoir watersheds within the Western Non-Serpentine portion of the study area; Canada Azul, Coyote Canyon, Domengine Creek, Ne Hi Canyon and Urruttia Canyon watersheds within the Eastern Non-Serpentine portion of the study area.

#### Samples used to describe association: (n=22)

CCBLM083, CCBLM085, CCBLM132, CCBLM323, CCBLM340, CCBLM348, CCBLM350, CCBLM351, CCBLM354, CCBLM356, CCBLM373, CCBLM376, CCBLM391, CCBLM393, CCBLM394, CCBLM408, CCBLM409, CCBLM429, CCBLM431, CCBLM440, CCBLM453, CCBLM460

Rank: G3S3

#### **GLOBAL DISTRIBUTION**

Inner Central Coast - only known from this study area but potentially found in other areas

#### **REFERENCES CITED**

No reference citations

# Quercus john-tuckeri-Juniperus californica-Ericameria linearifolia Association

Stratum	Code	Species Name	Con	Avg	Min	Max
Tree Overstory	PISA2-t	Pinus sabiniana	82	1.5	0.2	8
	QUDO-t	Quercus douglasii	59	1.1	0.2	7
Tree Understory	PISA2-m	Pinus sabiniana	27	0.1	0.2	1
	QUDO-m	Quercus douglasii	14	0.5	0.2	8
Shrub	QUJO3	Quercus john-tuckeri	100	45.4	12	70
	JUCA7	Juniperus californica	91	2.0	0.2	10
	ERLI6	Ericameria linearifolia	91	1.9	0.2	10
	ERCO25	Eriophyllum confertiflorum	73	1.9	0.2	10
	CEBE3	Cercocarpus betuloides	59	0.7	0.2	5
	ARGL4	Arctostaphylos glauca	36	0.6	0.2	12
	RHIL	Rhamnus ilicifolia	36	0.1	0.2	0.2
	ERFAF2	Eriogonum fasciculatum var. foliolosum	32	1.5	0.2	12
	SYALL	Symphoricarpos albus var. laevigatus	32	0.1	0.2	2
	LOSUD	Lonicera subspicata var. denudata	27	0.1	0.2	0.2
	CECU	Ceanothus cuneatus	18	0.0	0.2	0.2
Herb	POSE	Poa secunda	95	2.8	0.2	20
	BRHO2	Bromus hordeaceus	91	7.9	0.2	25
	BRMA3	Bromus madritensis	91	6.6	2	21
	VUMI	Vulpia microstachys	73	3.2	0.2	20
	VUMY	Vulpia myuros	45	2.2	0.2	20
	GAAN	Galium andrewsii	45	0.1	0.2	0.2
	GAPO	Galium porrigens	36	0.1	0.2	1
	AVENA	Avena	23	0.1	0.2	1
	PLER3	Plantago erecta	18	0.2	0.2	3
	BRAR3	Bromus arenarius	18	0.2	0.2	2
	CORI2	Cordylanthus rigidus	18	0.1	0.2	1
	MECA2	Melica californica	14	0.1	0.2	1
	MICAC2	Micropus californicus var. californicus	14	0.0	0.2	0.2
Cryptogam	MOSS	Moss	14	8.0	2	10
Epiphyte	PHVI9	Phoradendron villosum	27	0.1	0.2	1

## Quercus john-tuckeri-Juniperus californica-Fraxinus dipetala Association Tucker Oak - California Juniper - Foothill Ash Association

#### LOCAL VEGETATION DESCRIPTION

Stands of *Quercus john-tuckeri-Juniperus californica-Fraxinus dipetala* Shrubland form an intermittent to continuous shrub layer (38-75%, mean 57.8%), where *Quercus john-tuckeri* is dominant to codominant with other chaparral species. Shrubs frequently occur in two different strata, with low shrubs at 0-2m tall and tall shrubs at 2-5m tall. The herbaceous layer is open to intermittent (10-40%, mean 26%) at 0-0.5m tall. Trees occur consistently as emergents (0.4-15% cover, mean 5.6%) with hardwoods at 5-10m tall and conifers at 5-15m tall. Total vegetation cover is 65-80%, mean 75.4%.

In this association, *Fraxinus dipetala, Juniperus californica,* and *Cercocarpus betuloides* are characteristically present as sub-dominants to co-dominants with *Quercus john-tuckeri* in the shrub overstory. *Pinus sabiniana* and *Quercus douglasii* often occur in the tree layer at sparse cover. *Bromus hordeaceus* and *Poa secunda* are characteristically present in the herb layer.

#### LOCAL ENVIRONMENTAL DESCRIPTION

Elevation: low to mid, range 2660-4156ft, mean 3332ft

Aspect: most often NE

Slope: moderate to steep, range 10-40 degrees, mean 24 degrees

Topography: undulating, flat or concave Small Rock Cover: range 2-5%, mean 3.5% Large Rock Cover: range 0-0.2%, mean 0.1% Litter Cover: range 59.8-85%, mean 72.4% Bare Ground: range 7-30%, mean 18.5% Parent Material: sedimentary or serpentine Soil Texture: loam, moderately fine clay loam

This association was sampled in the Arroyo Leona watershed within the Eastern Non-Serpentine portion of the study area and the Clear Creek and Upper White Creek watersheds within Serpentine portion of the study area.

### Samples used to describe association: (n=5)

CCBLM183, CCBLM185, CCBLM197, CCBLM519, CCBLM547

Rank: G3S3

#### **GLOBAL DISTRIBUTION**

Inner Central Coast - only known from this study area but potentially found in other areas

#### REFERENCES CITED

No reference citations

# Quercus john-tuckeri-Juniperus californica-Fraxinus dipetala Association

Stratum	Code	Species Name	Con	Avg	Min	Max
<b>Tree Overstory</b>	PISA2-t	Pinus sabiniana	80	3.0	0.2	6
	QUDO-t	Quercus douglasii	60	2.4	0.2	10
Tree Understory	QUDO-m	Quercus douglasii	20	1.0	5	5
Shrub	QUJO3	Quercus john-tuckeri	100	36.2	20	60
	FRDI2	Fraxinus dipetala	100	9.0	1	20
	JUCA7	Juniperus californica	100	7.0	0.2	30
	CEBE3	Cercocarpus betuloides	80	5.4	1	10
	CLLA3	Clematis lasiantha	60	0.1	0.2	0.2
	GARRY	Garrya	40	1.8	3	6
	ARGL4	Arctostaphylos glauca	20	0.0	0.2	0.2
	CECU	Ceanothus cuneatus	20	0.0	0.2	0.2
	ERFAF2	Eriogonum fasciculatum var. foliolosum	20	0.0	0.2	0.2
	TODI	Toxicodendron diversilobum	20	0.0	0.2	0.2
Herb	BRHO2	Bromus hordeaceus	80	6.2	0.2	20
	POSE	Poa secunda	80	1.6	1	3
	BRMA3	Bromus madritensis	60	3.6	5	8
	VUMI	Vulpia microstachys	40	2.2	1	10
	GAPO	Galium porrigens	40	0.1	0.2	0.2
	MAFA3	Marah fabaceus	40	0.1	0.2	0.2
	SACR2	Sanicula crassicaulis	40	0.1	0.2	0.2
	AVENA	Avena	20	1.0	5	5
	DAPU3	Daucus pusillus	20	0.2	1	1
	MADIA	Madia	20	0.2	1	1
	OSBR	Osmorhiza brachypoda	20	0.2	1	1
	VUMY	Vulpia myuros	20	0.2	1	1
	BRDI3	Bromus diandrus	20	0.0	0.2	0.2
	CLUN	Clarkia unguiculata	20	0.0	0.2	0.2
	ELMU3	Elymus multisetus	20	0.0	0.2	0.2
	GALIU	Galium	20	0.0	0.2	0.2
	METO	Melica torreyana	20	0.0	0.2	0.2
	PLECT	Plectritis	20	0.0	0.2	0.2
	SABI2	Sanicula bipinnata	20	0.0	0.2	0.2
Cryptogam	MOSS	Moss	40	1.2	1	5
	LICHEN	Lichen	20	3.0	15	15
Epiphyte	PHVI9	Phoradendron villosum	20	0.0	0.2	0.2

## Quercus john-tuckeri-Quercus wislizeni-Garrya flavescens Association Tucker Oak - Interior Live Oak - Ashy Silktassel Bush Association

#### LOCAL VEGETATION DESCRIPTION

Stands of *Quercus john-tuckeri-Quercus wislizeni-Garrya flavescens* Shrubland form an intermittent to continuous shrub layer (45-70%, mean 60.3%), where *Quercus john-tuckeri* is dominant and *Quercus wislizeni* and *Garrya flavescens* are subdominant. Shrubs consistently occur in two different strata, with low shrubs at 0.5-1m tall and tall shrubs at 1-5m tall. The herbaceous layer is open (3-30%, mean 14%) at 0-1m tall. Trees occur sometimes as emergents (0-21% cover, mean 3.8%) with hardwoods at 5-10m tall and conifers at 5-10m tall. Total vegetation cover is 55-85%, mean 69.3%.

In this association, *Pinus sabiniana* occurs infrequently in the tree overstory at trace cover. A variety of chaparral species occur in the shrub overstory, including characteristic present *Ceanothus cuneatus* and *Ericameria linearifolia*. Non-native annual grass *Bromus madritensis* is consistent in the herb layer and co-occurs with a variety of other forb and grass species.

Monardella antonina subsp. benitensis, a CNPS list 4 species, was found in 1 of 6 stands sampled.

#### LOCAL ENVIRONMENTAL DESCRIPTION

Elevation: mid, range 3795-4555ft, mean 4124ft

Aspect: All aspects (except none/flat)

Slope: gentle to steep, range 5-28 degrees, mean 19.5 degrees

Topography: most often convex, infrequently undulating; upper to top slopes

Small Rock Cover: range 1-42%, mean 25.7% Large Rock Cover: range 0-12%, mean 4.5% Litter Cover: range 23-74%, mean 44.8% Bare Ground: range 14-38%, mean 22.3%

Parent Material: sedimentary, shale

Soil Texture: most often moderately coarse sandy loam; less often medium to very fine loamy sand,

medium loam or medium to very fine sandy loam

This association was sampled in the Arroyo Leona, Domengine Creek and Pine Canyon watersheds within the Eastern Non-Serpentine portion of the study area and the East Fork San Carlos Creek watershed within the Western Non-Serpentine portion of the study area.

#### Samples used to describe association: (n=6)

CCBLM049, CCBLM463, CCBLM543, CCBLM544, CCBLM554, CCBLM555

Rank: G3S3

#### **GLOBAL DISTRIBUTION**

Inner Central Coast - only known from this study area but potentially found in other areas

#### **REFERENCES CITED**

No reference citations

# Quercus john-tuckeri-Quercus wislizeni-Garrya flavescens Association

Stratum	Code	Species Name	Con	Avg	Min	Max
<b>Tree Overstory</b>	PISA2-t	Pinus sabiniana	33	0.2	0.2	1
	QUWI2-t	Quercus wislizeni	17	2.5	15	15
	QUDO-t	Quercus douglasii	17	0.7	4	4
	QUCH2-t	Quercus chrysolepis	17	0.2	1	1
<b>Tree Understory</b>	QUWI2-m	Quercus wislizeni	83	4.5	0.2	11
	PISA2-m	Pinus sabiniana	33	0.2	0.2	1
	PISA2-I	Pinus sabiniana	17	0.0	0.2	0.2
	QUDO-m	Quercus douglasii	17	0.0	0.2	0.2
Shrub	QUJO3	Quercus john-tuckeri	100	26.7	8	85
	CECU	Ceanothus cuneatus	83	8.2	0.2	20
	GARRY	Garrya	83	6.2	1	20
	ERLI6	Ericameria linearifolia	83	2.8	2	5
	ERFAF2	Eriogonum fasciculatum var. foliolosum	50	12.3	4	35
	FRDI2	Fraxinus dipetala	50	2.2	0.2	7
	CEBE3	Cercocarpus betuloides	50	1.9	0.2	11
	RHIL	Rhamnus ilicifolia	50	0.2	0.2	1
	CHNAM	Chrysothamnus nauseosus subsp. mohavensis	33	1.4	0.2	8
	ERCO25	Eriophyllum confertiflorum	33	8.0	2	3
	CLLA3	Clematis lasiantha	33	0.2	0.2	1
	JUCA7	Juniperus californica	33	0.1	0.2	0.2
	BEAQD	Berberis aquifolium var. dictyota	17	0.2	1	1
	QUBE5	Quercus berberidifolia	17	0.2	1	1
	YUWH	Yucca whipplei	17	0.2	1	1
	ARPU5	Arctostaphylos pungens	17	0.0	0.2	0.2
	ERCA6	Eriodictyon californicum	17	0.0	0.2	0.2
	TODI	Toxicodendron diversilobum	17	0.0	0.2	0.2
Herb	BRMA3	Bromus madritensis	83	2.8	2	6
	VUMY	Vulpia myuros	50	5.0	6	15
	POSE	Poa secunda	50	1.8	1	7
	GAAN	Galium andrewsii	50	0.1	0.2	0.2
	VUMI	Vulpia microstachys	33	8.0	2	3
	AVENA	Avena	33	0.3	1	1

# Quercus john-tuckeri-Quercus wislizeni-Garrya flavescens Association

Stratum	Code	Species Name	Con	Avg	Min	Max
Herb	BRAR3	Bromus arenarius	17	8.0	5	5
	BRDI3	Bromus diandrus	17	8.0	5	5
	BRTE	Bromus tectorum	17	8.0	5	5
	BRHO2	Bromus hordeaceus	17	0.5	3	3
	BRCA5	Bromus carinatus	17	0.0	0.2	0.2
	LICI	Linanthus ciliatus	17	0.0	0.2	0.2
	MIFR2	Mimulus fremontii	17	0.0	0.2	0.2
	MOANB	Monardella antonina subsp. benitensis	17	0.0	0.2	0.2
	PEGR8	Penstemon grinnellii	17	0.0	0.2	0.2

# Salix breweri/Muhlenbergia asperifolia Association Brewer's Willow / Alkali Muhly Association

#### LOCAL VEGETATION DESCRIPTION

Stands of *Salix breweri/Muhlenbergia asperifolia* Shrubland form an open to intermittent shrub layer (3-50%, mean 21.5%), where *Salix breweri* is dominant. Shrubs frequently occur in two different strata, with low shrubs at 0-2m tall and tall shrubs at 0-5m tall. The herbaceous layer is open to intermittent (0-40%, mean 11.5%) at 0-0.5m tall. Trees occur frequently as emergents (0-15% cover, mean 1.6%) at 5-20m tall. Total vegetation cover is 4-80%, mean 31.75%.

In this association, *Rhamnus tomentella* and *Arctostaphylos glauca* often intermix in the shrub layer while *Salix breweri* is usually dominant. *Calocedrus decurrens, Pinus coulteri, Pinus jeffreyi,* and *Pinus sabiniana* are occasionally present as emergent trees at low cover. Native herbs *Muhlenbergia asperifolia, Solidago guiradonis*, and *Sisyrinchium bellum* frequently occupy the understory.

*Trichostema rubisepalum* and *Solidago guiradonis* are CNPS list 4 species. *Trichostema rubisepalum* was found on 4 of 12 stands sampled. *Solidago guiradonis* was found on 9 of 12 stands sampled.

# LOCAL ENVIRONMENTAL DESCRIPTION

Elevation: low to mid, range 2384-4597ft, mean 3603ft Aspect: most often none/flat, less often SW or NW

Slope: flat to somewhat steep, range 0-15 degrees, mean 2.8 degrees

Topography: most often concave; less often flat or undulating, bottom to upper slopes

Small Rock Cover: range 1-60%, mean 31.9% Large Rock Cover: range 5-50%, mean 21.9% Litter Cover: range 0.2-81%, mean 10.4% Bare Ground: range 8-58%, mean 32.7%

Parent Material: most often serpentine, infrequently sedimentary

Soil Texture: most often coarse loamy sand, less often medium to very fine loamy sand or moderately

coarse sandy loam

This association was sampled in the Clear Creek, Larious Canyon and Sawmill Creek watersheds within the Serpentine portion of the study area and the Upper White Creek watershed within both the Eastern Non-Serpentine and Serpentine portions of the study area.

# Samples used to describe association: (n=12)

CCBLM061, CCBLM128, CCBLM147, CCBLM157, CCBLM186, CCBLM187, CCBLM190, CCBLM198, CCBLM211, CCBLM223, CCBLM278, CCBLM377

Rank: G2S2

#### **GLOBAL DISTRIBUTION**

Central Coast in riparian serpentine

#### **REFERENCES CITED**

Holland 1986

# Salix breweri/Muhlenbergia asperifolia Association

Stratum	Code	Species Name	Con	Avg	Min	Max	
<b>Tree Overstory</b>	PICO3-t	Pinus coulteri	33	0.2	0.2	2	
	CADE27-t	Calocedrus decurrens	25	0.1	0.2	1	
	PISA2-t	Pinus sabiniana	25	0.1	0.2	0.2	
	PIJE-t	Pinus jeffreyi	17	1.3	0.2	15	
Tree Understory	PISA2-m	Pinus sabiniana	25	0.1	0.2	0.2	
Shrub	SABR2	Salix breweri	100	17.7	3	40	
	CHNAM	Chrysothamnus nauseosus subsp. mohavensis	83	2.4	0.2	15	
	RHTO6	Rhamnus tomentella	50	1.8	0.2	10	
	ARGL4	Arctostaphylos glauca	50	0.6	0.2	5	
Herb	MUAS	Muhlenbergia asperifolia	75	4.2	0.2	20	
	SOGU	Solidago guiradonis	75	2.8	0.2	18	
	SIBE	Sisyrinchium bellum	75	0.3	0.2	1	
	AQEX	Aquilegia eximia	67	0.3	0.2	2	
	CAMIM5	Castilleja miniata subsp. min	iata	58	0.1	0.2	0.2
	ACMI2	Achillea millefolium	50	8.0	0.2	7	
	DISP	Distichlis spicata	50	0.4	0.2	3	
	ELTRT2	Elymus trachycaulus subsp. teslinensis	33	1.5	0.2	12	
	TRRU	Trichostema rubisepalum	33	0.1	0.2	0.2	
	MELA2	Mentzelia laevicaulis	25	0.1	0.2	0.2	
	ZIVEV	Zigadenus venenosus var. venenosus	25	0.1	0.2	0.2	
	ERIOG	Eriogonum	17	0.0	0.2	0.2	
	HEPU2	Helenium puberulum	17	0.0	0.2	0.2	
Cryptogam	ALGAE	Unknown Algae	17	0.3	1	3	

# Salvia mellifera-Eriogonum fasciculatum var. foliolosum-Eriodictyon tomentosum Association Black Sage - California Buckwheat - Wooly Yerba Santa Association

# LOCAL VEGETATION DESCRIPTION

Stands of *Salvia mellifera-Eriogonum fasciculatum* var. *foliolosum-Eriodictyon tomentosum* Shrubland form an intermittent to continuous shrub layer (33-75%, mean 58.6%), where *Salvia mellifera* is dominant and *Eriogonum fasciculatum* var. *foliolosum* and *Eriodictyon tomentosum* are sub-dominant. Shrubs frequently occur in two different strata, with low shrubs at 0-2m tall and tall shrubs at 1-5m tall. The herbaceous layer is open to intermittent (0.2-40%, mean 12.2%) at 0-0.5m tall. Trees occur infrequently as emergents (0-0.2% cover, mean 0%) at 15-20m tall. Total vegetation cover is 60-75%, mean 67.4%.

In this association, *Salvia mellifera* is usually dominant in the shrub overstory while *Artemisia californica, Eriogonum fasciculatum* var. *foliolosum* and *Eriodictyon tomentosum* are characteristically present and usually sub-dominant (though sometimes co-dominant). *Yucca whipplei* is also characteristically present at low cover. *Pinus sabiniana* is infrequent in the tree overstory at trace cover. Grasses are most frequent in the herb layer, including non-natives *Bromus madritensis* and *Bromus hordeaceus*, and native *Poa secunda*.

#### LOCAL ENVIRONMENTAL DESCRIPTION

Elevation: low to mid, range 1695-3310ft, mean 2658ft

Aspect: SW

Slope: somewhat steep to steep, range 18-30 degrees, mean 24.6 degrees Topography: most often undulating, less often convex; low to upper slopes

Small Rock Cover: range 2-10%, mean 4.8% Large Rock Cover: range 0.2-25%, mean 11.3% Litter Cover: range 35-50%, mean 41.5% Bare Ground: range 25-50%, mean 37.5%

Parent Material: sedimentary

Soil Texture: coarse loamy sand, moderately coarse to very fine sandy loam, moderately fine sandy

clay loam

This association was sampled in the Coyote Canyon, Ne Hi Canyon and Upper White Creek watersheds within the Eastern Non-Serpentine portion of the study area.

Samples used to describe association: (n=5)

CCBLM217, CCBLM218, CCBLM405, CCBLM407, CCBLM503

Rank: G3S3?

#### **GLOBAL DISTRIBUTION**

Inner Central Coast - only known from this study area but potentially found in other areas

# **REFERENCES CITED**

No reference citations

	_	iculatum var. foliolosum -Eri				
Stratum	Code	Species Name	Con	Avg	Min	Max
Tree Overstory	PISA2-t	Pinus sabiniana	20	0.0	0.2	0.2
Shrub	SAME3	Salvia mellifera	100	38.8	22	60
	ARCA11	Artemisia californica	100	5.9	0.2	23
	ERTO	Eriodictyon tomentosum	100	5.4	0.2	10
	ERFAF2	Eriogonum fasciculatum var. foliolosum	80	6.4	2	15
	YUWH	Yucca whipplei	80	0.5	0.2	1
	JUCA7	Juniperus californica	60	0.1	0.2	0.2
	GUCA	Gutierrezia californica	40	0.6	1	2
	CELE2	Ceanothus leucodermis	40	0.2	0.2	1
	ADFA	Adenostoma fasciculatum	20	1.6	8	8
	ERLI6	Ericameria linearifolia	20	0.2	1	1
	ERFAP	Eriogonum fasciculatum var. polifolium	20	0.2	1	1
	CECU	Ceanothus cuneatus	20	0.0	0.2	0.2
	EPCA2	Ephedra californica	20	0.0	0.2	0.2
	ERCA6	Eriodictyon californicum	20	0.0	0.2	0.2
	ERCO25	Eriophyllum confertiflorum	20	0.0	0.2	0.2
Herb	BRMA3	Bromus madritensis	60	8.8	1	40
	BRHO2	Bromus hordeaceus	40	1.0	0.2	5
	POSE	Poa secunda	40	0.1	0.2	0.2
	VUMY	Vulpia myuros	20	2.0	10	10
	AMME	Amsinckia menziesii	20	0.0	0.2	0.2
	CAMIS	Camissonia	20	0.0	0.2	0.2
	CEME2	Centaurea melitensis	20	0.0	0.2	0.2
	CLARK	Clarkia	20	0.0	0.2	0.2
	CRDE	Cryptantha decipiens	20	0.0	0.2	0.2
	ERCI6	Erodium cicutarium	20	0.0	0.2	0.2
	GAAN2	Galium angustifolium	20	0.0	0.2	0.2
	PHACE	Phacelia	20	0.0	0.2	0.2
Cryptogam	CRYPTO	Cryptogamic crust	20	3.0	15	15

#### Tamarix Alliance

# **Tamarisk Alliance**

# **LOCAL VEGETATION DESCRIPTION**

In one stand of *Tamarix* Shrubland the shrub layer is open (18%) and *Tamarix* dominates. Shrubs occur in two different strata, with low shrubs at 0-1m tall and tall shrubs at 2-5m tall. The herbaceous layer is open (11%) at 0-1m tall. Total vegetation cover is 28%.

In one stand of this alliance, *Tamarix* is the dominant species as a tall shrub. The most abundant low shrubs include *Artemisia californica*, *Hazardia squarrosa*, and *Eriodictyon californicum*, and the most abundant herbs include non-native grasses *Bromus madritensis* and *Bromus hordeaceus*. *Populus fremontii* is present in the tree overstory at trace cover.

# LOCAL ENVIRONMENTAL DESCRIPTION

Elevation: low, 1658ft

Aspect: SE

Slope: gentle, 5 degrees Topography: concave; bottom Small Rock Cover: 33% Large Rock Cover: 37% Litter Cover: 7%

Bare Ground: 20%

Parent Material: silty alluvium Soil Texture: medium loam

This association was sampled in the Ne Hi Canyon watershed within the Eastern Non-Serpentine portion of the study area.

# Samples used to describe alliance: (n=1)

CCBLM522

Rank: G5S5 (Alliance – non-native)

# **GLOBAL DISTRIBUTION**

North Coast, inner Central Coast, South Coast, Peninsular Ranges, Central Valley, southern Sierra Nevada foothills, southern montane Sierra Nevada, Mojave Desert, Colorado Desert

#### **REFERENCES CITED**

Klein and Evens 2005, Thomas et al. 2004, Sawyer and Keeler-Wolf 1995, Holland 1986

# Tamarix Alliance

Stratum	Code	Species Name	Con	Avg	Min	Max
Tree Understory	TAMAR2	Tamarix	100	5.0	5	5
	POFR2-m	Populus fremontii	100	0.2	0.2	0.2
Shrub	ARCA11	Artemisia californica	100	3.0	3	3
	ERCA6	Eriodictyon californicum	100	3.0	3	3
	HASQ2	Hazardia squarrosa	100	3.0	3	3
	BAPI	Baccharis pilularis	100	1.0	1	1
	CHNAM	Chrysothamnus nauseosus subsp. mohavensis	100	0.2	0.2	0.2
	EPCA2	Ephedra californica	100	0.2	0.2	0.2
	ERFAP	Eriogonum fasciculatum var. polifolium	100	0.2	0.2	0.2
	GUCA	Gutierrezia californica	100	0.2	0.2	0.2
	JUCA7	Juniperus californica	100	0.2	0.2	0.2
Herb	BRMA3	Bromus madritensis	100	10.0	10	10
	BRHO2	Bromus hordeaceus	100	2.0	2	2
	HECU3	Heliotropium curassavicum	100	0.2	0.2	0.2

#### **HERBACEOUS VEGETATION**

# Achnatherum hymenoides Alliance (no association defined) Indian Ricegrass Alliance

# LOCAL VEGETATION DESCRIPTION

In one stand of *Achnatherum hymenoides* the herbaceous layer is continuous (68%) at 0-0.5m tall, where *Achnatherum hymenoides* is the dominant native herb species. The shrub layer is open (0.2%) at 0.5-1m tall. Total vegetation cover is 68%.

In one stand of this association, *Achnatherum hymenoides* is the most abundant native herb species as a perennial bunchgrass; however, *Erodium cicutarium* has greater abundance as a non-native annual forb. Other native and non-native herbs occur at low cover (<10%) such as *Lessingia glandulifera* and *Bromus diandrus* while a variety of mainly native species occur at trace cover. *Atriplex spinifera* occurs in the shrub overstory at trace cover.

# LOCAL ENVIRONMENTAL DESCRIPTION

Elevation: low, 1495ft

Aspect: SE

Slope: somewhat steep, 23 degrees Topography: convex; top slope

Small Rock Cover: 0% Large Rock Cover: 0% Litter Cover: 0.3% Bare Ground: 98%

Parent Material: Sand dunes

Soil Texture: sand

This alliance was sampled in the Monocline Ridge watershed within the Monocline Ridge portion of the study area.

Samples used to describe alliance: (n=1)

CCBLM475

Rank: G4S4 (Alliance)

**GLOBAL DISTRIBUTION** 

Transmontane CA, Inter-West

REFERENCES CITED

Sawyer and Keeler-Wolf 1995

# Achnatherum hymenoides Alliance

Stratum	Code	Species Name	Con	Avg	Min	Max
Shrub	ATSP	Atriplex spinifera	100	0.2	0.2	0.2
Herb	ERCI6	Erodium cicutarium	100	40.0	40	40
	ACHY	Achnatherum hymenoides	100	12.0	12	12
	BRDI3	Bromus diandrus	100	5.0	5	5
	LEGLG	Lessingia glandulifera var. glandulifera	100	2.0	2	2
	BRMA3	Bromus madritensis	100	1	1	1
	AMME	Amsinckia menziesii	100	0.2	0.2	0.2
	ERAN3	Eriogonum angulosum	100	0.2	0.2	0.2
	LOWR2	Lotus wrangelianus	100	0.2	0.2	0.2
	MADIA	Madia	100	0.2	0.2	0.2
	OEDEC2	Oenothera deltoides subsp. cognata	100	0.2	0.2	0.2
	RUHY	Rumex hymenosepalus	100	0.2	0.2	0.2
	URLI5	Uropappus lindleyi	100	0.2	0.2	0.2
	VUMY	Vulpia myuros	100	0.2	0.2	0.2

# Carex sp.-Juncus mexicanus-Leymus triticoides Association Sedge sp. - Mexican Rush - Creeping Ryegrass Association

# LOCAL VEGETATION DESCRIPTION

Stands of *Carex sp.-Juncus mexicanus-Leymus triticoides* form an intermittent to continuous herbaceous layer (60-75%, mean 65%) at 0-1m tall, where *Carex sp.* is dominant and *Juncus mexicanus* and *Leymus triticoides* are sub-dominant. The shrub layer is open (0-0.2%, mean 0.1%) at 0.5-1m tall. Total vegetation cover is 60-75%, mean 65%.

In this association, *Juncus mexicanus* and *Leymus triticoides* characteristically occur as subdominants while one of two *Carex* occurs as the dominant herb species, including *Carex* (*praegracilis*) or *C. serratodens*. Native herbs *Achillea millefolium*, *Zigadenus venenosus* var. *venenosus*, *Asclepias fascicularis*, *Verbena lasiostachys*, and *Hypericum formosum* var. *scouleri* may occur in the herb layer at low cover. *Chrysothamnus nauseosus* subsp. *mohavensis* and *Baccharis pilularis* occur occasionally in the shrub layer at trace cover.

Solidago guiradonis, a CNPS list 4 species, was found on 1 of 3 stands sampled.

# LOCAL ENVIRONMENTAL DESCRIPTION

Elevation: mid, range 3578-4393ft, mean 4103ft

Aspect: none/flat or NW

Slope: flat to gentle, range 0-3 degrees, mean 1.3 degrees Topography: flat to concave; bottom to upper slopes

Small Rock Cover: range 0-5%, mean 2% Large Rock Cover: range 0-0%, mean 0.1% Litter Cover: range 73.8-90%, mean 81.3% Bare Ground: range 5-20%, mean 11.7% Parent Material: serpentine or sedimentary

Soil Texture: moderately fine sandy clay loam, moderately fine silty clay loam

This association was sampled in the Clear Creek watershed within the Serpentine and Western Non-Serpentine portions of the study area.

Samples used to describe association: (n=3)

CCBLM010, CCBLM015, CCBLM205

Rank: G3S3?

#### **GLOBAL DISTRIBUTION**

Probably scattered throughout most regions of CA

#### REFERENCES CITED

Holland 1986

# Carex sp.-Juncus mexicanus-Leymus triticoides Association

Stratum	Code	Species Name	Con	Avg	Min	Max
Shrub	BAPI	Baccharis pilularis	33	0.1	0.2	0.2
	CHNAM	Chrysothamnus nauseosus subsp. mohavensis	33	0.1	0.2	0.2
Herb	CAREX	Carex (praegracilis)	100	40.3	1	60
	JUME4	Juncus mexicanus	100	10.0	5	15
	LETR5	Leymus triticoides	100	5.7	2	10
	ACMI2	Achillea millefolium	67	3.7	3	8
	ZIVEV	Zigadenus venenosus var. venenosus	67	1.1	0.2	3
	ASFA	Asclepias fascicularis	67	0.7	1	1
	VELA	Verbena lasiostachys	67	0.7	1	1
	HYFOS	Hypericum formosum var. scouleri	67	0.4	0.2	1
	CASE2	Carex serratodens	33	5.0	15	15
	ARDO3	Artemisia douglasiana	33	0.3	1	1
	BRHO2	Bromus hordeaceus	33	0.3	1	1
	MIGU	Mimulus guttatus	33	0.3	1	1
	SOOL	Sonchus oleraceus	33	0.3	1	1
	CIVU	Cirsium vulgare	33	0.1	0.2	0.2
	CRASS	Crassula	33	0.1	0.2	0.2
	ELGL	Elymus glaucus	33	0.1	0.2	0.2
	ELMU3	Elymus multisetus	33	0.1	0.2	0.2
	GAAN	Galium andrewsii	33	0.1	0.2	0.2
	POGLG4	Potentilla glandulosa subsp. glandulosa	33	0.1	0.2	0.2
	SOGU	Solidago guiradonis	33	0.1	0.2	0.2
	VUMY	Vulpia myuros	33	0.1	0.2	0.2
Cryptogam	MOSS	Moss	33	3.3	10	10

# **Eleocharis macrostachya Alliance** (no association defined) **Pale Spikerush Alliance**

# LOCAL VEGETATION DESCRIPTION

Stands of *Eleocharis macrostachya* form an open to continuous herbaceous layer (20-70%, mean 45%) at 0-0.5m tall, where *Eleocharis macrostachya* dominates. The shrub layer is open (0-0.2%, mean 0.1%) at 1-2m tall. Total vegetation cover is 20-70%, mean 45%.

In this alliance, *Eleocharis macrostachya* is the sole dominant herb species, though other wetland species intermix at low cover such as *Juncus mexicanus*, *Eleocharis acicularis* var. *bella*, and *Solidago guiradonis*. *Chrysothamnus nauseosus* subsp. *mohavensis* may be present at trace cover in the shrub overstory. Stands occur in seeps and periodically flooded pools (e.g., Spanish Lakes).

Solidago guiradonis, a CNPS list 4 species, was found on 1 of 2 stands sampled.

# LOCAL ENVIRONMENTAL DESCRIPTION

Elevation: mid, range 3600-4637ft, mean 4119ft

Aspect: none/flat

Slope: flat to gentle, range 0-1 degrees, mean 0.5 degrees

Topography: flat or concave; bottom to mid slopes

Small Rock Cover: range 1-5%, mean 3% Large Rock Cover: range 0.2-0%, mean 0.2% Litter Cover: range 0.2-73%, mean 36.6% Bare Ground: range 21-90%, mean 55.5%

Parent Material: serpentine Soil Texture: unknown

This alliance was sampled in the Arroyo Leona and Clear Creek watersheds within the Serpentine portion of the study area.

#### Samples used to describe alliance: (n=2)

CCBLM162, CCBLM228

Rank: G4S4 (Alliance)

# **GLOBAL DISTRIBUTION**

Cismontane CA, Transmontane CA

#### **REFERENCES CITED**

Klein and Evens 2005, Potter 2003, Sawyer and Keeler-Wolf 1995

# Eleocharis macrostachya Alliance

Stratum	Code	Species Name	Con	Avg	Min	Max
Shrub	CHNAM	Chrysothamnus nauseosus subsp. mohavensis	100	0.2	0.2	0.2
	ERCO25	Eriophyllum confertiflorum	50	0.1	0.2	0.2
Herb	ELMA5	Eleocharis macrostachya	100	44.0	15	73
	JUME4	Juncus mexicanus	50	3.0	6	6
	ELACB	Eleocharis acicularis var. bella	50	1	2	2
	SOGU	Solidago guiradonis	50	0.5	1	1
	EPMI	Epilobium minutum	50	0.1	0.2	0.2
	ERIOG	Eriogonum	50	0.1	0.2	0.2
	LOTUS	Lotus (argophyllus)	50	0.1	0.2	0.2
	MAFL	Malacothrix floccifera	50	0.1	0.2	0.2
	MIGU	Mimulus guttatus	50	0.1	0.2	0.2
	PHAU7	Phragmites australis	50	0.1	0.2	0.2

# **Elymus multisetus Alliance** (no association defined) **Big Squirreltail Alliance**

# LOCAL VEGETATION DESCRIPTION

In one stand of *Elymus multisetus*, the herbaceous layer is intermittent (45%) at 0-0.5m tall, where *Elymus multisetus* dominates. The shrub layer is open (1%) with low shrubs at 0-0.5m and tall shrubs at 1-2m tall. Trees occur as emergents (1%) at 10-15m tall. Total vegetation cover is 47%.

In one stand of this alliance, *Elymus multisetus* is the dominant herb. Other grass species occur as subdominants such as native *Melica torreyana* and non-native *Bromus madritensis*. Tree *Pinus sabiniana* occurs as an emergent at trace cover, and shrubs *Chrysothamnus nauseosus* var. *mohavensis* and *Cercocarpus betuloides* are present also at trace cover

# LOCAL ENVIRONMENTAL DESCRIPTION

Elevation: mid, 3448ft

Aspect: NW

Slope: somewhat steep, 22 degrees Topography: convex; upper slope

Small Rock Cover: 20% Large Rock Cover: 2% Litter Cover: 33% Bare Ground: 40%

Parent Material: serpentine Soil Texture: fine sandy clay

This alliance was sampled in the Byles Canyon watershed within the Serpentine portion of the study area

Samples used to describe alliance: (n=1)

CCBLM144

Rank: G4S4 (Alliance)

**GLOBAL DISTRIBUTION** 

Central Coast

**REFERENCES CITED**Evens and San 2004

# Elymus multisetus Alliance

•							
	Stratum	Code	Species Name	Con	Avg	Min	Max
	<b>Tree Overstory</b>	PISA2-t	Pinus sabiniana	100	1	1	1
	Shrub	CHNAM	Chrysothamnus nauseosus subsp. mohavensis	100	1	1	1
		CEBE3	Cercocarpus betuloides	100	0.2	0.2	0.2
	Herb	ELMU3	Elymus multisetus	100	32.0	32	32
		METO	Melica torreyana	100	10.0	10	10
		BRMA3	Bromus madritensis	100	3.0	3	3
		BRDI3	Bromus diandrus	100	1	1	1
		BRHO2	Bromus hordeaceus	100	1	1	1
		ESCA2	Eschscholzia californica	100	1	1	1
		AVENA	Avena	100	0.2	0.2	0.2
		BRAR3	Bromus arenarius	100	0.2	0.2	0.2
		EREL6	Eriogonum elongatum	100	0.2	0.2	0.2
		ERCA14	Erysimum capitatum	100	0.2	0.2	0.2
		FRITI	Fritillaria	100	0.2	0.2	0.2
		HOMUL	Hordeum murinum subsp. Ieporinum	100	0.2	0.2	0.2
		LASE	Lactuca serriola	100	0.2	0.2	0.2
		MECA2	Melica californica	100	0.2	0.2	0.2
		VUMI	Vulpia microstachys	100	0.2	0.2	0.2

# Eriogonum nudum var. indictum-Eriogonum vestitum Association Nude Buckwheat - Idria Buckwheat Association

#### LOCAL VEGETATION DESCRIPTION

Stands of *Eriogonum nudum* var. *indictum-Eriogonum vestitum* form an open herbaceous layer (7-30%, mean 17.6%) at 0-0.5m tall, where *Eriogonum nudum* var. *indictum* dominates. The shrub layer is open (0-4%, mean 1.4%) at 0-2m tall. Total vegetation cover is 7-30%, mean 18.4%.

In this association, various forbs and grasses intermix in the herb overstory, especially native species. *Eriogonum nudum* var. *indictum* is the dominant species at high cover and *Eriogonum vestitum* is a characteristic species at trace cover. Non-natives species such as *Bromus madritensis* and *Erodium cicutarium* occur at low to high cover. Shrubs such as *Gutierrezia californica*, *Eriogonum fasciculatum* var. *polifolium*, and *Atriplex spinifera* may occur at trace cover.

*Eriogonum nudum* var. *indictum* and *Eriogonum vestitum* are CNPS list 4 species. Both species were found on all 5 stands sampled.

#### LOCAL ENVIRONMENTAL DESCRIPTION

Elevation: low, range 1249-1960ft, mean 1731ft

Aspect: SW, SE, variable

Slope: somewhat steep to steep, range 25-45 degrees, mean 34 degrees

Topography: undulating or convex; lower to upper slopes

Small Rock Cover: range 10-75%, mean 27% Large Rock Cover: range 0-5%, mean 1.4% Litter Cover: range 0.2-1%, mean 0.4% Bare Ground: range 20-89%, mean 69%

Parent Material: most often sedimentary, infrequently slate

Soil Texture: most often moderately fine sandy clay loam, less often moderately fine clay loam

This association was sampled in the Canada Azul, Foot Hill and Monocline Ridge watersheds within the Eastern Non-Serpentine and Monocline Ridge portions of the study area.

# Samples used to describe association: (n=5)

CCBLM084, CCBLM474, CCBLM496, CCBLM499, CCBLM502

Rank: G2S2

#### **GLOBAL DISTRIBUTION**

Inner Central Coast - only known from this study area but potentially found in other areas

#### REFERENCES CITED

No reference citations

# Eriogonum nudum var. indictum-Eriogonum vestitum Association

Stratum	Code	Species Name	Con	Avg	Min	Max
Shrub	GUCA	Gutierrezia californica	60	1.4	1	4
	ERFAP	Eriogonum fasciculatum var. polifolium	60	0.1	0.2	0.2
	ATSP	Atriplex spinifera	20	0.0	0.2	0.2
Herb	ERNUI	Eriogonum nudum var. indictum	100	13.6	5	20
	BRMA3	Bromus madritensis	100	4.6	0.2	15
	ERVE4	Eriogonum vestitum	100	0.4	0.2	1
	ERCI6	Erodium cicutarium	60	0.1	0.2	0.2
	VUMY	Vulpia myuros	40	0.4	1	1
	AVENA	Avena	40	0.2	0.2	1
	ESCA	Eschscholzia caespitosa	40	0.1	0.2	0.2
	ACSP12	Achnatherum speciosum	20	0.0	0.2	0.2
	AMME	Amsinckia menziesii	20	0.0	0.2	0.2
	LENI	Lepidium nitidum	20	0.0	0.2	0.2
	SACO6	Salvia columbariae	20	0.0	0.2	0.2
	STEPH	Stephanomeria	20	0.0	0.2	0.2
	VUMI	Vulpia microstachys	20	0.0	0.2	0.2

# Juncus mexicanus Association Mexican Rush Association

#### LOCAL VEGETATION DESCRIPTION

Stands of *Juncus mexicanus* form an intermittent to continuous herbaceous layer (65-83%, mean 74%) at 0-0.5m tall, where *Juncus mexicanus* dominates. The shrub layer is open (0-2%, mean 1%) at low: 0-0.5, tall: 2-5m tall. Trees may occur as emergents (0-2% cover, mean 1%) at 5-10m tall. Total vegetation cover is 65-83%, mean 74%.

In this association, *Juncus mexicanus* is the sole dominant species, though a diverse variety of other wetland native and non-native species occupy the herb overstory at low cover. Tree *Pinus sabiniana* and shrubs *Juniperus californica* and *Rhamnus tomentella* may occur in the overstory at trace cover.

# LOCAL ENVIRONMENTAL DESCRIPTION

Elevation: mid, range 4006-4393ft, mean 4200ft

Aspect: none/flat and SW

Slope: flat, gentle to somewhat steep, range 1-15 degrees, mean 8 degrees

Topography: flat, concave; mid to upper slopes Small Rock Cover: range 5-7%, mean 5.8% Large Rock Cover: range 0-0%, mean 0.2% Litter Cover: range 45-78%, mean 61.5% Bare Ground: range 10.4-45%, mean 27.7% Parent Material: serpentine, sedimentary

Soil Texture: moderately fine sandy clay loam, fine silty clay

This association was sampled in the Clear Creek and Duckworth Canyon watersheds within the Eastern Non-Serpentine and Serpentine portions of the study area.

# Samples used to describe association: (n=2)

CCBLM009, CCBLM256

Rank: G5S5

# **GLOBAL DISTRIBUTION**

California, including the Great Central Valley, Mojave Desert, Central Coast Ranges, and Peninsular Ranges

# **REFERENCES CITED**

Evens and San In publication, Thomas et al. 2004, CDFG 2000, Manning and Padgett 1995

# Juncus mexicanus Association

ncus mexicanus r			_	_		
Stratum	Code	Species Name	Con	Avg	Min	Max
Tree Overstory	PISA2-t	Pinus sabiniana	50	1	2	2
Shrub	JUCA7	Juniperus californica	50	0.5	1	1
	RHTO6	Rhamnus tomentella	50	0.1	0.2	0.2
Herb	JUME4	Juncus mexicanus	100	62.5	45	80
	EPILO	Epilobium	50	4.0	8	8
	ACMI2	Achillea millefolium	50	1.5	3	3
	CAREX2	Carex	50	1	2	2
	ELMA5	Eleocharis macrostachya	50	1	2	2
	HEPU2	Helenium puberulum	50	1	2	2
	JUXI	Juncus xiphioides	50	1	2	2
	LETR5	Leymus triticoides	50	1	2	2
	LOPU3	Lotus purshianus	50	1	2	2
	GNPA	Gnaphalium palustre	50	0.5	1	1
	POMO5	Polypogon monspeliensis	50	0.5	1	1
	AGOSE	Agoseris	50	0.1	0.2	0.2
	ASFA	Asclepias fascicularis	50	0.1	0.2	0.2
	AVENA	Avena	50	0.1	0.2	0.2
	HOBR2	Hordeum brachyantherum	50	0.1	0.2	0.2
	HYFOS	Hypericum formosum var. scouleri	50	0.1	0.2	0.2
	LASE	Lactuca serriola	50	0.1	0.2	0.2
	MIGU	Mimulus guttatus	50	0.1	0.2	0.2
	PHAQ	Phalaris aquatica	50	0.1	0.2	0.2
	PHYLA	Phyla	50	0.1	0.2	0.2
	TYDO	Typha domingensis	50	0.1	0.2	0.2
	VELA	Verbena lasiostachys	50	0.1	0.2	0.2
	ZIVEV	Zigadenus venenosus var. venenosus	50	0.1	0.2	0.2

# Phragmites australis Alliance (no association defined)

# **Common Reed Alliance**

# LOCAL VEGETATION DESCRIPTION

In one stand of *Phragmites australis* alliance, the herbaceous layer is continuous (70%) at 2-5m tall, where *Phragmites australis* dominates. The shrub layer is open (5%) at 1-2m tall. Trees may occur as emergents (0.4%) with hardwoods at 10-15m tall and conifers at 5-10m tall. Total vegetation cover is 72%.

In one stand of this alliance, the dominant species in the herb layer is *Phragmites australis* while sub-dominant herbs include wetland species *Eleocharis macrostachya, Solidago guiradonis,* and *Juncus mexicanus.* Trees *Salix laevigata* and *Pinus sabiniana* and shrub *Chrysothamnus nauseosus* subsp. *mohavensis* also occur at trace cover.

Solidago guiradonis, a CNPS list 4 species, was found in the one stand sampled.

# LOCAL ENVIRONMENTAL DESCRIPTION

Elevation: mid, 3573ft Aspect: none/flat Slope: flat, 0 degrees Topography: flat; mid slope Small Rock Cover: 1%

Large Rock Cover: 0% Litter Cover: 74% Bare Ground: 20%

Parent Material: serpentine Soil Texture: unknown

This alliance was sampled in the Clear Creek watershed in the Serpentine portion of the study area.

# Samples used to describe alliance: (n=1)

CCBLM227

Rank: G5S5 (Alliance)

# **GLOBAL DISTRIBUTION**

Cismontane California, Transmontane CA, North America

#### **REFERENCES CITED**

NatureServe 2005, Sawyer and Keeler-Wolf 1995

# Phragmites australis Alliance

Stratum	Code	Species Name	Con	Avg	Min	Max
Tree Overstory	PISA2-t	Pinus sabiniana	100	0.2	0.2	0.2
	SALA3-t	Salix laevigata	100	0.2	0.2	0.2
Shrub	CHNAM	Chrysothamnus nauseosus subsp. mohavensis	100	5.0	5	5
Herb	PHAU7	Phragmites australis	100	52.0	52	52
	ELMA5	Eleocharis macrostachya	100	25.0	25	25
	SOGU	Solidago guiradonis	100	8.0	8	8
	JUME4	Juncus mexicanus	100	2.0	2	2

# Rumex hymenosepalus Alliance (no association defined) Wild Rhubarb Alliance

# LOCAL VEGETATION DESCRIPTION

In one stand of *Rumex hymenosepalus* Alliance the herbaceous layer is open (15%) at 0-0.5m tall, where *Rumex hymenosepalus* is abundant. The shrub layer is open (0.2%) at 0.5-1m tall. Total vegetation cover is 15%.

In one stand of this alliance, *Ambrosia acanthicarpa* co-dominates with *Rumex hymenosepalus*. Other native and non-native herbs intermix at trace cover (see species table). It occurs along undulating sand dunes.

# LOCAL ENVIRONMENTAL DESCRIPTION

Elevation: low, 1577ft

Aspect: SE

Slope: moderate, 6 degrees Topography: undulating; top slope

Small Rock Cover: 0% Large Rock Cover: 0% Litter Cover: 0.2% Bare Ground: 94% Parent Material: dune Soil Texture: sand

This alliance was sampled in the Monocline Ridge watershed within the Monocline Ridge portion of the study area.

# Samples used to describe alliance: (n=1)

CCBLM476

Rank: G2S2 (Alliance)

# **GLOBAL DISTRIBUTION**

Inner Central Coast - only known from this study area but potentially found in other areas

# **REFERENCES CITED**

No reference citations

# Rumex hymenosepalus Alliance

Stratum	Code	Species Name	Con	Avg	Min	Max
Herb	RUHY	Rumex hymenosepalus	100	8.0	8	8
	AMAC2	Ambrosia acanthicarpa	100	5.0	5	5
	AMME	Amsinckia menziesii	100	0.2	0.2	0.2
	BRDI3	Bromus diandrus	100	0.2	0.2	0.2
	BRMA3	Bromus madritensis	100	0.2	0.2	0.2
	ERPL2	Eriastrum pluriflorum	100	0.2	0.2	0.2
	SATR12	Salsola tragus	100	0.2	0.2	0.2

# Typha latifolia Association Broad-leafed Cattail Association

# LOCAL VEGETATION DESCRIPTION

Stands of *Typha latifolia* form an open to continuous herbaceous layer (23-80%, mean 51.5%) at 1-2m tall, where *Typha latifolia* dominates. The shrub layer is open (1-4%, mean 2.5%) at low: 1-2, tall: 1-5m tall. Trees may occur as emergents (0-0% cover, mean 0.1%) at 10-15m tall. Total vegetation cover is 25-80%, mean 52.5%.

In this association, *Typha latifolia* is dominant in the herbaceous overstory while a variety of other wetland species occur as sub-dominants, including *Juncus mexicanus*, *Stachys pycnantha*, and *Carex serratodens*. *Populus fremontii*, *Sequoia sempervirens*, *Pinus sabiniana*, and *Tamarix* sp. occur in the tree layer at sparse cover. *Chrysothamnus nauseosus* spp. *mohavensis*, *Rhamnus tomentella*, and *Sambucus mexicana* are examples of shrubs that may intermix at sparse cover.

# LOCAL ENVIRONMENTAL DESCRIPTION

Elevation: low to mid, range 2974-4767ft, mean 3871ft

Aspect: none/flat Slope: flat, 0 degrees

Topography: flat; mid to upper slopes

Small Rock Cover: range 0-5%, mean 2.5% Large Rock Cover: range 0-0%, mean 0% Litter Cover: range 5-70%, mean 37.5% Bare Ground: range 20-90%, mean 55% Parent Material: sedimentary, serpentine Soil Texture: medium silt, fine silty clay

This alliance was sampled in the Arroyo Leona and Byles Canyon watersheds within the Serpentine and Western Non-Serpentine portions of the study area.

Samples used to describe association: (n=2)

CCBLM150, CCBLM346

Rank: G5S5

# **GLOBAL DISTRIBUTION**

Cismontane CA, Transmontane CA, North America

#### **REFERENCES CITED**

NatureServe 2005, Sawyer and Keeler-Wolf 1995, Holland 1986

# Typha latifolia Association

Stratum	Code	Species Name	Con	Avg	Min	Max
Tree Overstory	PISA2-t	Pinus sabiniana	50	0.1	0.2	0.2
	POFR2-t	Populus fremontii	50	0.1	0.2	0.2
	SESE3	Sequoia sempervirens	50	0.1	0.2	0.2
Tree Understory	TAMAR2	Tamarix	50	2.0	4	4
Shrub	CHNAM	Chrysothamnus nauseosus subsp. mohavensis	50	0.5	1	1
	BASA4	Baccharis salicifolia	50	0.1	0.2	0.2
	RHTO6	Rhamnus tomentella	50	0.1	0.2	0.2
	SALA6-m	Salix lasiolepis	50	0.1	0.2	0.2
	SAME5	Sambucus mexicana	50	0.1	0.2	0.2
Herb	TYLA	Typha latifolia	100	51.5	23	80
	JUME4	Juncus mexicanus	50	1	2	2
	STPY	Stachys pycnantha	50	0.5	1	1
	ACMI2	Achillea millefolium	50	0.1	0.2	0.2
	CASE2	Carex serratodens	50	0.1	0.2	0.2
	CHENO	Chenopodium	50	0.1	0.2	0.2
	JUXI	Juncus xiphioides	50	0.1	0.2	0.2
	LETR5	Leymus triticoides	50	0.1	0.2	0.2
	POMO5	Polypogon monspeliensis	50	0.1	0.2	0.2
	SIBE	Sisyrinchium bellum	50	0.1	0.2	0.2

#### Upland Annual-Perennial Herbaceous Habitat (no association defined)

# LOCAL VEGETATION DESCRIPTION

Stands of Upland Annual-Perennial Herb Habitat form an open to continuous herbaceous layer (1-95%, mean 51.1%) at 0-0.5m tall, where annual species are usually most abundant and include *Avena* and *Bromus* species. The shrub layer is open (0-7%, mean 2.1%) with low shrubs at 0-2m and tall shrubs at 0-10m tall. Trees occur infrequently as emergents (0-6% cover, mean 0.6%) with hardwoods at 5-10m tall and with conifers at 5-20m tall. Total vegetation cover is 3-95%, mean 52.6%.

In this habitat, grasses may be most abundant and most frequent in the herb layer. Non-native species *Bromus hordeaceus, Bromus madritensis*, and *Avena* spp. and native species *Poa secunda* are often present. Other native grasses may occur including *Vulpia microstachys, Elymus multisetus*. Trees and shrubs occur in sparse cover and include *Quercus douglasii, Pinus sabiniana, Juniperus californica*, and *Gutierrezia californica*.

In the year in which the stands were sampled, low rainfall and unseasonably early warm weather reduced the occurrence and development of herbs in the study area. Further data in more phenologically active time periods (early spring and summer) are needed to classify this habitat into more specific alliances and associations.

Calystegia collina subsp. venusta, a CNPS list 4 species, was found on 1 of 18 stands. Camissonia benitensis, a CNPS list 1B species, was found on 1 of 18 stands sampled.

# LOCAL ENVIRONMENTAL DESCRIPTION

Elevation: low to mid, range 1326-4858ft, mean 3314ft

Aspect: all aspects including none/flat

Slope: flat to steep, range 0-30 degrees, mean 12.8 degrees

Topography: most often undulating, less often flat or convex; lower to top slopes

Small Rock Cover: range 0.2-60%, mean 17.9% Large Rock Cover: range 0-60%, mean 5.4% Litter Cover: range 0.2-89%, mean 37.4% Bare Ground: range 3-90%, mean 35.1%

Parent Material: most often sedimentary, less often serpentine or slate

Soil Texture: varies from coarse loamy sand to fine silty clay

This habitat was sampled in the Arroyo Leona, Byles Canyon, Clear Creek, Duckworth Canyon, Foot Hill, Hernandez Reservoir, Larious Canyon, Monocline Ridge, Ne Hi Canyon and Upper White Creek watersheds within all portions (Serpentine, Non-Serpentine, and Monocline Ridge) of the study area.

# Samples used to describe association: (n=18)

CCBLM008, CCBLM014, CCBLM078, CCBLM079, CCBLM125, CCBLM152, CCBLM182, CCBLM206, CCBLM229, CCBLM272, CCBLM347, CCBLM352, CCBLM441, CCBLM455, CCBLM490, CCBLM491, CCBLM494, CCBLM498

Rank: G2S2 to G4S4 (Habitat)

# **GLOBAL DISTRIBUTION**

Scattered throughout most regions of CA

#### REFERENCES CITED

Klein and Evens 2005, Holland 1986

**Upland Annual-Perennial Herbaceous Habitat** (no association defined)

Stratum	Code	Species Name	Con	Avg	Min	Max
<b>Tree Overstory</b>	QUDO-t	Quercus douglasii	17	0.5	1	6
	PISA2-t	Pinus sabiniana	11	0.1	0.2	1
Shrub	JUCA7	Juniperus californica	39	0.5	0.2	5
	GUCA	Gutierrezia californica	33	0.3	0.2	2
	QUJO3	Quercus john-tuckeri	17	0.2	0.2	2
	ERCO25	Eriophyllum confertiflorum	17	0.1	0.2	2
	ERLI6	Ericameria linearifolia	17	0.1	0.2	1
	ADFA	Adenostoma fasciculatum	11	0.1	0.2	1
	CECU	Ceanothus cuneatus	11	0.1	0.2	1
	ISME5	Isocoma menziesii	11	0.1	0.2	1
	ATSP	Atriplex spinifera	11	0.0	0.2	0.2
	ERFAF2	Eriogonum fasciculatum var. foliolosum	11	0.0	0.2	0.2
	YUWH	Yucca whipplei	11	0.0	0.2	0.2
Herb	BRHO2	Bromus hordeaceus	89	10.9	0.2	40
	BRMA3	Bromus madritensis	83	10.9	0.2	95
	POSE	Poa secunda	61	1.4	0.2	13
	AVENA	Avena	50	12.4	0.2	70
	VUMY	Vulpia myuros	50	3.0	0.2	35
	ERCI6	Erodium cicutarium	44	2.7	1	20
	VUMI	Vulpia microstachys	39	0.3	0.2	2
	BRAR3	Bromus arenarius	33	1.7	0.2	11
	BRDI3	Bromus diandrus	28	1.2	0.2	20
	ELMU3	Elymus multisetus	28	0.9	0.2	8
	ACMI2	Achillea millefolium	28	0.4	0.2	3
	AMME	Amsinckia menziesii	28	0.1	0.2	0.2
	MICAC2	Micropus californicus var. californicus	28	0.1	0.2	0.2
	HERBAC	Herbaceous unknown	22	2.5	0.2	25
	CORI2	Cordylanthus rigidus	22	0.2	0.2	3
	CEME2	Centaurea melitensis	22	0.1	0.2	1
	LASE	Lactuca serriola	22	0.1	0.2	1
	LIBI	Linanthus bicolor	22	0.0	0.2	0.2
	NAPU4	Nassella pulchra	22	0.0	0.2	0.2
	LENI	Lepidium nitidum	17	1.3	1	20
	JUME4	Juncus mexicanus	17	0.6	0.2	7
	TRWI3	Trifolium willdenowii	17	0.3	0.2	5
	HEKE	Hemizonia kelloggii	17	0.1	0.2	1
	ERIOG	Eriogonum	17	0.0	0.2	0.2
	GAAN	Galium andrewsii	17	0.0	0.2	0.2

Upland Annual-Perennial Herbaceous Habitat (no association defined)

Stratum	Code	Species Name	Con	Avg	Min	Max
Herb	MECA2	Melica californica	17	0.0	0.2	0.2
пегы			17	0.0		_
	ERBO	Erodium botrys	11	1.7	0.2	30
	ZIVEV	Zigadenus venenosus var. venenosus	11	0.6	3	8
	PLER3	Plantago erecta	11	0.3	0.2	6
	MICRO6	Microseris	11	0.1	0.2	2
	NALE2	Nassella lepida	11	0.1	1	1
	ERSE3	Eremocarpus setigerus	11	0.1	0.2	1
	HOBR2	Hordeum brachyantherum	11	0.1	0.2	1
	VIPUQ	Viola purpurea subsp. quercetorum	11	0.1	0.2	1
	ACSP12	Achnatherum speciosum	11	0.0	0.2	0.2
	ESCA	Eschscholzia caespitosa	11	0.0	0.2	0.2
	TRLA4	Trichostema lanceolatum	11	0.0	0.2	0.2
	VELA	Verbena lasiostachys	11	0.0	0.2	0.2

# Serpentine Vernal Pool Habitat (placeholder)

# LOCAL VEGETATION DESCRIPTION

Stands of Vernal Pools form an open to continuous herbaceous layer at 0-0.5m tall, where annual and perennial species occur. The shrub layer and tree layer are absent. Total vegetation is variable in cover, depending on time of year and amount of winter rainfall.

In this habitat, graminoids and forbs are most common, including native species of *Eleocharis* acicularis var. bella, *Eleocharis* macrostachya, *Eryngium* vaseyi, *Psilocarphus* brevissimus var. brevissimus, and *Psilocarphus* tenellus. Non-native species are usually absent.

In the year in which the stands were sampled, low rainfall and unseasonably early warm weather reduced the occurrence and development of herbs in the study area. Further data in more phenologically active time periods (early spring and summer) are needed to classify this habitat into a more specific floristic classification.

# LOCAL ENVIRONMENTAL DESCRIPTION

Elevation: mid, 4630 - 4740ft Aspect: none/flat, S, or SE

Slope: flat, concave

Topography: gentle; ridge tops Small Rock Cover: no data Large Rock Cover: no data Litter Cover: no data Bare Ground: data Parent Material: no data

Soil Texture: rocky, silty/clayey

This habitat is found on serpentine substrate in at least four different areas of the Spanish Lakes.

# Samples used to describe association: (n=0)

Rank: G2S2 (Habitat)

# **GLOBAL DISTRIBUTION**

Unique upper elevation vernal pools in the montane Central Coast Ranges region

# **REFERENCES CITED**

Hopkins and Silverman 2004

# Vulpia microstachys-Plantago erecta Herbaceous Association Small Fescue - California Plantain Herbaceous Association

# LOCAL VEGETATION DESCRIPTION

In one stand of *Vulpia microstachys-Plantago erecta* Association, the herbaceous layer is continuous (70%) at 0-0.5m tall, where *Vulpia microstachys* and *Plantago erecta* co-dominate. The shrub layer is open (2%) at low: 0-0.5, tall: 2-5m tall. Total vegetation cover is 72%.

In the one stand sampled, native herbs *Vulpia microstachys* and *Plantago erecta* co-dominate with non-native grasses *Bromus hordeaceus* and *Bromus madritensis* in the herbaceous layer. Shrubs (e.g., *Gutierrezia californica* and *Chrysothamnus nauseosus* subsp. *mohavensis*) occur in the overstory at trace cover.

# LOCAL ENVIRONMENTAL DESCRIPTION

Elevation: mid, 3109ft

Aspect: SE

Slope: moderate, 14 degrees Topography: convex; mid-slope

Small Rock Cover: 0% Large Rock Cover: 0% Litter Cover: 28% Bare Ground: 70%

Parent Material: sedimentary Soil Texture: fine silty clay

This association was sampled in the Ne Hi Canyon watershed within the Eastern Non-Serpentine portion of the study area.

Samples used to describe association: (n=1)

CCBLM437

Rank: G4S4

**GLOBAL DISTRIBUTION** 

Central Coast

REFERENCES CITED Evens and San 2004

# Vulpia microstachys-Plantago erecta Herbaceous Association

Stratum	Code	Species Name	Con	Avg	Min	Max
Shrub	CHNAM	Chrysothamnus nauseosus subsp. mohavensis	100	1	1	1
	GUCA	Gutierrezia californica	100	1	1	1
	ERFAF2	Eriogonum fasciculatum var. foliolosum	100	0.2	0.2	0.2
	JUCA7	Juniperus californica	100	0.2	0.2	0.2
	QUJO3	Quercus john-tuckeri	100	0.2	0.2	0.2
Herb	PLER3	Plantago erecta	100	25.0	25	25
	VUMI	Vulpia microstachys	100	25.0	25	25
	BRHO2	Bromus hordeaceus	100	20.0	20	20
	BRMA3	Bromus madritensis	100	20.0	20	20
	AVENA	Avena	100	5.0	5	5
	AMME	Amsinckia menziesii	100	0.2	0.2	0.2
Epiphyte	PHJU	Phoradendron juniperinum	100	0.2	0.2	0.2

#### **ROCK OUTCROPS AND BARRENS**

# Lichen-Moss Habitat (no association defined)

#### LOCAL VEGETATION DESCRIPTION

Stands of *Lichen-Moss* form an open herbaceous layer (0-3%, mean 1.5%) at 0-0.5m tall, and *Lichen* and *Moss* co-dominate in a non-vascular layer covering rocks (60-86%, mean 73%). The shrub layer is open (1-1%, mean 1%) at 0-1m tall. Total vegetation cover is 60-86, mean 73%.

Various species of lichens and mosses are the predominant form of vegetation, which are covering small outcrops of rocks. Shrub species occur in the stands at sparse cover, such as *Ericameria cuneata* var. spathulata, *Eriodictyon californicum*, and *Yucca whipplei*. Herb species also occur at sparse cover, such as *Elymus multisetus*, *Pellaea mucronata*, and *Salvia columbariae*.

Monardella antonina subsp. benitensis, a CNPS list 4 species, was found on 1 of 2 stands sampled.

#### LOCAL ENVIRONMENTAL DESCRIPTION

Elevation: mid, range 3260-3937ft, mean 3599ft

Aspect: variable, NE

Slope: steep, range 40-40 degrees, mean 40 degrees Topography: convex or undulating; mid to upper slopes

Small Rock Cover: range 0-35%, mean 17.5% Large Rock Cover: range 40-60%, mean 50%

Litter Cover: range 0-0%, mean 0.1% Bare Ground: range 0-1%, mean 0.5% Parent Material: serpentine, sedimentary

Soil Texture: unknown

This habitat was sampled in the Domengine Creek and Larious Canyon watersheds within the Eastern Non-Serpentine and Serpentine portions of the study area.

# Samples used to describe association: (n=2)

CCBLM208, CCBLM411

Rank: Unknown

# **GLOBAL DISTRIBUTION**

Inner Central Coast - only known from this study area but potentially found in other areas

#### REFERENCES CITED

No reference citations

Lichen-Moss Habitat (no association defined)

	`	,				
Stratum	Code	Species Name	Con	Avg	Min	Max
Shrub	ERCUS	Ericameria cuneata var. spathulata	50	0.5	1	1
	ERCA6	Eriodictyon californicum	50	0.5	1	1
	YUWH	Yucca whipplei	50	0.5	1	1
	BEAQD	Berberis aquifolium var. dictyota	50	0.1	0.2	0.2
	ERFAF2	Eriogonum fasciculatum var. foliolosum	50	0.1	0.2	0.2
	ERCO25	Eriophyllum confertiflorum	50	0.1	0.2	0.2
	QUDU4	Quercus durata	50	0.1	0.2	0.2
	SAME5	Sambucus mexicana	50	0.1	0.2	0.2
Herb	BRMA3	Bromus madritensis	50	0.5	1	1
	CIOCV	Cirsium occidentale var. venustum	50	0.1	0.2	0.2
	ELMU3	Elymus multisetus	50	0.1	0.2	0.2
	ERIOG	Eriogonum	50	0.1	0.2	0.2
	MOANB	Monardella antonina subsp. benitensis	50	0.1	0.2	0.2
	PEMU	Pellaea mucronata	50	0.1	0.2	0.2
	PHHE2	Phacelia heterophylla	50	0.1	0.2	0.2
	SACO6	Salvia columbariae	50	0.1	0.2	0.2
Cryptogam	LICHEN	Lichen	100	51	36	66
	MOSS	Moss	100	16.0	12	20

# Pinus coulteri Barren Association Coulter Pine Barren Association

# LOCAL VEGETATION DESCRIPTION

Stands of *Pinus coulteri* barren Woodland form an open tree layer (0.2-6%, mean 3.1%) at 5-15m tall. *Pinus coulteri* dominates in the tree overstory at low cover. The shrub layer is open (0.2-0.2%, mean 0.2%) at 0.5-2m tall, and the herbaceous layer is open (0.2%, mean 0.2%) at 0-0.5m tall. Total vegetation cover is 0.2-6%, mean 3.1%.

In this association, *Pinus coulteri* is present at low cover in the tree layer and is regenerating in the understory. *Pinus jeffreyi* may be present at trace cover. The understory is sparse and may include shrub *Rhamnus tomentella* and native grass and forb species *Allium burlewii, Elymus multisetus, Lupinus concinnus*, and *Viola purpurea* subsp. *quercetorum*.

# LOCAL ENVIRONMENTAL DESCRIPTION

Elevation: mid, range 4540-4672ft, mean 4606ft

Aspect: NW. variable

Slope: somewhat steep to steep, range 25-28 degrees, mean 26.5 degrees

Topography: convex or concave; mid to top slopes Small Rock Cover: range 66-77%, mean 71.5% Large Rock Cover: range 0-0.2%, mean 0.1% Litter Cover: range 0.2-2%, mean 1.2% Bare Ground: range 20-28%, mean 23.8%

Parent Material: serpentine Soil Texture: coarse loamy sand

This association was sampled in the Canada Azul and East Fork San Carlos Creek watersheds within the Serpentine portion of the study area.

Samples used to describe association: (n=2)

CCBLM055, CCBLM298

Rank: G2S2

# **GLOBAL DISTRIBUTION**

montane Central Coast Ranges

#### **REFERENCES CITED**

Sawyer and Keeler-Wolf 1995

# Pinus coulteri barren Association

Stratum	Code	Species Name	Con	Avg	Min	Max
Tree Overstory	PICO3-t	Pinus coulteri	100	2.6	0.2	5
	PIJE-t	Pinus jeffreyi	50	0.5	1	1
Tree Understory	PICO3-m	Pinus coulteri	100	0.2	0.2	0.2
	PICO3-I	Pinus coulteri	50	0.1	0.2	0.2
Shrub	RHTO6	Rhamnus tomentella	50	0.1	0.2	0.2
Herb	ALBU	Allium burlewii	50	0.1	0.2	0.2
	ELMU3	Elymus multisetus	50	0.1	0.2	0.2
	ERIOG	Eriogonum	50	0.1	0.2	0.2
	LUCO	Lupinus concinnus	50	0.1	0.2	0.2
	VIPUQ	Viola purpurea subsp. quercetorum	50	0.1	0.2	0.2

# Pinus jeffreyi-Pinus sabiniana Barren Association Jeffrey Pine - Foothill Pine Barren Association

# LOCAL VEGETATION DESCRIPTION

Stands of *Pinus jeffreyi-Pinus sabiniana* barren Woodland form an open tree layer (0.2-5%, mean 3.5%), with conifers at 5-20m tall including *Pinus jeffreyi and Pinus sabiniana*. The shrub layer is open (0.2-10%, mean 3.8%) at low: 1-2, tall: 0-5m tall, and the herbaceous layer is open (0-0.2%, mean 0.0%) at 0-0.5m tall. Total vegetation cover is 1-12%, mean 6.6%.

In this association, *Pinus jeffreyi* and *Pinus sabiniana* occur in the tree overstory at low cover, and they are often regenerating in the understory. *Pinus coulteri* is often present at sparse cover in the tree overstory and is occasionally regenerating in the understory. *Arctostaphylos glauca* and *Arctostaphylos pungens* are often present in the shrub layer at sparse cover. The herb understory is virtually devoid of species, especially by late spring/summer.

# LOCAL ENVIRONMENTAL DESCRIPTION

Elevation: low to mid, range 2579-4990ft, mean 4279ft

Aspect: all aspects (except none/flat)

Slope: somewhat steep, range 15-26 degrees, mean 22 degrees

Topography: most often undulating, less often convex; lower to top slopes

Small Rock Cover: range 30-80%, mean 54.4% Large Rock Cover: range 2-9%, mean 4.9% Litter Cover: range 0.2-5%, mean 2.1% Bare Ground: range 10-65%, mean 36.7%

Parent Material: serpentine

Soil Texture: coarse loamy sand, moderately coarse sandy loam

This association was sampled in the Clear Creek and Sawmill Creek watersheds within the Serpentine portion of the study area.

#### Samples used to describe association: (n=7)

CCBLM072, CCBLM074, CCBLM193, CCBLM224, CCBLM262, CCBLM276, CCBLM293

Rank: G2S2

# **GLOBAL DISTRIBUTION**

montane Central Coast Ranges

#### **REFERENCES CITED**

Sawyer and Keeler-Wolf 1995

# Pinus jeffreyi-Pinus sabiniana Barren Association

Stratum	Code	Species Name	Con	Avg	Min	Max
<b>Tree Overstory</b>	PIJE-t	Pinus jeffreyi	100	1.6	0.2	3
	PISA2-t	Pinus sabiniana	100	1.5	0.2	3
	PICO3-t	Pinus coulteri	57	0.5	0.2	1
Tree Understory	PISA2-m	Pinus sabiniana	71	0.1	0.2	0.2
	PIJE-m	Pinus jeffreyi	57	0.4	0.2	2
	PICO3-m	Pinus coulteri	43	0.1	0.2	0.2
	PIJE-I	Pinus jeffreyi	43	0.1	0.2	0.2
	PISA2-I	Pinus sabiniana	29	0.1	0.2	0.2
Tree Understory	CADE27-I	Calocedrus decurrens	14	0.0	0.2	0.2
Shrub	ARGL4	Arctostaphylos glauca	57	1.7	0.2	5
	ARPU5	Arctostaphylos pungens	57	0.5	0.2	3
	RHTO6	Rhamnus tomentella	43	0.1	0.2	0.2
	SABR2	Salix breweri	43	0.1	0.2	0.2
	QUDU4	Quercus durata	29	0.7	0.2	5
	ADFA	Adenostoma fasciculatum	14	0.0	0.2	0.2
	CHNAM	Chrysothamnus nauseosus subsp. mohavensis	14	0.0	0.2	0.2
	JUCA7	Juniperus californica	14	0.0	0.2	0.2
	RHIL	Rhamnus ilicifolia	14	0.0	0.2	0.2

# Pinus sabiniana-Pinus coulteri Barren Association Foothill Pine - Coulter Pine Barren Association

#### LOCAL VEGETATION DESCRIPTION

Stands of *Pinus sabiniana-Pinus coulteri* barren Woodland form an open tree layer (1-3%, mean 2%), with conifers at 5-15m tall including and *Pinus sabiniana* and *Pinus coulteri*. The shrub layer is open (1-6%, mean 2.5%) at low: 0-0.5, tall: 0.5-2m tall, and the herbaceous layer is sparse (0-0.2%, mean 0.0%) at 0-0.5m tall. Total vegetation cover is 3-7%, mean 4%.

In this association, *Pinus sabiniana* and *Pinus coulteri* occur in the tree overstory at low cover, and they are often regenerating in the understory. *Arctostaphylos glauca* and *Quercus durata* are characteristically present in the shrub understory at sparse cover. The herb layer is sparse and consists of native forbs and grasses, including *Calystegia collina* subsp. *venusta*.

Calystegia collina subsp. venusta, CNPS List 4 species, was found in 2 of the 4 stands sampled. Monardella antonina subsp. benitensis, a CNPS List 4 species, was found in 1 of the 4 stands sampled.

# LOCAL ENVIRONMENTAL DESCRIPTION

Elevation: mid, range 3652-4414ft, mean 3933ft

Aspect: SW, SE, variable

Slope: somewhat steep, range 16-25 degrees, mean 20.3 degrees

Topography: undulating; lower to top slopes Small Rock Cover: range 40-71%, mean 49.2% Large Rock Cover: range 0.2-8%, mean 2.2%

Litter Cover: range 0.2-5%, mean 1.8% Bare Ground: range 21.9-52%, mean 43.1%

Parent Material: serpentine Soil Texture: coarse loamy sand

This association was sampled in the Clear Creek and Sawmill Creek watersheds within the Serpentine portion of the study area.

Samples used to describe association: (n=4) CCBLM119, CCBLM120, CCBLM287, CCBLM312

Rank: G2S2

GLOBAL DISTRIBUTION
montane Central Coast Ranges

#### REFERENCES CITED

Sawyer and Keeler-Wolf 1995

# Pinus sabiniana-Pinus coulteri Barren Association

Stratum	Code	Species Name	Con	Avg	Min	Max
Tree Overstory	PISA2-t	Pinus sabiniana	100	1.3	1	2
	PICO3-t	Pinus coulteri	100	8.0	0.2	1
Tree Understory	PISA2-I	Pinus sabiniana	75	0.2	0.2	0.2
	PISA2-m	Pinus sabiniana	50	0.1	0.2	0.2
	PICO3-m	Pinus coulteri	25	0.1	0.2	0.2
Shrub	ARGL4	Arctostaphylos glauca	100	2.0	0.2	5
	QUDU4	Quercus durata	100	0.4	0.2	1
	ARPU5	Arctostaphylos pungens	25	0.1	0.2	0.2
	CECU	Ceanothus cuneatus	25	0.1	0.2	0.2
	ERCA6	Eriodictyon californicum	25	0.1	0.2	0.2
Herb	CACOV	Calystegia collina subsp. venusta	50	0.1	0.2	0.2
	ELMU3	Elymus multisetus	25	0.1	0.2	0.2
	ERIOG	Eriogonum	25	0.1	0.2	0.2
	MOANB	Monardella antonina subsp. benitensis	25	0.1	0.2	0.2
	STREP2	Streptanthus	25	0.1	0.2	0.2
	STBR2	Streptanthus breweri	25	0.1	0.2	0.2
	LUPIN	Lupinus	25	0.1	0.2	0.2

#### LITERATURE CITED

- Alexander, E.A., R. Coleman, T Keeler-Wolf, and S. Harrison. *In Press* Serpentine Geoecology of Western North America. Oxford University Press, New York.
- Allen, B.H., R.R. Evett, B.A. Holzman, and A.J. Martin. 1989. Report on rangeland cover type description for California hardwood rangelands. Department of Forestry and Fire Protection and Department of Forestry and Resource Management. Berkeley, CA.Braun-Blanquet, J. 1932/1951. Plant Sociology: the Study of Plant Communities. McGraw-Hill, New York, NY.
- Arroues, K.D. 2004. Soil Survey of Western Fresno County, California. U.S. Government Printing Office, Washington, D.C.
- Borchert, M., A. Lopez, C. Bauer and T. Knowd. 2004. Field Guide to Coastal Sage Scrub and Chaparral Series of Los Padres National Forest. Department of Agriculture-U.S. National Forest Service.
- California Native Plant Society (CNPS). 2005. Inventory of Rare and Endangered Plants (online edition, v6-05a). California Native Plant Society. Sacramento, CA. Accessed February 2005. <a href="http://www.cnps.org/inventory">http://www.cnps.org/inventory</a>
- Coleman, R.G. 1996. New Idria serpentinite: A management dilemma. Environmental and Engineering Geoscience 2: 9-22.
- Dufrene, M. and P. Legendre. 1997. Species assemblages and indicator species: the need for a flexible asymmetrical approach. Ecological Monographs 67:345-366.
- Eckel, E.B., and W.B. Myers. 1946. Quicksilver deposits of the New Idria district, San Benito County, California. California Division of Mines and Geology, Bulletin 42: 81-124.
- Ertter and Bowerman. 2002. The Flowering Plants and Ferns of Mount Diablo California. California Native Plant Society. Berkeley, CA.
- Evens, J.M. and S. San. 2004. Vegetation associations of a serpentine area: Coyote Ridge, Santa Clara County, California. California Native Plant Society, Sacramento, CA.
- Gopal, S., and Woodcock, C. E., 1994, Theory and methods for accuracy assessment of thematic maps using fuzzy sets. Photogrammetric Engineering and Remote Sensing, 60, 181-188.
- Gordon, H.J. and T.C. White. 1994. Ecological guide to southern California chaparral plant series. Technical Publication R5-ECOL-TP-005. US Department of Agriculture-US Forest Service, Pacific Southwest Region, San Francisco, CA.
- Grossman, D. H., K. Goodin, M. Anderson, P. Bourgeron, M.T. Bryer, R. Crawford, L. Engelking, D. Faber-Langendoen, M. Gallyoun, S. Landaal, K. Metzler, K.D. Patterson, M. Pyne, M. Reid, L. Sneddon, and A.S. Weakley. 1998. International classification of ecological communities: Terrestrial vegetation of the United States. The Nature Conservancy, Arlington, Virginia.
- Hickman, J.C., editor. 1993. The Jepson Manual: Higher Plants of California. University of California Press, Berkeley, CA.
- Hill, M.O. 1979. TWINSPAN: a Fortran program for arranging multivariate data in an ordered two-way table by classification of the individuals and attributes. Section of ecology and systematics, Cornell University, Ithaca, NY.

- Holland, R.F. 1986. Preliminary descriptions of the terrestrial natural communities of California. Unpublished report. State of California, The Resources Agency, Department of Fish and Game, Natural Heritage Division, Sacramento, CA.
- Hopkins, C. and D. Silverman. 2004. Vernal Pool Branchiopod Sampling, Spanish Lakes, Clear Creek management Area, Fresno County, California. Unpublished report. Xeric Specialties Consultants, Ridgecrest, CA.
- International Vegetation Hierarchy Working Group 2006. National vegetation classification hierarchy revision standards. A report to the Federal Geographic Data Standards Committee. Unpublished report available through NatureServe, Arlington VA.
- Isgrig, D. 1969. Soil Survey of San Benito County, California. U.S. Government Printing Office, Washington, D.C.
- Jimerson, T.M., L.D. Hoover, E.A.McGee, G. DeNitto and R.M. Creasy. 1995. A Field Guide to Serpentine Plant Associations and Sensitive Plants in Northwestern California. Technical Publication R5-ECOL-TP-006. USDA Forest Service, Pacific Southwest Region, San Francisco, CA.
- Klein, A. and J.M. Evens. In publication (2005). Vegetation classification and mapping of Western Riverside County, California. California Native Plant Society, Sacramento, CA.
- Kruckeberg, A.R. 1984. California Serpentines: Flora, Vegetation, Geology, Soils, and Management Problems. University of California Press, Berkeley, CA.
- Manning, M.E., and W.G. Padgett. 1995. Riparian community type classification for Humboldt and Toiyabe national forests, Nevada and eastern California. USDA Forest Service, Intermountain Region.
- Matthews, M.A. 1997. An Illustrated Field Key to the Flowering Plants of Monterey County and Ferns, Fern Allies, and Conifers. California Native Plant Society, Sacramento, CA.
- Mayer, K. and W. Landenslayer. 1988. A guide to wild-life habitats of California. State of California, The Resources Agency, California Department of Forestry and Fire Protection, Sacramento, CA
- McCune, B. and J.B. Grace. 2002. Analysis of Ecological Communities. MjM Software, Gleneden Beach, OR.
- McCune, B. and M.J. Mefford. 1997. Multivariate analysis of ecological data. Version 3.14. MJM Software Gleneden Beach, OR.
- Miles, S.R. and C.B. Goudey. 1997. Ecological subregions of California. USDA Forest Service. Technical Report R5-EM-TP-005. Pacific Southwest Region, San Francisco, CA.
- Munz, P.A and D.D Keck. 1959. A California Flora. University of California Press, Berkeley, CA.
- NatureServe. 2005. NatureServe Explorer: An online encyclopedia of life [web application]. Version 4.3. NatureServe, Arlington, Virginia. Accessed: April 2005. <a href="http://www.natureserve.org/explorer/servlet/NatureServe?init=Ecol">http://www.natureserve.org/explorer/servlet/NatureServe?init=Ecol</a>>

- Sawyer, J.O. and T. Keeler-Wolf. 1995. A Manual of California Vegetation. California Native Plant Society. Sacramento, CA.
- Potter, D.A. 2003. Riparian Community Type Classification For the West Slope Central and Southern Sierra Nevada, California (Draft). USDA Forest Service, Pacific Southwest Region, Berkeley, CA.
- Shuford, W.D. and I.C. Timossii. 1989. Plant Communities of Marin County. California Native Plant Society, Sacramento, CA.
- Thomas, K., J. Franklin, T. Keeler-Wolf, and P. Stine, 2004. Mojave Desert Ecosystem Program Central Mojave Vegetation Database. Final Report. USGS, Western Ecological Research Center and Southwest Bioligical Science Center. Sacramento, CA. Colorado Plateau Field Station, Flagstaff, AZ.
- UCB (University of California at Berkeley and Regents of the University of California). 2004. Jepson Online Interchange for California Floristics. Jepson Flora Project, Berkeley, CA. Accessed September 2004. <a href="http://ucjeps.berkeley.edu/interchange.html">http://ucjeps.berkeley.edu/interchange.html</a>
- USDA (United States Department of Agriculture). 2004. The PLANTS Database, Online Version 3.5.
  National Plant Data Center, Baton Rouge, LA. Accessed September 2004.
  <a href="http://plants.usda.gov"></a>
- USFS (United States Forest Service). 2002. CalVEG Geobook. Available from Remote Sensing Lab 3237 Peacekeeper Way Suite 209 McClellan, CA 95652
- USFS (United States Forest Service). 2004. Existing Vegetation. Remote Sensing Lab, Sacramento, CA. Accessed April 2005. www.fs.fed.us/r5/rsl/projects/frdb/layers/eveg.html

**APPENDIX 1.** List of scientific and common names for species occurring in the vegetation rapid assessments. Codes and common names follow the Plants Database (USDA 2003).

Code	Taxon	Common Name	Family	Native
ACHNA	Achnatherum	needlegrass	Poaceae	yes
ACHY	Achnatherum hymenoides	Indian ricegrass	Poaceae	yes
ACLA2	Acanthomintha lanceolata	Santa Clara thorn-mint	Lamiaceae	yes
ACMI2	Achillea millefolium	common yarrow	Asteraceae	yes
ACMO2	Achyrachaena mollis	soft blow wives	Asteraceae	yes
ACOB	Acanthomintha obovata	San Benito thorn-mint	Lamiaceae	yes
ACSP12	Achnatherum speciosum	desert needlegrass	Poaceae	yes
ADFA	Adenostoma fasciculatum	chamise	Rosaceae	yes
AECA-t	Aesculus californica	California buckeye	Hippocastanaceae	yes
AGGR	Agoseris grandiflora	bigflower agoseris	Asteraceae	yes
AGOSE	Agoseris	agoseris	Asteraceae	yes
AICA	Aira caryophyllea	silver hairgrass	Poaceae	no
ALBU	Allium burlewii	Burlew's onion	Liliaceae	yes
ALGAE	Unknown Algae	algae	Unknown	unknown
ALHO2	Allium howellii	Howell's onion	Liliaceae	yes
ALPE	Allium peninsulare	Mexicali onion	Liliaceae	yes
AMAC2	Ambrosia acanthicarpa	annual bursage	Asteraceae	yes
AMME	Amsinckia menziesii	Menzies' fiddleneck	Boraginaceae	yes
AMUT	Amelanchier utahensis	western serviceberry	Rosaceae	yes
APAN	Apiastrum angustifolium	wild parsley	Apiaceae	yes
AQEX	Aquilegia eximia	Van Houtte's columbine	Ranunculaceae	yes
ARCA11	Artemisia californica	California sagebrush	Asteraceae	yes
ARDO3	Artemisia douglasiana	Douglas' sagewort	Asteraceae	yes
ARGL4	Arctostaphylos glauca	bigberry manzanita	Ericaceae	yes
ARPU5	Arctostaphylos pungens	pointleaf manzanita	Ericaceae	yes
ARTR2	Artemisia tridentata	big sagebrush	Asteraceae	yes
ASAC	Astragalus accidens	Rogue River milkvetch	Fabaceae	yes
ASFA	Asclepias fascicularis	Mexican whorled milkweed	Asclepiadaceae	yes
ASGA	Astragalus gambelianus	Gambel's dwarf milkvetch	Fabaceae	yes
ASPUP7	Astragalus purshii var. purshii	woollypod milkvetch	Fabaceae	yes
ATRIP	Atriplex	saltbush	Chenopodiaceae	yes
ATSP	Atriplex spinifera	spinescale saltbush	Chenopodiaceae	yes
AVENA	Avena	oat	Poaceae	no
AVFA	Avena fatua	wild oat	Poaceae	no
BAPI	Baccharis pilularis	dwarf chaparral broom	Asteraceae	yes
BASA4	Baccharis salicifolia	mule's fat	Asteraceae	yes
BEAQD	Berberis aquifolium var. dictyota	shining netvein barberry	Berberidaceae	yes
BLCR	Bloomeria crocea	common goldenstar	Liliaceae	yes
BRAR3	Bromus arenarius	Australian brome	Poaceae	no
BRCA5	Bromus carinatus	California brome	Poaceae	yes

Code	Taxon	Common Name	Family	Native
BRDI2	Brachypodium distachyon purple false brome		Poaceae	yes
BRDI3	Bromus diandrus	ripgut grass	Poaceae	no
BRHO2	Bromus hordeaceus	soft brome	Poaceae	no
BRLA3	Bromus laevipes	Chinook brome	Poaceae	yes
BRMA3	Bromus madritensis	Spanish brome	Poaceae	no
BRTE	Bromus tectorum	cheatgrass	Poaceae	no
CAAPD	Castilleja applegatei subsp. disticha	wavyleaf Indian paintbrush	Scrophulariaceae	yes
CABE7	Camissonia benitensis	San Benito evening primrose	Onagraceae	yes
CABOD	Camissonia boothii subsp. decorticans	shredding evening primrose	Onagraceae	yes
CACOV	Calystegia collina subsp. venusta	south coast range morning-glory	Convolvulaceae	yes
CADE14	Cardamine debilis	roadside bittercress	Brassicaceae	yes
CADE27-I	Calocedrus decurrens	incense cedar	Cupressaceae	yes
CADE27- m	Calocedrus decurrens	incense cedar	Cupressaceae	yes
CADE27-t	Calocedrus decurrens	incense cedar	Cupressaceae	yes
CAEXE	Castilleja exserta subsp. exserta	exserted Indian paintbrush	Scrophulariaceae	yes
CAFO2	Castilleja foliolosa	woolly Indian paintbrush	Scrophulariaceae	yes
CAGR14	Camissonia graciliflora	hill suncup	Onagraceae	yes
CAMIM5	Castilleja miniata subsp. miniata	giant red Indian paintbrush	Scrophulariaceae	yes
CAMIS	Camissonia	suncup	Onagraceae	yes
CAMIS3	Castilleja minor subsp. spiralis	lesser Indian paintbrush	Scrophulariaceae	yes
CAMU3	Calycadenia multiglandulosa	sticky western rosinweed	Asteraceae	yes
CAREX	Carex (praegracilis)	carex	Cyperaceae	yes
CAREX2	Carex	carex	Cyperaceae	yes
CASE2	Carex serratodens	twotooth sedge	Cyperaceae	yes
CASP	Calochortus splendens	splendid mariposa lily	Liliaceae	yes
CASTI2	Castilleja	Indian paintbrush	Scrophulariaceae	yes
CASUS2	Calystegia subacaulis subsp. subacaulis	hillside false bindweed	Convolvulaceae	yes
CAVE3	Calochortus venustus	butterfly mariposa lily	Liliaceae	yes
CEBE3	Cercocarpus betuloides	birchleaf mountain mahogany	Rosaceae	yes
CECU	Ceanothus cuneatus	buckbrush	Rhamnaceae	yes
CEIN3	Ceanothus integerrimus	deerbrush	Rhamnaceae	yes
CELE2	Ceanothus leucodermis	chaparral whitethorn	Rhamnaceae	yes
CEME2	Centaurea melitensis	Maltese star-thistle	Asteraceae	no
CESO3	Centaurea solstitialis	yellow star-thistle	Asteraceae	no
CHENO	Chenopodium	goosefoot	Chenopodiaceae	yes
CHME2	Chorizanthe membranacea	pink spineflower	Polygonaceae	yes
CHNAM	Chrysothamnus nauseosus subsp. mohavensis	rubber rabbitbrush	Asteraceae	yes

Code	Taxon	Common Name	Family	Native
CHORI2	Chorizanthe	spineflower	Polygonaceae	yes
CHPE4	Chorizanthe perfoliata	perfoliate spineflower	Polygonaceae	yes
CHPO3	Chlorogalum pomeridianum	wavyleaf soap plant	Liliaceae	yes
CIOCV	Cirsium occidentale var. venustum	cobwebby thistle	Asteraceae	yes
CIVU	Cirsium vulgare	bull thistle	Asteraceae	no
CLARK	Clarkia	clarkia	Onagraceae	yes
CLBR	Clarkia breweri	fairy fans	Onagraceae	yes
CLLA3	Clematis lasiantha	pipestem clematis	Ranunculaceae	yes
CLPE	Claytonia perfoliata	miner's lettuce	Portulacaceae	yes
CLPUQ	Clarkia purpurea subsp. quadrivulnera	winecup clarkia	Onagraceae	yes
CLRH	Clarkia rhomboidea	diamond clarkia	Onagraceae	yes
CLUN	Clarkia unguiculata	elegant clarkia	Onagraceae	yes
COHE	Collinsia heterophylla	purple Chinese houses	Scrophulariaceae	yes
COLLI	Collinsia	blue eyed Mary	Scrophulariaceae	yes
COREO2	Coreopsis	tickseed	Asteraceae	yes
CORI2	Cordylanthus rigidus	stiffbranch bird's beak	Scrophulariaceae	yes
COSP	Collinsia sparsiflora	spinster's blue eyed Mary	Scrophulariaceae	yes
CRASS	Crassula	pygmyweed	Crassulaceae	yes
CRDE	Cryptantha decipiens	gravelbar cryptantha	Boraginaceae	yes
CRIN8	Cryptantha intermedia	Clearwater cryptantha	Boraginaceae	yes
CRYPT	Cryptantha	cryptantha	Boraginaceae	yes
CRYPTO	Cryptogamic crust	cryptogamic crust	Unknown	yes
CUCA	Cuscuta californica	chaparral dodder	Cuscutaceae	yes
CYDA	Cynodon dactylon	Bermudagrass	Poaceae	yes
DAPU3	Daucus pusillus	American wild carrot	Apiaceae	yes
DECA2	Delphinium cardinale	scarlet larkspur	Ranunculaceae	yes
DEHEP	Delphinium hesperium subsp. pallescens	foothill larkspur	Ranunculaceae	yes
DELPH	Delphinium	larkspur	Ranunculaceae	yes
DEPA2	Delphinium parryi	San Bernardino larkspur	Ranunculaceae	yes
DISP	Distichlis spicata	inland saltgrass	Poaceae	yes
DUCY	Dudleya cymosa	canyon liveforever	Crassulaceae	yes
EAEL	Eastwoodia elegans	yellow aster	Asteraceae	yes
ELACB	Eleocharis acicularis var. bella	beautiful spikerush	Cyperaceae	yes
ELEL5	Elymus elymoides	squirreltail	Poaceae	yes
ELGL	Elymus glaucus	blue wildrye	Poaceae	yes
ELMA5	Eleocharis macrostachya	common spikerush	Cyperaceae	yes
ELMU3	Elymus multisetus	big squirreltail	Poaceae	yes
ELTRT2	Elymus trachycaulus subsp. teslinensis	slender wheatgrass	Poaceae	yes
EMPE	Emmenanthe penduliflora	whisperingbells	Hydrophyllaceae	yes
EPBR3	Epilobium brachycarpum	tall annual willowherb	Onagraceae	yes
EPCA2	Ephedra californica	California jointfir	Ephedraceae	yes
EPILO	Epilobium	willowherb	Onagraceae	yes
EPMI	Epilobium minutum	chaparral willowherb	Onagraceae	yes

Code	Taxon	Common Name	Family	Native
ERAN3	Eriogonum angulosum	anglestem buckwheat	Polygonaceae	yes
ERBO	Erodium botrys	longbeak stork's bill	longbeak stork's bill Geraniaceae	
ERCA14	Erysimum capitatum	sanddune wallflower	Brassicaceae	yes
ERCA6	Eriodictyon californicum	California yerba santa	Hydrophyllaceae	yes
ERCI6	Erodium cicutarium	redstem stork's bill	Geraniaceae	no
ERCO17	Eriogonum covilleanum	Coville's buckwheat	Polygonaceae	yes
ERCO25	Eriophyllum confertiflorum	golden-yarrow	Asteraceae	yes
ERCUS	Ericameria cuneata var. spathulata	cliff goldenbush	Asteraceae	yes
EREL6	Ériogonum elongatum	longstem buckwheat	Polygonaceae	yes
EREL8	Eriogonum elegans	elegant buckwheat	Polygonaceae	yes
ERFA2	Eriogonum fasciculatum	Eastern Mojave buckwheat	Polygonaceae	yes
ERFAF2	Eriogonum fasciculatum var. foliolosum	Eastern Mojave buckwheat	Polygonaceae	yes
ERFAP	Eriogonum fasciculatum var. polifolium	Eastern Mojave buckwheat	Polygonaceae	yes
ERFO2	Erigeron foliosus	leafy fleabane	Asteraceae	yes
ERHE	Eriogonum heermannii	Heermann's buckwheat	Polygonaceae	yes
ERIGE2	Erigeron	fleabane	Asteraceae	yes
ERIOG	Eriogonum	buckwheat	Polygonaceae	yes
ERIOP2	Eriophyllum	woolly sunflower	Asteraceae	yes
ERLI	Erigeron linearis	desert yellow fleabane	Asteraceae	yes
ERLI6	Ericameria linearifolia	narrowleaf goldenbush	Asteraceae	yes
ERNU3	Eriogonum nudum	naked buckwheat	Polygonaceae	yes
ERNUI	Eriogonum nudum var. indictum	protruding buckwheat	Polygonaceae	yes
ERPL2	Eriastrum pluriflorum	Tehachapi woollystar	Polemoniaceae	yes
ERSE3	Eremocarpus setigerus	dove weed	Euphorbiaceae	yes
ERSP3	Eriastrum sparsiflorum	Great Basin woollystar	Polemoniaceae	yes
ERTO	Eriodictyon tomentosum	woolly yerba santa	Hydrophyllaceae	yes
ERUM	Eriogonum umbellatum	sulphur-flower buckwheat	Polygonaceae	yes
ERVE4	Eriogonum vestitum	Idria buckwheat	Polygonaceae	yes
ERWR	Eriogonum wrightii	bastardsage	Polygonaceae	yes
ESCA	Eschscholzia caespitosa	tufted poppy	Papaveraceae	yes
ESCA2	Eschscholzia californica	California poppy	Papaveraceae	yes
FICA2	Filago californica	California cottonrose	Asteraceae	yes
FIGA	Filago gallica	narrowleaf cottonrose	Asteraceae	no
FILAG	Filago	cottonrose	Asteraceae	yes
FRCA6	Fremontodendron californicum	California flannelbush	Sterculiaceae	yes
FRDI2	Fraxinus dipetala	California ash	Oleaceae	yes
FRITI	Fritillaria .	fritillary	Liliaceae	yes
GAAN	Galium andrewsii	phloxleaf bedstraw	Rubiaceae	yes
GAAN2	Galium angustifolium	narrowleaf bedstraw	Rubiaceae	yes
GALIU	Galium	bedstraw	Rubiaceae	yes
GANU	Galium nuttallii	climbing bedstraw	Rubiaceae	yes
GAPA5	Galium parisiense	wall bedstraw	Rubiaceae	no
	Galium porrigens		Rubiaceae	

Code	Taxon	Common Name	Family	Native
GARRY	Y Garrya silktassel		Garryaceae	yes
GAVE3	Gastridium ventricosum	nit grass	Poaceae	no
GILIA	Gilia	gilia	Polemoniaceae	yes
GNLU	Gnaphalium luteoalbum	Jersey cudweed	Asteraceae	no
GNPA	Gnaphalium palustre	western marsh cudweed	Asteraceae	no
GUCA	Gutierrezia californica	San Joaquin snakeweed	Asteraceae	yes
HASQ2	Hazardia squarrosa	sawtooth goldenbush	Asteraceae	yes
HEAR5	Heteromeles arbutifolia	toyon	Rosaceae	yes
HECU3	Heliotropium curassavicum	salt heliotrope	Boraginaceae	yes
HEDI4	Hesperolinon disjunctum	Coast Range dwarf-flax	Linaceae	yes
HEFI	Hemizonia fitchii	Fitch's tarweed	Asteraceae	yes
HEKE	Hemizonia kelloggii	Kellogg's tarweed	Asteraceae	yes
HEPU2	Helenium puberulum	rosilla	Asteraceae	yes
HERBAC	Herbaceous unknown	unknown	Unknown	unknown
HESPE10	Hesperevax	dwarf-cudweed	Asteraceae	yes
HIIN3	Hirschfeldia incana	shortpod mustard	Brassicaceae	no
HOBR2	Hordeum brachyantherum	meadow barley	Poaceae	yes
HOLOC	Holocarpha	tarweed	Asteraceae	yes
HOMUL	Hordeum murinum subsp.	leporinum barley	Poaceae	no
	leporinum '	,		
HYFOS	Hypericum formosum var. scouleri	Scouler's St. Johnswort	Clusiaceae	yes
ISACB	Isocoma acradenia var. bracteosa	alkali goldenbush	Asteraceae	yes
ISME5	Isocoma menziesii	Menzies' goldenbush	Asteraceae	yes
JUCA7	Juniperus californica	California juniper	Cupressaceae	yes
JUME4	Juncus mexicanus	Mexican rush	Juncaceae	yes
JUXI	Juncus xiphioides	irisleaf rush	Juncaceae	yes
KEBRB	Keckiella breviflora subsp. breviflora	bush beardtongue	Scrophulariaceae	yes
KOMA	Koeleria macrantha	prairie Junegrass	Poaceae	yes
LAAU	Lamarckia aurea	goldentop grass	Poaceae	no
LACA7	Lasthenia californica	California goldfields	Asteraceae	yes
LARAR	Lagophylla ramosissima	branched lagophylla	Asteraceae	yes
	subsp. ramosissima		A - 1	
LASE	Lactuca serriola	prickly lettuce	Asteraceae	no
LATHY	Lathyrus	pea 	Fabaceae	yes
LEFI11	Lessingia filaginifolia	common sandaster	Asteraceae	yes
LEGLG	Lessingia glandulifera var. glandulifera	valley lessingia	Asteraceae	yes
LENI	Lepidium nitidum	shining pepperweed	Brassicaceae	yes
LEOC8	Lessingia occidentalis	benitoa	Asteraceae	yes
LESQ	Lepidospartum squamatum	California broomsage	Asteraceae	yes
LETR5	Leymus triticoides	beardless wildrye	Poaceae	yes
LIBI	Linanthus bicolor	true babystars	Polemoniaceae	yes
LICHEN	Lichen	lichen	Unknown	unknowi
LICI	Linanthus ciliatus	whiskerbrush	Polemoniaceae	yes

Code	Taxon	Common Name	Family	Native
LINAN2	Linanthus	linanthus	Polemoniaceae	yes
LIUS	Linum usitatissimum	common flax	Linaceae	no
LODA	Lomatium dasycarpum	woollyfruit desertparsley	woollyfruit desertparsley Apiaceae	
LOHU2	Lotus humistratus	foothill deervetch	Fabaceae	yes
LOMA3	Lomatium macrocarpum	bigseed biscuitroot	Apiaceae	yes
LOMAT	Lomatium	desertparsley	Apiaceae	yes
LOMI	Lotus micranthus	desert deervetch	Fabaceae	yes
LOPE	Lolium perenne	perennial ryegrass	Poaceae	no
LOPU3	Lotus purshianus	American bird's-foot trefoil	Fabaceae	yes
LOSAS	Lotus salsuginosus var. salsuginosus	coastal bird's-foot trefoil	Fabaceae	yes
LOSC2	Lotus scoparius	common deerweed	Fabaceae	yes
LOSC6	Loeseliastrum schottii	Schott's calico	Polemoniaceae	yes
LOSUD	Lonicera subspicata var. denudata	Santa Barbara honeysuckle	Caprifoliaceae	yes
LOTUS	Lotus (argophyllus)	trefoil	Fabaceae	yes
LOUT	Lomatium utriculatum	common lomatium	Apiaceae	yes
LOWR2	Lotus wrangelianus	Chilean bird's-foot trefoil	Fabaceae	yes
LUAL4	Lupinus albifrons	silver lupine	Fabaceae	yes
LUBI	Lupinus bicolor	miniature lupine	Fabaceae	yes
LUCO	Lupinus concinnus	scarlet lupine	Fabaceae	yes
LUMI9	Lupinus microcarpus	valley lupine	Fabaceae	yes
LUPIN	Lupinus	lupine	Fabaceae	yes
MAAB2	Malacothamnus aboriginum	Gray bushmallow	Malvaceae	yes
MADIA	Madia	tarweed	Asteraceae	yes
MAFA3	Marah fabaceus	California manroot	Cucurbitaceae	yes
MAFL	Malacothrix floccifera	woolly desertdandelion	Asteraceae	yes
MAVU	Marrubium vulgare	horehound	Lamiaceae	no
MECA2	Melica californica	California melicgrass	Poaceae	yes
MEIM	Melica imperfecta	smallflower melicgrass	Poaceae	yes
MELA2	Mentzelia laevicaulis	smoothstem blazingstar	Loasaceae	yes
MELIC	Melica	melicgrass	Poaceae	yes
MENTZ	Mentzelia	blazingstar	Loasaceae	yes
MEPO3	Medicago polymorpha	burclover	Fabaceae	yes
METO	Melica torreyana	Torrey's melicgrass	Poaceae	yes
MICA3	Mimulus cardinalis	scarlet monkeyflower	Scrophulariaceae	yes
MICAC2	Micropus californicus var.	q tips	Asteraceae	yes
MICRO6	Microseris	silverpuffs	Asteraceae	yes
MIDOD	Microseris douglasii subsp. douglasii	Douglas' silverpuffs	Asteraceae	yes
MIFR2	Mimulus fremontii	Fremont's monkeyflower	Scrophulariaceae	yes
MIGU	Mimulus guttatus	seep monkeyflower	Scrophulariaceae	yes
MOANB	Monardella antonina subsp. benitensis	San Benito monardella	Lamiaceae	yes
MODO	Monardella douglasii	Douglas' monardella	Lamiaceae	yes
		_ 549.455114145114		, 55

Code	Taxon	Common Name	Family	Native
MOVI2	Monardella villosa coyote mint		Lamiaceae	yes
MUAS	Muhlenbergia asperifolia	scratchgrass	Poaceae	yes
MUMA2	Muilla maritima	sea muilla	Liliaceae	yes
NALE2	Nassella lepida	smallflower	Poaceae	yes
NAPR2	Navarretia prostrata	tussockgrass prostrate pincushionplant	Polemoniaceae	yes
NAPU2	Navarretia pubescens	downy pincushionplant	Polemoniaceae	yes
NAPU4	Nassella pulchra	purple tussockgrass	Poaceae	yes
NASSE	Nassella	tussockgrass	Poaceae	yes
NAVAR	Navarretia	pincushionplant	Polemoniaceae	yes
NIGL	Nicotiana glauca	tree tobacco	Solanaceae	no
OEDEC2	Oenothera deltoides subsp. cognata	birdcage evening- primrose	Onagraceae	yes
OSBR	Osmorhiza brachypoda	California sweetcicely	Apiaceae	yes
PACA18	Parnassia californica	California grass of Parnassus	Saxifragaceae	yes
PAPAC	Parnassia palustris var. californica	California grass of Parnassus	Saxifragaceae	yes
PEAN2	Pellaea andromedifolia	coffee cliffbrake	Pteridaceae	yes
PECE2	Penstemon centranthifolius	scarlet bugler	Scrophulariaceae	yes
PEGR8	Penstemon grinnellii	Grinnell's beardtongue	Scrophulariaceae	yes
PEHE3	Penstemon heterophyllus	bunchleaf penstemon	Scrophulariaceae	yes
PEMU	Pellaea mucronata	birdfoot cliffbrake	Pteridaceae	yes
PETR7	Pentagramma triangularis	goldback fern	Pteridaceae	yes
PHACE	Phacelia	phacelia	Hydrophyllaceae	yes
PHAQ	Phalaris aquatica	bulbous canarygrass	Poaceae	no
PHAU7	Phragmites australis	common reed	Poaceae	yes
PHCIH2	Phacelia cicutaria var. hispida	caterpillar phacelia	Hydrophyllaceae	yes
PHHE2	Phacelia heterophylla	varileaf phacelia	Hydrophyllaceae	yes
PHJU	Phoradendron juniperinum	juniper mistletoe	Viscaceae	yes
PHLOX	Phlox	phlox	Polemoniaceae	yes
PHVI9	Phoradendron villosum	Pacific mistletoe	Viscaceae	yes
PHYLA	Phyla	fogfruit	Verbenaceae	yes
PICO3-I	Pinus coulteri	Coulter pine	Pinaceae	yes
PICO3-m	Pinus coulteri	Coulter pine	Pinaceae	yes
PICO3-t	Pinus coulteri	Coulter pine	Pinaceae	yes
PIJE-I	Pinus jeffreyi	Jeffrey pine	Pinaceae	yes
PIJE-m	Pinus jeffreyi	Jeffrey pine	Pinaceae	yes
PIJE-t	Pinus jeffreyi	Jeffrey pine	Pinaceae	yes
PISA2-I	Pinus sabiniana	California foothill pine	Pinaceae	yes
PISA2-m	Pinus sabiniana	California foothill pine	Pinaceae	yes
PISA2-t	Pinus sabiniana	California foothill pine	Pinaceae	yes
PLECT	Plectritis	seablush	Valerianaceae	yes
PLER3	Plantago erecta	dotseed plantain	Plantaginaceae	yes
PLNO	Plagiobothrys nothofulvus	rusty popcornflower	Boraginaceae	yes
POAN	Poa annua	annual bluegrass	Poaceae	no
POFR2-m	Populus fremontii	Fremont cottonwood	Salicaceae	

Code	Taxon	Common Name	Family	Native
POFR2-t	Populus fremontii	Fremont cottonwood	Salicaceae	yes
POGLG4	Potentilla glandulosa subsp. glandulosa	sticky cinquefoil	Rosaceae	yes
POMO5	Polypogon monspeliensis	rabbitfootgrass	Poaceae	no
POSE	Poa secunda	Sandberg bluegrass	Poaceae	yes
PRIL	Prunus ilicifolia	hollyleaf cherry	Rosaceae	yes
PRVID2	Prunus virginiana subsp. demissa	western chokecherry	Rosaceae	yes
QUAL2	Quercus xalvordiana	Alvord oak	Fagaceae	yes
QUBE5	Quercus berberidifolia	scrub oak	Fagaceae	yes
QUCH2- m	Quercus chrysolepis	canyon live oak	Fagaceae	yes
QUCH2-t	Quercus chrysolepis	canyon live oak	Fagaceae	yes
QUDO-I	Quercus douglasii	blue oak	Fagaceae	yes
QUDO-m	Quercus douglasii	blue oak	Fagaceae	yes
QUDO-t	Quercus douglasii	blue oak	Fagaceae	yes
QUDU4	Quercus durata	leather oak	Fagaceae	yes
QUJO3	Quercus john-tuckeri	Tucker oak	Fagaceae	yes
QULO-t	Quercus lobata	California white oak	Fagaceae	yes
QUWI2-m	Quercus wislizeni	interior live oak	Fagaceae	yes
QUWI2-t	Quercus wislizeni	interior live oak	Fagaceae	yes
RHCA	Rhamnus californica	California buckthorn	Rhamnaceae	yes
RHIL	Rhamnus ilicifolia	hollyleaf redberry	Rhamnaceae	yes
RHTO6	Rhamnus tomentella	California buckthorn	Rhamnaceae	yes
RICAC	Ribes californicum var. californicum	hillside gooseberry	Grossulariaceae	yes
RILE2	Rigiopappus leptocladus	wireweed	Asteraceae	yes
RIQU	Ribes quercetorum	rock gooseberry	Grossulariaceae	yes
RUHY	Rumex hymenosepalus	canaigre dock	Polygonaceae	yes
RUMEX	Rumex	dock	Polygonaceae	yes
SABI2	Sanicula bipinnata	poison sanicle	Apiaceae	yes
SABI3	Sanicula bipinnatifida	purple sanicle	Apiaceae	yes
SABR2	Salix breweri	Brewer's willow	Salicaceae	yes
SACO6	Salvia columbariae	chia	Lamiaceae	yes
SACR2	Sanicula crassicaulis	Pacific blacksnakeroot	Apiaceae	yes
SALA3-t	Salix laevigata	red willow	Salicaceae	yes
SALA6-m	Salix lasiolepis	arroyo willow	Salicaceae	yes
SAME3	Salvia mellifera	black sage	Lamiaceae	yes
SAME5	Sambucus mexicana	common elderberry	Caprifoliaceae	yes
SANIC	Sanicula	sanicle	Apiaceae	yes
SATR12	Salsola tragus	prickly Russian thistle	Chenopodiaceae	no
SCUTE	Scutellaria	skullcap	Lamiaceae	yes
SESE3	Sequoia sempervirens	redwood	Taxodiaceae	no
SIBE	Sisyrinchium bellum	western blue-eyed grass	Iridaceae	yes
SILE2	Silene lemmonii	Lemmon's catchfly	Caryophyllaceae	yes
SNAG	Standing snag	Unknown	Unknown	unknov
SOGU	Solidago guiradonis	Guirado goldenrod	Asteraceae	yes
		• • • • • • • • • • • • • • • • • • • •		

Code	Taxon	Common Name	Family	Native
SOOL	Sonchus oleraceus	common sowthistle	Asteraceae	no
STBR2	Streptanthus breweri	Brewer's jewelflower	Brassicaceae	yes
STEPH	Stephanomeria	wirelettuce	Asteraceae	yes
STEXE	Stephanomeria exigua subsp. exigua	small wirelettuce	Asteraceae	yes
STPY	Stachys pycnantha	shortspike hedgenettle	Lamiaceae	yes
STREP2	Streptanthus	twistflower	Brassicaceae	yes
SYALL	Symphoricarpos albus var. laevigatus	common snowberry	Caprifoliaceae	yes
SYMO	Symphoricarpos mollis	creeping snowberry	Caprifoliaceae	yes
TACA8	Taeniatherum caput-medusae	medusahead	Poaceae	no
TAMAR2	Tamarix	tamarisk	Tamaricaceae	no
TODI	Toxicodendron diversilobum	Pacific poison oak	Anacardiaceae	yes
TORIL	Torilis	hedgeparsley	Apiaceae	yes
TRICH9	Trichostema	bluecurls	Lamiaceae	yes
TRIFO	Trifolium	clover	Fabaceae	yes
TRLA4	Trichostema lanceolatum	vinegarweed	Lamiaceae	yes
TRRU	Trichostema rubisepalum	Hernandez's bluecurls	Lamiaceae	yes
TRWI	Trifolium willdenowii	tomcat clover	Fabaceae	yes
TYDO	Typha domingensis	southern cattail	Typhaceae	yes
TYLA	Typha latifolia	broadleaf cattail	Typhaceae	yes
URLI5	Uropappus lindleyi	Lindley's silverpuffs	Asteraceae	yes
VELA	Verbena lasiostachys	western vervain	Verbenaceae	yes
VIPUQ	Viola purpurea subsp. quercetorum	goosefoot violet	Violaceae	yes
VUMI	Vulpia microstachys	small fescue	Poaceae	yes
VUMY	Vulpia myuros	rat-tail fescue	Poaceae	no
YUWH	Yucca whipplei	chaparral yucca	Agavaceae	yes
ZIVEV	Zigadenus venenosus var. venenosus	meadow deathcamas	Liliaceae	yes

**APPENDIX 2.** Special status plant species that occurred in vegetation surveys in the inner Central Coast, California.

#### Acanthomintha lanceolata

CNPS list 4 species CNPS R-E-D Code is 1-2-3 Global rank is G3and state rank is S3.2

This species is found in chaparral (often on serpentinite soils), cismontane woodland and coastal scrub. Habitats are between 80 – 1,200 meters in elevation. This species is known from Alameda, Fresno, Merced, Monterey, San Benito, Santa Clara, San Joaquin and Stanislaus counties and is endemic to California. This species is possibly threatened by grazing (CNPS 2005).

#### Acanthomintha obovata subsp. obovata

CNPS list 4 species CNPS R-E-D Code is 1-2-3 Global rank is G3T3 and state rank is S3.2

This species is found in chaparral, cismontane woodland and valley and foothill grasslands on clay, alkaline or serpentinite soils. Habitats are between 395 – 1500 meters in elevation. This species is known from Alameda, Fresno, Merced, Monterey, San Benito, Santa Clara and Stanislaus counties and is endemic to California. This species is threatened by grazing (CNPS 2005).

### Calystegia collina subsp. venusta

CNPS list 4 species CNPS R-E-D Code is 1-1-3 Global rank is G4T3 and state rank is S3.2

This species is found in chaparral, cismontane woodland and valley and foothill grasslands on serpentinite or sedimentary soils. Habitats are between 425 – 1,130 meters in elevation. This species is known from Fresno, Monterey, Santa Barbara and San Benito counties and is endemic to California. This species can be relatively abundant and tolerant of disturbance. See *Kew Bulletin* 35(2):328 (1980) for original description (CNPS 2005).

#### Camissonia benitensis

CNPS list 1B species CNPS R-E-D Code is 3-3-3 Global rank is G1 and state rank is S1.1

This species is found in chaparral and cismontane woodland on serpentinite alluvium, clay, or gravelly soils. Habitats are between 600-1280 meters in elevation. This species is known from Fresno and San Benito counties and is endemic to California. This species is known only from the New Idria area and is seriously threatened by vehicles. See *Contributions from the U.S. National Herbarium* 37(5):332 (1969) for original description.

#### Clarkia breweri

CNPS list 4 species CNPS R-E-D Code is 1-2-3 Global rank is G3 and state rank is S3.2

This species is found in chaparral, cismontane woodland and coastal scrub often on serpentinite soils. Habitats are between 215 - 1000 meters in elevation. This species is known from Fresno, Monterey, San Benito and San Luis Obispo counties and is endemic to California. Threatened by cattle grazing and potentially by reservoir construction (CNPS 2005).

## Eriogonum nudum var. indictum

CNPS list 4 species
CNPS R-E-D Code is 1-2-3
Global rank is G5T3 and state rank is S3.2

This species is found in chaparral, chenopod scrub and cismontane woodland on clay or serpentinite soils. Habitats are between 150 – 800 meters in elevation. This species is known from Fresno, Kern, Merced, Monterey, San Benito, San Luis Obispo counties and is endemic to California. Not always distinct from var. *auriculatum* in Fresno and San Benito counties. See *Flora of California* 1(4):421 (1914) by W.L. Jepson for original description, and *Phytologia* 66(4):329-332 (1989) for taxonomic treatment (CNPS 2005).

### Eriogonum umbellatum var. bahiiforme

CNPS list 4 species CNPS R-E-D Code is 1-2-3 Global rank is G5T3 and state rank is S3.2

This species is found in cismontane woodland and lower montane coniferous forest on rocky, often serpentinite soils. Habitats are between 700 – 2,200 meters in elevation. This species is known from Alameda, Contra Costa, Colusa, Glenn, Humboldt, Lake, Mendocino, Monterey, Napa, San Benito, Santa Clara, Siskiyou, San Joaquin and Stanislaus counties and is endemic to California. See *Phytologia* 66(4): 341-346 (1989) for taxonomic treatment (CNPS 2005).

### Eriogonum vestitum

CNPS list 4 species CNPS R-E-D Code is 1-1-3 Global rank is G3Q and state rank is S3.3

This species is found in valley and foothill grasslands. Habitats are between 235 - 900 meters in elevation. This species is known from Fresno, Merced and San Benito counties and is endemic to California. See *Phytologia* 66(4):375 (1989) for taxonomic treatment (CNPS 2005).

### Lessingia occidentalis

CNPS list 4 species CNPS R-E-D Code is 1-1-3 Global rank is G3 and state rank is S3.3

This species is found in chaparral, cismontane woodland, coastal scrub and valley and foothill grasslands on clay or serpentine soils. Habitats are between 450-850 meters in elevation. This species is known from Fresno, Monterey and San Benito counties and is endemic to California. See *Novon* 2(3):213-214 (1992) for revised nomenclature.

### Malacothamnus aboriginum

CNPS list 1B species CNPS R-E-D Code is 2-2-3 Global rank is G3 and state rank is S3.2

This species is found in chaparral and cismontane woodland often on rocky soils. Habitats are between 150 - 1700 meters in elevation. This species is known from Fresno, Monterey and San Benito counties and is endemic to California. This species appears in abundance after fires. *M. densiflorus* specimens from SDG Co. have been confused with this species. See *Synoptical Flora of North America* 1(1):311 (1897) for original description (CNPS 2005).

#### Monardella antonina subsp. benitensis

CNPS list 4 species CNPS R-E-D Code is 1-1-3 Global rank is G4T3 and state rank is S3.3

This species is found in chaparral on serpentinite soils. Habitats are between 500 – 915 meters in elevation. This species is known from Monterey, San Benito and San Luis Obispo counties and is endemic to California. See *Leaflets of Western Botany* 8(3):55 (1956) for original description, and *Phytologia* 72(1):9-16 (1992) for revised nomenclature (CNPS 2005).

### Solidago guiradonis

CNPS list 4 species CNPS R-E-D Code is 1-2-3 Global rank is G3 and state rank is S3.2

This species is found in cismontane woodland and valley and foothill grasslands often in serpentinite seeps and drainages. Habitats are between 600 - 900 meters in elevation. This species and is known only from the San Benito Mountains in Fresno and San Benito counties. This species is threatened by off road vehicle use. See *Proceedings of the American Academy of Arts and Sciences* 6:543 (1865) for original description (CNPS 2005).

#### Trichostema rubisepalum

CNPS list 4 species CNPS R-E-D Code is 1-1-3 Global rank is G3 and state rank is S3.3

This species is found in broadleaf upland forest, chaparral, cismontane woodland, lower montane coniferous forest and vernal pools on gravelly, often volcanic or serpentinite soils. Habitats are between 300 – 1,000 meters in elevation. This species is known from Mariposa, Napa, San Benito, Tuolumne counties and is endemic to California.

**APPENDIX 3.** Crosswalk of vegetation classification systems from Alliances and Associations in the Floristic National Vegetation Classification (NVC) to the California Department of Fish and Game's WHR types (Mayer and Laudenslayer 1988) and US Forest Service's CalVeg types (USFS 2004).

Alliance	Association	Code	WHR	Code	CalVeg
Tree-Overstory					
Pinus coulteri	Pinus coulteri/Arctostaphylos glauca	CPC	Closed-cone Pine - Cypress	PC	Coulter Pine (Pinus coulteri)
	Pinus coulteri/Quercus durata	CPC	Closed-cone Pine - Cypress	PC	Coulter Pine (Pinus coulteri)
	Pinus coulteri-Calocedrus decurrens/Quercus durata- Arctostaphylos glauca	CPC	Closed-cone Pine - Cypress	PC	Coulter Pine (Pinus coulteri)
	Pinus coulteri-Calocedrus decurrens/Rhamnus tomentella/Aquilegia eximia	CPC	Closed-cone Pine - Cypress	PC	Coulter Pine (Pinus coulteri)
	Pinus coulteri-Calocedrus decurrens-Pinus jeffreyi/Quercus durata	CPC	Closed-cone Pine - Cypress	PC, MU	Coulter Pine (Pinus coulteri), Ultramafic Mixed Conifer
	Pinus coulteri-Pinus sabiniana/Quercus durata- Arctostaphylos pungens	CPC	Closed-cone Pine - Cypress	PC	Coulter Pine (Pinus coulteri)
Pinus coulteri-Quercus chrysolepis	Alliance only	MHC	Montane Hardwood - Conifer	PC, QC	Coulter Pine, Canyon Live Oak
Pinus jeffreyi	Alliance only	JPN	Jeffrey Pine	JP	Jeffrey Pine
Pinus sabiniana	Pinus sabiniana/Juniperus californica/Annual- Perennial Herb	BOP	Blue Oak - Foothill Pine	PD	Foothill Grey Pine (Pinus sabiniana)
Populus fremontii	Alliance only	VRI	Valley Foothill Riparian	QF	Fremont Cottonwood (Populus fremontii)
Quercus chrysolepis	Alliance only	MHW, MCH	Montane Hardwood, Mixed Chaparral	QC, CQ	Canyon Live Oak (Quercus chrysolepis), Lower Montane Mixed Chaparral
Quercus douglasii	Quercus douglasii/Annual-Perennial Herb	BOW	Blue Oak Woodland	QD	Blue Oak (Quercus douglasii)
	Quercus douglasii/Ceanothus cuneatus	BOW, BOP	Blue Oak Woodland, Blue Oak - Foothill Pine	QD, PD	Blue Oak (Quercus douglasii), Foothill Grey Pine (Pinus sabiniana)
	Quercus douglasii/Ericameria linearifolia-Juniperus californica	BOW, BOP	Blue Oak Woodland, Blue Oak - Foothill Pine	QD, PD	Blue Oak (Quercus douglasii), Foothill Grey Pine (Pinus sabiniana)
	Quercus douglasii/Eriogonum fasciculatum/Annual- Perennial Herb	BOW, BOP	Blue Oak Woodland, Blue Oak - Foothill Pine	QD, PD	Blue Oak (Quercus douglasii), Foothill Grey Pine (Pinus sabiniana)
	Quercus douglasii/Juniperus californica-Cercocarpus betuloides	BOW, BOP	Blue Oak Woodland, Blue Oak - Foothill Pine	QD, PD	Blue Oak (Quercus douglasii), Foothill Grey Pine (Pinus sabiniana)
	Quercus douglasii/Juniperus californica-Quercus john-tuckeri	BOW, BOP	Blue Oak Woodland, Blue Oak - Foothill Pine	QD, PD	Blue Oak (Quercus douglasii), Foothill Grey Pine (Pinus sabiniana)

Alliance	Association	Code	WHR	Code	CalVeg
Quercus douglasii	Quercus douglasii-Pinus sabiniana/Cercocarpus betuloides	BOW, BOP	Blue Oak Woodland, Blue Oak - Foothill Pine	QD, PD	Blue Oak (Quercus douglasii), Foothill Grey Pine (Pinus sabiniana)
	Quercus douglasii-Quercus wislizeni-Pinus sabiniana	BOW, BOP	Blue Oak Woodland, Blue Oak - Foothill Pine	NX, PD	Interior Mixed Hardwoods, Foothill Grey Pine (Pinus sabiniana)
Quercus lobata	Alliance only	VOW	Valley Oak Woodland	QL	Valley Oak (Quercus lobata)
Quercus wislizeni	Alliance only	MHW	Montane Hardwood	QW	Interior Live Oak (Quercus wislizenii)
Quercus wislizeni-Quercus chrysolepis	Quercus wislizeni-Quercus chrysolepis	MHW	Montane Hardwood	NX	Interior Mixed Hardwoods
Shrub-Overstory					
Adenostoma fasciculatum	Adenostoma fasciculatum	CRC	Chamise-Red Shank Chaparral	CA	Chamise (Adenostoma fasciculatum)
	Adenostoma fasciculatum Serpentine	CRC	Chamise-Red Shank Chaparral	CA	Chamise (Adenostoma fasciculatum)
Adenostoma fasciculatum- Arctostaphylos glauca	Adenostoma fasciculatum-Arctostaphylos glauca Serpentine	MCH	Mixed Chaparral	C1	Ultramafic Mixed Chaparral
	Adenostoma fasciculatum-Arctostaphylos glauca- Salvia mellifera	MCH	Mixed Chaparral	CQ	Lower Montane Mixed Chaparral
Arctostaphylos glauca	Arctostaphylos glauca-Quercus durata/Pinus sabiniana	MCH	Mixed Chaparral	SD	Manzanita
Artemisia californica	Artemisia californica/Annual Herb	CSC	Coastal Scrub	SS	California Sagebrush (Artemisia californica)
	Artemisia californica-Lepidium squamatum/Annual Herb	CSC	Coastal Scrub	SS, RS	California Sagebrush (Artemisia californica), Alluvial Fan Sage Scrub
	Artemisia californica-Malacothamnus aboriginum	CSC	Coastal Scrub	SS	California Sagebrush (Artemisia californica)
Artemisia californica- Eriogonum fasciculatum	Artemisia californica-Eriogonum fasciculatum- Ephedra californica	CSC	Coastal Scrub	SS	California Sagebrush (Artemisia californica)
Artemisia californica-Salvia mellifera	Alliance only	CSC	Coastal Scrub	SS	California Sagebrush (Artemisia californica)
Atriplex spinifera	Atriplex spinifera/Annual Herb	ASC	Alkali Desert Scrub	ВС	Saltbrush (Atriplex spp.)
Baccharis salicifolia	Baccharis salicifolia-Lepidium squamatum-Hazardia squarrosa	FEW	Freshwater Emergent Wetland	ML	Riparian Baccharis (Baccharis spp.)
Ceanothus cuneatus	Alliance only	MCH	Mixed Chaparral	CL	Wedgeleaf Ceanothus (Ceanothus cuneatus)
Ceanothus leucodermis	Alliance only	MCH	Mixed Chaparral	CC	Ceanothus Chaparral (Ceanothus spp.)
Cercocarpus betuloides	Cercocarpus betuloides-Ceanothus cuneatus- Quercus john-tuckeri	MCH	Mixed Chaparral	WM	Birchleaf Mtn. Mahogany
	Cercocarpus betuloides-Juniperus californica/Annual- Perennial Herb	MCH	Mixed Chaparral	WM	Birchleaf Mtn. Mahogany

Alliance	Association	Code	WHR	Code	CalVeg
Cercocarpus betuloides- Eriogonum fasciculatum	Alliance only	CSC	Coastal Scrub	WM, SB	Birchleaf Mtn. Mahogany, Buckwheat (Eriogonum fasciculatum)
Chrysothamnus nauseosus	Chrysothamnus nauseosus-Juniperus californica/Annual-Perennial Herb	DSC	Desert Scrub	BR	Rabbitbrush (Chrysothamnus spp.)
Ephedra californica	Ephedra californica/Annual-Perennial Herb	DSC	Desert Scrub	FD	Ephedra
	Ephedra californica-Gutierrezia californica/Eriastrum pluriflorum	DSC	Desert Scrub	FD	Ephedra
Eriogonum fasciculatum	Eriogonum fasciculatum var. foliolosum/Annual Herb	CSC	Coastal Scrub	SB	Buckwheat (Eriogonum fasciculatum)
	Eriogonum fasciculatum var. foliolosum-Juniperus californica/Annual-Perennial Herb	CSC, JUN	Coastal Scrub, Juniper	SB, JC	Buckwheat (Eriogonum fasciculatum), California Juniper (shrub or tree)
	Eriogonum fasciculatum var. foliolosum-Yucca whipplei/Annual-Perennial Herb	CSC	Coastal Scrub	SB	Buckwheat (Eriogonum fasciculatum)
	Eriogonum fasciculatum var. polifolium/Eriastrum pluriflorum	CSC	Coastal Scrub	SB	Buckwheat (Eriogonum fasciculatum)
Eriogonum heermannii	Alliance only	DSC	Desert Scrub	BA	General Barren
Eriogonum wrightii	Eriogonum wrightii-Eriophyllum confertiflorum/Monardella antonina subsp benitensis	DSC	Desert Scrub	DB?	Desert Buckwheat (Eriogonum spp.)?
	Eriogonum wrightii-Juniperus californica/Annual- Perennial Herb	DSC	Desert Scrub	DB?	Desert Buckwheat (Eriogonum spp.)?
Gutierrezia californica	Gutierrezia californica/Annual-Perennial Herb	CSC	Coastal Scrub	SS?	California Sagebrush (Artemisia californica)?
Juniperus californica	Juniperus californica-Ericameria linearifolia/Annual- Perennial Herb	JUN	Juniper	JC	California Juniper (shrub or tree)
	Juniperus californica-Fraxinus dipetala-Ericameria linearifolia/Annual-Perennial Herb	JUN	Juniper	JC	California Juniper (shrub or tree)
Lotus scoparius	Alliance only	CSC	Coastal Scrub	SQ?	Soft Scrub-Chaparral Mix?
Lupinus albifrons	Alliance only	CSC	Coastal Scrub	SQ?	Soft Scrub-Chaparral Mix?
Prunus ilicifolia	Alliance only	MCH	Mixed Chaparral	CQ	Lower Montane Mixed Chaparral
Prunus virginiana	Alliance only	MCH	Mixed Chaparral	CQ	Lower Montane Mixed Chaparral
Quercus berberidifolia	Alliance only	MCH	Mixed Chaparral	CS	Scrub Oak (Quercus spp.)
Quercus durata	Quercus durata/Pinus sabiniana	MCH	Mixed Chaparral	C1	Ultramafic Mixed Shrub
	Quercus durata-Adenostoma fasciculatum-Quercus wislizeni	MCH	Mixed Chaparral	C1	Ultramafic Mixed Shrub
	Quercus durata-Arctostaphylos glauca/Pinus sabiniana	MCH	Mixed Chaparral	C1	Ultramafic Mixed Shrub
	Quercus durata-Arctostaphylos glauca-Garrya congdonii/Melica torreyana	MCH	Mixed Chaparral	C1	Ultramafic Mixed Shrub

Alliance	Association	Code	WHR	Code	CalVeg
	Quercus durata-Arctostaphylos pungens/Pinus sabiniana	MCH	Mixed Chaparral	C1	Ultramafic Mixed Shrub
	Quercus durata-Cercocarpus betuloides	MCH	Mixed Chaparral	C1	Ultramafic Mixed Shrub
Quercus john-tuckeri	Quercus john-tuckeri-Adenostoma fasciculatum	MCH	Mixed Chaparral	CT	Tucker Oak
	Quercus john-tuckeri-Juniperus californica-Ericameria linearifolia	MCH	Mixed Chaparral	СТ	Tucker Oak
	Quercus john-tuckeri-Juniperus californica-Fraxinus dipetala	MCH	Mixed Chaparral	СТ	Tucker Oak
Quercus john-tuckeri	Quercus john-tuckeri-Quercus wislizeni-Garrya flavescens	MCH	Mixed Chaparral	СТ	Tucker Oak
Salix breweri	Salix breweri/Muhlenbergia asperifolia	MCH	Mixed Chaparral	WL	Shrub Willow
Salvia mellifera	Salvia mellifera-Eriogonum fasciculatum var. foliolosum-Eriodictyon tomentosum	CSC	Coastal Scrub	SP	Sage (Salvia spp.)
Tamarisk	Tamarisk	VRI	Valley Foothill Riparian	UT	Tamarisk (Tamarix spp.)
Herbaceous					
Achnatherum hymenoides	Alliance only	PGS	Perennial Grass	НМ	Perennial Herbs
Carex sp.	Carex spJuncus mexicanus-Leymus triticoides	WTM	Wet Meadow	HJ	Wet Grass/Herbs
Eleocharis macrostachya	Alliance only	WTM	Wet Meadow	HJ	Wet Grass/Herbs
Elymus multisetus	Alliance only	PGS	Perennial Grass	HM	Perennial Herbs
Eriogonum nudum	Eriogonum nudum var. indictum-Eriogonum vestitum	CSC	Coastal Scrub	DB?	Desert Buckwheat (Eriogonum spp.)?
Juncus mexicanus	Juncus mexicanus	WTM	Wet Meadow	HJ	Wet Grass/Herbs
Phragmites australis	Alliance only	WTM	Wet Meadow	HT	Tule-Cattail
Rumex hymenosepalus	Alliance only	PGS	Perennial Grass	НМ	Perennial Herbs
Typha latifolia	Alliance only	FEW	Fresh Emergent Wetland	HT	Tule-Cattail
Upland Annual-Perennial Herbaceous	Habitat only	AGS, PGS	Annual Grassland, Perennial Grass	HG, HM	Dry Grass/Herbs, Perennial Herbs
Vernal Pool	Habitat only	WTM	Wet Meadow	HJ	Wet Grass/Herbs
Vulpia microstachys	Vulpia microstachys-Plantago erecta	AGS	Annual Grassland	HG	Dry Grass/Herbs
Rock-Barren					
Lichen-Moss	Habitat only	BAR	Barren	BA	General Barren
Sparsely vegetated	Pinus coulteri Barren	BAR	Barren	BA	General Barren
	Pinus jeffreyi-Pinus sabiniana Barren	BAR	Barren	BA	General Barren
	Pinus sabiniana-Pinus coulteri Barren	BAR	Barren	ВА	General Barren