FINE-SCALE VEGETATION MAP OF A PORTION OF MODOC AND LASSEN COUNTIES, CALIFORNIA, FOR THE BUREAU OF LAND MANAGEMENT (APPLEGATE FIELD OFFICE) Contract L17PX00036



John Menke¹, Edward Reyes¹, Kendra Sikes², Julie Evens², Rachelle Boul³, Todd Keeler-Wolf³, Deborah Johnson¹, and Anne Hepburn¹

¹Aerial Information Systems, Inc.

²California Native Plant Society

³California Department of Fish and Wildlife



Prepared for the

U.S. Bureau of Land Management

Final Report

March 2021

Prepared by:

Primary Authors

John Menke

Edward Reyes

Kendra Sikes

Julie Evens

Rachelle Boul

Todd Keeler-Wolf

Deborah Johnson

Anne Hepburn

Report Graphics

Ben Johnson

Cover Page Photo Credits:

Warner Mountains: John Fulton

View of Lower Alkali Lake from the Warner Mountains: John Fulton White Fir, Cottonwood, and Birch, Warner Mountains: John Fulton

Juniper Woodland, with Elymus spicata in the foreground, Likely Tablelands: John

Fulton

Aerial Information Systems, Inc.

112 First Street Redlands, CA 92373 (909) 793-9493 ais@aisgis.com

in collaboration with

California Department of Fish and Wildlife Vegetation Classification and Mapping Program 1807 13th Street, Suite 202 Sacramento, CA 95811

and

California Native Plant Society 2707 K Street, Suite 1 Sacramento, CA 95816

ACKNOWLEDGMENTS

Funding for this project was provided by: **US Bureau of Land Management**

Personnel involved in developing the methodology and implementing this project included:

Aerial Information Systems: Christian Farmer, John Fulton, Anne Hepburn, Ben Johnson, Debbie Johnson, John Menke, Trevor Merback, Ed Reyes

California Department of Fish and Wildlife: Rachelle Boul, Catherine Curley, Betsy Harbert, Torrance Haynes, Diana Hickson, Jaime Ratchford, Todd Keeler-Wolf, Rosalie Yacoub

California Native Plant Society: Nora Bales, Raphaela Floreani Buzbee, Julie Evens, Kelsey Guest, Betsy Harbert, Adam Hoeft, Jaime Ratchford, Kendra Sikes, Molly Wiebush, Sophie Winitsky

We thank the following public land managers and resource experts for permitting and facilitating the field data collection visits and for help with the project overall:

US Bureau of Land Management, California State Office: Christina Lund, and Laura St John

Applegate Field Office: Ioana Anghel, Intern, Levy Bateman, Natural Resources/Noxious Weeds Coordinator; Michael P. Dolan, Ecologist (retired); Mike Eytchison, Rangeland Manager; Kevin Kunkel, Rangeland Manager; Steven Mathews, Range Specialist

US Forest Service, Modoc National Forest: Heidi Gunther, Botanist

Additionally, thank you to the local land owners who provided assistance or granted access to their properties.

We particularly thank Dixie Valley Ranch, including the owner Lee Nobmann and the ranch manager Louie Bruce, for providing property access and escort.

We apologize to anyone we may have left off of this list.

ABSTRACT

Under contract to the U.S. Bureau of Land Management (BLM), Aerial Information Systems (AIS) created a fine-scale vegetation map of portions of the Modoc Plateau in northeastern California. AIS subcontracted the California Native Plant Society (CNPS) to conduct classification development work needed for this project, as well as accuracy assessment (AA) field data collection. The California Department of Fish and Wildlife's (CDFW) Vegetation Classification and Mapping Program (VegCAMP) provided in-kind service to allocate and score the AA.

The mapping study area, consisting of approximately 84,574 acres, of Modoc and Lassen Counties. Work was performed on the project between 2017 and 2021. The primary purpose was an effort toward BLM's goal of developing fine-scale digital vegetation maps for all the public lands it manages in California.

The vegetation classification follows protocols compliant with the Federal Geographic Data Committee (FGDC) and National Vegetation Classification Standards (NVCS). The classification is based on new surveys and classification work conducted in collaboration with CDFW VegCAMP. The map was produced applying heads-up digitizing techniques using a base of one-meter National Agricultural Imagery Program (NAIP) imagery (true-color and color infrared), in conjunction with ancillary data and imagery sources. Map polygons are assessed for Vegetation Type, Percent Cover, Exotics, Development Disturbance, and other attributes. The minimum mapping unit (MMU) is 1 acre; exceptions are made for wetlands and riparian types, which were mapped to a 1/4 acre MMU.

Field reconnaissance and accuracy assessment enhanced map quality. There were a total of 91 classes mapped. The overall Fuzzy Accuracy Assessment ratings for the final vegetation map at the Alliance level were 92.2 percent at the 60-100% Correct or Acceptable level, and 86.4 percent at the 80-100% Correct or Acceptable level. At the Association level, the Fuzzy Accuracy Assessment ratings were 88.1 percent at the 60-100% Correct or Acceptable level, and 79.1 percent at the 80-100% Correct or Acceptable level.

Keywords: Bureau of Land Management, National Vegetation Classification Standard, NVCS, Modoc Plateau, vegetation, photointerpretation

Please use the following citation for this report:

Menke, J., E. Reyes, K. Sikes, J. Evens, Rachelle Boul, T. Keeler-Wolf, D. Johnson, and A. Hepburn. 2021. *Fine-Scale Vegetation Map of a Portion of Modoc and Lassen Counties, California for the Bureau of Land Management (Applegate Field Office) Contract L17PX00036.* Final Report. Prepared for the U.S. Bureau of Land Management. Aerial Information Systems, Inc., Redlands, CA.

TABLE OF CONTENTS

Acknowledgments

Abstract

Chapter 1: Introduction

1.1: The Mapping Program

1.2 General Study Area

1.3 Ecological Regions in the Study Area

Chapter 2: Methods

2.1: Overview

2.2: Project Materials

2.3: Floristic Classification

2.4: Mapping Classification

2.5: Field Reconnaissance

2.6: Photointerpretation Mapping Procedures

2.7: Accuracy Assessment

Chapter 3: Results

3.1: Floristic Classification

3.2: Mapping

3.3: Accuracy Assessment

References

Glossary

Appendices

FIGURES

Figure 1: Location of the Study Area

Figure 2: The Applegate Subunits

Figure 3: The Modoc Plateau Ecoregion

Figure 4: Location of Applegate Reconnaissance Observation Points

Figure 5: Map of the AA Survey Locations for Applegate East Subarea

Figure 6: Map of the AA Survey Locations for Applegate West Subarea

TABLES

- Table 1: Compilation of Vegetation Classification Samples for the Applegate and Eagle Lake Subareas
- Table 2: Summary of Field Reconnaissance Trips
- Table 3: Minimum Mapping Units
- Table 4: Map Classes for Exotics
- Table 5: Map Classes for Roadedness Disturbance
- Table 6: Map Classes for Development Disturbance
- Table 7: Map Classes for Anthropogenically Altered Disturbance
- Table 8: Accuracy Assessment (AA) Scoring Rules and Points
- Table 9: Vegetation Classification in the Applegate East (AGE) & West (AGW), and Eagle Lake (EL) Subareas, Organized by Lifeform
- Table 10: Locations and Dates for AA Field Surveys
- Table 11: Alliance Level Accuracy Assessment Scores for the Applegate Subarea
- Table 12: Association Level Accuracy Assessment Scores for the Applegate Subarea

APPENDICES

Appendix A: Map Classification

A-1: MOLA Mapping Classification Hierarchy – 2/24/2021

A-2: MOLA Mapping Classification Alphabetical List by Lifeform – 2/24/2021

A-3: MOLA Mapping Classification Numeric List by Lifeform – 2/24/2021

Appendix B: Map Unit Descriptions

Appendix C: Summaries of Acreage and Polygon Count by Map Unit

Appendix D: Field Forms for Vegetation Sampling and Accuracy Assessment

Appendix E: Field Key to Vegetation Types

Appendix F: Glossary

Appendix G: Contingency Tables for the Applegate-Eagle Lake Subareas

CHAPTER 1: Introduction

1.1 The Mapping Program

Under Contract L17PX00036, the U.S. Bureau of Land Management (BLM) tasked Aerial Information Systems, Inc. (AIS) to conduct vegetation classification development and fine-scale vegetation mapping of approximately 705,000 acres over four areas within Modoc, Lassen, Mendocino, Kern, San Diego, and Imperial counties of California. The classification and mapping efforts were completed as four projects, designated as Applegate, Eagle Lake, Point Arena/Stornetta, and Desert Renewable Energy Conservation Plan (DRECP).

This report describes the work effort for the Applegate study area. Separate reports were written for each of the other study areas of the contract. Point Arena/Stornetta was completed in 2020 and is reported in Buck-Diaz J., K. Sikes, J. Evens (2020). DRECP, which includes the subareas of Jawbone North, Salton Sea North, and Flat-Tailed Horned Lizard, was completed in 2020, and is reported in Reyes et al. (2021). Eagle Lake was completed in 2021 and is reported in Menke et al. (2021).

The Applegate study area totals 84,574 acres, and is composed of four subunits in Modoc, and Lassen counties of the Modoc Plateau region, within the Applegate Field Office District. The subunits are designated as Whitinger Mountain (6,340 acres), Tule Mountain (8,748 acres), Snake Lake (9,697 acres), collectively referred to as the Applegate East (AGE) subarea; and Applegate West (AGW) subunit or subarea (59,795 acres), also called the Applegate Extension as it was funded later than the Applegate East subarea. Work performed in this effort is based on the classification and mapping standards as outlined in the Survey of California Vegetation, Classification, and Mapping Standards developed by the California Department of Fish and Wildlife's (CDFW) Vegetation, Classification, and Mapping Program (VegCAMP) (VegCAMP, 2020). California Native Plant Society (CNPS), as a subcontractor to AIS, conducted any classification development work and accuracy assessment needed for this project.

BLM's goal is to develop fine-scale vegetation maps for all the public lands it manages in California. Previous and concurrent vegetation mapping of approximately 1,945,674 acres in the region was conducted by the California State University Geographic Information Center (GIC) at Chico from 2016 to 2021 for CDFW (Kreb 2021).

The vegetation classification, which follows Federal Geographic Data Committee (FGDC) and National Vegetation Classification Standards (NVCS), builds on the existing classification work previously conducted for the area by CDFW. The classification effort for the project was conducted in conjunction with concurrent mapping for BLM's Eagle Lake Field Office District (under same contract with AIS, see Menke et al., 2021). The classification analysis was based on new and previous surveys. Non-vegetative classes such as water bodies and land use are included.

Field reconnaissance was conducted by staff from AIS, accompanied on a few trips by VegCAMP and/or CNPS staff. AIS photointerpreters then created a map representing Vegetation Types (vegetation Alliance and, where applicable, Associations) and Percent Cover of different vegetative life forms. Map polygons were assessed for Exotics,

Development Disturbance, and other attributes (see Appendix A). The minimum mapping unit (MMU) for vegetation is 1 acre; exceptions are made for wetlands and riparian types, which are mapped to a 1/4 acre MMU. Land use polygons are mapped to a 1 acre MMU.

The geodatabase was produced using on-screen heads-up digitizing, with the data georeferenced to current one-meter National Agricultural Imagery Program (NAIP) imagery. Ancillary data and additional imagery sources were used to supplement attribution. The geodatabase passed quality control procedures before being finalized. Accuracy Assessments (AA) were conducted by VegCAMP and CNPS staff. Sample allocation locations for AA were created by VegCAMP for CNPS field crews to use during the field data collection. Once the field plot information was entered into a database, the point data was analyzed and scored by VegCAMP.

1.2 General Study Area

Figures 1 and 2 below show the current Applegate study area and its component subunits. The subunits are described below.

- Snake Lake This subunit lies on the lower slope foothills of Horse Mountain west of Lower (Alkali) Lake, on the western side of Surprise Valley in Modoc County. The western study area boundary follows the eastern edge of the Modoc National Forest boundary. The southern study area edge follows the Modoc-Lassen County line, which also corresponds to the northern edge of GIC vegetation mapping. The eastern and northern boundary of the study area follows the BLM land jurisdiction (just west of Modoc County Route 1, Surprise Valley Road) back to the national forest boundary on the west, just north of Emerson Creek.
- Tule Mountain This subunit lies between US Highway 395 and the Warner Mountains in Modoc County, south of the city of Alturas. The southern study area boundary follows the Modoc-Lassen County line, which also corresponds to the northern edge of GIC vegetation mapping. The eastern study area edge follows the western edge of the Modoc National Forest boundary. The northern edge abuts the southern edge of GIC vegetation mapping, and is just north of the South Fork of the Pit River. The western side of the subunit follows the eastern edge of Sections 3, 10, 15 (except the north half of northeast quarter), 22, and the east half of 27 (Township 39N, Range 13E) cadastral area.
- Whitinger Mountain This subunit lies in the rolling hills between Grasshopper Valley, Madeline Plains/Whitinger-Anderson Mountains, Ash Valley, and California State Highway 139, in Lassen County. The southern study area boundary approximates the upper edge of Section 18 (Township 36N, Range 11E), then follows the north edge of the GIC vegetation mapping boundary. The eastern side of the study area continues to follow the GIC vegetation mapping edge. The northern and eastern study area boundaries follow the Modoc National Forest (other than the southeast corner of Section 31 and the southwest quarter

of the southeast quarter of Section 28 (Township 37N, Range 11E), which are included in the study area).

Applegate West (Extension) – This is the largest of the subunits, and lies just west and abuts the Whitinger Mountain subunit in Lassen County. It lies between Grasshopper Valley on the east, Dixie Valley on the west, Slate Range on the south, and the Hayden-Silva Flat State Game Refuge on the north. The eastern study area boundary follows the west edge of the GIC vegetation mapping area. The southern boundary at the east approximates the top of Sections 11 and 12 (Township35N, Range11E). The boundary then heads northwest approximating a ridgeline, rounding two knobs in the north half of Section 29 (Township 36N, Range 11E), and heads east to Highway 139. From there the boundary follows the highway south to the bottom of the Township 35N line. It heads west along the township line where it meets the Modoc National Forest boundary and continues west. At the eastern quarter of the north edge of Section 11, (Township 35N, Range 10E), the boundary stairs-steps down to the national forest line at the south end of the north half of Section 22. The boundary follows the national forest line westward to the southeast corner of Section 36 (Township 35N, Range 8E). It then heads north following the edge of the range line to Section 13, where it follows the southern then western side of Section 13. The boundary then follows the national forest edge in a stair-step fashion to the northeast. The north edge of the study area again follows the Modoc National Forest boundary, except for the west half of the southwest guarter of Section 32 (Township 37N, Range 10E), the west half of the northwest guarter of Section 5 (Township 36N, Range 10E), the north half of the southwest quarter and south half of the northwest guarter of Section 9 (Township 36N, Range 10E), Section 10 (other than the northwest quarter of the northwest quarter, and the northwest quarter of the north east guarter), and the western guarter of Section 11, all within the study area. The boundary then heads east and follows the edge of the Whitinger subunit until it meets the GIC vegetation mapping study area.

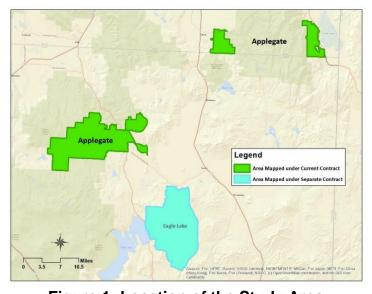


Figure 1: Location of the Study Area

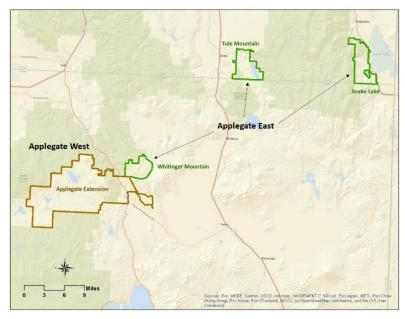


Figure 2: The Applegate Subunits

1.3 Ecological Region of the Study Area

The study area is located in the Modoc Plateau ecoregion, adjacent to the Cascade Range, Great Basin, and Sierra Nevada ecoregions, which are shown in **Figure 3.**

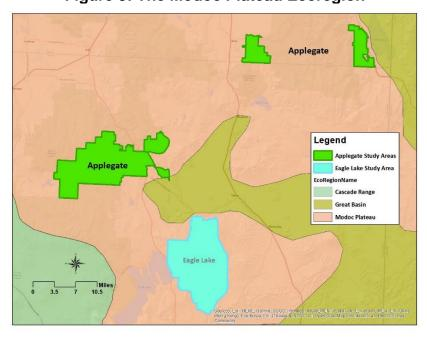


Figure 3: The Modoc Plateau Ecoregion

The project study area is composed of four subunits in northeastern California. The eastern and central subunits are in Modoc County and the western subunits are in Lassen County. The three smaller eastern study areas are referred to by the name of the USGS 7.5-minute quadrangle that the majority of the study area is located within (Snake Lake, Tule Mountain, and Whitinger Mountain), and are collectively referred to as the Applegate East subarea.

The eastern subunit (Snake Lake) is comprised of the east facing slopes of the Warner Mountains down to Surprise Valley, just south of the town of Eagleville. Only a small portion on the west of Snake Lake is located in the study area. A portion of the South Warner Contiguous Wilderness Area is in the northern section of the study area. Elevation ranges from about 4500 feet in Surprise Valley to about 6500 feet in the Warner Mountains. The western boundary follows the Modoc National Forest boundary and the eastern boundary basically parallels Surprise Valley Road. The Modoc/Lassen County line creates the southern boundary and the northern boundary basically follows BLM Wilderness Area boundary.

The central subunit (Tule Mountain) is located north of Tule Mountain, 2.5 miles east of the town of Likely, and extends north and south of Jess Valley Road. The Modoc/Lassen County line creates the southern boundary at around 5200 feet and the northern boundary is on the Likely Tablelands at 5000 feet. The western boundary follows the BLM boundary and the western boundary closely follows the BLM boundary. This area also includes most of the West Valley Reservoir and a portion of the Tule Mountain Wilderness Area.

The smaller western subunit (Whitinger Mountain) is in the eastern Cascade foothills, to the northwest of the Madeline Plains and Whitinger Mountain, about 11.5 miles as the crow flies from the town of Madeline. The western and northern boundaries roughly follow the Modoc National Forest boundary. The southern boundary parallels an unnamed 4WD road then turns to the north at Spooner Trough Canyon to form the eastern boundary. The eastern boundary continues north until it crosses Spooner Trough Canyon then shifts to the northeast. Elevation ranges from about 5800 feet to 6500 feet.

The larger westernmost subunit (Applegate West) is located west of State Highway 139 adjacent to Whitinger Mountain subunit. This portion of the study comprises just under 60,000 acres. The northeastern and western portions of the property includes portions of the Modoc National Forest lands and are separated out by broad low areas including Silva and Long Flats, Sheep Valley and Walton Meadow. Elevations range from approximately 4500 feet west of Coyote Reservoir to just below 7000 feet on the easternedge on the South Knob.

1.3.1 Snake Lake – East slope of Warner Mountains:

This area represents the easternmost portion of the study and is transitional between the Modoc Plateau and Great Basin Desert to the east. The study area is drained in the north by Emerson Creek and to the south by Silver Creek, both originating in the upper east slopes of the Warner Mountains. A small portion of the study forms a small localized interior basin that eventually drains into the ephemeral Snake Lake. The remainder of the region drains eventually into Lower Alkaline Lake to the east.

The easternmost portions of this study area follow the lower elevations of a steep escarpment adjacent to the Lower Alkali Lake. The escarpment rises an average of a thousand feet from the lakeshore and levels off into a tableland setting averaging 5600 feet. Vegetation along the escarpment was sampled in areas dominated by *Artemisia tridentata*, occasionally with a co-dominance of *Ericameria nauseosa*. Exposed areas of scree were also noted along the escarpment, containing sparse vegetation; often with species of *Elymus* and/or *Stipa* grasses. To the west, in the tableland settings, harsh substrate was sampled yielding extensive stands of *A. arbuscula* over an understory of *Poa secunda*. These areas were bisected by several seasonally flooded streams containing narrow bands of *Betula occidentalis*, *Populus trichocarpa*, and *P. tremuloides*.

Along the western margins of this subunit, elevations rise to nearly 7000 feet, forming the lower slopes of the Warner Mountains. Woodlands dominated by *Juniperus occidentalis* were sampled in settings dominated by understories of *Cercocarpus ledifolius, Artemisia tridentata, A. tridentata ssp. vaseyana, A. arbuscula* and/or *Purshia tridentata* in a variety of age classes and cover densities. Highest elevations were noted to have *Abies concolor* and a variety of yellow pine species, mainly restricted to canyon bottoms and protected slopes.

Several burns in the region occurring in 1984, 2003 and 2004 make up about a quarter of this subunit and conform to extensive stands of shrub communities generally codominated by a low cover *Ericameria nauseosa* mixing with different species of *Artemisia* over dense mixtures of *Bromus tectorum* and *Elymus caput-medusae* grasses.

1.3.2 Tule Mountain – Likely Tablelands:

This area is drained by the South Fork of the Pit River, bisecting the northern edge of the study area approximately 2.5 miles west of the town of Likely. Averaging about 4500 feet in elevation, it is the lowest of the four subunits and contains only small areas of non-juniper dominated conifer stands. The area contains extensive areas of juniper regeneration but also large amounts of juniper removal northwest of Mud Lake, in addition to a recent burn in the southwest corner of the study that destroyed about 500 acres of juniper woodland in the mapping area.

Vegetation sampled along the Pit River yielded small stands of *Salix geyeriana, S. boothii,* and *S. lasiolepis,* frequently with *Populus trichocarpa* emerging from the shrub canopy. Small patches of *Cornus sericea* and *Prunus virginiana* were also noted adjacent to willow thickets; generally too small to map. On the northernmost of the Likely "tables", running along the northern edge of the study, an almost completely uninterrupted swath of Medusa-head grass (*Elymus caput-medusae*) was sampled just north of the escarpment forming the southern edge of the table. Along that escarpment, older juniper specimens were observed in sparse cover over a gravelly to cobble-sized substrate, often over a low cover of *Elymus spicata* and other native grasslands species. Further south, on variable terrain descending to the Pit River, woodlands dominated solely by *Juniperus occidentalis* in a variety of settings were sampled in covers ranging from 5-35%, often over a combination of weedy annuals and native grasses. These juniper stands continued across the Pit River with increasing understories of *Artemisia arbuscula* further south. On

steeper, well-drained juniper stands adjacent to the West Valley Reservoir, understories comprised mainly of a mix of *Artemisia tridentata* and *Purshia tridentata* were sampled over extensive areas.

1.3.3 Whitinger Mountain – West of the Madeline Plains:

The westernmost of the areas is also the highest, averaging over 6000' in elevation. The area contains easily over ¾ of the mixed conifer stands in the study region with *Pinus jeffreyi* dominating the landscape equally with juniper woodlands. These Jeffrey pine stands were sampled in more xeric settings where it co-dominated with *Juniperus occidentalis*, and in more mesic areas along the western fringe where *P. jeffreyi* strongly dominated the conifers over *Lupinus caudatus*, *Poa secunda* and *Symphoricarpos* spp.

Stands of *Juniperus occidentalis* dominated areas sampled in the eastern portion of the subunit with understory shrubs dominated by *Cercocarpus ledifolius*, *Artemisia tridentata ssp. vaseyana* or *A. arbuscula*. Very strongly dominant stands of *C. ledifolius* were also noted nearby. Evidence of extensive juniper removal were also observed west of Spooner Trough Canyon.

Extremely harsh substrate derived from andesite rhyolite volcanic parent material were sampled at the 6000 foot level containing a low cover of small shrubs and native grasses and forbs. These clay lenses were generally dominated by a low shrub cover of *Eriogonum sphaerocephalum* and other *Eriogonum* species, with *Allium platycaule* noted occasionally in small patches.

In a small burn area (noted to have occurred about 90 years ago), small stands of highelevation *Artemisia tridentata* ssp. *vaseyana* were noted occurring in low cover with a dense understory of *Wyethia mollis* along ridges in stands up to 5-10 acres in size.

1.3.4 Applegate West (Extension)

The Applegate Extension which encompasses part of the Pit River watershed comprises nearly 60,000 acres of Jeffrey pine forest, juniper woodland and sagebrush covered hills drained primarily by Willow and Indian Creek. The northern and eastern section is drained by Willow Creek which eventually flows into Ash Creek and drains into the Pit River near Big Swamp along the Modoc-Lassen County border. The western section is drained by Indian Creek, eventually entering Horse Creek which terminates at the Pit River near Little Valley. The study is overwhelmingly andesite basalt which in some areas yields a very harsh substrate dominated by uncommon examples of very sparse vegetation.

Averaging between 5500' and 6300', the eastern third of the subunit is dominated *Pinus jeffreyi* forests with isolated north slopes having a component of *Abies concolor*. Most of the western half of study area lies in the lowlands of Sheep Valley and Coyote Canyon, and is dominated by extensive stands of *Juniperus occidentalis* with an understory of *Artemisia arbuscula* totaling over 16,500 acres. The central portion of the subunit falls within the Hayden Hill-Silva Flat State Game Refuge and is transitional in elevation between the western lowlands and *the Pinus jeffreyi* forests to the east.

Juniper and pine types dominated the woodland sampling effort. Vegetation communities dominated by either *A. tridentata* or *A. arbuscula* were the most frequent shrub types sampled. The crew sampled subtle differences in the ratio of pine and juniper cover in addition to understory shrub composition in order to help determine the numerous associations under the juniper and pine Alliances that occur in this region. Detailed sampling was also accomplished along breaks between *A. tridentata* and *A. arbuscula* and in regions where *A. tridentata* co-dominated with *Purshia tridentata*.

Uncommon vegetation types were also sampled including a small shrub-dominated meadow noted to have a component of *Artemisia cana* in a portion of Long Flat Meadow near Catfish Reservoir. It was difficult to correlate this stand with other similar looking shrub-dominated meadows that were low in stature. The persistence of a rocky substrate, even in meadow setting precluded any presence of this species however. In these rocky but meadow-like settings, most stands were sampled to the *A. arbuscula* Alliance.

Extremely harsh substrate derived from andesite rhyolite volcanic parent material were sampled at the 5900 foot elevation containing a low cover of small shrubs and native grasses and forbs. These orange-colored clay lenses were generally dominated by a low shrub cover of *Eriogonum sphaerocephalum* and other *Eriogonum* species, with *Allium platycaule* noted occasionally in small patches.

CHAPTER 2: Methodology

2.1 Overview

The mapping effort began with the compilation of a preliminary mapping classification provided by CDFW based on existing Modoc area floristic classifications. As the current project floristic classification development progressed, the mapping classification was augmented as needed. The project staff of experienced photointerpreters then conducted field reconnaissance visits to prepare for the photointerpretation effort. Using geographic information system (GIS) technology, they applied their knowledge and observations of California vegetation to create a map of vegetation types. Codes representing a suite of other attributes were assigned to the vegetation polygons. Several quality control and accuracy assessment (AA) procedures were implemented prior to finalizing the geodatabase. A more detailed discussion of these methodology components follows.

2.2 Project Materials

2.2.1 Computer Software/Hardware

The mapping effort was conducted using Dell workstations with dual monitors. The extra monitor was helpful in viewing ancillary image sources and ground photos while the map was being created on the primary monitor. The maps were produced using Esri's ArcGIS software. The final map was delivered in ArcGIS 10.6 file geodatabase format.

2.2.2 Imagery

The digital orthophoto base for the mapping project was 1-meter NAIP imagery (true-color and color-infrared). The 2016 NAIP imagery was used as the base for the Applegate East subarea (Snake Lake, Tule Mountain, and Whitinger Mountain subunits). When the 2018 NAIP imagery became available, it was used as the base for the Applegate West (Extension) subarea. Another set of true-color digital imagery available through ArcGIS online (variable dates depending on scale viewed) was used as supplemental imagery to aid in the vegetation mapping effort. The vegetation mappers were able to bring this georeferenced imagery set directly into their ArcMap sessions.

The photointerpreters also referred to imagery available from the Internet, such as Google Earth, Google Maps, and Bing Maps. Google Earth allowed for viewing imagery from various months of previous years, which was helpful in assessing long-term trends and varying phenological appearances of the vegetation. The Google Maps and Bing Maps street view option was sometimes used where available. Although these supplemental sources were used, all delineations, in addition to all floristic and structural attributes, were based on the NAIP base imagery as previously stated.

However, in some instances, photointerpreters mapped to more recent conditions than shown on the base imagery. This was done only where field observations indicated large areas of change, such as cleared land, new urbanization, etc., that had been

created after the base imagery was flown. These areas were flagged in the field and subsequently evaluated back in the office. Polygon for these situations were mapped if the boundaries could be seen on post-base dated imagery (usually Google Earth) or determined by using visible features on the landscape such as fence lines or roads.

2.2.3 Ancillary Data

The distribution of vegetation on the landscape is influenced by a variety of environmental factors, such as geology, soils, topography, and fire history. Digital data sources addressing these factors helped the photointerpreters in the delineation of vegetation map units. Existing maps of vegetation were also a valuable reference. All of these data sources were georeferenced and viewed by the mappers within their ArcMap sessions.

The following sources, some of which were provided by partnering agencies, were used regularly throughout the mapping effort:

- Applegate Parcels Provided by CDFW
 - Modoc Private Lands
 - Lassen Private Lands
- 2. CalFIRE downloaded from http://frap.cdf.ca.gov/data/frapgisdata-subset.php
- 3. CA State Geology Maps downloaded from http://datagateway.nrcs.usda.gov
- 4. Digital Elevation Models via ArcGIS Online
- 5. Federal Lands downloaded from http://www.nationalatlas.gov/atlasftp.html
- 6. Indian Lands downloaded from for http://www.nationalatlas.gov/atlasftp.html
- 7. Roads GTLF Provided by BLM
 - Lassen County
 - Modoc County
- 8. Surface Management Area provided by BLM
- 9. Vegetation Modoc Plateau 2020 (GIC) Provided by CDFW
- 10. Wetlands CONUS BLM Areas downloaded from http://www.fws.gov/wetlands/Data/State-Downloads.html
- 11. Wilderness downloaded from http://www.blm.gov/wo/st/en.html

2.3 Floristic Classification

The floristic vegetation classification developed for the Modoc Plateau region is a means to organize and catalog the vegetation alliance, association, or plant community stands that occur within a given area. Because of the close proximity of Applegate and Eagle Lake study areas, both a part of the Modoc Plateau region, the classification development was conducted in concert, with data collection as separate efforts, but classification analysis as a combined endeavor over the entire region.

The floristic classification is derived from, and is represented by, the classification plot information collected through a limited amount of point data surveyed in and/or extrapolated from an area. The floristic vegetation classification and corresponding descriptions and keys are developed from a multi-step process through the

collaboration of CDFW, CNPS, NatureServe, and other partners, and is based on the hierarchical National Vegetation Classification System (NVCS).

2.3.1 Data Collection for Classification

CNPS collected classification samples in the two project study areas under the same BLM contract, i.e., Applegate and Eagle Lake, using stratified random sampling and directed, opportunistic sampling approaches. Existing GIS layers, such as CalVEG, elevation, and geology, were used to generate sample allocations to ensure multiple samples of each vegetation type were collected in the project areas. In particular, samples were spread across each study area and distributed among the vegetation types to represent rare and common types. Access to sites was factored into the sampling, including those lands where permissions were granted and areas that were proximate within approximately 500 meters from roads and trails to maximize efficiency in the field. CNPS timed the data collection to coincide with peak phenology to obtain adequate cover values and reliable plant taxa identification, such that sampling took place in June 2017 for Applegate East (AGE) subarea, and between June and July 2019 for Applegate West (AGW) and Eagle Lake (EL) subareas. The new data collection was funded for 3 weeks in AGE, 2.5 weeks in AGW, and 4 weeks in EL areas.

Field staff used the CNPS-CDFW Protocol for Combined Vegetation Rapid Assessment and Relevé Field Form (**See** the CNPS website for copies of the form and protocol). Also, CNPS supplemented the classification samples by using a more succinct CNPS Reconnaissance form (see Appendix D for the field forms). Protocols comply with state and national standards as defined by the Survey of California Vegetation (SCV) (VegCAMP 2020) and the US National Vegetation Classification (USNVC) (Faber-Langendoen et al. 2009, Jennings et al. 2009). Each survey location was digitally photographed and marked using a GPS device to produce a GIS map of the surveyed data points. Recorded data included plant species composition, species abundance, structure, site impacts, and environmental setting. Percent cover of plant species was visually estimated both individually and by vegetation strata (tree, shrub, herbaceous).

In addition to the data collected in 2017 and 2019, CNPS compiled other available vegetation sampling data from the region upon contacting partners for information. CNPS selected data found within the ecological subsections that overlap with the Applegate and Eagle Lake Districts. This included data from the BLM and Natural Resources Conservation Service's long-term monitoring (Assessment Inventory and Monitoring). The vegetation data was reviewed for quality and accuracy, and the compiled data was archived into a standardized MS Access database. CNPS used the USDA NRCS PLANTS Database (USDA, NRCS, 2015) to normalize the plant nomenclature and species codes. Data will be publicly available through CDFW's Biogeographic Information and Observation System (BIOS) and other data-sharing utilities upon project completion. The number of vegetation samples compiled and analyzed for vegetation classification is summarized below in **Table 1** (see Boul et al. 2021 for a display of the geographical spread of these surveys).

Table 1. Compilation of Vegetation Classification Samples for Applegate and Eagle Lake Subareas. Numbers in bold are within the project area boundaries.

Location of sampling	Entity	Type of survey	No. of samples
Modoc Plateau and Northwestern Basin & Range Ecoregion Sections	BLM and NRCS 2013-2018	Transects, AIM method (3-50 m and subplots)	459 (35)
Lava Beds National Monument	NPS 2010-2011	Relevés (100 to 1000 m2)	138
Modoc Plateau Ecoregion and Medicine Lake Lava Flows Subsection	USFS 1985-2017	Ecoplots (e.g., 400 m2 for woody stands)	462 (1)
Pine Creek and Fitzhugh Creek Wildlife Areas	CDFW 2006	Rapid assessments and Relevés	79
Modoc Plateau and Northwestern Basin & Range Ecoregion Sections	CDFW & GIC 2016- 2018	Rapid assessments and Relevés	697 (3)
Applegate East	CNPS	Rapid assessments and Relevés	65
Applegate West	CNPS	Rapid assessments and Relevés	62
Eagle Lake	CNPS	Rapid assessments and Relevés	102

2.3.2 Data Analysis for Classification & Vegetation Key, Descriptions

VegCAMP was also conducting vegetation mapping in the general vicinity of the project areas in tandem with the contracted effort. VegCAMP compiled data for those related projects, and, along with CNPS, co-analyzed the various datasets to classify vegetation from Modoc Plateau and Northwestern Basin & Range ecoregions, including the Applegate and Eagle Lake study areas. Data was imported into PC-ORD and converted into plot-by-species matrices. Taxa that occurred in a small number of plots (i.e., less than 5 plots) were removed to generate additional plot-by-species matrices that had lower alpha and beta diversity and lower coefficients of variation for species (typically <200%).

Hierarchical cluster analyses were employed to group similar surveys based on plant species composition and abundance. These groups, along with indicator species analyses, were interpreted to develop a hierarchical classification that defines the

vegetation types for a project area. This included cluster analysis with Sørensen distance and Flexible beta linkage method (McCune and Mefford 2006). Grouping levels with the lowest average p-values and highest number of significant indicators were used to drive the vegetation classification process. Each survey was assigned to an Alliance and an Association (if possible) based on the analyses results, along with information from existing classifications and related data. Upon assigning classification names, CNPS staff reviewed the classification to evaluate additions and changes to the classification to ensure compliance with the Manual of California Vegetation (Sawyer et al. 2009) and the US National Vegetation Classification (FGDC 2008, Jennings et al. 2009).

During the floristic classification development, CNPS updated the vegetation field key that was originally generated for portion of the region (Hickson et al. 2007), in which the key is organized by various characteristics such as layer (e.g., tree, shrub, herb), NVC name (e.g., Group, Alliance, and Association), and habitat (e.g., riparian/wetland, upland). This key provides users with the ability to assess vegetation types while in the field or while photointerpreting and delineating polygons. Field testing of the vegetation key was performed during the field reconnaissance for the mapping stage in 2019 and 2020. See Appendix E for an updated version of the field key. Also, crosswalks showing the relationship of the vegetation types in the classification to the USNVC and others (e.g. CWHR, CalVEG) are provided in the GIS vegetation map products.

Detailed vegetation descriptions were written for each Alliance including criteria such as: sample size, distribution in the study area, summarized environmental data, cover by lifeform, and summarized plant species composition, including percent constancy and abundance values for species in the type. Concept summaries also were written for associations (see Boul et al. 2021).

2.4 Mapping Classification

Mapping of the vegetation using the floristic classification may be limited by the constraints of the aerial imagery (color limitations and resolution), the minimum mapping unit (MMU) resolution for the project, or the complexity of the stands on the ground and their relationships with one another. Therefore, a mapping classification is developed to outline and catalog mappable vegetation units. The mapping classification contains mappable vegetation types, as well as what are called Mapping Units. Mapping Units are units that are not included in the floristic vegetation classification, such as sand, rock, mud, or approved units composed of multiple individual types that are not mappable due to MMU constraints but consistently occur together on the ground as ecologically related complexes (the latter being a rare exception). The mapping classification also includes additional attributes outside of the vegetation type, such as percent cover of conifer trees, hardwood trees, shrubs, and herbaceous vegetation; disturbance attributes, and others (See Appendix A).

For the current project, the map classification was based on the existing Modoc Plateau area vegetation mapping effort conducted by GIC and VegCAMP. New floristic classification analyses were completed for the AGE, AGW, and EL subareas. Mapping for AGE preceded AGW and EL due to timing of available funds. As a result, AGE was

completed before the classification analysis of AGW and EL commenced. Once AGW and EL classification development was complete, it became apparent that changes to the AGE classification was needed. As AIS mapping proceeded, potential changes to the mapping classification were brought to the attention of VegCAMP staff for possible floristic classification revision. At the completion of the project, the classification for AGE, AGW, and EL were all reconciled to one comprehensive mapping classification for the entire region.

2.5 Field Reconnaissance

Field reconnaissance/verification visits serve two major functions. First, they enable photointerpreters to relate the vegetation on the ground at each observation site to the signatures on the aerial imagery. Second, is to answer questions regarding vegetation assemblages that arise during the photointerpretation process and to check the mapping and attribution prior to delivering the data for accuracy assessment. In addition, with guidance from ecologists in the field, the photointerpreters become familiar with the flora, vegetation assemblages, and local ecology of the study area. At the same time, ecologists gain understanding from the photointerpreters' perspective about assessing vegetation through the framework of map creation.

Between June 2018 and July 2020, AIS conducted four field reconnaissance trips dispersed throughout the mapping area with one crew per trip. The trips are summarized in **Table 2**.

Table 2: Summary of Field Reconnaissance Trips

Trip No.	Dates	Staff from:	Location
1	June 4-8, 2018	AIS/CDFW	Applegate East
2	August 7-31, 2018	AIS/CNPS/CDFW	Applegate East
3	August 14- 18, 2019	AIS/CDFW Applegate West	
4	July 12-18, 2020		

Prior to each trip, AIS staff reviewed imagery on-screen to identify and select potential reconnaissance sites in close proximity to roads. Sites were selected to represent different vegetation types and percent cover, as well as variations in geography, landform, and abiotic factors such as percent slope, aspect, shape of the slope, and elevation. Multiple sites were chosen to provide alternatives in case one or more sites were to prove inaccessible. Field routes were planned to maximize the number of

vegetation types and ecological regions visited while taking into consideration time constraints and accessibility.

The field crew used the Collector application for ArcGIS on Apple computer tablets to facilitate navigation and data collection. The vegetation database imagery, roads, and any other pertinent ancillary data were loaded onto the tablet prior to the field trip.

During reconnaissance/verification, crews traversed the areas in 4WD vehicles and stopped at the preselected sites. Areas encountered in transit between initially selected sites, and areas of noteworthy or unusual significance, were sometimes added in the field as observation points. Also, observation points were frequently taken to mark the transition between vegetation types, with the intent of helping photointerpreters determine the edges of stands. A single observation point may have contained information about two or more stands. It was also possible for a given stand to be assessed in multiple places. Some stands of vegetation were remotely observed at a distance with the aid of binoculars. The location of these remote stands was determined using a compass and laser rangefinder. Field crew members recorded each location visited on a GPS unit and logged pertinent information in the Collector app on the tablet.

At many observation points, the crew took digital color ground photos. The photo number, photo direction, corresponding field point, and other pertinent information were recorded and available for reference during the mapping effort. The field data and ground photos were essential for correlating conditions seen on the aerial imagery to conditions on the ground.

Field crews from AIS collected almost 900 reconnaissance observations as shown in **Figure 4**.

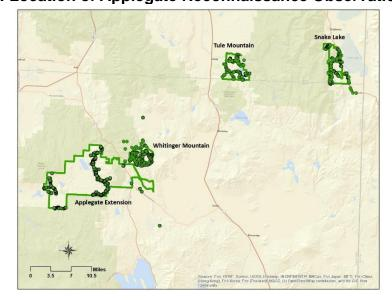


Figure 4: Location of Applegate Reconnaissance Observation Points

2.6 Photointerpretation Mapping Procedures

There are two distinct aspects of the photointerpretation mapping process. In what can be called the "photointerpretation process," the photointerpreter applies his or her understanding of photo signature and knowledge of the geographic characteristics of ground features to formulate a reasoned decision about how to represent a feature and what to call it. The "mapping process" involves the creation of the digital geodatabase through the use of computer hardware and software. In other words, the mapping process captures for subsequent users a permanent record of the results of the photointerpretation process. Both aspects happen simultaneously as a map is created.

2.6.1 Photointerpretation Process

Photointerpretation is the process of identifying map units based on their photo signature. All land cover features have a photo signature. These signatures are defined by the color, texture, tone, size, and pattern exhibited on the aerial imagery. By observing the context and extent of the photo signatures associated with specific land cover types, the photointerpreter is able to identify and delineate the boundaries between plant communities or signature units.

It should be noted that vegetation stature, as well as, the scale and resolution of the aerial imagery determine the visibility of individual plants, and the degree to which they can be photointerpreted. Trees and shrubs are usually visible as individuals on high-resolution digital imagery. However, grasses (other than bunch grass clumps) are rarely seen as individual plants.

Environmental factors, such as elevation, slope, and aspect, also play an important part in the photointerpretation decision-making process. Knowledge of these factors, and how plant communities respond to them, guides a photointerpreter in choosing from among Alliances with similar photo signatures. Beyond this, such knowledge enables vegetation mappers to create biogeographical models of expected vegetation communities where the vegetation types are indistinct on the imagery. This ecological approach produces a more accurate product than would be created by relying solely on extracting information from the imagery, which is subject to variations in clarity and ground conditions.

The detailed descriptions of each vegetation type found in Appendix B include numerous examples of the types of information the photointerpreters incorporate into their understanding of the models. To give some examples, one shrub Alliance may favor rocky slopes, while another is found at the perimeters of dry lakes. Some Alliances flourish on disturbed sites, while others cannot tolerate the cool temperatures at higher elevations. And, some Alliances are ubiquitous and found in a variety of settings.

The descriptions also discuss the relative percent cover of various plant species in the Alliance. Frequently, complicated relationships exist between the relative covers of plants, such as in Alliances named for indicator species having lower percent cover than other species present. Thus, both environmental setting and rules regarding relative cover factor into the intelligent delineation of vegetation polygons.

2.6.2 Mapping Process

Just as the use of mental models by experienced photointerpreters contributed to the production of a high-quality vegetation map, the use of tried-and-true mapping procedures allowed for the map to be produced in a highly efficient manner. For example, the study area was divided into modules that corresponded to USGS 1:24,000 topographic quadrangles or portions thereof. This expedited project work flow by enabling several staff members to work on the mapping effort simultaneously.

Each vegetation mapper brought one of the modules into his or her ArcMap session. Using an on-screen heads-up digitizing method, the photointerpreters had at their disposal a suite of standard and custom ArcMap tools to facilitate the creation of polygons. The photointerpreters generally viewed the imagery at scales ranging from 1:1000 to 1:3000. They used variations in signature to draft boundaries separating areas of different vegetation types and/or distinct categories of percent cover of several stature levels. To assist in boundary placement and coding decisions, photointerpreters also referenced supplemental imagery, vegetation field data, and other data, such as elevation contours and fire history. These sources were displayed in the ArcMap sessions as needed.

Photointerpreters assigned each polygon the appropriate attribute code string: Vegetation Type (Map Unit), five different Percent Cover types, Exotics, Roadedness Disturbance, Development Disturbance, Anthropogenically Altered Disturbance, Isolated Tree Modifier, *Juniper occidentalis* Expansion Modifier, Restoration Modifier, Tree Size, Tree Height, and Method ID. The map classification is presented in Appendix A.

A custom coding menu enabled values to be assigned efficiently, minimizing the possibilities for entry errors. The codes themselves were entered as numeric values, which are easier to input and manipulate than alphanumeric codes or drop-down menus. Numeric code values also allow for the hierarchical grouping of like vegetation communities, reminding the mapper at a glance which Alliances and Associations are found in a particular hierarchical grouping. Once the geodatabase neared completion, the numeric code values were replaced with the actual vegetation type names.

As the individual modules were completed, they were edge-matched and checked for invalid codes and topology errors. As mapping progressed, completed modules within a subarea unit were joined together. These database units were subject to further processing, edge-match checks, and review by a senior staff member before being delivered to VegCAMP for AA allocation, prior to AA data collection by CNPS. Quality control procedures implemented during the mapping effort and before final delivery of the data improved the consistency and accuracy of the overall database. Quality control and accuracy assessment will be discussed in greater detail in later sections of this report.

2.6.3 Mapping Criteria

As discussed above, reference sources, photointerpretation training, knowledge of vegetation communities, as well as the use of appropriate GIS tools, are all essential in

creating a quality vegetation map. However, without the establishment and refinement of mapping criteria, a given vegetation map could be riddled with discrepancies, as different staff members approach the task with different assumptions and styles. Guidelines and rules regarding exceptions, special situations, and minimum feature size are discussed and disseminated to all staff members before and during the mapping effort. This creates a clear and consistent product. Establishing criteria also makes the mapping process more efficient, as individual photointerpreters do not have to pause too long to consider how best to capture the more common ambiguous situations that are confronted.

The specific criteria for each attribute type are discussed below under the appropriate heading.

2.6.3.1 Vegetation Type (Map Unit)

The final map contains 91 types that were mapped, composed of 27 Alliances and Alliance-level types such as Provisional Alliances, Semi-natural Stands, and Mapping Units; 47 Sub-alliance-level types, such as Associations, Sub-alliance, and Sub-alliance Mapping Units; and 9 miscellaneous classes relating to features such as agriculture, water, and urban disturbance; and 8 upper-level hierarchical types, such as Class, Subclass, Macrogroup and Group. When the photointerpreter could not confidently classify a polygon at the Alliance level, the polygon was assigned a broader upper-level code. This was most common with herbaceous communities, whose differences at the Alliance level are often not readily discernible on imagery. Each map unit is described in Appendix B; the map classification is presented in Appendix A; and a summary table of polygon counts and acreage by map unit is presented in Appendix C.

2.6.3.1.1 Vegetation Mapping Considerations

Minimum polygon size is an important consideration when creating and viewing a vegetation geodatabase. The choice of an MMU is influenced by the clarity of the imagery, the purpose of the data, and time and budget constraints. MMU can vary for different categories of features being mapped.

The map classification presented in Appendix A indicates the MMU for each map unit class. In this project, the MMU for upland vegetation is 1 acre. This encompasses the majority of the stands mapped. Exceptions were created for vegetation stands of special significance. In this mapping effort, riparian vegetation and wetland types were mapped to a 1/4 acre MMU. Polygons representing land use were mapped with a 1 acre MMU.

CDFW's long-range goal is to map vegetation for the entire state of California. This is accomplished as funding or need allows, one area or project at a time. The BLM vegetation geodatabase created in this project is to be incorporated into the Statewide vegetation mapping effort. The general Statewide mapping criteria (VegCAMP, 2020) specifies an MMU of one acre for non-desert environs.

A summary of the minimum mapping units for this mapping effort is presented in **Table 3**.

Table 3: Minimum Mapping Units

Mapped Feature	Minimum Mapping Unit Desert
Riparian vegetation; wetlands	1/4 acre
Water: perennial streams and lakes/ponds, dammed ephemeral ponds,	1/4 acre
Land use: agriculture, built-up, water impoundment features	1 acre
Upland vegetation	1 acre

The establishment of an MMU entails the need for making rules for aggregating stands below MMU. In general, similar life forms are aggregated together: tree-dominated types are aggregated with other tree-dominated types, shrub types with other shrub types, and herbaceous types with other herbaceous vegetation types. However, if possible, wetland vegetation types are not aggregated with upland types, even if they are in the same life form. Another guideline is that a unit below MMU is aggregated with the vegetation type that completely surrounds it. Finally, if a unit that is below MMU is the same life form as two adjacent larger stands, and the adjacent stand types are very dissimilar in environment, the unit may be aggregated with the more similar adjacent type.

In addition to establishing MMU size, guidelines were formulated for the minimum mapping width (MMW) of a map polygon. The rule of thumb was to make the minimum width roughly half the width of a square MMU box. This guideline did not preclude the creation of polygons where a small section fell below the minimum width, as long as the greater portion of the polygon met the stated criteria in an attempt to capture the continuity of linear types, such as riparian or wetland units.

Another type of mapping consideration pertains to sparsely vegetated to nonvegetated types. It was assumed that all vegetation polygons contained some unvegetated or barren areas. On the other hand, sparsely vegetated to nonvegetated types were not mapped in the database unless they met the minimum mapping resolution and could exist as standalone polygons. An example of this is the Columbia Plateau cliff, scree and rock Mapping Unit.

2.6.3.1.2 Miscellaneous Classes

Miscellaneous classes includes types that are not covered by the floristic classification. In order to have a comprehensive vegetation map, these types need to be included. Classification categories include types, such as agriculture, urban disturbance, and water features.

Agriculture includes woody agriculture and non-woody row and field agriculture. An important consideration in mapping agriculture is deciding whether a plot of land that was farmed in the past should still be considered as active agriculture. A currently inactive plot of agricultural land may have been abandoned permanently, or it may just be in a fallow phase before farming resumes. To handle the uncertainty in such cases, a decision was made to review image sets covering the five years prior to the base imagery date. If the imagery showed that the land had been actively farmed in any of those years, then it was mapped as agriculture.

Areas of non-agricultural human activity were categorized as either the generic Built-up & Urban Disturbance (all built-up land use activities), or Anthropogenic Areas of Little or No Vegetation (non-built-up clearings).

Water was mapped with an MMU of one acre. Distinctions were made between perennial stream channels, small earthen-dammed lakes and ponds, and other undifferentiated water features.

It should be noted that percent cover was not evaluated for most of the Miscellaneous Classes. A description of each of the Miscellaneous Classes can be found in Appendix B.

2.6.3.2 Percent Cover

Percent cover, also referred to as "density," is a quantitative estimate of the aerial extent of the living plants for each vegetation layer within a stand. Cover is the primary metric used to quantify the importance or abundance of a life form and/or species.

Photointerpreters formed separate polygons when there were changes from one cover class to another within a vegetation type or mapping unit as long as the resulting polygons were at least triple the size of the applicable MMU. A given vegetation polygon might have been subdivided due to cover differences regardless of which strata the cover difference occurred in. For example, two adjacent polygons in the geodatabase may have had the same hardwood tree vegetation type assigned but different cover values for shrubs (for example, 12% versus >23%).

The photointerpreters considered the coverage pattern of each life form before assigning a cover code to the polygon. To ensure consistency, it was helpful to compare percent cover values of polygons with clumped and unevenly distributed vegetation to those of similar-sized polygons with an even distribution of plant cover.

Photointerpreters assess the total cover of vegetation by considering the cover of the different life forms visible on the imagery, including nonvegetated areas. The total percent cover of trees, shrubs, herbaceous and nonvegetated areas had to add up to 100 percent. The cover percentages for each life form was then assigned to each corresponding attribute field for each polygon

Vegetative cover for a given polygon is assigned for woody vegetation (conifer, hardwood, shrubs) as a whole integer. Herbaceous vegetation is attributed to the following category ranges:

1 = None or Not Observable, <2%

2 = 2-9%

3 = 10-40%

4 = >40%

999 = Not applicable/Not assigned

2.6.3.2.1 Percent Cover Mapping Considerations

It is important to note that the photointerpreters could only accurately quantify the vegetation that is visible on the aerial imagery. Therefore, "bird's eye" total cover was mapped, meaning that the cover of understory layers which were obscured by overstory layers was not included. For this reason, total cover for shrubs and herbaceous plants may be underestimated if their extent was hidden under the crowns of trees, and may differ from assessments done on the ground by field crews.

Where the cover of a particular life form is very sparse, it can be difficult to decide between a cover class "0" (None or Not observable) and "1" or "2". The

photointerpreters looked for the <u>consistent</u> presence of very sparse types throughout a polygon before assigning it a cover class of "1 "or higher.

Where overstory cover exceeds 40 percent, such as closed canopy forests and dense riparian stands, it was considered too dense to give a reliable estimate of lower tier canopy or understory percent cover. In these situations the code assigned for percent cover for the understory life forms would be "Not applicable/Not assigned." This same criterion is used in Statewide mapping efforts.

The date that the aerial photography mission is flown influences the percent cover assigned to vegetation types. Subsequent field verification and accuracy assessments must take into consideration the following factors that can cause apparent discrepancies between the percent cover evident on the imagery and percent cover seen in the field:

- Seasonality The percent cover of most plants is variable due to their annual growth cycle. Depending on whether the aerial imagery was taken during the wet season or the dry season, a mapped unit could show a different percent cover on the aerial imagery than is observed during an on-site visit at a different time of the year. Differences in leafiness (cold deciduous, drought deciduous) can affect plant cover determination. Leaf-on conditions obscure the understory. Imagery of leaf-off conditions would allow photointerpretation of the understory, but make it difficult to identify the overstory species since there is no foliage present.
- Annual variability The environmental conditions at the time of the imagery (wet vs. drought years, flooding, etc.) may contrast with the conditions seen during onsite field visits thus resulting in differences of the percent cover assigned to a polygon in the field versus those assigned during photointerpretation.
- Dead vegetation –When vegetation is dead, it is not counted in the cover class analysis; however, vegetation in a stressed phenology state is included in the cover class density. Determining the difference between dead and stressed vegetation solely through photointerpretation is difficult, so field information reflecting the conditions on the ground is used when possible. Where dead vegetation is so dense as to obscure the understory vegetation, then the understory vegetation cover class is coded as "Not applicable/Not assigned."

2.6.3.3 Exotics

Photointerpreters assigned each existing polygon a code reflecting the level of impact by exotic invasive species such as *Bromus tectorum* grass . Polygons were not created or split because of differences in the presence of exotics. **Table 4**, adapted from Appendix F of *2013 California Desert Vegetation Map and Accuracy Assessment in Support of the Desert Renewable Energy Conservation Plan* (VegCAMP, 2013), presents the map classes for Exotics.

Table 4: Map Classes for Exotics

Code	Range	Discussion
0	None visible	Sparse herbaceous vegetation with a minimal to low relative cover of exotic species; based on field data, no evidence of exotics in sampling, no evidence of exotics on imagery and based on modeling, assumed not present or not regular in the stand.
1	Patches of exotics visible, but cover not significant (relative cover to total <33%)	Sparse to moderate cover of herbaceous vegetation with a low to moderately high relative cover of exotic species. Patches of exotics are visible, but cover is not significant.
2	Exotics (particularly herbaceous) significant and cover may exceed dominant vegetation strata (relative cover <66%)	Exotics are significant and cover may exceed the dominant vegetation strata. Areas of higher disturbance are likely to be in this category.
3	Stand characterized by exotics (vegetation type is "exotic") (relative cover >66%)	This is reserved primarily for Alliance-level calls which are defined by exotics; stands are characterized by exotic vegetation (as defined by the map unit). Examples of this are stands of <i>Bromus tectorum</i> .
9	Not applicable/Not assigned	Exotics are not applicable when the MapUnit is 9230, 9300, 9310, 9320, 9800, 9801, 9803, 9805.

2.6.3.4 Roadedness Disturbance

Roadedness Disturbance is defined as the level of impact in a polygon by paved and unpaved roads, off highway vehicle (OHV) trails, railroads, berms, and covered aqueducts. Impact is defined by the proportion of any polygon that is contiguously without these features, as shown in **Table 5**. The table is adapted from VegCAMP (2012). Roads following polygon boundaries were not included in the assessment. Each existing vegetation polygon was assigned a Roadedness Disturbance class. Polygons were not created or split because of differences in roadedness.

The Roadedness Disturbance code reflects the combination of the amount of roads in the polygon and the roads' effect on the contiguous space that has no roads – that is, where the roads fall within the polygon. This definition of roadedness has the advantage of helping to identify roadless areas, but the disadvantage of being scale independent. For example, any polygon with a road more or less bisecting it will be assigned a code of Moderate, regardless of size. This means that a very large polygon with a "Moderate" Roadedness Disturbance code might still contain an extensive roadless area.

Table 5: Map Classes for Roadedness Disturbance

Code	Range	Example
0	None visible	
1	Low: at least 2/3 (67% to 100%) of the vegetation polygon area is roadless	
2	Moderate: between 1/3 and 2/3 (33% to 66%) of the vegetation polygon is intersected by roads of any kind	
3	High: less than 1/3 (<33%) of the vegetation polygon lacks roads of any kind	
9	Not applicable/Not assigned	Roadedness is not applicable when the MapUnit is 9200, 9210, 9220, 9300, 9310, 9800, 9801, 9803, 9804, 9805.

2.6.3.5 Development Disturbance

Development Disturbance accounts for the level of impact by structures and settlements that are smaller than the MMU criteria for land use. Structures may include buildings, tanks, trailers, metal electrical towers, communication towers, and utility and mining structures. This attribute includes paved parking lots and collapsed structures. Note that it also includes debris such as junked vehicles, major trash dumping, etc., the removal of which could result in a vegetation stand that could be in very good to pristine ecological condition. Disturbance that does not involve these types of features is accounted for in Anthropogenically Altered Disturbance. Polygons were not created or split because of differences in development disturbance, but existing vegetation polygons were assigned a Development Disturbance class. **Table 6**, adapted from Appendix F of 2013 California Desert Vegetation Map and Accuracy Assessment in Support of the Desert Renewable Energy Conservation Plan (VegCAMP, 2013), presents the map classes for Development Disturbance.

Table 6: Map Classes for Development Disturbance

Range Discussion

Code	Range	Discussion
0	None visible	There are no noticeable junk piles, isolated homes, structures, etc. within the polygon.
1	Low; less than 2% of polygon affected	Junk piles, structures, cement pads, etc. are inconsistently distributed at very low density.
2	Moderate; between 2% to 5% of the polygon affected	Multiple examples of dispersed junk, buildings, or other structures, etc. are visible throughout the polygon. There may be a dense concentration of development within a single or few parts of the vegetation polygon.
3	High; more than 5% of polygon affected	Multiple examples are evenly distributed in a vegetated polygon; typically meets the 2.5 acre threshold to map a "Built-up and Urban Disturbance" (9300) polygon. However, mines or open pits coded as 9300 may be assigned a Development Disturbance code of 0, 1, 2, or 3 depending on the amount of structures or debris present in the polygon.
9	Not applicable/Not assigned	Development Disturbance is not applicable when the MapUnit is 9200, 9210, 9220, 9801.

2.6.3.6 Anthropogenically Altered Disturbance

This indicates the level of impact on vegetation through tillage, scraping, mining, etc. Disturbance from structures, pavement, or debris is not included here but is addressed in Development Disturbance. Anthropogenically Altered Disturbance captures past disturbances in the landscape that are still visible through their impact on vegetation, but do not have enough of an impact to change the vegetation type or percent cover range. For example, striations from former cultivation may be present on parcels of land that have not been under agriculture for decades. Anthropogenically Altered

Disturbance is typically bounded by a straight-line feature such as a fenceline or road, implying man-induced activity. Not included are small clearings caused by OHV traffic at road intersections, fire effects, and powerline tower pedestal clearings.

Polygons were not created or split because of differences in anthropogenically altered disturbance, but existing vegetation polygons were assigned one of the classes presented in **Table 7**, which was adapted from Appendix F of VegCAMP (2013).

Table 7: Map Classes for Anthropogenically Altered Disturbance

Code	Range	Discussion
0	None visible	No ghost lines of tilling, differential effects of enclosure/exclosure fencing, effects of grazing/browsing, etc. are visible.
1	Less than 33% of polygon is affected and/or impact is seen but does not affect vegetation cover or type	Less than 1/3 of a vegetation polygon has visible evidence of clearing, prior agricultural activity or other effects.
2	Between 33% to 66% of polygon is affected	A vegetation polygon has more than 1/3 but less than 2/3 visible effects of clearing, prior agricultural or other effects.
3	More than 66% of polygon affected	A vegetation polygon has more than 2/3 visible effects of clearing, prior agricultural or other effects.
9	Not applicable/Not assigned	Anthropogenic alteration is not applicable when the MapUnit is 9801.

2.6.3.7 Method ID

This attribute was used to indicate how the MapUnit coding decision was reached for a polygon by identifying what type of field data (if any) was used to support the vegetation type assignment. For polygons that did not have any corresponding point data, the value of "photo interpretation" was assigned. The Method ID attribute facilitated the accuracy assessment sample allocation process, as polygons that had reliable field information for type assignment could be identified and omitted from the final allocation.

The following is a list of the values used:

- 1 Rapid Assessment (current project)
- 2 Relevé
- 3 Field Verification
- 4 Photo Interpretation
- 5 Adjacent Stand: Information or Ground Photo
- 6 Reconnaissance (current project)
- 7 Other Information
- 8 Older Plot Data
- 9 Older Recon Data

10 - Accuracy Assessment

60 - Additional Recon Information

2.6.3.8 Isolated Tree

The Isolated Tree attribute is a binary field (yes/no) indicating polygons that have a presence of trees too low to assign a percent cover. It may assist in denoting habitats where raptors can perch on isolated trees to look for prey, such as sage grouse. It is frequently used for nearly treeless sagebrush flats.

1 = Yes

2 = No

2.6.3.9 JuOc Expansion

The JUOC Expansion attribute describes invasion of *Juniperus occidentalis* into stands. It can denote expansion of young junipers into any habitat, including juniper or other conifer woodlands, meadows, shrublands and upland grasslands). "Young" is defined as less than 6" diameter at breast height (dbh).

0 = Non visible

1 = 0-1% young

2 = 1-4% young

3 = 4-10% young

4 = >10% young

999 = Not applicable/Not assigned

2.6.3.10 Restoration

The Restoration attribute describes several types of restorative activity. Primarily indicates restoration of grassland habitats for grouse by cutting down large swaths of juniper, often left dead in place. There are 6 categories, but the only category used frequently is juniper removal.

1 = Not obvious

2 = JUOC removal

3 = Grass/forbs seeding

4 = Shrub/tree planting

5 = Thinning (Pine, JUOC)

6 = Other (see comments in Notes field)

999 = Not applicable/Not assigned

2.6.3.11 Size (Modal CWHR Size Class for Trees) (inches)

CWHR Size were mapped for forest and woodland types only, as part of the photointerpretation process.

1 = Seedlings (<1")

2 =Saplings (1-6")

3 = Pole (6-11")

4 = Small (11-24")

5 = (Medium-Large (>24"))

6 = MultiLayer

999 = Not applicable/Not assigned

2.6.3.7 Height (Modal Tree Height) (meters)

Height attribution was mapped for forest and woodland types only, as part of the photointerpretation process. The classes are given as ranges of values.

```
1 = <1/2m

2 = 1/2-1m

3 = 1-2m

4 = 2-5m

5 = 5-10m

6 = 10-15m

7 = 15-20m
```

8= 20-35m

9 = 35-50m

10 = >50 m

999 = Not applicable/Not assigned

2.6.4 Quality Control

Quality control was an iterative process, conducted at many phases of the mapping effort. For the entire duration of the project, photointerpreters consulted with one another as each module was mapped. This sharing of perspectives and examples ensured consistency in the mapping decisions made throughout the study area.

Completed modules were subjected to a series of automated checks. Any instances of invalid codes, uncoded polygons, adjoining polygons with the same code, or topology problems were flagged for correction by the photointerpreter. Another type of automated check verified that illogical combinations of codes were not used. For instance, a polygon coded as a conifer tree type must have a conifer cover code in Conifer Cover attribute field. Additionally, each photointerpreter reviewed his or her completed module for consistent application of codes and MMU considerations. When adjoining completed modules were edge-matched, any mapping discrepancies found at the edges between modules were corrected and, if necessary, changes were applied throughout the modules.

When all the modules were joined together, a senior photointerpreter reviewed the data for registration of linework to the base imagery and for code accuracy and consistency. Automated final checks were again conducted for invalid codes and code field correlations. Topological errors were checked, as were any edge-match problems. Another round of quality control was conducted after AA results had been applied to each of the subarea units.

2.7 Accuracy Assessment

To validate the vegetation maps, an accuracy assessment (AA) was performed in the Applegate subarea. Polygons from the vegetation geodatabases were allocated for AA using a stratified random sampling, in which allocated polygons were distributed across the mapped units so that both rare and common types were represented. For the contracted subareas, CDFW staff provided in-kind time to allocate the accuracy assessment polygons. The sample allocation of polygons to select for visitation took the following parameters into consideration: land ownership, proximity to roads and trails (e.g., within 500 meters), other accessibility issues (e.g., slope steepness), and a targeted number of allocated polygons based on the number of vegetation types.

Using the field key and descriptions developed during classification analysis, field staff visited allocated polygons to determine the vegetation type, without knowledge of the polygon attribution. For a polygon to be validly assessed for accuracy, at least 20% of its area has to be viewed, however, usually >50% of the area is viewed. For each AA survey, the location of the survey was marked using a GPS device (i.e. iPad, Trimble, Garmin), and ground photos were taken at the AA GPS location. The field staff provided a primary vegetation type call and a list of dominant plant species, along with percent cover estimates by species and by vegetation strata. If a polygon contained more than one mappable vegetation type, notes were provided for how the polygon should be divided, and a separate survey was taken for each type meeting the minimum map unit size. See Appendix D for the AA field form.

AA field data was entered into a standardized database developed by CDFW and CNPS. CDFW ecologists, independent from CNPS field and AIS mapping staff, scored the accuracy of the vegetation geodatabase based on a fuzzy logic method as used for the Survey of California Vegetation (VegCamp 2020). CDFW staff reviewed each AA and removed from consideration any samples that had problems associated with access, vegetation identification, visibility, or significant changes in land use or vegetation since the date of the imagery on which the map was based. If the field crews could not identify the vegetation type based on the field key or incorrectly identified the type, staff assigned the correct type based on the species covers recorded in the AA, any additional notes taken by the field crews, and sometimes the field photos.

AA scores were calculated by vegetation type and results were summarized in the form of a contingency table, so that specific and systematic errors could be addressed by the photointerpreters. Two forms of accuracy (User's and Producer's) can be estimated from the data (Story and Congalton 1986). User's accuracy provides an estimate of commission error, or how well spatial mapping data actually represents what is found on the ground; i.e., when the user goes to a location mapped as a certain class, the resulting probability that it is in fact that class is provided (with a percent accuracy). Producer's accuracy, on the other hand, measures omission error, or the probability that vegetation of a given class in the field is mapped as that class. Producer's accuracy may inform the mappers how well a mapping class can be detected by the photointerpreters (Story and Congalton 1986, Lea and Curtis 2010). Both user's and producer's accuracy were calculated. Once a subarea had been scored, the accuracy

Chapter 2 29

assessment results were reviewed by senior photointerpreters. In some cases, the photointerpreter flagged a specific AA finding for follow-up discussion and review with the AA ecologist staff, resulting in either accepting, modifying the AA call, or eliminating the AA point out of the analysis. Once AA review was completed, any types not achieving 80% accuracy were further evaluated in consultation between the ecologists and mapping staff. The photointerpreters then revised the polygons based on the AA results.

A fuzzy logic method was used to score each AA survey, rather than simply denoting whether a sample was correct or incorrect (Congalton and Green 2009, Gopal and Woodcock 1994, Hagen 2003). Each field-verified polygon was scored according to a set of decision rules **(Table 8)**, with a total of 5 possible points for each. Scores were summed for each vegetation type, then divided by the total possible score and multiplied by 100 for a percent accuracy. Additionally, a total overall accuracy was calculated by counting up the AA surveys that were deemed correct (score of 5, or 100%) or acceptable (score of 3 or 4, or 60% or 80% accurate), and then dividing that count by the total number of AA surveys scored across all vegetation types.

Table 8. Accuracy Assessment (AA) Scoring Rules and Points.

Code	Reason for Score	Score
А	PI completely correct.	5
В	The PI chose the correct Group OR the next level up in the hierarchy.	4
С	Threshold/transition between PI (Producers') call and Final (Field assessed) call. This was used when cover values of the dominant or indicator species were close to the values that would key to the PI's type (e.g., an AA call of <i>Yucca brevifolia</i> Alliance for a stand with 1% evenly distributed <i>Yucca brevifolia</i> over <i>Larrea tridentata</i> – <i>Ambrosia dumosa</i> would get this score if the PI call was <i>Larrea tridentata</i> – <i>Ambrosia dumosa</i> Alliance with <1% <i>Yucca brevifolia</i>).	4
D	Correct at Macrogroup level OR next level up in hierarchy.	3
E	Based on close ecological similarity. Ecological similarity addresses assessed and mapped calls that contained vegetation with overlapping diagnostic species but were not technically closely related in the NVCS hierarchy. This was common in stands that contain a mix of species of late and early seral vegetation types and also common in zones of overlap between ecoregions.	3
F	Correct at Division level (OR next level up in hierarchy).	2

Chapter 2 30

Code	Reason for Score	Score
G	Some floristic/hydrologic similarity. This addresses cases in which the mapped and the assessed vegetation type had different diagnostic species, but bear some similarity in ecological traits based on predicted and actual setting such as hydrologic regime, overall climate, or successional state.	2
Н	Correct only at Lifeform, without any floristic similarity.	1
I	No similarity above Formation and incorrect life form.	0
J	Survey removed because there was a significant change in the polygon (e.g., the stand was burned, developed, or cleared since the date of the base imagery).	no score
K	Survey removed because inadequate portion (<20%) of the polygon was viewed by the field assessment.	no score
L	Survey removed because field/PI data are incomplete, inadequate or confusing (e.g., cover values were not provided for key species in the stand).	no score
М	Supplementary record not scored (for multiple point assessments within a polygon where the AA call was the same).	no score

Chapter 2 31

CHAPTER 3: Results

This section presents results for the floristic classification effort, vegetation mapping for the subareas, and accuracy assessment.

3.1 Floristic Classification

CNPS staff collected 65 new surveys in the Applegate East subarea, 62 in the Applegate West subarea, and 102 in the Eagle Lake subarea in the spring—summer of 2017 and 2019. CNPS also collaborated with CDFW staff who collected and/or compiled an additional 1,835 samples combined with these new surveys to develop a comprehensive classification for the region. The classification analysis resulted in recognizing 61 Alliances and 51 Associations within the greater Modoc – Lassen county areas, within the Modoc Plateau and Northwestern Basin and Range ecological regions. Of this area, the subset of surveys specific to the Applegate East & West and Eagle Lake study areas included 32 Alliances and 51 Associations. See **Table 9** for a summary of the classification units at the Association level for these local study areas. Since some of the Association-level classification units were too difficult for photointerpreters to map at that finer scale, sometimes higher-level Alliance, Groups or Macrogroups were mapped instead of Associations (e.g Vancouverian - Rocky Mountain Montane Wet Meadow and Marsh Group instead of *Carex simulata, Juncus nevadensis*, or similar Associations).

Upon developing this classification, CNPS assisted CDFW in updating an existing field key to vegetation types of the Modoc – Lassen county region (See Appendix E). Vegetation Alliance and Association descriptions for each type sampled in the region were written, based on the compiled vegetation sampling data from the region. See Boul et al. (2021) for these descriptions. Most of the units that were mapped have local descriptions, and the MCV online includes fuller statewide descriptions (see <a href="https://example.com/thesampl

This classification provided updates to the statewide Alliance definitions, including the following. Four new Alliances were described, namely Eriogonum spp. / Poa secunda Dwarf-shrubland Alliance, Bidens cernua – Euthamia occidentalis – Ludwigia palustris Wet Herbaceous Alliance, Navarretia leucocephala ssp. minima - Plagiobothrys cusickii Herbaceous vernal pool Alliance, and Pinus ponderosa / Shrub Understory Woodland Alliance. Twenty-nine new Associations were defined such as Artemisia arbuscula -Eriogonum (microthecum, sphaerocephalum) Association, Eriogonum sphaerocephalum / Poa secunda Association, Taraxia tanacetifolia – Iva axillaris provisional Association, and Juniperus occidentalis / Artemisia tridentata – Purshia tridentata Association. Other classification changes including merging of ecologically similar types such as parts of three previous Alliances were merged into a montane Danthonia californica - Deschampsia cespitosa - Camassia quamash Herbaceous Alliance; at least three riparian scrub Alliances were merged into Salix boothii – Salix geveriana - Salix lutea Shrubland Alliance; and two montane upland Alliances were merged into the Prunus emarginata - Holodiscus discolor Shrubland Alliance. The classification also resulted in redefining of Alliance concepts, including a montane

chaparral type was expanded to *Arctostaphylos patula* – *Arctostaphylos nevadensis* Shrubland Alliance, and another montane shrubland Alliance was expanded to *Amelanchier utahensis* – *Cercocarpus montanus* – *Cercocarpus intricatus* Shrubland Alliance.

Table 9. Vegetation Classification in the Applegate East (AGE) & West (AGW), and Eagle Lake (EL) Subareas, Organized by Lifeform (MapUnit code noted when available. Higher level classifications above alliance are displayed in bold. Number of classification surveys per area are provided along with the number of Accuracy Assessment surveys in parentheses.)

Map Unit	Map Unit			
Code	wap omit	AGE	AGW	EL
11110	Abies concolor Alliance	(1)		(2)
	Abies concolor – Pinus ponderosa / Amelanchier			
11111	alnifolia Association	2 (1)	(1)	4 (8)
	Central Rocky Mountain Ponderosa Pine Open			
14100	Woodland Group			(1)
16110	Juniperus occidentalis Alliance	2	(1)	(1)
	Juniperus occidentalis – (Pinus jeffreyi – Pinus			
	ponderosa) / Cercocarpus ledifolius			
16117	Association	9 (15)	4 (10)	10 (5)
	Juniperus occidentalis / (Poa secunda – Festuca			
	idahoensis – Pseudoroegneria spicata)			
16115	Association	6	(8)	
	Juniperus occidentalis / Artemisia arbuscula / Poa			
16118	secunda Association	12 (6)	(7)	1 (1)
	Juniperus occidentalis / Artemisia tridentata –			
16119	Purshia tridentata Association	6 (1)	(5)	12 (5)
10000	Forest and Woodland Class			(1)
14120	Pinus ponderosa / Shrub Understory Alliance	(1)	(1)	
	Pinus (jeffreyi, ponderosa) / (Ceanothus prostratus			
14112	 Purshia tridentata) Association 	4	2 (6)	4 (3)
	Pinus jeffreyi / Artemisia tridentata ssp. vaseyana /			
15124	Festuca idahoensis Association	(6)	3 (8)	1 (2)
	Pinus ponderosa – Juniperus occidentalis /			
	Artemisia tridentata – Purshia tridentata			
14111	Association	1	(4)	
	Pinus ponderosa / Arctostaphylos patula – Purshia			
15123	tridentata Association	1	(1)	(1)
12110	Populus tremuloides Alliance	1		1
	Populus tremuloides / Symphoricarpos			
12111	rotundifolius Association		1 (2)	4 (4)
	Amelanchier utahensis – Cercocarpus montanus –			
31140	Cercocarpus intricatus Alliance			
	Cercocarpus montanus / Pseudoroegneria spicata			
31142	Association	1		
	Arctostaphylos patula – Arctostaphylos nevadensis			
31130	Alliance			
31131	Arctostaphylos patula Association		(1)	1

Map Unit Code	Map Unit	AGE	AGW	EL
31132	Arctostaphylos patula – Ceanothus velutinus Association		(1)	5 (6)
22210	Artemisia arbuscula Alliance			(2)
22214	Artemisia arbuscula – Eriogonum (microthecum, sphaerocephalum) Association		(2)	(1)
22213	Artemisia arbuscula / Bromus spp. – Elymus caput-medusae Association	1 (9)	(2)	(2)
22215	Artemisia arbuscula ssp. arbuscula / Festuca idahoensis Association		(3)	
22211	Artemisia arbuscula / Poa secunda Association	5 (2)	1 (10)	12 (12)
41110	Artemisia cana Alliance	1	(2)	1
41111	Artemisia cana (ssp. bolanderi, ssp. viscidula) / Poa secunda Association	3	(5)	3 (5)
22220	Artemisia nova Alliance			1
22221	Artemisia nova / Poa secunda Association			(1)
22310	Artemisia tridentata Alliance	(1)	(1)	
22313	Artemisia tridentata Association	4 (2)	(10)	9 (10)
22317	Artemisia tridentata – (Ericameria nauseosa) / Bromus tectorum Association	4 (6)	1 (2)	1 (3)
22311	Artemisia tridentata / Distichlis spicata Association			1
22320	Artemisia tridentata ssp. vaseyana Alliance		(1)	(1)
22321	Artemisia tridentata ssp. vaseyana – Symphoricarpos oreophilus / Bromus carinatus Association	2 (2)		4 (10)
22323	Artemisia tridentata ssp. vaseyana / Festuca idahoensis Association	2 (3)	2 (12)	8 (4)
22322	Symphoricarpos oreophilus Association		1	
31110	Ceanothus velutinus Alliance			(1)
31111	Ceanothus velutinus Association	2	(1)	2 (4)
31112	Ceanothus velutinus – Prunus emarginata – Artemisia tridentata Association			(4)
16210	Cercocarpus ledifolius Alliance		(3)	(1)
16212	Cercocarpus ledifolius Association	2	3 (6)	4 (2)
16211	Cercocarpus ledifolius – Artemisia tridentata ssp. vaseyana Association	3 (4)	(6)	2 (7)
24110	Chrysothamnus viscidiflorus Alliance			
24111	Chrysothamnus viscidiflorus Association	2		
43130	Cornus sericea – Rosa woodsii – Ribes spp. Alliance Association			
43132	Rosa woodsii Association	1		
22110	Ericameria nauseosa Alliance			
22111	Ericameria nauseosa Association	3	(2)	4 (1)

Map Unit Code	Map Unit	AGE	AGW	EL
22112	Ericameria nauseosa / Bromus tectorum Association	2 (1)	(2)	(1)
22230	Eriogonum spp. / Poa secunda Alliance			
22231	Eriogonum sphaerocephalum / Poa secunda Association	2	(1)	2 (1)
31120	Prunus emarginata – Holodiscus discolor Alliance			
31122	Holodiscus discolor Association			(2)
31121	Prunus emarginata Sierran Association	1	2	(4)
31123	Ribes velutinum Association			(1)
41130	Prunus virginiana Alliance	1	(2)	(1)
41132	Prunus subcordata Association			(4)
41131	Prunus virginiana / Symphoricarpos rotundifolius Association	1		(2)
22330	Purshia tridentata – Artemisia tridentata Alliance	(1)		
22335	Purshia tridentata – Artemisia tridentata Association	2 (1)	1 (12)	2 (2)
22333	Purshia tridentata – Artemisia tridentata / Achnatherum hymenoides Association	2		
22336	Tetradymia canescens Association	(2)		
43120	Salix boothii – Salix geyeriana – Salix lutea Alliance			(1)
43121	Salix lucida / Poa pratensis Association	1		1
41120	Salix exigua Alliance	1		1 (1)
43110	Salix Iasiolepis Alliance		(1)	
47110	Sarcobatus vermiculatus Alliance			(1)
47111	Sarcobatus vermiculatus – Artemisia tridentata Association	1		\
31100	Western North American Montane Scrub Group		(1)	
22120	Bromus tectorum – Elymus caput-medusae Alliance		(2)	(1)
22121	Bromus tectorum Association	2	(3)	(1)
22122	Elymus caput-medusae Association	4 (7)	(7)	(1)
22123	Ventenata dubia Association	1	, ,	` '
44100	Californian Vernal Pool Group	3		
41310	Carex (aquatilis, lenticularis) Alliance			
41311	Carex aquatilis – Carex lenticularis Association			1
44240	Carex (pansa, praegracilis) Alliance			
44241	Carex praegracilis Association			1
41320	Carex simulate Alliance			
41321	Carex simulata Association			1
41360	Danthonia californica – Deschampsia cespitosa – Camassia quamash Alliance			

3.2 Mapping

For acreage counts by vegetation type for the Applegate subarea, refer to Appendix C.

3.3 Accuracy Assessment

The accuracy of mapped polygons for the subareas was assessed at different times by CNPS staff, based on when AIS produced the draft vegetation maps. Due to the timing and location of the Applegate West and Eagle Lake subarea mapping, it was determined that these two subareas would be combined into one area for AA sample allocation, and the AA data collection, AA scoring would be conducted separately. Having chronologically preceded AGE and EL, AA for AGE was conducted as a separate effort. The locations, timing, and number of AA field surveys are summarized below in **Table 10**. The AAs were stand-based, in which both the vegetation type and the extent of the polygon were evaluated when possible. When a mapped polygon could be divided due to the presence of more than one vegetation type within the given MMU standards, an assessment was done for each type (i.e., a polygon sometimes had more than one AA survey). Also, the survey point locations are displayed in the **Figures 5** and **6** below.

Location	Dates for AA Field Surveying	No. of AA Surveys Collected	Surveys	No. of Polygons Scored
Applegate East	10/12/2018 – 10/17/2018	79	78	77
Applegate West	9/9/2020 – 10/22/2020	189	182	176
Fagle Lake	10/3/2020 - 10/22/2020	167	161	154

Table 10. Locations and Dates for AA Field Surveys

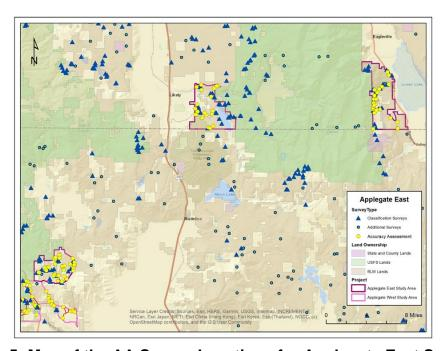


Figure 5: Map of the AA Survey Locations for Applegate East Subarea

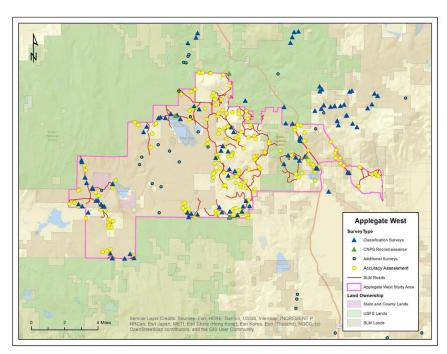


Figure 6: Map of the AA Survey Locations for Applegate West Subarea

The AA field data were analyzed by CDFW-VegCAMP staff to verify accuracy of the vegetation maps. The resulting calculated percent accuracy for each area was greater than 80% overall for fuzzy scores 3 and above. Tables with AA scores for the Applegate study area is provided in **Table 11** and **12** below.

Also, contingency tables displaying assessed types by users (Field assessed types) and producers (PI mapped types) for this accuracy assessment are included in Appendix G. Each column in the table represents a type assessed in the field for each polygon (users), while each row represents the type mapped by the photointerpreters (producers). Numbers on the diagonal are correct calls by the photointerpreters. These contingency tables display the numbers of assessed polygons by type, and do not include fuzzy scores.

Table 11. Alliance Level Accuracy Assessment Scores for the Applegate Subarea

Map Unit Code	Map Unit	Users' Count	Users' Accuracy	Producers' Count	Producers' Accuracy
11111	Abies concolor Alliance	3	100	5	96
12110	Populus tremuloides Alliance	2	90	1	100
14120	Pinus ponderosa / Shrub Understory Alliance	26	99.2	30	92.7
16110	Juniperus occidentalis Alliance	49	97.1	45	98.2
16210	Cercocarpus ledifolius Alliance	20	97	22	97.3
22110	Ericameria nauseosa Alliance	5	72	6	80

Map Unit Code	Map Unit	Users' Count	Users' Accuracy	Producers' Count	Producers' Accuracy
	Bromus tectorum – Elymus caput-medusae				
22120	Alliance	19	77.9	14	95.7
22210	Artemisia arbuscula Alliance	27	88.1	22	93.6
22220	Artemisia nova Alliance	-	0	2	80
22230	Eriogonum spp. / Poa secunda Alliance	1	80	3	73.3
22310	Artemisia tridentata Alliance	25	77.6	19	88.4
22320	Artemisia tridentata ssp. vaseyana Alliance	15	92	15	94.7
22330	Purshia tridentata – Artemisia tridentata Alliance	15	93.3	14	92.9
24110	Chrysothamnus viscidiflorus Alliance	-	0	4	60
31100	Western North American Montane Scrub Group	1	80	-	0
31110	Ceanothus velutinus Alliance	1	20	-	0
	Arctostaphylos patula – Arctostaphylos				
31130	nevadensis Alliance	2	80	-	0
31120	Prunus emarginata – Holodiscus discolor Alliance	-	0	1	80
	Festuca idahoensis – Pseudoroegneria spicata –				
32110	Poa secunda Alliance	9	100	22	58.2
32120	Elymus smithii Stands	1	80	-	0
41110	Artemisia cana Alliance	7	68.6	5	68
41130	Prunus virginiana Alliance	4	85	3	93.3
	Vancouverian - Rocky Mountain Montane Wet	-			0010
41300	Meadow & Marsh Group	19	80	16	90
	Poa secunda – Muhlenbergia richardsonis -				
41380	Carex douglasii Alliance	2	100	3	93.3
43110	Salix Iasiolepis Alliance	1	80	-	0
	Salix boothii – Salix geyeriana – Salix lutea				
43120	Alliance	-	0	1	80
44110	Eleocharis (acicularis, macrostachya) Alliance	-	0	2	60
	Columbia Plateau cliff, scree and rock mapping				
61100	unit	2	100	2	100
		_		_	
	Overall Count	257			
	60-100% (Scores 3 and Above)	237	92.2%		
	80-100% (Scores 4 and Above)	222	86.4%		
Fu	zzy Overall Percent Accuracy (60-100% Correct or		1 22.170		
	Acceptable)		92.2	2%	
Fu	zzy Overall Percent Accuracy (80-100% Correct or			-, -	
	Acceptable)		86.4	1%	

Table 12. Association Level Accuracy Assessment Scores for the Applegate Subarea

Map Unit Code	Map Unit	Users' count	Users' Accuracy	Producers' count	Producers' Accuracy
11110	Abies concolor Alliance	2	100	3	93.3
11111	Abies concolor - Pinus ponderosa / Amelanchier alnifolia Association	1	100	2	100
12110	Populus tremuloides Alliance	1	80	-	0
12111	Populus tremuloides / Symphoricarpos rotundifolius Association	1	100	1	100
14111	Pinus ponderosa - Juniperus occidentalis / Artemisia tridentata - Purshia tridentata Association	4	90	2	100
14112	Pinus (jeffreyi, ponderosa) / (Ceanothus prostratus - Purshia tridentata) Association	5	96	9	82.2
14120	Pinus ponderosa / Shrub Understory Alliance	1	100	6	76.7
15123	Pinus ponderosa / Arctostaphylos patula - Purshia tridentata Association	1	100	2	90
15124	Pinus jeffreyi / Artemisia tridentata ssp. vaseyana / Festuca idahoensis Association	sociation 15 92 1		11	90.9
16110	Juniperus occidentalis Alliance	1	100	2	90
16115	Juniperus occidentalis / (Poa secunda - Festuca idahoensis - Pseudoroegneria spicata) Association	8	92.5	6	96.7
16117	Juniperus occidentalis - (Pinus jeffreyi - Pinus ponderosa) / Cercocarpus ledifolius Association	23	90.4	19	96.8
16118	Juniperus occidentalis / Artemisia arbuscula / Poa secunda Association	11	98.2	10	98
16119	Juniperus occidentalis / Artemisia tridentata - Purshia tridentata Association	6	96.7	8	90
16210	Cercocarpus ledifolius Alliance	1	100	2	90
16211	Cercocarpus ledifolius - Artemisia tridentata ssp. vaseyana Association	14	97.1	13	98.5
16212	Cercocarpus ledifolius Association	5	84	7	85.7
22111	Ericameria nauseosa Association	2	30	-	0
22112	Ericameria nauseosa / Bromus tectorum Association	3	86.7	6	70
22120	Bromus tectorum - Elymus caput-medusae Alliance	2	80	-	0
22121	Bromus tectorum Association	3	100	10	82

Map Unit Code	Map Unit	Users' count	Users' Accuracy	Producers' count	Producers' Accuracy
22122	Elymus caput-medusae Provisional Association	14	62.9	4	95
22211	Artemisia arbuscula / Poa secunda Association	11	76.4	12	76.7
22213	Artemisia arbuscula / Bromus spp Elymus caput-medusae Association	11	81.8	6	100
22214	Artemisia arbuscula - Eriogonum (microthecum, sphaerocephalum) Association	3	86.7	2	90
22221	Artemisia nova / Poa secunda Association	-	0	2	60
22231	Eriogonum sphaerocephalum / Poa secunda Association	1	80	3	66.7
22310	Artemisia tridentata Alliance	2	20	-	0
22313	Artemisia tridentata Association	14	75.7	11	76.4
22317	Artemisia tridentata - (Ericameria nauseosa) / Bromus tectorum Association	9	53.3	8	75
22320	Artemisia tridentata ssp. vaseyana Alliance	1	60	-	0
22321	Artemisia tridentata ssp. vaseyana - Symphoricarpos oreophilus / Bromus carinatus Association	2	100	5	84
22323	Artemisia tridentata ssp. vaseyana / Festuca idahoensis Association	12	85	10	90
22330	Purshia tridentata - Artemisia tridentata Alliance	1	60	2	60
22331	Purshia tridentata - Artemisia tridentata Association (moved to 22335)	1	60	-	0
22335	Purshia tridentata - Artemisia tridentata Association	13	92.3	12	91.7
24111	Chrysothamnus viscidiflorus Association	-	0	4	50
31100	Western North American Montane Scrub Group	1	80	_	0
31111	Ceanothus velutinus Association	1	20	-	0
31131	Arctostaphylos patula Association	1	80	-	0
31132	Arctostaphylos patula - Ceanothus velutinus Association	1	80	-	0
32110	Festuca idahoensis - Pseudoroegneria spicata - Poa secunda Alliance	1	80	6	50
32111	Pseudoroegneria spicata - Poa secunda Association	7	94.3	15	53.3
32112	Festuca idahoensis - Pseudoroegneria spicata Association	1	80	1	80
32120	Elymus smithii Stands	1	80		0
41110	Artemisia cana Alliance	2	30	1	0
41111	Artemisia cana (ssp. bolanderi, ssp. viscidula) / Poa secunda Association	5	84	5	68

Map Unit Code	Map Unit	Users' count	Users' Accuracy	Producers' count	Producers' Accuracy
41130	Prunus virginiana Alliance	2	80	2	90
41300	Vancouverian - Rocky Mountain Montane Wet Meadow & Marsh Group	13	61.5	2	80
41370	Juncus balticus - Juncus mexicanus Alliance	4	100	12	83.3
41371	Juncus arcticus var. balticus - (var. mexicanus) Association	2	70	2	50
41380	Poa secunda - Muhlenbergia richardsonis - Carex douglasii Alliance	2	100	3	93.3
41441	Hordeum brachyantherum Association	1	80	-	0
43110	Salix lasiolepis Alliance	1	60	-	0
43121	Salix lucida / Poa pratensis Association	-	0	1	60
44111	Eleocharis macrostachya Provisional Association	-	0	2	60
61100	Columbia Plateau cliff, scree and rock mapping Unit	2	100	2	100
	Overall Count	253			
	60-100% (Scores 3 and Above)	223	88.1%		
	80-100% (Scores 4 and Above)	200	79.1%		
F	uzzy Overall Percent Accuracy (60-100% Correct or Acceptable)		88.1	1%	
F	uzzy Overall Percent Accuracy (80-100% Correct or Acceptable)		79.1	1%	

In addition to the limited revisions made to the data as a result of AA, there were a few suggestions for improving the map that were not applied to the final data set due to limitations of the quality and resolution of the project imagery (higher resolution imagery and LiDAR data if it becomes available in the future), diminishing detail through generalization of the map by lumping Associations/Alliances (especially for those with scores near the threshold of acceptable percentages), and no available funding for additional AA on the data to ascertain the accuracy of a new map. The following are the suggestions made by CDFW:

• *Ericameria nauseosa* types: These tend to be disturbed stands, which make determining the vegetation type difficult in the field and during photointerpretation due to high variability, high potential for stand homogeneity, and threshold shrub covers. For these reasons, stands characterized by *Ericameria nauseosa* tend to be confused with disturbed stands of other Alliances and may be included in polygons mapped under this type (and visa verse). In order to increase the accuracy of this type within the map, a re-evaluation of stands mapped as *Ericameria nauseosa* would need to be performed: For stand where shrub cover

is significant, *Ericameria nauseosa* needs to be very strongly dominant to go to this Alliance. One should err on the side of any other shrub that one sees in the stand (*Artemisia tridentata, Artemisia arbuscula*) to determine Alliance and then go for the disturbed version of that. Review *Ericameria nauseosa* stands with very low shrub cover and possibly put to disturbance herb type.

- Artemisia arbuscula types: The Alliance level was mapped quite accurately.
 However, it appears difficult to distinguish the disturbed from the undisturbed
 associations. Further review of stands using higher resolution imagery for high
 herb cover and lower shrub cover would be required to consider for the
 disturbance type more accurately.
- Artemisia tridentata types: It is difficult to distinguish between the disturbed Associations and the un-disturbed. The disturbed type is not as common as is being mapped. Further review stands using higher resolution imagery for low herb cover as a possible indication of native type.
- Eriogonum spp. / Poa secunda Association: This association is often
 misapplied to stands that would better fit the Artemisia arbuscula-Eriogonum
 Association, which is very ecologically similar. Although it is difficult to discern
 individual plants in low shrub cover stands, further review of stands using higher
 resolution imagery for higher cover shrub stands to possibly reassign to the
 Artemisia arbuscula-Eriogonum Association, especially in harsher settings on
 shallow soils consisting of ash flows or pumice, with insignificant organic content.
- Bromus tectorum Elymus caput-medusae Alliance: The Elymus caput-medusae Association is more common on the landscape than is being mapped. Co-dominance of E. caput-medusae with Bromus tectorum would key the stand to the El. caput-medusae Association, which means that it is the stronger indicator. However, scoring at Alliance level was very good. Photo interpretation cannot determine species composition of these stands. Therefore, additional field work during peak phenology would facilitate higher accuracy.
- Festuca idahoensis Pseudoroegneria spicata Poa secunda Alliance and its Associations: Possibly mapped more often than it occurs (however there were a low number of AA samples), and were typically non-native grass, wet meadow, or shrub types when visited in the field. In order to increase the accuracy of this type, further review with higher resolution imagery would need to occur for stands mapped as this type that have higher shrub cover to possibly put to a shrub type. In addition, a review of disturbances and herb cover to determine if polygon needs to go to a disturbance type. Use of more detailed topographic data (e.g. LiDAR) for differentiating upland vs. wetland types would be useful for further improved accuracy.
- Vancouverian Rocky Mountain Montane Wet Meadow and Marsh Group: Consider lumping Alliances and Associations into the Group level. User should use the accuracy assessment to ascertain the level of map category to use. In

- addition, more detailed topographic data (e.g. LiDAR), can be used for differentiating upland vs. wetland types.
- Consider reassigning the *Eleocharis macrostachya* Provisional Association to the California Vernal Pool Group or the Vancouverian - Rocky Mountain Montane Wet Meadow and Marsh Group.
- Navarretia leucocephala ssp. minima Plagiobothrys cusickii Alliance, and Elymus cinereus Elymus triticoides Alliance are possibly under-mapped. Photo interpretation cannot determine species composition of these stands. Therefore, additional field work during peak phenology would facilitate higher accuracy.
- Distichlis spicata Alliance is possibly under-mapped. Photo interpretation cannot determine species composition of these stands. Therefore, additional field work during peak phenology would facilitate higher accuracy.

REFERENCES

- Boul, R., T. Keeler-Wolf, J. Ratchford, T. Haynes, D. Hickson, R. Yacoub, B. Harbert, J. Evens. 2021. Classification of the Vegetation of Modoc and Lassen Counties, California. Vegetation Classification and Mapping Program, California Department of Fish and Wildlife, Sacramento, CA
- Buck-Diaz J., K. Sikes, J. Evens. 2020. Vegetation Sampling, Mapping and Accuracy Assessment Report for Point Arena-Stornetta Unit. Contract L17PX00036. Final Report. Prepared for the U.S. Bureau of Land Management. California Native Plant Society, Sacramento, CA.
- Congalton, R. G. and K. Green. 2009. Assessing the Accuracy of Remotely Sensed Data: Principles and Practices, 2nd ed. CRC Press, Boca Raton, FL, USA.
- Faber-Langendoen, D., D.L Tart, and R.H. Crawford. 2009. Contours of the revised U.S. National Vegetation Classification standard. Bulletin of the Ecological Society of America 90:87–93.
- FGDC (Federal Geographic Data Committee). 2008. National Vegetation Classification Standard, Version 2. FGDC-STD-005-2008, Federal Geographic Data Committee, FGDC Secretariat, U.S. Geological Survey, Reston, VA. Available at: http://www.fgdc.gov/standards/standards_publications/index_html.
- Felton, E. 1968. California's many climates. Pacific Book Publishers, Palo Alto, CA.
- Gopal, S. and C. Woodcock. 1994. Theory and methods for accuracy assessment of thematic maps using fuzzy sets. Photogrammetric Engineering and Remote Sensing 60:181–188.
- Hagen, A. 2003. Fuzzy set approach to assessing similarity of categorical maps. International Journal of Geographical Information Science 17(3):235–249.
- Hickson, D., R. Boul, and T. Keeler-Wolf. 2007. A key to the vegetation of Pine Creek and Fitzhugh Creek Wildlife Areas, Modoc Co. Unpublished report. California Department of Fish and Game, Vegetation Classification and Mapping Program, Sacramento, CA.
- Jennings, M. D., D. Faber-Langendoen, O. L. Loucks, R. K. Peet, and D. Roberts. 2009. Standards for associations and alliances of the US National Vegetation Classification. Ecological Monographs 79:173—199. Available at: https://esajournals.onlinelibrary.wiley.com/doi/abs/10.1890/07-1804.1 (Accessed August
- In Atlas of the biodiversity of California. California Department of Fish and Game, Sacramento, CA. Accessed in 2012 from www.dfg.ca.gov/biogeodata/atlas/pdf/Clim_12b_web.pdf; Accessed in 2020 from: https://nrm.dfg.ca.gov/documents/ContextDocs.aspx?cat=BDB--General

References 45

- Kreb, B. 2021. Mapping Standards, Field Data Collection, and Accuracy Assessment for Vegetation Mapping in Modoc and Lassen Counties, California. Geographical Information Center. North State Planning and Development Collective. California State University, Chico.
- Lea, C. and A. C. Curtis. 2010. Thematic accuracy assessment procedures: National Park Service Vegetation Inventory, version 2.0. Natural Resource Report NPS/2010/NRR—2010/204. National Park Service, Fort Collins, Colorado.
- McCune, B. and M.J. Mefford. 2006. PC-ORD. Multivariate Analysis of Ecological Data. MjM Software, Gleneden Beach, Oregon.
- Menke, J., E. Reyes, K. Sikes, J. Evens, Rachelle Boul, T. Keeler-Wolf, D. Johnson, and A. Hepburn. 2021. Fine-Scale Vegetation Map of a Portion of Lassen County, California for the Bureau of Land Management (Eagle Lake Field Office) Contract L17PX00036. Final Report. Prepared for the U.S. Bureau of Land Management. Aerial Information Systems, Inc., Redlands, CA.
- Miles, S.R. and C.B. Goudey. 1997. Ecological subregions of California. Technical Report R5-EM-TP-005. USDA Forest Service, Pacific Southwest Research Station, San Francisco, CA.
- Peet, R.K. 2008. A decade of effort by the ESA Vegetation Panel leads to a new federal standard. Bulletin of the Ecological Society of America 89:210-211.
- Reyes, E., A. Glass, J. Menke, J. Evens, K. Sikes, T. Keeler-Wolf, D. Johnson, S. Winitsky, A. Hepburn. 2021. California Vegetation Map in Support of the Desert Renewable Energy Conservation Plan, Contract L17PX00036). Final Report. Prepared for the California Department of Fish and Wildlife Renewable Energy Program and the California Energy Commission. Aerial Information Systems, Inc., Redlands, CA.
- Sawyer, J.O., T. Keeler-Wolf, and J.M. Evens. 2009. A Manual of California Vegetation, second edition. California Native Plant Society, Sacramento, CA. Available at: https://vegetation.cnps.org (Accessed August 2018 to August 2020).
- Story, M., and R.G. Congalton. 1986. Accuracy assessment: a users' perspective. Photogrammetric Engineering and Remote Sensing 52:397–399.
- United States Department of Agriculture—National Resources Conservation Service (USDA-NRCS). 2015. The PLANTS Database. National Plant Data Team, Greensboro, NC Available at: https://plants.sc.egov.usda.gov/java/ (Accessed from August 2015 to November 2020).
- US Fish and Wildlife Service. 2013. California wetlands. National Wetlands Inventory, Wetlands and Deepwater Habitats of the United States. US Fish and Wildlife Service, Washington DC. Available at: http://www.fws.gov/wetlands/Data/State-Downloads

References 46

- Vegetation Classification and Mapping Program (VegCAMP). 2012. 2012 vegetation map in support of the Desert Renewable Energy Conservation Plan. Interim Report 1.1. Prepared for the Desert Renewable Energy Conservation Planning Program and California Energy Commission. California Department of Fish and Game, Sacramento, CA.
- Vegetation Classification and Mapping Program (VegCAMP). 2013. 2013 California desert vegetation map and accuracy assessment in support of the Desert Renewable Energy Conservation Plan. Final Report. Prepared for the California Department of Fish and Wildlife Renewable Energy Program and the California Energy Commission. California Department of Fish and Wildlife, Sacramento, CA.
- Vegetation Classification and Mapping Program (VegCAMP). 2020. Survey of California Vegetation Classification and Mapping Standards. Unpublished Report, California Department of Fish and Wildlife, Vegetation Classification & Mapping Program,

References 47

GLOSSARY

Alliance	a vegetation classification unit of low rank (7th level) containing one or more associations, and defined by a characteristic range of species composition, habitat conditions, physiognomy, and diagnostic species, typically at least one of which is found in the uppermost or dominant stratum of the vegetation (Jennings <i>et al.</i> 2006). Alliances reflect regional to subregional climate, substrates, hydrology, moisture/nutrient factors, and disturbance regimes.
Bosque	in arid climates, an oasis-like ribbon of canopied vegetation that only exists near rivers, streams, or other water courses.
Cismontane	refers to the portion of Southern California on the coastal side of the Transverse and Peninsular mountain ranges. The term "Southern California" often refers to this region specifically. See also "transmontane".
Colluvial	referring to loose earth material that has accumulated at the base of a hill through the action of gravity.
Cove (on a hillside)	a hollow or recess in a mountain; a narrow pass or sheltered area between woods or hills.
Cryptobiotic crust	a layer on the surface of desert soils composed of biotic organisms such as blue-green algae, lichens, mosses, green algae, microfungi, and bacteria.
Decadent	(botany) a plant that is dead or dying.
Defile	a narrow passage, especially between mountains.
Desiccation	
Desiccation	the state of being thoroughly dried up.
Endorheic	the state of being thoroughly dried up. of or pertaining to interior drainage basins (basins that don't drain to the ocean).
	of or pertaining to interior drainage basins (basins that don't drain
Endorheic	of or pertaining to interior drainage basins (basins that don't drain to the ocean). related to or caused by particular soil conditions, as of texture or
Endorheic Edaphic	of or pertaining to interior drainage basins (basins that don't drain to the ocean). related to or caused by particular soil conditions, as of texture or drainage, rather than by physiographic or climatic factors. having the capacity to live under more than one specific set of

Group a vegetation classification unit of intermediate rank (6th level)

defined by combinations of relatively narrow sets of diagnostic plant species (including dominants and co-dominants), broadly similar composition, and diagnostic growth forms that reflect biogeographic differences in mesoclimate, geology, substrates, hydrology, and disturbance regimes (cf. Pignatti et al. 1994,

Specht and Specht 2001).

relating to any topographic surface characterized by rounded or Hummocky

conical mounds.

Hydrophobic (soil)

a condition in which water collects on the soil surface rather than infiltrating into the ground. Wildfires generally cause soils to be hydrophobic temporarily.

Intermontane a feature between mountains, such as a plateau or a basin.

Lens a body of rock or ore that is thick in the middle and thinner toward the edges, similar in shape to a biconvex lens.

Lithomorphic pertaining to a soil with a shallow profile, with organic soil horizons

directly overlying bedrock.

a vegetation classification unit of intermediate rank (5th level) Macrogroup

> defined by combinations of moderate sets of diagnostic plant species and diagnostic growth forms that reflect biogeographic differences in composition and sub-continental to regional differences in mesoclimate, geology, substrates, hydrology, and

disturbance regimes (cf. Pignatti et al. 1994).

Mesic of, pertaining to, or adapted to an environment having a balanced

supply of moisture.

Panne a shallow depression or flat that is often unvegetated and can have

encrustations of salt left by evaporation.

Phenology the science dealing with the influence of climate on the recurrence

of such annual phenomena of plant life as budding and other

growth phases.

Playa the sandy, salty, or mud-caked flat floor of a desert basin having

interior drainage, usually occupied by a shallow lake during or

after prolonged, heavy rains.

Pool and swale

landscape characterized by shallow depressions where water can topography collect seasonally (pools), and long, narrow, shallow, troughs or

depressions that may slope downward (swales).

Premontane pertaining to an elevation zone corresponding to foothills or lower

mountain slopes.

Psammophytic a plant that grows in sand or sandy soil.

Rhizomatous a plant producing rhizomes, which are root-like subterranean stems, commonly horizontal in position, that usually produce roots below and send up shoots progressively from the upper surface. Scald a hard impermeable surface on saline or sodic soils as a result of wind or sheet erosion (dry scald) or by surface sealing through deposition of salts and clays following evaporation of surface water (wet scald). Sclerophyllous typically scrub, but also forest, in which the leaves of the trees and shrubs are evergreen, hard, thick, leathery, and usually small. A dominant plant form in hot dry areas, especially Mediterraneantype climates. Seral referring to a community that is an intermediate stage in ecological succession, preceding the climax community. **Signature** the visual characteristics of objects on an aerial photograph that allow one to differentiate them. The characteristics include tone. shape, size, pattern, texture, and shadow.

below the ground surface, that produce new plants from buds at

their tips or nodes.

Stoloniferous

Transmontane refers to the largely desert areas of Southern California, on the

noncoastal side of the Transverse and Peninsular mountain

producing or bearing stolons, which are prostrate stems, at or just

ranges. See also "cismontane".

Note: Refer to Appendix E and F for further vegetation terminology.

List of Acronyms

AA Accuracy Assessment

AIS Aerial Information Systems, Inc.

CDFG California Department of Fish and Game

CDFW California Department of Fish and Wildlife (name changed 1/1/13)

DEM Digital Elevation ModelDRG Digital Raster Graphics

FGDC Federal Geographic Data Committee

Geographic Information System

GPS Global Positioning SystemMMU Minimum Mapping UnitMMW Minimum Mapping Width

MOLA Modoc-Lassen

NAIP National Agricultural Imagery Program

NVCS National Vegetation Classification Standards

OHV Off-Highway Vehicle

OHVP Off-Highway Vehicle Park

PI Photointerpretation, photointerpreter

ROW Right-of-way

USGS US Geological Survey

VegCAMP Vegetation Classification and Mapping Program

APPENDIX A: Map Classification

APPENDIX A-1: MOLA Mapping Classification Hierarchy – 2/24/2021

This document is arranged hierarchically, not numerically, based on the 2019 MOLA Hierarchy received from CDFW 1/15/2020 and updated to the Hierarchy created 4-10-2020 in addition to a more recent versions received in 7/2020 and 1/2021. This classification document contains the history of the Hierarchy, beginning with the 2017 version of the MOLA Hierarchy that was used to map Applegate by AIS.

& = New code in 2019, based on Hierarchy created by CDFW (1/15/2020, 4/10/2020, 7/8/2020, 1/15/2021) Yellow highlight indicates wetland/riparian types at ¼ acre MMU

```
10000 - Forest & Woodland Class
      Temperate & Boreal Forest & Woodland Subclass
            Cool Temperate Forest & Woodland Formation
                   Rocky Mountain Forest & Woodland Division
                         [11000] [Retired from Hierarchy]
                                [11100] [Retired from Hierarchy]
                                      [11110] [moved in Hierarchy to 15100 - Californian Montane Conifer Forest &
                                Woodland Group]
                                             [11111] [moved in Hierarchy to 15100 - Californian Montane Conifer
                                             Forest & Woodland Group]
                          14000 - Central Rocky Mountain Dry Lower Montane - Foothill Forest Macrogroup
                                14100 - Central Rocky Mountain Ponderosa Pine Open Woodland Group
                                     &14120 - Pinus ponderosa / Shrub Understory Alliance
                                             [contains former codes (from 2017 Hierarchy):
                                             14110 - Pinus ponderosa / Shrub Understory Central Rocky Mountain
                                             Alliance
                                             15120 - Pinus jeffreyi – Pinus washoensis Mixed Conifer Woodland
                                             Alliance1
                                      [14110] [Retired code, moved in hierarchy to a new type: 14120 - Pinus
                                ponderosa / Shrub Understory Alliance]
                                             14111 - Pinus ponderosa – Juniperus occidentalis / Artemisia tridentata –
```

Appendix A A1

Purshia tridentata Association

&14112 – Pinus (jeffreyi, ponderosa) / (Ceanothus prostratus – Purshia tridentata) Association

[name changed from Pinus (jeffreyi, ponderosa) – Juniperus occidentalis Association]

[contains former codes (from 2017 Hierarchy):

15121 - Pinus jeffreyi – Pinus ponderosa / Amelanchier alnifolia – Mahonia repens Association

15122 - Pinus jeffreyi / Lupinus caudatus Association]

15123 - Pinus ponderosa / Arctostaphylos patula – Purshia tridentata Association

[name change from *Pinus jeffreyi / Arctostaphylos patula* Association]

[moved in hierarchy from former 15120 *Pinus jeffreyi – Pinus washoensis* Mixed Conifer Woodland Alliance]

15124 - Pinus jeffreyi / Artemisia tridentata ssp. vaseyana / Festuca idahoensis Association

[moved in hierarchy from former 15120 *Pinus jeffreyi – Pinus washoensis* Mixed Conifer Woodland Alliance]

&14113 - Pinus ponderosa var. washoensis / Arctostaphylos nevadensis Association

&14114 - Pinus ponderosa var. washoensis / Symphoricarpos spp. / Pseudostellaria jamesiana Association

12000 - Rocky Mountain Subalpine - High Montane Conifer Forest Macrogroup

12100 - Rocky Mountain Subalpine Moist Spruce – Fir Forest & Woodland Group 12110 - *Populus tremuloides* Alliance

[name change from Populus tremuloides Forest Alliance]

12111 - Populus tremuloides / Symphoricarpos rotundifolius Association

Vancouverian Forest & Woodland Division

15000 - Southern Vancouverian Montane – Foothill Forest Macrogroup

15100 - Californian Montane Conifer Forest & Woodland Group

11110 - Abies concolor Alliance

[name change from Abies concolor Dry Forest & Woodland Alliance]

[moved in Hierarchy from 11100 - Southern Rocky Mountain White Fir – Douglas-fir Dry Forest Group]

11111 - Abies concolor – Pinus ponderosa / Amelanchier alnifolia Association

[moved in Hierarchy from 11100 - Southern Rocky Mountain White Fir – Douglas-fir Dry Forest Group]

[name changed from Abies concolor – Pinus ponderosa / Cercocarpus ledifolius Association]

15110 - Pinus ponderosa – Calocedrus decurrens – Pseudotsuga menziesii Alliance

[name change from *Pinus ponderosa – Calocedrus decurrens – Pseudotsuga menziesii* Forest Alliance]

15111 - Pinus ponderosa – Calocedrus decurrens / Ceanothus prostratus Association

[15120] [Retired code, moved in hierarchy to a new type: 14120 - *Pinus ponderosa* / Shrub Understory Alliance]

[15121] [Retired code, moved in hierarchy to a new type: 14112 - *Pinus* (jeffreyi, ponderosa) – Juniperus occidentalis Association]

[15122] [Retired code, moved in hierarchy to a new type: 14112 - *Pinus* (jeffreyi, ponderosa) – Juniperus occidentalis Association]

[15123] [Retained code & moved in hierarchy to a new type: 14120 - *Pinus ponderosa /* Shrub Understory Alliance]

[15124] [Retained code, moved in hierarchy to a new type: 14120 - *Pinus ponderosa* / Shrub Understory Alliance]

&15200 - Cascadian Oregon White Oak - Conifer Forest & Woodland Group &15210 - Quercus garryana Alliance

&15211 - Quercus garryana / Ceanothus cuneatus / Festuca idahoensis Association

```
&19000 – Vancouverian Subalpine-High Montane Forest Macrogroup [Added 2/24/2021 from CDFW RB email]
&19100 – Sierra-Cascade Cold-Dry Subalpine Woodland Group [Added 2/24/2021 from CDFW RB email]
&19110 – Pinus contorta ssp. murrayana Alliance [Added 2/24/2021 from CDFW RB email]
```

Western North American Pinyon – Juniper Woodland & Scrub Division 16000 - Intermountain Singleleaf Pinyon – Juniper Woodland Macrogroup 16100 - Columbia Plateau Western Juniper Open Woodland Group 16110 - Juniperus occidentalis Alliance

[name change from *Juniperus occidentalis* Woodland & Savanna Alliance]
[16111] [Retired code, moved in hierarchy to a new type: 16117 -*Juniperus occidentalis* – (Pinus jeffreyi – Pinus ponderosa) / *Cercocarpus ledifolius* Association]

- [16112] [Retired code, moved in hierarchy to a new type: 16118 Juniperus occidentalis / Artemisia arbuscula / Poa secunda Association]
- [16113] [Retired code, moved in hierarchy to a new type: 16119 Juniperus occidentalis / Artemisia tridentata – Purshia tridentata Association]
- [16114] [Retired code, moved in hierarchy to a new type: 16117 Juniperus occidentalis – (Pinus jeffreyi – Pinus ponderosa) / Cercocarpus ledifolius Association]
- 16115 Juniperus occidentalis / (Poa secunda Festuca idahoensis Pseudoroegneria spicata) Association
 [name change from Juniperus occidentalis / Pseudoroegneria spicata Wooded Grassland Association]
- [16116] [Retired code, split between 2 new types: 16118 Juniperus occidentalis / Artemisia arbuscula / Poa secunda Association & 16119 Juniperus occidentalis / Artemisia tridentata Purshia tridentata Association]
- &16117 Juniperus occidentalis (Pinus jeffreyi Pinus ponderosa) / Cercocarpus ledifolius Association

[contains former codes (from 2017 Hierarchy):

16111 - Juniperus occidentalis – Pinus jeffreyi / (Purshia tridentata, Prunus virginiana) Association

16114 - Juniperus occidentalis / Cercocarpus ledifolius Association]

&16118 - Juniperus occidentalis / Artemisia arbuscula / Poa secunda Association

[contains former codes (from 2017 Hierarchy):

16112 - Juniperus occidentalis / Artemisia arbuscula / Poa secunda Association

16116 - Juniperus occidentalis / Purshia tridentata / Festuca idahoensis – Pseudoroegneria spicata Association]

&16119 - Juniperus occidentalis / Artemisia tridentata – Purshia tridentata Association

[contains former codes (from 2017 Hierarchy):

16113 - Juniperus occidentalis / Artemisia tridentata — Purshia tridentata Association

16116 - Juniperus occidentalis / Purshia tridentata / Festuca idahoensis – Pseudoroegneria spicata Association]

16200 - Intermountain Basins Curl-leaf Mountain-Mahogany Woodland & Scrub Group 16210 - Cercocarpus ledifolius Alliance

[name change from Cercocarpus ledifolius Scrub Alliance]

16211 - Cercocarpus ledifolius – Artemisia tridentata ssp. vaseyana Association

16212 - Cercocarpus ledifolius Association

[name change from *Cercocarpus ledifolius – Prunus virginiana – Symphoricarpos rotundifolius* Scrub Association]

Temperate Flooded & Swamp Forest Formation

Rocky Mountain - Great Basin Montane Flooded & Swamp Forest Division

13000 - Rocky Mountain – Great Basin Montane Riparian & Swamp Forest Macrogroup
13100 - Northern Rocky Mountain Lowland – Foothill Riparian Forest Group
13110 - Populus trichocarpa Alliance

[name change from Populus tremuloides Forest Alliance]

Warm Temperate Forest & Woodland Formation

Californian Forest & Woodland Division

17000 - Californian Ruderal Forest Macrogroup

17100 - Californian Ruderal Forest Group

17110 - Eucalyptus spp. – Ailanthus altissima – Robinia pseudoacacia Alliance [name change from Eucalyptus spp. Ruderal Forest Alliance]

18000 - Californian Forest & Woodland Macrogroup

18100 - Californian Broadleaf Forest & Woodland Group

18110 – Quercus kelloggii Alliance

[18111] [retired from Hierarchy 7/9/2020- map as Alliance]

20000 - Desert & Semi-Desert Formation Class

Cool Semi-Desert Scrub & Grassland Formation Subclass

Cool Semi-Desert Scrub & Grassland Formation

Western North American Cool Semi-Desert Scrub & Grassland Division

21000 - Great Basin - Intermountain Dry Shrubland & Grassland Macrogroup

21100 - Intermountain Semi-Desert Steppe & Shrubland Group

21110 - Krascheninnikovia lanata Alliance

[name change from *Krascheninnikovia lanata* Steppe & Dwarf-shrubland Alliance]

24110 - Chrysothamnus viscidiflorus Alliance

[name change from *Chrysothamnus viscidiflorus* Steppe and Shrubland Alliance]

[moved in Hierarchy from 24100 - Intermontane Seral Shrubland Group] 24111 - *Chrysothamnus viscidiflorus* Association

[name change from *Chrysothamnus viscidiflorus / Poa secunda – Bromus tectorum* Ruderal Shrubland Association]

[moved in Hierarchy from 24100 - Intermontane Seral Shrubland Group]

22110 - Ericameria nauseosa Alliance

[name change from *Ericameria nauseosa* Shrubland Alliance]

[moved in Hierarchy from 22000 - Intermountain Tall and Dwarf

Sagebrush Scrub Steppe Macrogroup]

22111 - Ericameria nauseosa Association

[name change from *Ericameria nauseosa* Shrubland Association] [moved in Hierarchy from 22000 - Intermountain Tall and Dwarf Sagebrush Scrub Steppe Macrogroup]

22112 - Ericameria nauseosa / Bromus tectorum Association

[name change from *Ericameria nauseosa / Bromus tectorum* Ruderal Shrubland Association]

[moved in Hierarchy from 22000 - Intermountain Tall and Dwarf Sagebrush Scrub Steppe Macrogroup]

24120 - Place holder for Alliance

[moved in Hierarchy from 22000 - Intermountain Tall and Dwarf Sagebrush Scrub Steppe Macrogroup]

24121 - Iliamna bakeri Stands

[moved in Hierarchy from 22000 - Intermountain Tall and Dwarf Sagebrush Scrub Steppe Macrogroup]

[name changed from Iliamna bakeri Provisional Association]

&21400 - Great Basin-Intermountain Ruderal Dry Shrubland & Grassland Group [added name to Hierarchy 7/9/2020; added code 8/6/2020]

22120 - Bromus tectorum - Elymus caput-medusae Alliance

[name change from *Bromus tectorum – Elymus caput-medusae* Ruderal Annual Grassland Alliance]

[moved in Hierarchy from 22100 - Intermountain Ruderal Steppe and Shrubland Group]

22121 - Bromus tectorum Association

[name change from *Bromus tectorum* Ruderal Grassland Association]

[moved in Hierarchy from 22100 - Intermountain Ruderal Steppe and Shrubland Group]

22122 - Elymus caput-medusae Provisional Association

[name change from *Elymus caput-medusae* Intermontane Provisional Association]

[moved in Hierarchy from 22100 - Intermountain Ruderal Steppe and Shrubland Group]

22123 - Ventenata dubia Provisional Association

[moved in Hierarchy from 22100 - Intermountain Ruderal Steppe and Shrubland Group]

21200 - Mojave Mid-Elevation Mixed Desert Scrub Group

21210 – Ephedra nevadensis – Lycium andersonii – Grayia spinosa Alliance &21300 - Intermountain Semi-Desert Grassland Group

[&21310] [retired &21310 - Hesperostipa comata Grassland Alliance from Hierarchy 7-8-2020; may be added back in later]

&21320 – Aristida purpurea – Elymus elymoides – Poa secunda Alliance &21321 – Elymus elymoides Provisional Association [added from emails RY/RB week of 1/18/21]

22000 - Intermountain Tall and Dwarf Sagebrush Scrub Steppe Macrogroup

[22100] [retired code- Intermountain Ruderal Steppe and Shrubland Group]

[22120] [moved in Hierarchy to 21100 - Intermountain Semi-Desert Steppe & Shrubland Group]

[22121] [moved in Hierarchy to 21100 - Intermountain Semi-Desert Steppe & Shrubland Group]

[22122] [moved in Hierarchy to 21100 - Intermountain Semi-Desert Steppe & Shrubland Group]

[22123] [moved in Hierarchy to 21100 - Intermountain Semi-Desert Steppe & Shrubland Group]

[24100] [retired from Hierarchy (Intermontane Seral Shrubland Group) per RB 7/8/2020] [24110] [moved in Hierarchy to 21100 - Intermountain Semi-Desert Steppe & Shrubland Group]

[24111] [moved in Hierarchy to 21100 - Intermountain Semi-Desert Steppe & Shrubland Group]

[24120] [moved in Hierarchy to 21100 - Intermountain Semi-Desert Steppe & Shrubland Group]

[24121] [moved in Hierarchy to 21100 - Intermountain Semi-Desert Steppe & Shrubland Group]

[22110] [moved in Hierarchy to 21100 - Intermountain Semi-Desert Steppe & Shrubland Group]

[22111] [moved in Hierarchy to 21100 - Intermountain Semi-Desert Steppe & Shrubland Group]

[22112][moved in Hierarchy to 21100 - Intermountain Semi-Desert Steppe & Shrubland Group]

22200 - Great Basin - Intermountain Dwarf Shrub Steppe Group

22210 - Artemisia arbuscula Alliance

[name change from Artemisia arbuscula Steppe & Shrubland Alliance]

22211 - Artemisia arbuscula / Poa secunda Association

22212 - Artemisia arbuscula ssp. longicaulis – Grayia spinosa Shrubland Association

22213 - Artemisia arbuscula / Bromus spp. – Elymus caput-medusae Association

[name change from Artemisia arbuscula / Bromus tectorum Ruderal Shrubland Association]

&22214 - Artemisia arbuscula – Eriogonum (microthecum, sphaerocephalum) Association

&22215 - Artemisia arbuscula ssp. arbuscula / Festuca idahoensis Association

22220 - Artemisia nova Alliance

22221 - Artemisia nova / Poa secunda Association

22230 - Eriogonum spp. /Poa secunda Alliance

[name change from *Eriogonum spp. / Poa secunda* Dwarf-shrub Herbaceous Alliance]

22231 - Eriogonum sphaerocephalum / Poa secunda Association

[name change from *Eriogonum sphaerocephalum / Poa secunda* Dwarf-shrub Grassland Association]

22300 - Intermountain Big Sagebrush Steppe & Shrubland Group

22310 - Artemisia tridentata Alliance

[name change from Artemisia tridentata Shrubland Alliance]

22311 - Artemisia tridentata / Distichlis spicata Provisional Association

22312 - Artemisia tridentata – Ephedra viridis / Pseudoroegneria spicata Association

[name change from *Artemisia tridentata – Ephedra spp.* Shrubland Association]

22313 - Artemisia tridentata Association

- [name change from Artemisia tridentata Shrubland Association]
- [22314] [Retired number, keep name, and map as new type: 22317 Artemisia tridentata – (Ericameria nauseosa) / Bromus tectorum Association]
- [22315] [Retired number, map as new type: 22317 Artemisia tridentata (Ericameria nauseosa) / Bromus tectorum Association]
- 22316 Artemisia tridentata Grayia spinosa Shrubland Association
- &22317 Artemisia tridentata (Ericameria nauseosa) / Bromus tectorum Association
 - [contains the former codes (from 2017 Hierarchy):
 - 22314 Artemisia tridentata (Ericameria nauseosa) / Bromus tectorum Ruderal Shrubland Association
- 22315 Artemisia tridentata Atriplex confertifolia Shrubland Association]
- 22320 Artemisia tridentata ssp. vaseyana Alliance
 - [name change from *Artemisia tridentata* ssp. vaseyana Mixed Steppe & Shrubland Alliance]
 - 22321 Artemisia tridentata ssp. vaseyana Symphoricarpos oreophilus / Bromus carinatus Association
 [name change from Artemisia tridentata ssp. vaseyana Symphoricarpos oreophilus / Bromus carinatus Shrubland Association]
 - 22322 Symphoricarpos oreophilus Association
 [name change from Symphoricarpos oreophilus Shrubland
 Association]
 - 22323 Artemisia tridentata ssp. vaseyana / Festuca idahoensis Association
 - [name change from *Artemisia tridentata* ssp. vaseyana / Festuca idahoensis Shrub Grassland Association]
 - &22324 Artemisia tridentata Salvia dorrii Chamaebatiaria millefolium Association
- 22330 Purshia tridentata Artemisia tridentata Alliance

```
[name change from Purshia tridentata – Artemisia tridentata Mesic Steppe & Shrubland Alliance]
```

[22331] [Retired code, map as same name with new code: 22335 – Purshia tridentata – Artemisia tridentata Association]

[22332] [Retired code, split between 2 types: 22335 – *Purshia tridentata* – *Artemisia tridentata* Association & 22336 – *Tetradymia canescens* Provisional Association]

22333 - Purshia tridentata – Artemisia tridentata / Achnatherum hymenoides Association

[22334] [Retired code, map as same name with new code: 22336 – *Tetradymia canescens* Provisional Association]

&22335 – Purshia tridentata – Artemisia tridentata Association [contains former codes (from 2017 Hierarchy): 22331 - Purshia tridentata – Artemisia tridentata Association

22332 - Purshia tridentata – Artemisia tridentata – Tetradymia canescens Association]

&22336 – *Tetradymia canescens* Provisional Association [contains former codes (from 2017 Hierarchy): 22332 - *Purshia tridentata* – *Artemisia tridentata* – *Tetradymia canescens* Association

22334 - Tetradymia canescens Provisional Association]

22340 - Place holder for Alliance (none given in previous Hierarchies)

22341 - Prunus andersonii Provisional Association

23000 - Great Basin Saltbush Scrub Macrogroup

23100 - Intermountain Shadscale - Saltbush Scrub Group

23110 - Atriplex canescens Alliance

[name change from Atriplex canescens Scrub Alliance]

23120 - Atriplex confertifolia Alliance

[name change from Atriplex confertifolia Scrub Alliance]

[23121] [Retired code, remove this Association (Atriplex confertifolia – Picrothamnus desertorum / Krascheninnikovia lanata Association) from 2019 Hierarchy; no direction from CDFW how to map this if it is encountered.]

30000 - Shrub & Herb Vegetation Formation Class

Temperate & Boreal Grassland & Shrubland Formation Subclass

Temperate Grassland & Shrubland Formation

Western North American Interior Chaparral Division

31000 - Cool Interior Chaparral Macrogroup

31100 - Western North American Montane Scrub Group

[name change from Western North American Montane Sclerophyll Scrub Group]

31110 - Ceanothus velutinus Alliance

[name change from Ceanothus velutinus Shrubland Alliance]

31111 - Ceanothus velutinus Association

[name change from Ceanothus velutinus Shrubland Association]

&31112 – Ceanothus velutinus – Prunus emarginata – Artemisia tridentata Association

[added 1/29/2021 by CDFW during AA scoring]

31120 - Prunus emarginata - Holodiscus discolor Alliance

[name change from *Prunus emarginata – Holodiscus discolor* Shrubland Alliance]

31121 - Prunus emarginata Association

[name change from *Prunus emarginata* Sierran Chaparral Shrubland Association]

&31122 - Holodiscus discolor Association

&31123 - Ribes velutinum Provisional Association

&31140 - Amelanchier utahensis – Cercocarpus montanus – Cercocarpus intricatus Alliance

&31141 - Amelanchier utahensis Association

&31142 - Cercocarpus montanus / Pseudoroegneria spicata Association

41130 - Prunus virginiana Alliance

[moved in hierarchy from different Group: 41100 - Rocky Mountain – Great Basin Lowland – Foothill Riparian Shrubland Group]

41131 - Prunus virginiana – Symphoricarpos rotundifolius Association [moved in hierarchy from different Group: 41100 - Rocky Mountain – Great Basin Lowland – Foothill Riparian Shrubland Group]

[name change from Prunus virginiana / Leymus cinereus Shrubland Association]

&41132 - Prunus subcordata Provisional Association [added to Hierarchy 7/9/2020]

31130 - Arctostaphylos patula - Arctostaphylos nevadensis Alliance [name change from Arctostaphylos patula - Arctostaphylos nevadensis Shrubland Alliance]

31131 - Arctostaphylos patula Association

[name change from *Arctostaphylos patula* Shrubland Association]

&31132 - Arctostaphylos patula – Ceanothus velutinus Association

&31150 - Chrysolepis sempervirens Alliance

&31151 - Chrysolepis sempervirens Association

Western North American Grassland & Shrubland Division

32000 - Central Rocky Mountain Montane – Foothill Grassland & Shrubland Macrogroup 32100 - Central Rocky Mountain Lower Montane, Foothill & Valley Grassland Group 32110 - Festuca idahoensis – Pseudoroegneria spicata – Poa secunda Alliance [name change from Festuca idahoensis – Elymus spicatus – Poa secunda Dry Grassland Alliance]

32111 - Pseudoroegneria spicata – Poa secunda Association [name change from Elymus spicatus – Poa secunda Grassland Association]

32112 - Festuca idahoensis – Pseudoroegneria spicata Association [name change from Festuca idahoensis Provisional Association]

32120 - Elymus smithii Stands

[Includes Elymus smithii Central Rocky Mountain Grassland Association, formerly code 32121]

[changed named to Elymus smithii Unique Stands per RB, 7/9/2020; was formerly named Festuca idahoensis – Elymus spicatus – Elymus smithii Mesic Grassland Alliance][32121] [Retired code and moved in Hierarchy to be part of 32120 Elymus smithii Unique Stands (32121= Elymus smithii Central Rocky Mountain Grassland Association)]

&35000 - Rocky Mountain-Vancouverian Subalpine-High Montane Mesic Meadow Macrogroup [added name 7/9/2020; added code 8/6/2020]

&35100 - Rocky Mountain-North Pacific Subalpine-Montane Mesic Grassland & Meadow Group

[added name 7/9/2020; added code 8/6/2020]

41380 - Poa secunda – Muhlenbergia richardsonis – Carex douglasii Alliance [Moved in Hierarchy from 41300 - Vancouverian – Rocky Mountain Montane Wet Meadow & Marsh Group]

41381 - Carex douglasii Association

[moved in Hierarchy from 41300 - Vancouverian – Rocky Mountain Montane Wet Meadow & Marsh Group]

Mediterranean Scrub & Grassland Formation

Californian Scrub & Grassland Division

33000 - Californian Ruderal Grassland, Meadow & Scrub Macrogroup 33100 - Californian Ruderal Grassland, Meadow & Scrub Group

33110 - Lolium perenne Alliance

[name change from Festuca perennis Ruderal Grassland Alliance]
33111 - Lolium perenne – Lotus corniculatus Association
[name change from Festuca perennis – Lotus corniculatus
Association]

34000 - Californian Annual & Perennial Grassland Macrogroup 34100 - Californian Annual Grassland & Forb Meadow Group 34110 - Lotus unifoliolatus Provisional Alliance

&34200 - Californian Perennial Grassland Group

&34210 - Corethrogyne filaginifolia - Eriogonum (elongatum, nudum) Alliance

40000 - Shrub & Herb Wetland Formation Subclass

Temperate to Polar Freshwater Marsh, Wet Meadow & Shrubland Formation

Western North American Temperate & Boreal Freshwater Marsh, Wet Meadow & Shrubland Division 41000 - Western North American Montane – Subalpine – Boreal Marsh, Wet Meadow & Shrubland Macrogroup

41100 - Rocky Mountain – Great Basin Lowland – Foothill Riparian Shrubland Group 41110 - Artemisia cana Alliance

[name change from Artemisia cana Wet Shrubland Alliance]

41111 - Artemisia cana (ssp. bolanderi, ssp. viscidula) / Poa secunda Association

[name change from *Artemisia cana* (ssp. *bolanderi*, ssp. *viscidula*) / *Poa secunda* Wet Shrubland Association]

41120 - Salix exigua Alliance

[name updated from Salix exigua – Salix irrorata – Salix melanopsis Shrubland Alliance]

[41121] [Retired from Hierarchy; map to the Alliance 41120 Salix exigua Alliance]

[41130] [Retain name, moved in hierarchy to different Group: 31100 Western North American Montane Scrub Group]

[41131] [Retain name, moved in hierarchy to different Group: 31100 Western North American Montane Scrub Group]

41200 - Western Montane - Subalpine Riparian & Seep Shrubland Group

61200 - Western North American Sparsely Vegetated Rivershore mapping unit [moved in Hierarchy from 61000 - Western North American Cliff, Scree & Rock Vegetation Macrogroup]

41210 - Betula occidentalis Alliance

[name change from Betula occidentalis Wet Shrubland Alliance]

43130 - Cornus sericea – Rosa woodsii – Ribes spp. Alliance

[name change from Cornus sericea – Dasiphora fruticosa ssp. floribunda – Ribes spp. Wet Shrubland Alliance]

43131 - Cornus sericea Association

[name change from *Cornus sericea* Rocky Mountain Shrubland Association]

43132 - Rosa woodsii Association

[name change from Rosa woodsii Wet Shrubland Association]

43110 - Salix Iasiolepis Alliance

[name change from Salix lasiolepis Wet Shrubland Alliance]
[moved in the hierarchy document- was previously nested under the duplicated code of 43100 Western Montane – Subalpine Riparian & Seep Shrubland Group, which has now been retired]

43111 - Salix lasiolepis - Rosa woodsii / Mixed Herbs Association

[name change from Salix lasiolepis – Rosa woodsii / Mixed Herbs Wet Shrubland Association]

[moved in the hierarchy document- was previously nested under the duplicated code of 43100 Western Montane – Subalpine Riparian & Seep Shrubland Group, which has now been retired]

43120 - Salix boothii – Salix geyeriana – Salix lutea Alliance

[name change from Salix boothii – Salix geyeriana – Salix lutea Montane Wet Shrubland Alliance]

[moved within the hierarchy document, but still in same MG & Gp. It was previously nested under the duplicated code of 43100 Western Montane – Subalpine Riparian & Seep Shrubland Group, which has now been retired due to duplication.]

43121 - Salix lucida / Poa pratensis Association

[moved within the hierarchy document, but still in same MG & Gp. It was previously nested under the duplicated code of 43100 Western Montane – Subalpine Riparian & Seep Shrubland Group, which has now been retired due to duplication.]

41300 - Vancouverian - Rocky Mountain Montane Wet Meadow & Marsh Group

41310 - Carex (aquatilis, lenticularis) Alliance

41311 - Carex aquatilis - Carex lenticularis Association

41320 - Carex simulata Alliance

41321 - Carex simulata Association

[41330] [Retired from Hierarchy, 7/9/2020]

[41331] [moved in Hierarchy to 41360 Danthonia californica – Deschampsia cespitosa – Camassia quamash Alliance]

41340 - Carex nebrascensis Alliance

41341 - Carex nebrascensis Association

41350 - Juncus nevadensis Alliance

[name change from Juncus nevadensis Herbaceous Alliance]

41351 - Juncus nevadensis Association

41360 - Danthonia californica – Deschampsia cespitosa – Camassia quamash Alliance

[name change from *Danthonia spp. – Camassia spp.* Wet Meadow Alliance]

41361 - Danthonia unispicata - Poa secunda Association

[name change from *Danthonia unispicata – Poa secunda* Wet Meadow Association]

&41441 - Hordeum brachyantherum Association

[moved in Hierarchy from 41440 Hordeum brachyantherum Alliance]

41331 - Deschampsia cespitosa Association

[moved in Hierarchy from 41330 Deschampsia cespitosa Alliance]

41370 - Juncus balticus - Juncus mexicanus Alliance

[name change from *Juncus balticus – Juncus mexicanus* Wet Meadow Alliance]

41371 - Juncus arcticus var. balticus - (var. mexicanus) Association

[name change from Juncus balticus Wet Meadow Association]

[41380] [name change from *Muhlenbergia richardsonis – Carex douglasii* Moist Meadow Alliance]

[moved in Hierarchy to Rocky Mountain-North Pacific Subalpine-Montane Mesic Grassland & Meadow]

[41381] [name change from *Carex douglasii* Herbaceous Vegetation Association]

[moved in Hierarchy to Rocky Mountain-North Pacific Subalpine-Montane Mesic Grassland & Meadow]

[41382] [Retained name and code; moved in hierarchy to new alliance: 44210 - Navarretia leucocephala ssp. minima – Plagiobothrys cusickii Alliance]

&41390 - Eleocharis quinqueflora Alliance

&41410 - Carex scopulorum Alliance

&41411 - Carex scopulorum Association

&41420 - Scirpus microcarpus Alliance

&41421 - Scirpus microcarpus Association

&41430 - Solidago canadensis Alliance

[&41330] [retired from Hierarchy 7/9/2020]

[41441] [moved in Hierarchy to 41360 Danthonia californica – Deschampsia cespitosa – Camassia quamash Alliance]

42000 - Vancouverian Lowland Marsh, Wet Meadow & Shrubland Macrogroup

42100 - Temperate Pacific Freshwater Wet Mudflat Group

42110 - Bidens cernua – Euthamia occidentalis – Ludwigia palustris Alliance 42111 - Artemisia douglasiana Provisional Association

&42200 - Vancouverian Freshwater Wet Meadow & Marsh Group

[added from emails RY/RB week of 1/18/21]

&42210 - Carex (pansa, praegracilis) Alliance

[added from emails RY/RB week of 1/18/21]

&42211 - Carex praegracilis Association

[added from emails RY/RB week of 1/18/21]

[43000] [Retired code, was a duplicate of code 41000]

[43100] [Retired code, was a duplicate of code 41200]

[43110] [moved in hierarchy document to: 41200 - Western Montane – Subalpine Riparian & Seep Shrubland Group , due to duplicate MG and Gp codes (41000 & 43000, 41200 &43100)]

[43111] [moved in hierarchy document to: 41200 - Western Montane – Subalpine Riparian & Seep Shrubland Group, due to duplicate MG and Gp codes (41000 & 43000, 41200 & 43100)]

[43120] [moved in hierarchy document to: 41200 - Western Montane – Subalpine Riparian & Seep Shrubland Group, due to duplicate MG and Gp codes (41000 & 43000, 41200 &41200)]

[43121] [moved in hierarchy document to: 41200 - Western Montane – Subalpine Riparian & Seep Shrubland Group , due to duplicate MG and Gp codes (41000 & 43000, 41200 &41200)]

44000 - Western North American Vernal Pool Macrogroup

44100 - Californian Vernal Pool Group

44110 - Eleocharis (acicularis, macrostachya) Alliance

[name change from Eleocharis macrostachya Vernal Pool Alliance]

44111 - Eleocharis macrostachya Provisional Association

[name change from *Eleocharis macrostachya* Vernal Pool Provisional Association]

[44112] [Retired code, code as different alliance (44210) in a different Group]

&44200 - Oregon-Washington-British Columbia Vernal Pool Group

<u>&44210 - Navarretia leucocephala ssp. minima – Plagiobothrys cusickii Alliance</u> [contains former code (from 2017 Hierarchy):

44112 - Muhlenbergia richardsonis – Downingia bacigalupii Provisional Association]

41382 - Taraxia tanacetifolia – Iva axillaris Provisional Association

[moved in hierarchy from different Group : 41300 - Vancouverian – Rocky Mountain Montane Wet Meadow & Marsh Group]

45000 - Arid West Interior Freshwater Marsh Macrogroup
45100 - Arid West Interior Freshwater Marsh Group

45110 - Typha domingensis – Typha latifolia – Typha angustifolia Alliance

[name change from *Typha domingensis – Typha latifolia – Typha angustifolia* Western Marsh Alliance]

45111 - Typha domingensis Association

[name change from *Typha domingensis* Western Marsh Association]

45120 - Schoenoplectus americanus Alliance [name change per CDFW (R/Y/RB) 1/15/2021]

[name change from Schoenoplectus americanus - Schoenoplectus acutus - Schoenoplectus californicus Marsh Alliance]

45121 - Schoenoplectus americanus Association

[name change from Schoenoplectus americanus Western Marsh]

46000 - Western North American Ruderal Marsh, Wet Meadow & Shrubland Macrogroup 46100 - Western North American Ruderal Marsh, Wet Meadow & Shrubland Group

46110 - Phalaris aquatica – Phalaris arundinacea Alliance

[name change from *Phalaris arundinacea* Western Marsh Alliance]

46111 - Phalaris arundinacea Association

[name change from *Phalaris arundinacea* Western Marsh Association]

46120 - Poa pratensis – Agrostis gigantea – Agrostis stolonifera Alliance

[name change from *Poa pratensis – Agrostis gigantea – Agrostis stolonifera* Ruderal Marsh Alliance]

46121 - Agrostis (gigantea, stolonifera) Association

[name change from *Agrostis (gigantea, stolonifera)* Ruderal Marsh Association]

&46122 - Poa pratensis Association

[name change from *Phleum pratense – Poa pratense – Bromus spp.* Association]

&46130 - Agropyron cristatum Semi-natural Alliance

[added from emails RY/RB week of 1/18/21]

Salt Marsh Formation

North American Western Interior Brackish Marsh, Playa & Shrubland Division

48000 - Warm & Cool Desert Alkali-Saline Marsh, Playa & Shrubland Macrogroup

47100 - North American Desert Alkaline-Saline Wet Scrub Group

47110 - Sarcobatus vermiculatus Alliance

[name change from *Sarcobatus vermiculatus* Intermountain Wet Shrubland Alliance]

47111 - Sarcobatus vermiculatus - Artemisia tridentata Association

[name change from Sarcobatus vermiculatus – Artemisia tridentata Wet Shrubland Association]

<u>&47112 - Sarcobatus vermiculatus – Atriplex confertifolia – (Picrothamnus desertorum, Suaeda moguinii)</u> Association

48100 - North American Desert Alkaline-Saline Marsh & Playa Group

48110 - Distichlis spicata Alliance

[name change from Distichlis spicata Alkaline Wet Meadow Alliance]

48120 - Elymus cinereus - Elymus triticoides Alliance

[name change from *Elymus cinereus – Elymus triticoides* Alkaline Wet Meadow Alliance]

48121 - Elymus cinereus Association

[name change from *Elymus cinereus* Bottomland Wet Meadow Association]

48122 - Elymus triticoides - Poa secunda Association

[name change from *Elymus triticoides – Poa secunda* Wet Meadow Association]

&48130 - Eleocharis (palustris, rostellata) Alliance &48131 - Eleocharis rostellata Association

50000 - Aquatic Vegetation Formation Class

Freshwater Aquatic Vegetation Formation Subclass

Temperate & Boreal Freshwater Aquatic Vegetation Formation

North American Freshwater Aquatic Vegetation Division

51000 - Western North American Freshwater Aquatic Vegetation Macrogroup
51100 - Western North American Temperate Freshwater Aquatic Vegetation Group

60000 - Open Rock Vegetation Class

Temperate & Boreal Open Rock Vegetation Subclass

Temperate & Boreal Cliff, Scree & Other Rock Vegetation Formation

Western North American Temperate & Boreal Cliff, Scree & Rock Vegetation Division

61000 - Western North American Cliff, Scree & Rock Vegetation Macrogroup

61100 - Columbia Plateau cliff, scree and rock mapping unit

[61200] [moved in Hierarchy to 41200 Western Montane – Subalpine Riparian & Seep Shrubland Group]

Agricultural & Developed Vegetation Class (This section is covered in the Miscellaneous codes, 9xxxx.)

Herbaceous & Woody Developed Vegetation Subclass

Other Developed Vegetation Formation

Other Developed Vegetation Division

Tree Developed Vegetation Macrogroup

NOTE: Miscellaneous Classes created by AIS and were not comprehensively included in the Hierarchical Vegetation Classification.

```
90000 - Miscellaneous Classes
      92000 - Agriculture (within the current 5-year cycle)
            92100 - Woody Agriculture (orchards, vineyards)
            92200 - Non-woody Row and Field Agriculture
            92300 - Irrigated Pastures
      93000 - Built-up & Urban Disturbance
            93100 - Urban Window
            93200 - Anthropogenic Areas of Little or No Vegetation
      95000 - Planted Trees and Shrubs
      97000 - Burn Areas
            97010 - Sparsely Vegetated Recently Burned Areas
      98000 - Water
            98010 - Perennial Stream Channel (Open Water)
            98030 - Small Earthen-dammed Ponds & Natural Lakes
            98040 - Major Canals and Aqueducts
            98050 - Water Impoundment Feature
```

APPENDIX A-2: MOLA Mapped Classes Alphabetical List by Lifeform – 2/24/2021

Trees

Abies concolor Alliance (11110)

Abies concolor – Pinus ponderosa / Amelanchier alnifolia Association (11111)

Central Rocky Mountain Ponderosa Pine Open Woodland Group (14100)

Juniperus occidentalis Alliance (16110)

Juniperus occidentalis / (Poa secunda – Festuca idahoensis – Pseudoroegneria spicata) Association (16115)

Juniperus occidentalis – (Pinus jeffreyi – Pinus ponderosa) / Cercocarpus ledifolius Association (16117)

Juniperus occidentalis / Artemisia arbuscula / Poa secunda Association (16118) Juniperus occidentalis / Artemisia tridentata – Purshia tridentata Association (16119)

Pinus contorta ssp. murrayana Alliance (19110)

Pinus ponderosa / Shrub Understory Alliance (14120)

Pinus ponderosa – Juniperus occidentalis / Artemisia tridentata – Purshia tridentata Association (14111)

Pinus (jeffreyi, ponderosa) / (Ceanothus prostratus – Purshia tridentata) Association (14112)

Pinus ponderosa / Arctostaphylos patula – Purshia tridentata Association (15123)

Pinus jeffreyi / Artemisia tridentata ssp. vaseyana / Festuca idahoensis Association (15124)

Populus tremuloides Alliance (12100)

Populus tremuloides / Symphoricarpos rotundifolius Association (12111)

Populus trichocarpa Alliance (13110)

Shrubs

Arctostaphylos patula - Arctostaphylos nevadensis Alliance (31130)

Arctostaphylos patula Association (31131)

Arctostaphylos patula – Ceanothus velutinus Association (31132)

Artemisia arbuscula Alliance (22210)

Artemisia arbuscula / Poa secunda Association (22211)

Artemisia arbuscula / Bromus spp. – Elymus caput-medusae Association (22213)

Artemisia arbuscula – Eriogonum (microthecum, sphaerocephalum) Association (22214)

Artemisia cana Alliance (41110)

Artemisia cana (ssp. bolanderi, ssp. viscidula) / Poa secunda Association (41111)

Artemisia tridentata Alliance (22310)

Artemisia tridentata / Distichlis spicata Provisional Association (22311)

Artemisia tridentata Association (22313)

Artemisia tridentata – (Ericameria nauseosa) / Bromus tectorum Association (22317)

Artemisia tridentata ssp. vaseyana Alliance (22320)

Artemisia tridentata ssp. vaseyana – Symphoricarpos oreophilus / Bromus carinatus Association (22321)

Symphoricarpos oreophilus Association (22322)

Artemisia tridentata ssp. vaseyana / Festuca idahoensis Association (22323)

Betula occidentalis Alliance (41210)

Ceanothus velutinus Alliance (31110)

Ceanothus velutinus Association (31111)

Ceanothus velutinus – Prunus emarginata – Artemisia tridentata Association (31112)

Cercocarpus ledifolius Alliance (16210)

Cercocarpus ledifolius - Artemisia tridentata ssp. vaseyana Association (16211)

Cercocarpus ledifolius Association (16212)

Chrysothamnus viscidiflorus Alliance (24110)

Chrysothamnus viscidiflorus Association (24111)

Cornus sericea – Rosa woodsii – Ribes spp. Alliance (43130)

Rosa woodsii Association (43132)

Ericameria nauseosa Alliance (22110) none

Ericameria nauseosa Association (22111)

Ericameria nauseosa / Bromus tectorum Association (22112)

Eriogonum spp. / Poa secunda Alliance (22230)

Eriogonum sphaerocephalum / Poa secunda Association (22231)

Prunus emarginata – Holodiscus discolor Alliance (31120)

Prunus emarginata Association (31121)

Holodiscus discolor Association (31122)

Ribes velutinum Provisional Association (31123)

Prunus virginiana Alliance (41130)

Prunus virginiana / Symphoricarpos rotundifolius Shrubland Association (41131)

Purshia tridentata - Artemisia tridentata Alliance (22330)

Purshia tridentata – Artemisia tridentata Association (22335)

Purshia tridentata – Artemisia tridentata / Achnatherum hymenoides Association (22333)

Rocky Mountain-Great Basin Lowland-Foothill Riparian Shrubland Group (41100)

Salix boothii – Salix geyeriana – Salix lutea Alliance (43120)

Salix lucida / Poa pratensis Association (43121)

Salix exigua Alliance (41120)

Salix lasiolepis Alliance (43110)

Salix Iasiolepis – Rosa woodsii / Mixed Herbs Association (43111)

Sarcobatus vermiculatus Alliance (47110)

Sarcobatus vermiculatus – Artemisia tridentata Association (47111)

Western North American Montane Scrub Group (31100)

Herbaceous

Arid West Interior Freshwater Marsh Group (45100)

Bromus tectorum – Elymus caput-medusae Alliance (22120)

Bromus tectorum Association (22121)

Elymus caput-medusae Provisional Association (22122)

Californian Vernal Pool Group (44100)

Appendix A

A24

Carex (aquatilis, lenticularis) Alliance (41310)

Carex aquatilis – Carex lenticularis Association (41311)

Carex simulata Alliance (41320)

Danthonia californica – Deschampsia cespitosa – Camassia quamash Alliance (41360) Deschampsia cespitosa Association (41331)

Distichlis spicata Alliance (48110)

Eleocharis (acicularis, macrostachya) Alliance (44110)

Eleocharis macrostachya Provisional Association (44111)

Elymus cinereus – Elymus triticoides Alliance (48120)

Elymus cinereus Association (48121)

Elymus triticoides – Poa secunda Association (48122)

Elymus smithii Stands (32120)

Festuca idahoensis – Pseudoroegneria spicata – Poa secunda Alliance (32110) App28

Pseudoroegneria spicata – Poa secunda Association (32111)

Festuca idahoensis – Pseudoroegneria spicata Association (32112)

Juncus balticus – Juncus mexicanus Alliance (41370)

Juncus arcticus var. balticus – (var. mexicanus) Association (41371)

Juncus nevadensis Alliance (41350)

Juncus nevadensis Association (41351)

Lotus unifoliolatus Provisional Alliance (34110)

Navarretia leucocephala ssp. minima – Plagiobothrys cusickii Alliance (44210)

Taraxia tanacetifolia – Iva axillaris Provisional Association (41382)

North American Desert Alkaline - Saline Marsh & Playa Group (48100)

Oregon – Washington – British Columbia Vernal Pool Group (44200)

Poa secunda – Muhlenbergia richardsonis – Carex douglasii Alliance (41380)

Schoenoplectus americanus Alliance (45120)

Schoenoplectus americanus Association (45121)

Typha domingensis – Typha latifolia – Typha angustifolia Alliance (45110)

Typha domingensis Association (45111)

Vancouverian – Rocky Mountain Montane Wet Meadow & Marsh Group (41300)

Western North American Ruderal Marsh, Wet Meadow & Shrubland Macrogroup (46000)

Sparse

Columbia Plateau cliff, scree and rock Mapping Unit (6110)

Miscellaneous Classes

Agriculture (92000)

Woody Agriculture (orchards, vineyards) (92100)

Non-woody Row and Field Agriculture (92200)

Irrigated Pastures (92300)

Built-up & Urban Disturbance (93000)

Anthropogenic Areas of Little or No Vegetation (93200)

Water (98000)

Perennial Stream Channel (Open Water) (98010)

Small Earthen-Dammed Ponds & Natural Lakes (98030)

Other Attributes

Percent Cover - Woody (Conifer, Hardwood, Total Tree, Shrub)

Absolute Cover 1% increment

nnn = Absolute Cover

000 = None or None Observable

999 = Not Applicable, Not Assessed

Percent Cover - Herbaceous

1 = 0-2%, None or Not Observable

2 = >2-10%

3 = >10-40%

4 = >40%

999 = Not Applicable, Not Assessed

Roadedness Disturbance

0 = No observed Roadedness features.

1 = Low Roadedness: Less than one-third of the polygon is crossed by Roadedness features. Polygons adjacent to paved roads are also placed into this category.

2 = Moderate Roadedness: Between one-third and two-thirds of the polygon is crossed by Roadedness features.

3 = High Roadedness: Over two-thirds of the polygon is crossed by Roadedness features.

999 = Not Applicable/Not Assigned

Development Disturbance

0 = None/Not observable

1 = Low - 0-2% of polygon affected

2 = Moderate - >2-5% of polygon affected

3 = High - >5% of polygon affected

999 = Not Applicable/Not Assigned

<u>Anthropogenically Altered Disturbance</u> (Clearing)

0 = None/Not observable

1 = Low Anthropogenic Clearing: Less than one-third of the polygon has been cleared of at least the understory vegetation.

2 = Moderate Anthropogenic Clearing: Between one-third and two-thirds of the polygon has been cleared of at least the understory vegetation.

3 = High Anthropogenic Clearing: Over two-thirds of the polygon has been cleared of at least the understory vegetation.

999= Not Applicable/Not Assigned

Exotics (Invasives)

0 = None/Not observable: Less than 5%

1 = Low Invasive Plant Cover: Less than 33% of the polygon but over 5% is covered with invasive plants.

- 2 = Moderate Invasive Plant Cover: Between 33% and 66% of the polygon is covered with invasive plants.
- 3 = High Invasive Plant Cover: Over 66% of the polygon's area is covered with invasive plants.

999 = Not Applicable/Not Assigned

Isolated Tree

The Isolated Tree attribute indicates the presence of lone tree(s) primarily in agricultural areas.

1 = Yes

2 = No

JuOc Expansion

The JUOC Expansion attribute describes invasion of *Juniperus occidentalis* into stands. Young is defined as less than 6" diameter at breast height (dbh).

0 = None visible

1 = 0-1% young

2 = 1-4% young

3 = 4-10% young

4 = >10% young

999 = Not applicable

Restoration

The Restoration attribute describes several types of restorative activity.

1 = Not obvious

2 = JUOC removal

3 = Grass/forbs seeding

4 = Shrub/tree planting

5 = Thinning (Pine, JUOC)

6 = Other (see comments in Notes field)

999 = Not applicable

Height Class

01 = <.5m

02 = >.5-1m

03 = >1-2m

04 = >2-5m

05 = >5-10m

06 = > 10-15m

07 = >15-20m

08 = >20-35m

09 = >35-50m

10 = >50m

999 = Not Applicable/Not Assessed

California Wildlife Habitat Relations (CWHR) Tree Size Class

- 1 = Seedlings (<1"dbh)
- 2 = Saplings (>1"-6" dbh)
- 3 = Pole (>6"-11" dbh)
- 4 = Small (>11"-24" dbh)
- 5 = Medium-large (>24" dbh)
- 6 = Multi-layered medium-large trees over smaller trees in densities >60%
- 999 = Not Applicable/Not Assessed

Method ID

- 01 = Rapid Assessment (current project)
- 02 = Releve
- 03 = Field Verification
- 04 = Photo Interpretation
- 05 = Adjacent stand information or photo
- 06 = Reconnaissance (current project)
- 07 = Other information
- 08 = Older plot data
- 09 = Older recon data
- 10 = Accuracy Assessment
- 60 = Additional Recon Information

Note

A Comment Field in the database used to add any pertinent additional information, such as significant additional species present not accounted for in the alliance or association name.

APPENDIX A-3: MOLA Mapped Classes Numeric List by Lifeform – 2/24/2021

Trees

11110 = Abies concolor Alliance

11111 = Abies concolor – Pinus ponderosa / Amelanchier alnifolia Association

14100 = Central Rocky Mountain Ponderosa Pine Open Woodland Group

14120 = Pinus ponderosa / Shrub Understory Alliance

14111 = Pinus ponderosa – Juniperus occidentalis / Artemisia tridentata – Purshia tridentata Association

14112 = Pinus (jeffreyi, ponderosa) / (Ceanothus prostratus – Purshia tridentata) Association

15123 = Pinus ponderosa / Arctostaphylos patula – Purshia tridentata Association

15124 = Pinus jeffreyi / Artemisia tridentata ssp. vaseyana / Festuca idahoensis Association

12110 = Populus tremuloides Alliance

12111 = Populus tremuloides / Symphoricarpos rotundifolius Alliance

13110 = Populus trichocarpa Alliance

16110 = Juniperus occidentalis Alliance

16115 = Juniperus occidentalis / (Poa secunda – Festuca idahoensis – Pseudoroegneria spicata) Association

16117 = Juniperus occidentalis – (Pinus jeffreyi – Pinus ponderosa) /

Cercocarpus ledifolius Association

16118 = Juniperus occidentalis / Artemisia arbuscula / Poa secunda Association

16119 = Juniperus occidentalis / Artemisia tridentata – Purshia tridentata

Association

19110 = Pinus contorta ssp. murrayana Alliance

Shrubs

16210 = Cercocarpus ledifolius Alliance

16211 = Cercocarpus ledifolius - Artemisia tridentata ssp. vaseyana Association

16212 = Cercocarpus ledifolius Association

22110 = Ericameria nauseosa Alliance

22111 = *Ericameria nauseosa* Association

22112 = Ericameria nauseosa / Bromus tectorum Association

22210 = Artemisia arbuscula Alliance

22211 = Artemisia arbuscula / Poa secunda Association

22213 = Artemisia arbuscula / Bromus spp. – Elymus caput-medusae

Association

22214 = Artemisia arbuscula – Eriogonum (microthecum, sphaerocephalum)

Association

22230 = Eriogonum spp. / Poa secunda Alliance

22231 = Eriogonum sphaerocephalum / Poa secunda Association

22310 = Artemisia tridentata Alliance

22311 = Artemisia tridentata / Distichlis spicata Provisional Association

22313 = *Artemisia tridentata* Association

22317 = Artemisia tridentata – (Ericameria nauseosa) / Bromus tectorum Association

22320 = Artemisia tridentata ssp. vaseyana Alliance

22321 = Artemisia tridentata ssp. vaseyana – Symphoricarpos oreophilus / Bromus carinatus Association

22322 = Symphoricarpos oreophilus Association

22323 = Artemisia tridentata ssp. vaseyana / Festuca idahoensis Association

22330 = Purshia tridentata - Artemisia tridentata Alliance

22333 = *Purshia tridentata* – *Artemisia tridentata* / *Achnatherum hymenoides* Association

22335 = Purshia tridentata – Artemisia tridentata Association

24110 = Chrysothamnus viscidiflorus Alliance

24111 = *Chrysothamnus viscidiflorus* Association

31100 = Western North American Montane Scrub Group

31110 = Ceanothus velutinus Alliance

31111 = Ceanothus velutinus Association

31112 = Ceanothus velutinus – Prunus emarginata – Artemisia tridentata Association

31120 = Prunus emarginata – Holodiscus discolor Alliance

31121 = *Prunus emarginata* Association

31122 = Holodiscus discolor Association

31123 = *Ribes velutinum* Provisional Association

31130 = Arctostaphylos patula - Arctostaphylos nevadensis Alliance

31131 = Arctostaphylos patula Association

31132 = Arctostaphylos patula – Ceanothus velutinus Association

41100 = Rocky Mountain-Great Basin Lowland-Foothill Riparian Shrubland Group

41110 = Artemisia cana Alliance

41111 = Artemisia cana (ssp. bolanderi, ssp. viscidula) / Poa secunda Association

41120 = Salix exigua Alliance

41130 = Prunus virginiana Alliance

41131 = Prunus virginiana / Symphoricarpos rotundifolius Shrubland Association

41210 = Betula occidentalis Alliance

43110 = Salix lasiolepis Alliance

43111 = Salix lasiolepis - Rosa woodsii / Mixed Herbs Association

43120 = Salix boothii – Salix geyeriana – Salix lutea Alliance

43121 = Salix lucida / Poa pratensis Association

43130 = Cornus sericea – Rosa woodsii – Ribes spp. Alliance

43132 = Rosa woodsii Association

47110 = Sarcobatus vermiculatus Alliance

47111 = Sarcobatus vermiculatus - Artemisia tridentata Association

Herbaceous

22120 = Bromus tectorum – Elymus caput-medusae Alliance
22121 = Bromus tectorum Association
22122 = Elymus caput-medusae Provisional Association
32110 = Festuca idahoensis – Pseudoroegneria spicata – Poa secunda Alliance
32111 = Pseudoroegneria spicata – Poa secunda Association
32112 = Festuca idahoensis – Pseudoroegneria spicata Association
32120 = Elymus smithii Stands
34110 = Lotus unifoliolatus Provisional Alliance
41300 = Vancouverian - Rocky Mountain Montane Wet Meadow & Marsh Group
41310 = Carex (aquatilis, lenticularis) Alliance
41311 = Carex aquatilis - Carex lenticularis Association
41320 = Carex simulata Alliance
41350 = Juncus <i>nevadensis</i> Alliance
41351 = Juncus nevadensis Association
41360 = Danthonia californica - Deschampsia cespitosa - Camassia quamash Alliance
41331 = Deschampsia cespitosa Association
41370 = Juncus balticus – Juncus mexicanus Alliance
41371 = Juncus arcticus var. balticus – (var. mexicanus) Association
41380 = Poa secunda – Muhlenbergia richardsonis – Carex douglasii Alliance
44100 = Californian Vernal Pool Group
44110 = Eleocharis (acicularis, macrostachya) Alliance
44111 = Eleocharis macrostachya Provisional Association
44200 = Oregon - Washington - British Columbia Vernal Pool Group
44210 = Navarretia leucocephala ssp. minima - Plagiobothrys cusickii Alliance
41382 = Taraxia tanacetifolia – Iva axillaris Provisional Association
45100 = Arid West Interior Freshwater Marsh Group
45110 = Typha domingensis - Typha latifolia - Typha angustifolia Alliance
45111 = <i>Typha domingensis</i> Association
45120 = Schoenoplectus americanus Alliance
45121 = Schoenoplectus americanus Association
46000 = Western North American Ruderal Marsh, Wet Meadow & Shrubland
Macrogroup
48100 = North American Desert Alkaline – Saline Marsh & Playa Group
48110 = Distichlis spicata Alliance
48120 = Elymus cinereus – Elymus triticoides Alliance
48121 = Elymus cinereus Association
48122 = Elymus triticoides – Poa secunda Association

Sparse

61100 = Columbia Plateau cliff, scree and rock Mapping Unit

Miscellaneous Classes

92000 = Agriculture

92100 = Woody Agriculture (orchards, vineyards)

92200 = Non-woody Row and Field Agriculture

92300 = Irrigated Pastures

93000 = Built-up & Urban Disturbance

93200 = Anthropogenic Areas of Little or No Vegetation

98000 = Water

98010 = Perennial Stream Channel (Open Water)

98030 = Small Earthen-Dammed Ponds & Natural Lakes

Other Attributes

Percent Cover - Woody (Conifer, Hardwood, Total Tree, Shrub)

Absolute Cover 1% increment

nnn = Absolute Cover

000 = None or None Observable

999 = Not Applicable, Not Assessed

Percent Cover - Herbaceous

1 = 0-2%, None or Not Observable

2 = >2-10%

3 = >10-40%

4 = >40%

999 = Not Applicable, Not Assessed

Roadedness Disturbance

0 = No observed Roadedness features.

1 = Low Roadedness: Less than one-third of the polygon is crossed by Roadedness features. Polygons adjacent to paved roads are also placed into this category.

2 = Moderate Roadedness: Between one-third and two-thirds of the polygon is crossed by Roadedness features.

3 = High Roadedness: Over two-thirds of the polygon is crossed by Roadedness features.

999 = Not Applicable/Not Assigned

Development Disturbance

0 = None/Not observable

1 = Low - 0-2% of polygon affected

2 = Moderate - >2-5% of polygon affected

3 = High - >5% of polygon affected

999 = Not Applicable/Not Assigned

<u>Anthropogenically Altered Disturbance</u> (Clearing)

0 = None/Not observable

- 1 = Low Anthropogenic Clearing: Less than one-third of the polygon has been cleared of at least the understory vegetation.
- 2 = Moderate Anthropogenic Clearing: Between one-third and two-thirds of the polygon has been cleared of at least the understory vegetation.
- 3 = High Anthropogenic Clearing: Over two-thirds of the polygon has been cleared of at least the understory vegetation.

999= Not Applicable/Not Assigned

Exotics (Invasives)

- 0 = None/Not observable: Less than 5%
- 1 = Low Invasive Plant Cover: Less than 33% of the polygon but over 5% is covered with invasive plants.
- 2 = Moderate Invasive Plant Cover: Between 33% and 66% of the polygon is covered with invasive plants.
- 3 = High Invasive Plant Cover: Over 66% of the polygon's area is covered with invasive plants.

999 = Not Applicable/Not Assigned

Isolated Tree

The Isolated Tree attribute indicates the presence of lone tree(s) primarily in agricultural areas.

1 = Yes

2 = No

JuOc Expansion

The JUOC Expansion attribute describes invasion of *Juniperus occidentalis* into stands. Young is defined as less than 6" diameter at breast height (dbh).

0 = Non visible

1 = 0-1% young

2 = 1-4% young

3 = 4-10% young

4 = >10% young

999 = Not applicable

Restoration

The Restoration attribute describes several types of restorative activity.

- 1 = Not obvious
- 2 = JUOC removal
- 3 = Grass/forbs seeding
- 4 = Shrub/tree planting
- 5 = Thinning (Pine, JUOC)
- 6 = Other (see comments in Notes field)

999 = Not applicable

Height Class

01 = <.5m

02 = >.5-1m

03 = >1-2m

04 = >2-5m

05 = >5-10m

06 = >10-15m

07 = >15-20m

08 = >20-35m

09 = 35-50m

10 = >50m

999 = Not Applicable/Not Assessed

California Wildlife Habitat Relations (CWHR) Tree Size Class

1 = Seedlings (<1"dbh)

2 = Saplings (>1"-6" dbh)

3 = Pole (>6"-11" dbh)

4 = Small (>11"-24" dbh)

5 = Medium-large (>24" dbh)

6 = Multi-layered medium-large trees over smaller trees in densities >60%

999 = Not Applicable/Not Assessed

Method ID

01 = Rapid Assessment (current project)

02 = Releve

03 = Field Verification

04 = Photo Interpretation

05 = Adjacent stand information or photo

06 = Reconnaissance (current project)

07 = Other information

08 = Older plot data

09 = Older recon data

10 = Accuracy Assessment

60 = Additional Recon Information

Note

A Comment Field in the database used to add any pertinent additional information, such as significant additional species present not accounted for in the alliance or association name.

APPENDIX B: Map Unit Descriptions

Explanation of Map Unit Descriptions

This appendix contains descriptions for each of the Vegetation Types (Map Units) represented in the final geodatabase for the current project.

The descriptions for the majority of vegetation types have the following components:

A **screenshot** of aerial imagery and a **ground photo** are featured on the first page. The screenshots give the reader a sense of the photo signatures. The stand of vegetation being described is outlined in red. The ground photos, taken mostly by CNPS during classification field visits, otherwise by AIS staff, show the appearance of the plants on the landscape.

The second page includes a **Description**, which discusses the expected locations, percent cover considerations, and other factors pertaining to each vegetation type, mostly taken from the vegetation key (Appendix E); **Photointerpretation Signature**, which describes the color, tone, texture, pattern, etc. commonly seen on the aerial imagery; and a listing of **Types with Similar Photointerpretation Signatures**. The signature traits that differentiate each vegetation type in the list from the vegetation type being described are addressed.

Following the Types with Similar Photointerpretation Signatures is a **distribution map** and a brief discussion of the **Distribution** of the vegetation type in the study area. For vegetation types with only a few, small polygons in the entire study area, the size of the polygons on the distribution map was enhanced (or represented as a star) so that their locations could be seen. The distribution map shows the vegetation type occurrence in the current mapping effort.

Following the distribution map discussion is an **elevation range** chart showing the elevation values (count) for a given vegetation type within the study area. The chart was derived by extracting the elevation data (30 meter pixels) from the Digital Elevation Models (DEMs) in the National Elevation Dataset, available from the USGS, using the areal extent of the vegetation type. Along the vertical axis is the number of pixels occurring in the established elevation ranges. Along the horizontal axis are the elevation ranges in meters. This chart is not an elevation profile of the vegetation type, nor does it represent the geographic distribution of its elevation range. It includes the full extent of the vegetation type as mapped in the current mapping effort.

Descriptions for vegetation types in the Miscellaneous Classes are similar to the standard descriptions, but the ground photo, list of Types with Similar Photointerpretation Signatures, and elevation range chart have been omitted.

Some vegetation types have a very limited presence in the study area at sizes above MMU. For these types, it was not possible to formulate the standard in-depth

descriptions. Instead, they are represented only with a distribution map (with enhanced polygons) and a brief discussion.

APPENDIX B-1: Trees

Abies concolor Alliance (11110)

Abies concolor – Pinus ponderosa / Amelanchier alnifolia Association (11111) Juniperus occidentalis Alliance (16110)

Juniperus occidentalis / (Poa secunda – Festuca idahoensis – Pseudoroegneria spicata) Association (16115)

Juniperus occidentalis – (Pinus jeffreyi – Pinus ponderosa) / Cercocarpus ledifolius Association (16117)

Juniperus occidentalis / Artemisia arbuscula / Poa secunda Association (16118) Juniperus occidentalis / Artemisia tridentata – Purshia tridentata Association (16119)

Pinus ponderosa / Shrub Understory Alliance (14120)

Pinus ponderosa – Juniperus occidentalis / Artemisia tridentata – Purshia tridentata Association (14111)

Pinus (jeffreyi, ponderosa) / (Ceanothus prostratus – Purshia tridentata) Association (14112)

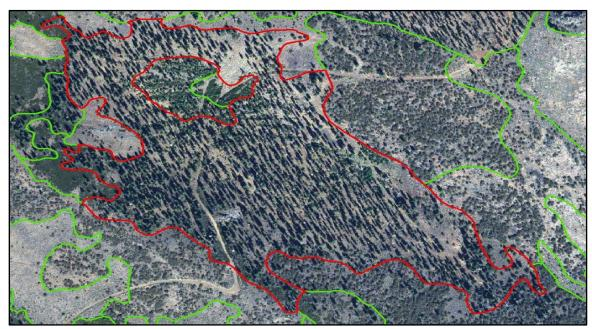
Pinus ponderosa / Arctostaphylos patula – Purshia tridentata Association (15123) Pinus jeffreyi / Artemisia tridentata ssp. vaseyana / Festuca idahoensis Association (15124)

Populus tremuloides Alliance (12100)

Populus tremuloides / Symphoricarpos rotundifolius Association (12111) Populus trichocarpa Alliance (13110)

Abies concolor Alliance (11110)

White fir forest Alliance



The aerial view shows an open previously logged stand of *Abies concolor*. The understory is shrubby with *Prunus, Ceanothus*, and regenerating pines.



This is an open stand with an overstory of *Abies concolor*, and an understory of regenerating *Pinus ponderosa*.

Abies concolor Alliance (11110)

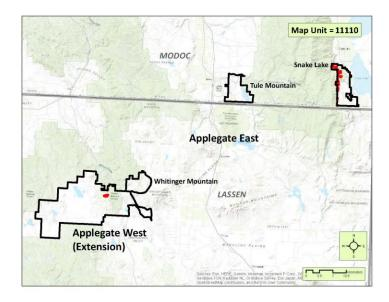
DESCRIPTION: Abies concolor is dominant to co-dominant in the tree layer. *Pinus ponderosa* or *Pinus jeffreyi* are co-dominant to absent. *Juniperus occidentalis* may be present, but at very low cover.

PHOTOINTERPRETATION SIGNATURE: *Abies concolor* has a narrower more conical shape than other conifers; especially pines. Colors trend more blue-green than pine. Cover is generally higher than either juniper or pine woodlands stands. Limited at lower elevations in riparian and north-trending slopes where it often interfaces with *Pinus ponderosa* or *P. jeffreyi*. *Pinus ponderosa* and *P. jeffreyi* both have a medium to large, rounded dense crown with branching extending broadly to the mid-crown.

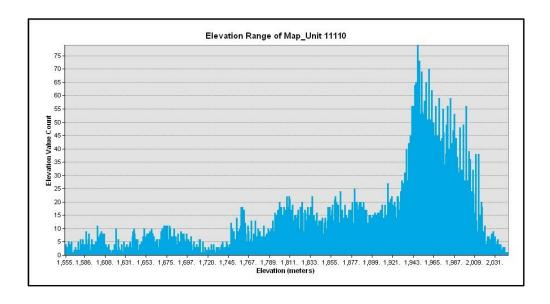
TYPES WITH SIMILAR PHOTOINTERPRETATION SIGNATURES:

• Types dominated by *Pinus ponderosa* and *Pinus jeffreyi* are found adjacent at lower elevations and generally have a larger more rounded crown, however *P. jeffreyi* can overlap with *Abies* in elevation. Pines in general usually have a yellow-green color. Crowns tend to be more open.

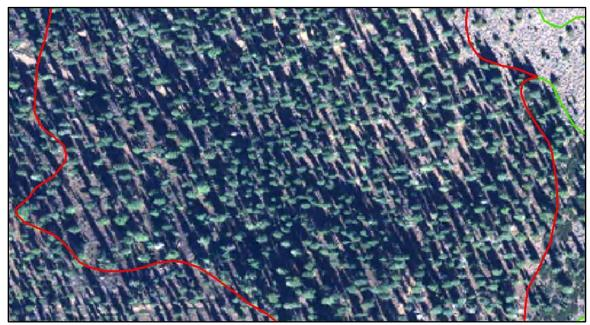
Abies concolor Alliance (11110)



DISTRIBUTION: Abies concolor is mapped at the Alliance level primarily on the east slopes of the Warner Mountains in the Snake Lake subunit. A small stand is identified east of Silva Flat Reservoir on a north slope near Four-Pine spring in the Applegate Extension subunit.



Abies concolor – Pinus ponderosa / Amelanchier alnifolia Association (11111) White fir – Ponderosa pine / Serviceberry Association



The aerial view depicts a dense, previously logged stand of *Abies concolor*. The stand trends north to northwest averaging about 7200 feet.



This ground photo shows open margins of the stand depicting an open grassy understory with minimal shrub cover.

Abies concolor – Pinus ponderosa / Amelanchier alnifolia Association (11111)

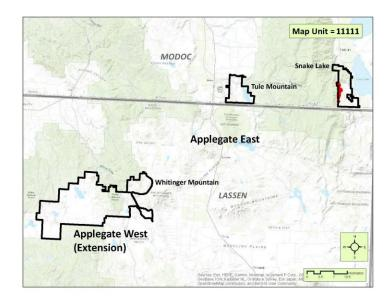
DESCRIPTION: Abies concolor is dominant to co-dominant in the tree layer. *Pinus ponderosa* or *Pinus jeffreyi* is co-dominant to absent. *Juniperus occidentalis* may be present but insignificant. Higher elevation, cold-tolerant shrubs are present and may include *Amelanchier utahensis*, *Cercocarpus ledifolius*, *Ribes* spp., *Symphoricarpos rotundifolius*, *Artemisia tridentata* ssp. *vaseyana*, *and Prunus* spp. The shrub and herb layers are characteristically sparse (less than 10% absolute cover) and are low in species diversity.

PHOTOINTERPRETATION SIGNATURE: *Abies concolor* has a narrower more conical shape than other conifers; especially pines. Colors trend more blue-green than pine. Cover is generally higher than either juniper or pine woodlands stands. Limited at lower elevations in riparian and north-trending slopes where it often interfaces with *Pinus ponderosa* or *P. jeffreyi*.

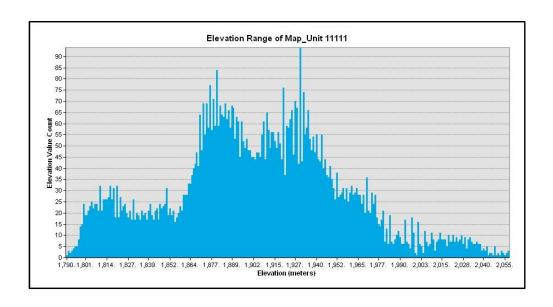
TYPES WITH SIMILAR PHOTOINTERPRETATION SIGNATURES:

• Types dominated by *Pinus ponderosa* and *Pinus jeffreyi* are found adjacent at lower elevations and generally have a larger more rounded crown, however *P. jeffreyi* can overlap with *Abies* in elevation. Pines in general usually have a yellow-green color. Crowns tend to be more open.

Abies concolor – Pinus ponderosa / Amelanchier alnifolia Association (11111)



DISTRIBUTION: This Association is found on steep east-trending slopes in elevations as low as 6200 feet along the eastern side of the Warner Mountains in the Snake Lake subunit. It is not mapped in the other subunits.



Juniperus occidentalis Alliance (16110)

Western juniper woodland Alliance



This image depicts *Juniperus occidentalis* over a scree substrate with little vegetation.



This photo shows *Juniperus occidentalis* occurring among talus/scree slopes.

Juniperus occidentalis Alliance (16110)

DESCRIPTION: *Juniperus occidentalis* is the sole coniferous tree species in the overstory or is strongly dominant with *Pinus jeffreyi. Juniperus occidentalis* may have as little as 3% cover when it is the sole tree species present, but the trees will include mature individuals, be evenly distributed throughout the stand, have obvious regenerating juniper in the understory, and the shrub layer will usually be less than 10% absolute cover. Where *Juniperus occidentalis* is co-dominant with *Pinus ponderosa* and/or *Pinus jeffreyi*, then the stand is considered the *Pinus ponderosa* / Shrub Understory Alliance.

This type is usually mapped to the Association level and typically is not mapped at the more generalized level across the study area.

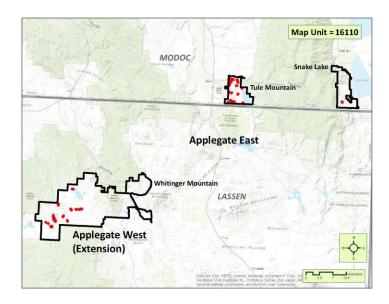
PHOTOINTERPRETATION SIGNATURE: *Juniperus occidentalis* woodlands have signatures that are highly variable depending on stand age and disturbance history. Junipers can appear similar to other conifers. Juniper crowns are more variable in shape than pine or fir, are irregular and open, but tend to have a similar color as *Pinus ponderosa*. In addition, juniper branching narrows from lower to higher up the main stem of the crown, forming a conical shape.

Pinus ponderosa and *P. jeffreyi* both have a medium to large, rounded dense crown with branching extending broadly to the mid crown.

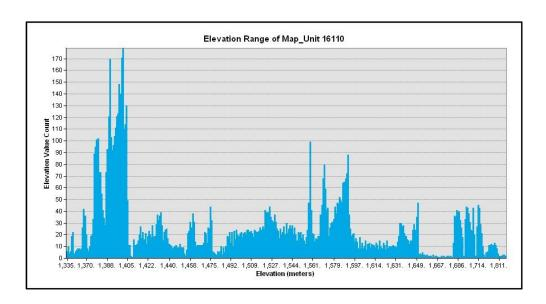
TYPES WITH SIMILAR PHOTOINTERPRETATION SIGNATURES:

• Pinus ponderosa and Pinus jeffreyi crowns are generally more rounded; tree cover across the stand is usually more consistent.

Juniperus occidentalis Alliance (16110)




DISTRIBUTION: *Juniperus occidentalis* is mapped to the Alliance level throughout the Likely Tablelands of the Tule Lake Subunit, and in the vicinity of Silva Flat and Indian Mountain in the Applegate Extension subunit. One site is mapped just north of Sworinger Reservoir in the Snake Lake subunit.



Juniperus occidentalis / (Poa secunda – Festuca idahoensis – Pseudoroegneria spicata) Association (16115)

Western juniper / Pine bluegrass – Blue fescue – Bluebunch wheatgrass Association



This aerial view depicts an open juniper woodland with little or no shrub understory.



A mosaic of native and annual grasses characterizes most of this stand, portions of which have a cobbly substrate.

Juniperus occidentalis / (Poa secunda – Festuca idahoensis – Pseudoroegneria spicata) Association (16115)

DESCRIPTION: *Juniperus occidentalis* stands with minimal shrub component (typically less than 4% absolute cover). Juniper cover is usually greater than 10% and trees are of mixed age classes. Herb layer is sparse to moderate, sometimes with significant cover of non-native grasses such as *Bromus tectorum*. However, native grasses including *Poa secunda, Pseudoroegneria spicata, Festuca idahoensis,* and/or *Achnatherum thurberianum* are characteristic in the herb layer. If shrubs are present, they are patchy and insignificant.

Stands dominated by *Juniperus occidentalis* defined by native understory characteristics are uncommon. This type is generally mapped on gentle to undulating slopes over deep soil.

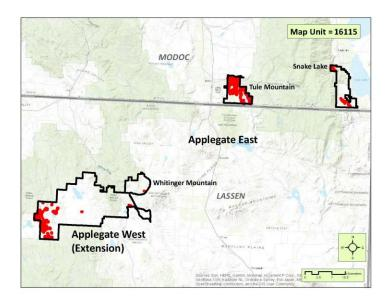
PHOTOINTERPRETATION SIGNATURE: Juniperus occidentalis woodlands have signatures that are highly variable depending on stand age and disturbance history. Junipers can appear similar to other conifers. Juniper crowns are more variable in shape than pine or fir, are irregular and open, but tend to have a similar color as *Pinus ponderosa*. In addition, juniper branching narrows from lower to higher up the main stem of the crown, forming a conical shape.

This Association is characterized by an understory that varies little in substrate features, and has a uniform smooth yellowish signature indicative of a consistent grass cover dominated by non-native species. In this Association, the overstory *Juniperus* occidentalis component varies in cover considerably. *Juniperus* in these settings appear slightly greener than stands found in rockier locations.

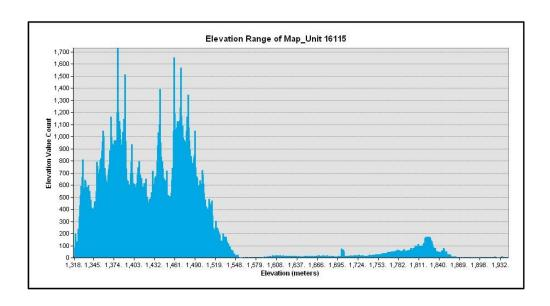
TYPES WITH SIMILAR PHOTOINTERPRETATION SIGNATURES:

- Juniperus occidentalis / Artemisia tridentata Purshia tridentata Association (16119): Disturbed grassy stands defined to this type barely meeting the threshold of a minimum cover of shrubs are indistinguishable at the Association level.
- Juniperus occidentalis / Artemisia arbuscula / Poa secunda Association (16118):
 Stands characterized by this Association generally have a lower tree cover that is more consistent across the stand. This type is usually identified by its substrate features which yield a light brownish color with a hint of gray interrupted by cobble-strewn openings in the tree cover. Shrub cover is low and, unlike the overstory tree cover, it is generally inconsistent across the stand.

Juniperus occidentalis / (Poa secunda – Festuca idahoensis – Pseudoroegneria spicata) Association (16115)




DISTRIBUTION: A number of sites have been identified and mapped near Coyote Reservoir east of Dixie Valley on lower west facing slopes and also northwest of and around the West Valley Reservoir near the town of Likely. Sites are also noted on the east slopes of the Warner Mountains near Emerson Creek and southwest of Snake Lake.



Juniperus occidentalis – (Pinus jeffreyi – Pinus ponderosa) / Cercocarpus ledifolius Association (16117)

Western juniper – (Jeffrey pine – Western yellow pine) / Curl-leaf mountain mahogany Association



This stand consists of very old *Juniperus occidentalis* with some *Pinus jeffreyi* over an understory dominated by *Artemisia tridentata* ssp. *vaseyana*.



The photo shows both *Juniperus occidentalis* and *Pinus jeffreyi* in an open setting with an understory of *Artemisia*.

Juniperus occidentalis – (Pinus jeffreyi – Pinus ponderosa) / Cercocarpus ledifolius Association (16117)

DESCRIPTION: *Juniperus occidentalis* is dominant with sub-dominant *Pinus jeffreyi* and/or *Pinus ponderosa* or has a shrub understory that is indicative of higher elevations. Pines may have as little as 1% cover or occasionally may not be present. Shrub understory is variable. When pines are present, the understory can be dominated by *Artemisia tridentata* and *Purshia tridentata* with some *Cercocarpus ledifolius* and/or may include other higher elevation shrub species. When pines are not present, higher elevation shrub species such as *Cercocarpus ledifolius*, *Ribes* spp., *Artemisia tridentata* ssp. *vaseyana*, and *Symphoricarpos* spp. are present in the understory, which differentiate this type from *Juniperus occidentalis / Artemisia tridentata – Purshia tridentata* Association. If pines are strongly dominant (greater than 60% relative cover in the tree layer) then the stand is considered the *Pinus ponderosa /* Shrub Understory Alliance.

Two phases of this Association have been mapped in the study area. One is characterized more by the understory cover of *Cercocarpus ledifolius* and the other has a variable cover of emergent *Pinus* spp. The former phase is mapped in rockier settings; both phases generally occur in slightly higher elevations than pure juniper woodlands.

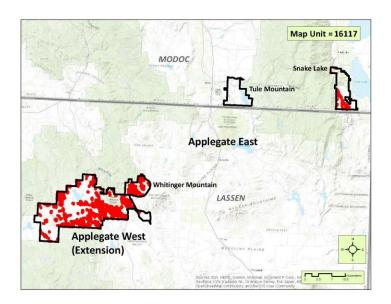
PHOTOINTERPRETATION SIGNATURE: *Juniperus occidentalis* woodlands have signatures that are highly variable depending on stand age and disturbance history. Junipers can appear similar to other conifers. Juniper crowns are more variable in shape than pine or fir, are irregular and open, but tend to have a similar color as *Pinus ponderosa*. In addition, juniper branching narrows from lower to higher up the main stem of the crown, forming a conical shape.

The *Pinus jeffreyi* component is easily recognizable when dominated by large individuals which are often significantly taller than adjacent junipers. Individual pines create shadows that depict extended branching off the main stem well into mid-section of the trees.

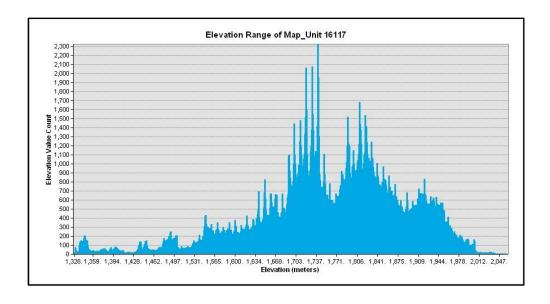
TYPES WITH SIMILAR PHOTOINTERPRETATION SIGNATURES:

 Pinus ponderosa / Shrub Understory Alliance (14112) – Pines are consistent throughout the stand and are not noticeable as an emergent tree over the much shorter junipers.

Juniperus occidentalis – (Pinus jeffreyi – Pinus ponderosa) / Cercocarpus ledifolius Association (16117)



DISTRIBUTION: This Association occur frequently throughout the region in medium-sized stands from about 4500 feet to 5500 feet, and is mapped throughout the Applegate Extension and Whitinger Mountain subunits. In the Snake Lake subunit, it is mapped in the Warner Mountains between Snake Lake and Sworinger Reservoir, and at a few sites above Emerson and Cole Creeks. It is not mapped in the Tule Mountain subunit.



Juniperus occidentalis / Artemisia arbuscula / Poa secunda Association (16118) Western juniper / Low sagebrush / Pine bluegrass Association



This image depicts low growing *Juniperus occidentalis* over a sparse understory of *Artemisia arbuscula* and *Poa* spp.



Stand edge showing *Juniperus occidentalis*, with a small *Pinus jeffreyi* tree at the left. Native herbaceous is the primary understory with sparse *Artemisia arbuscula* over a cobbly substrate.

Juniperus occidentalis / Artemisia arbuscula / Poa secunda Association (16118)

DESCRIPTION: *Juniperus occidentalis* is the sole or dominant tree. *Artemisia arbuscula* is strongly dominant to co-dominant in the shrub layer with *Purshia tridentata* and *Eriogonum* spp. Rarely, *A. arbuscula* is absent (usually disturbance-related), but associated herbs will still be present. Native grasses are common and diverse, including *Poa secunda, Festuca idahoensis, Pseudoroegneria spicata, Achnatherum thurberianum*, and *Danthonia unispicata*. Other herbs may include *Blepharipappus scaber, Epilobium brachycarpum*, and *Lomatium* spp. Stands are rocky with typically greater than 30% cover of surficial rocks (cobble-bedrock).

Stands are mapped where *A. arbuscula* varies in cover from sparse and inconsistent to moderately dense, occasionally over 20%, with an overstory of *Juniperus occidentalis* ranging from as little as 3-5% to at times over 20%.

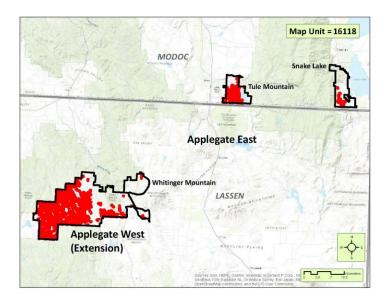
PHOTOINTERPRETATION SIGNATURE: Juniperus occidentalis woodlands have signatures that are highly variable depending on stand age and disturbance history. Junipers can appear similar to other conifers. Juniper crowns are more variable in shape than pine or fir, are irregular and open, but tend to have a similar color as *Pinus ponderosa*. In addition, juniper branching narrows from lower to higher up the main stem of the crown, forming a conical shape.

Juniperus occidentalis in this Association are generally smaller in size than in other Associations found in less harsh environments. As with other juniper Associations, tree cover varies considerably. Most noteworthy in this Association is the distinct substrate which yields a light brown to gray color with interspersed cobbling throughout. A. arbuscula can be detected if shrub cover averages over 7-10% cover as small medium to dark gray shrubs.

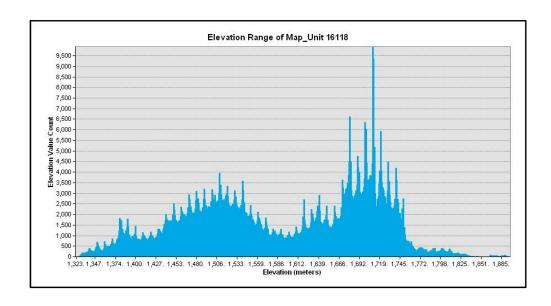
TYPES WITH SIMILAR PHOTOINTERPRETATION SIGNATURES:

- Juniperus occidentalis / Artemisia tridentata Purshia tridentata Association
 (16119): Stands of both types adjacent or near the margins of each other are not
 often distinct in either substrate or shrub characteristics. Gradients often occur
 over broad stretches of landscape. In these situations, mappers have included
 most of the gradient into the Juniperus occidentalis / Artemisia arbuscula / Poa
 secunda Association stand.
- Juniperus occidentalis / (Poa secunda Festuca idahoensis Pseudoroegneria spicata) Association (16115): Disturbance-modified stands containing A. arbuscula with low cover are similar to this Association. Substrate characteristics are generally more like the A. arbuscula type with a higher herbaceous component. Shrub cover in both Associations in these settings are generally low.

Juniperus occidentalis / Artemisia arbuscula / Poa secunda Association (16118)

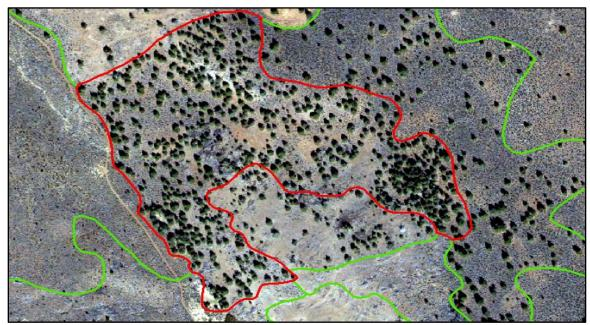


DISTRIBUTION: The Association is mapped frequently on gently undulating topography from Silva Flats Reservoir southeast to Coyote Reservoir on the Applegate Extension subunit. It is also mapped extensively in the Likely Tablelands of the Tule Mountain subunit, as well as in the Warner Mountains near Sworinger Reservoir of the Snake Lake subunit, and a few stands in the Whitinger Mountain subunit.



Juniperus occidentalis / Artemisia tridentata – Purshia tridentata Association (16119)

Western juniper / Big sagebrush – Antelope bitterbrush Association



The imagery depicts a fairly dense stand of *Juniperus occidentalis* over a patchy inconsistent understory of *Artemisia tridentata* and *Purshia tridentata*.



This photo shows short stature *Juniperus occidentalis* over a fairly dense understory of *A. tridentata* and *P. tridentata* with a gravelly substrate.

Juniperus occidentalis / Artemisia tridentata – Purshia tridentata Association (16119)

DESCRIPTION: Juniperus occidentalis is the sole or dominant tree. Pines are typically absent, and stands are at lower elevations compared to Juniperus occidentalis – (Pinus jeffreyi – Pinus ponderosa) / Cercocarpus ledifolius Association. Artemisia tridentata is present with at least 1% cover but typically dominates or co-dominates the shrub layer. Purshia tridentata usually present with A. tridentata and may dominate. However, A. tridentata is commonly the dominant shrub. Cercocarpus ledifolius and Prunus spp. are typically absent.

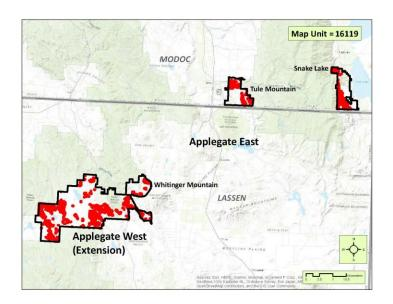
Juniperus occidentalis / Artemisia tridentata – Purshia tridentata stands are what is commonly thought of when one envisions a juniper-sagebrush woodland in the Great Basin and adjacent ecoregions. This is by far the most frequently mapped tree-dominated type in the study area. It is mapped in a variety of settings, generally on steeper topography than most juniper Associations overall. Stands vary considerably in tree cover but normally average lower than those having a pine component. Understory shrub cover is also highly variable but averages more than the Association dominated by A. arbuscula and less than stands dominated by Cercocarpus ledifolius.

PHOTOINTERPRETATION SIGNATURE: *Juniperus occidentalis* woodlands have signatures that are highly variable depending on stand age and disturbance history. In this study, *Juniperus occidentalis* has an irregular somewhat diffuse crown trending medium to light green. In addition, juniper branching narrows from lower to higher up the main stem of the crown, forming a conical shape. Understory shrubs are more often dominated by *A. tridentata* yielding a blue-gray signature. Uncommonly occurring stands dominated with the understory shrub *P. tridentata* have a dark green signature.

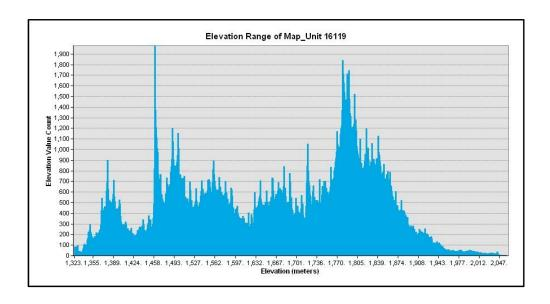
TYPES WITH SIMILAR PHOTOINTERPRETATION SIGNATURES:

- Juniperus occidentalis / Artemisia arbuscula / Poa secunda Association (16118):
 Most stands dominated by the smaller-sized A. arbuscula have a lower tree and shrub cover and can be recognized by the substrate characteristics described for that type. However, ground disturbance modifications including juniper removal efforts make it difficult to separate out based on substrate characteristics.
- Juniperus occidentalis / (Poa secunda Festuca idahoensis Pseudoroegneria spicata) Association (16115): Disturbed grassy stands barely meeting the threshold of a minimum cover of shrubs as defined for this type (see description for this type above) are indistinguishable at the Association level.

Juniperus occidentalis / Artemisia tridentata – Purshia tridentata Association (16119)



DISTRIBUTION: This Association is mapped throughout the study area, on the eastern slopes of the Warner Mountains, surrounding West Valley Reservoir, straddling the South Fork of the Pit River, and in most areas of the Whitinger Mountain-Applegate Extension subunits.



Pinus ponderosa / Shrub Understory Alliance (14120) Yellow pine / Shrub understory woodland Alliance



Imagery depicts Pinus spp. in a post juniper removal effort.



This photo shows a stand of *Pinus ponderosa* with historical logging.

Pinus ponderosa / Shrub Understory Alliance (14120)

DESCRIPTION: *Pinus ponderosa* and/or *Pinus jeffreyi* are dominant to co-dominant in the overstory. *Pinus ponderosa* var. *washoensis* may be the dominant variety. *Juniperus occidentalis* may be present to co-dominant. *Calocedrus decurrens* is absent. The shrub layer will vary depending on the Association.

This type is usually mapped to the Association level and typically is not mapped at the more generalized level across the study area.

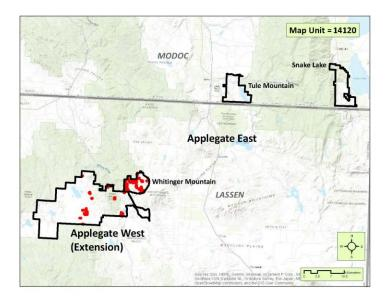
PHOTOINTERPRETATION SIGNATURE: Stands are dominated by *Pinus ponderosa* or *P. jeffreyi*, both of which have a medium to large, rounded dense crown with branching extending broadly to the mid crown.

Juniperus occidentalis can appear similar to other conifers. Juniper crowns are more variable in shape than pine or fir, are irregular and open, but tend to have a similar color as *Pinus ponderosa*. In addition, juniper branching narrows from lower to higher up the main stem of the crown, forming a conical shape.

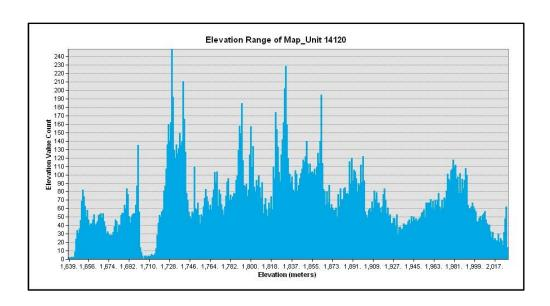
TYPES WITH SIMILAR PHOTOINTERPRETATION SIGNATURES:

None

Pinus ponderosa / Shrub Understory Alliance (14120)



DISTRIBUTION: *Pinus ponderosa* is mapped at the Alliance level throughout the Whitinger Mountain subunit, and scattered on various sites in the eastern half of the Applegate Extension subunit. It is not mapped in the Tule Lake and Snake Lake subunits.



Pinus ponderosa – Juniperus occidentalis / Artemisia tridentata – Purshia tridentata Association (14111)

Western yellow pine – Western juniper / Big sagebrush – Antelope bitterbrush Association



This aerial view depicts an open stand of yellow pine (*P. jeffreyi* or *P. ponderosa*) with some *Juniperus occidentalis* over a dense understory of *Artemisia tridentata*.



This stand is composed of *Pinus ponderosa* and *Juniperus occidentalis* with an understory of *Artemisia tridentata*.

Pinus ponderosa – Juniperus occidentalis / Artemisia tridentata – Purshia tridentata Association (14111)

DESCRIPTION: *Pinus ponderosa* and/or *Pinus jeffreyi* is dominant to co-dominant in the overstory. *Juniperus occidentalis* is typically present to co-dominant with *Pinus ponderosa*, and lower elevation shrub species such as *Purshia tridentata*, *Artemisia tridentata*, and *Cercocarpus ledifolius* dominate the shrub layer. *Arctostaphylos patula* is typically absent or insignificant.

Mapped stands are dominated by *Pinus ponderosa* or *P. jeffreyi* in this conifer woodland in an open setting usually with a small component of *Juniperus occidentalis*. *Artemisia tridentata* dominates the understory in canopy openings. This type is rarely mapped, because in most lower-elevation open woodlands, where this type is found, *Juniperus occidentalis* dominates the tree canopy.

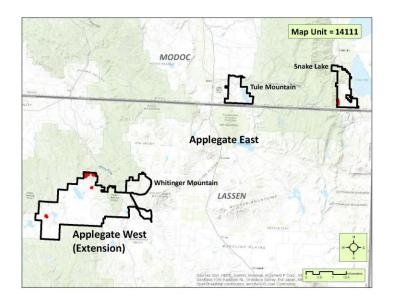
PHOTOINTERPRETATION SIGNATURE: Stands are dominated by *Pinus ponderosa* or *P. jeffreyi*, both of which have a medium to large, rounded dense crown with branching extending broadly to the mid crown. Understory shrubs dominated by *Artemisia tridentata* occur frequently in canopy openings throughout the stand, generally in dense cover. In most settings, the shrub understory yields a light blue-gray to gray color depending on the leaf vigor of the shrub layer.

Juniperus occidentalis can appear similar to other conifers. Juniper crowns are more variable in shape than pine or fir, are irregular and open, but tend to have a similar color as *Pinus ponderosa*. In addition, juniper branching narrows from lower to higher up the main stem of the crown, forming a conical shape.

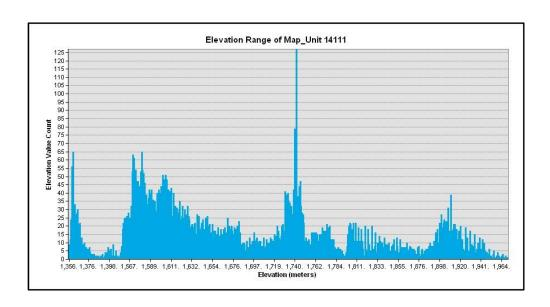
TYPES WITH SIMILAR PHOTOINTERPRETATION SIGNATURES:

- Pinus (jeffreyi, ponderosa) / (Ceanothus prostratus Purshia tridentata)
 Association (14112): Stands in this type are also dominated by P. ponderosa or P. jeffreyi but occur in dense woodland and forest settings with minimal crown openings. Understory shrubs when visible are not dominated by A. tridentata.
- Pinus jeffreyi / Artemisia tridentata ssp. vaseyana / Festuca idahoensis
 Association (15124): In this Association, Pinus jeffreyi is the dominant conifer in
 generally open settings, usually with a moderately dense shrub layer of high
 elevation sagebrush dominated by Artemisia tridentata ssp. vaseyana. In this
 Association, the Artemisia cover is even higher overall than that of the Pinus
 ponderosa Juniperus occidentalis / Artemisia tridentata Purshia tridentata
 Association. The two types are nearly inseparable both in setting and signature.
 Higher elevation is a key modeling indicator.
- Juniperus occidentalis (Pinus jeffreyi Pinus ponderosa) / Cercocarpus ledifolius Association (16117): Conifer cover is similar, but in this type, the juniper dominates the tree overstory. A. tridentata generally has lower cover. If there is a significant understory of Cercocarpus ledifolius in the shrub layer, it should be mapped to this type.

Pinus ponderosa – Juniperus occidentalis / Artemisia tridentata – Purshia tridentata Association (14111)



DISTRIBUTION: This Association is rarely mapped, because in most lower-elevation open woodlands, where this type is found, *Juniperus occidentalis* dominates the tree canopy. It is mapped only at two sites west of Sworinger Reservoir, and at several sites northeast of Hayden Hill, and one site west of Indian Mountain. It is not mapped in the Tule Mountain or Whitinger Mountain subunits.



Pinus (jeffreyi, ponderosa) / (Ceanothus prostratus – Purshia tridentata) Association (14112)

Yellow pine / Mahala mat – Antelope bitterbrush Association



This image depicts Pinus jeffreyi or P. ponderosa in a dense woodland setting.



This photo captures the understory forb and herbaceous layer beneath the yellow pine canopy.

Pinus (jeffreyi, ponderosa) / (Ceanothus prostratus – Purshia tridentata) Association (14112)

DESCRIPTION: *Pinus ponderosa* and/or *Pinus jeffreyi* is dominant to co-dominant in the overstory. *Juniperus occidentalis* is often sub-dominant with *Pinus ponderosa* and/or *Pinus jeffreyi*. The shrub layer is sparse to moderately dense with a variety of higher elevation, cold-tolerant shrubs present including *Amelanchier utahensis*, *Cercocarpus ledifolius*, *Ceanothus prostratus*, *Prunus virginiana*, and *Symphoricarpos* spp. *Artemisia tridentata* is typically absent or only a small component of the shrub layer.

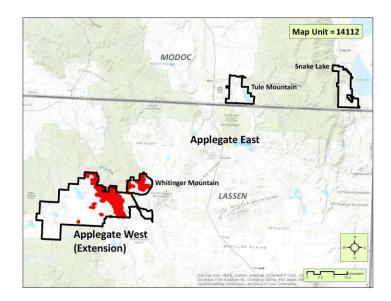
This Association is mapped where yellow pine (*Pinus ponderosa* and/or *P. jeffreyi*) occurs in dense woodland and forest settings with a shrub understory that is at times obscured by the conifer cover. Stands are mapped where *Artemisia tridentata* is not detected in the stand. For the most part, the mesic shrub understory is at best only partially visible in openings in the forest. With the exception of the white fir forests (*Abies concolor*), this is usually the densest conifer type in the study area.

PHOTOINTERPRETATION SIGNATURE: *Pinus ponderosa* has a rounded crown that is generally medium to dark green in this dense woodland setting. In dense settings, mid-crown branching is not as robust, but stands appear less conical than in forests dominated by *Abies concolor*. The conifer cover in most settings prevents any meaningful evaluation of shrub composition or dominance.

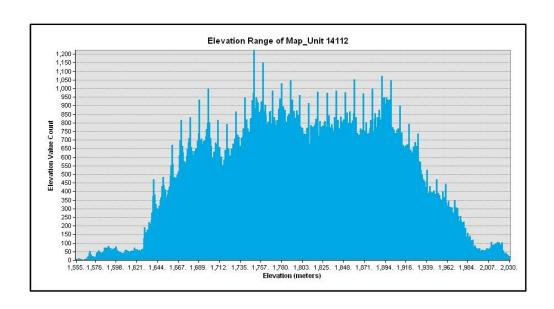
TYPES WITH SIMILAR PHOTOINTERPRETATION SIGNATURES:

- Pinus ponderosa Juniperus occidentalis / Artemisia tridentata Purshia tridentata Association (14111): This type is similar in that it is dominated by Pinus spp., however the cover is significantly lower with openings of Artemisia tridentata frequently occurring throughout the stand.
- Abies concolor Pinus ponderosa / Amelanchier alnifolia Association (11111): Fir-dominated stands are mapped at higher elevations and the conifer cover is usually a little higher. Firs tend to be more conical with mid-level branching extending out not quite as far as typically found in yellow pines.

Pinus (jeffreyi, ponderosa) / (Ceanothus prostratus – Purshia tridentata) Association (14112)



DISTRIBUTION: Stands of this Association are extensive north of the Grasshopper Valley in the western half of the Applegate Extension and in the Whitinger Mountain subunit. It is not mapped in the Tule Mountain nor the Snake Lake subunits.



Pinus ponderosa / Arctostaphylos patula – Purshia tridentata Association (15123) Western yellow pine / Greenleaf manzanita – Antelope bitterbrush Association



The imagery depicts an open, young stand of yellow pine at the 6400-foot level over a dense understory of montane chaparral dominated by *Arctostaphylos patula*.

There are no ground photos for this Association.

Pinus ponderosa / Arctostaphylos patula – Purshia tridentata Association (15123)

DESCRIPTION: *Pinus ponderosa* is dominant in the overstory, while *Juniperus* occidentalis may be present to co-dominant. *Artemisia tridentata* is absent or insignificant in the understory, and *Purshia tridentata*, *Ceanothus prostratus*, and *Arctostaphylos patula* dominate the shrub layer. Stands occur at higher elevations in the western portions of the region (Warner Mountains.), where winter precipitation is relatively greater and persistent snow is more frequent.

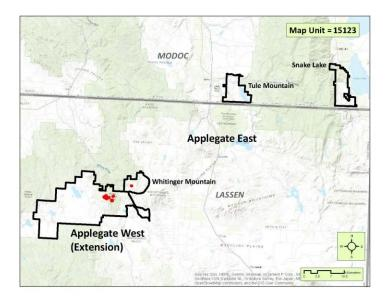
This Association is mapped in open woodland settings, generally where *Pinus jeffreyi* or *P. ponderosa* occurs under 20% cover. Dense, patchy openings of *Arctostaphylos patula* are characteristic and dominate the shrub layer. Shrub cover is often over 60%. Stands are mapped at higher elevations, generally over 6300 feet.

PHOTOINTERPRETATION SIGNATURE: Individual *Pinus ponderosa* or *P. jeffreyi* trees in this setting are often quite large with broad mid-crown branching. The *Arctostaphylos*-dominated understory is patchy and dense where it occurs, yielding a bright medium green signature with well-defined clonal shaped edges. Higher elevation occurrences may indicate *Pinus jeffreyi*.

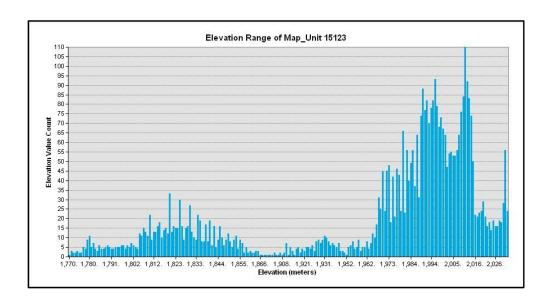
TYPES WITH SIMILAR PHOTOINTERPRETATION SIGNATURES:

• Stands dominated by yellow pine with other chaparral dominant species such as Ceanothus velutinus may occur in the study, however none were identified during any of the reconnaissance efforts.

Pinus ponderosa / Arctostaphylos patula – Purshia tridentata Association (15123)




DISTRIBUTION: This Association is mapped infrequently in Whitinger Mountain and Applegate Extension subunits, mainly east of Four Pine Spring and north of Rock Spring.



Pinus jeffreyi / Artemisia tridentata ssp. vaseyana / Festuca idahoensis Association (15124)

Jeffrey pine /Mountain big sagebrush / Idaho fescue Association



This image depicts an open stand of *Pinus jeffreyi* over dense *Artemisia tridentata* ssp. *vaseyana* at the 6400' level north of Pine Creek.



This photo shows an open stand of *Pinus jeffreyi* with an understory of *Artemisia tridentata* ssp. *vaseyana*.

Pinus jeffreyi / Artemisia tridentata ssp. vaseyana / Festuca idahoensis Association (15124)

DESCRIPTION: *Pinus jeffreyi* is dominant in the overstory while *Juniperus occidentalis* may just be present. Though there may be high shrub diversity, *Artemisia tridentata* ssp. *vaseyana* is the dominant shrub. *Festuca idahoensis* is characteristically present and typically the dominant herb.

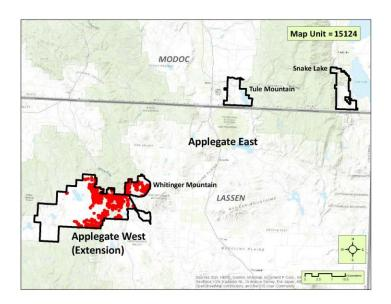
This type is mapped in open pine-dominated stands with a dense sagebrush understory, generally in high elevations. In the Applegate West area, they are mapped at slightly lower elevations but still mostly over 6000 feet.

PHOTOINTERPRETATION SIGNATURE: *Pinus jeffreyi* has a large crown with extensive branching at the mid crown level. The understory sagebrush is consistent throughout the stand and tends not to be patchy.

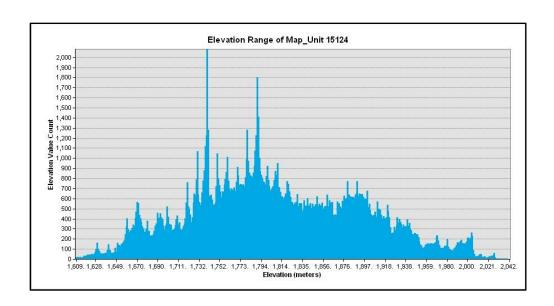
TYPES WITH SIMILAR PHOTOINTERPRETATION SIGNATURES:

Pinus ponderosa – Juniperus occidentalis / Artemisia tridentata – Purshia tridentata Association (14111): This association is extremely similar in signature in that both stands occur as open woodlands with a sagebrush understory. This type is mapped at lower elevations where Artemisia tridentata ssp. tridentata was identified in the understory. Juniperus occidentalis is a component to this Association but is generally not identifiable on imagery. It is infrequently mapped in the study area.

Pinus jeffreyi / Artemisia tridentata ssp. vaseyana / Festuca idahoensis Association (15124)



DISTRIBUTION: This Association is mapped extensively in the Whitinger Mountain subunit and the western half of the Applegate Extension, at slightly lower elevations but still mostly over 6000 feet.



Populus tremuloides Alliance (12110)

Aspen groves Alliance



The image depicts a small stand of mixed *Populus tremuloides*, *Salix* spp., and *Betula occidentalis* along Barber Creek



The ground photo depicts mixed riparian setting with *Populus tremuloides* codominating the stand.

Populus tremuloides Alliance (12110)

DESCRIPTION: Populus tremuloides is dominant to co-dominant in the tree layer (note: stands may be short, resprouting, shrubby "trees"). If co-dominating with *Populus trichocarpa*, then the stand is considered as the *Populus trichocarpa* Alliance.

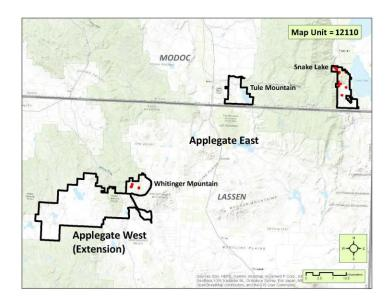
This type is usually mapped to the Association level and typically is not mapped at the more generalized level across the study area.

PHOTOINTERPRETATION SIGNATURE: Populus tremuloides has a highly variable signature depending on stature, overall health, and cover density of the stand. They share the common characteristics of a cold-season deciduous hardwood in that their overall color is more subdued, in this case a light to medium green. Nearly all stands have a die-back component either from past drought or fire disturbances. Stands on slopes where water seeps from the ground often are adjacent to *Artemisia* shrublands.

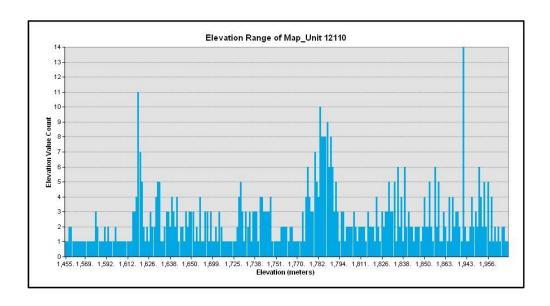
TYPES WITH SIMILAR PHOTOINTERPRETATION SIGNATURES:

 Populus trichocarpa Alliance (13110): Because both types occur in similar riparian settings they are difficult to differentiate from each other in those settings. However, P. tremuloides is more indicative in upland mesic settings where moisture may seep out from sideslopes,

Populus tremuloides Alliance (12110)



DISTRIBUTION: *Populus tremuloides* is mapped to the Alliance level at two sites in the Whitnger Mountain subunit, and a number of sites throughout the Snake Lake subunit. It is not mapped in the Tule Mountain or Applegate Extension subunits.



Populus tremuloides / Symphoricarpos rotundifolius Association (12111) Quaking aspen / Mountain snowberry Association



In this aerial view, *Populus tremuloides* dominates the small riparian channel at the 6000' level just below Cottonwood Springs.



A young stand of *Populus tremuloides* is depicted with some dying snags in the foreground.

Populus tremuloides / Symphoricarpos rotundifolius Association (12111)

DESCRIPTION: Populus tremuloides is dominant to co-dominant in the tree layer (note: stands may be short, resprouting, shrubby "trees"). Symphoricarpos rotundifolius and/or other mesic shrubs are characteristic in the shrub layer. Stands are usually in concavities or on steep sheltered and rocky slopes

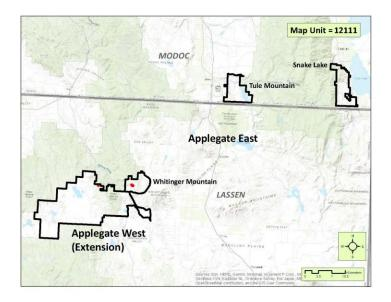
This Association is mapped in a variety of settings, including in riparian conditions, and on seeps adjacent to talus and other rocky slopes. Stands in riparian settings often are dominated by fairly tall trees while those along seeps are often shrubby.

PHOTOINTERPRETATION SIGNATURE: Populus tremuloides has a highly variable signature depending on stature, overall health, and cover density of the stand. They share the common characteristics of a cold-season deciduous hardwood in that their overall color is more subdued, in this case a light to medium green. Nearly all stands have a die-back component either from past drought or fire disturbances. Stands on slopes where water seeps from the ground often are adjacent to *Artemisia* shrublands.

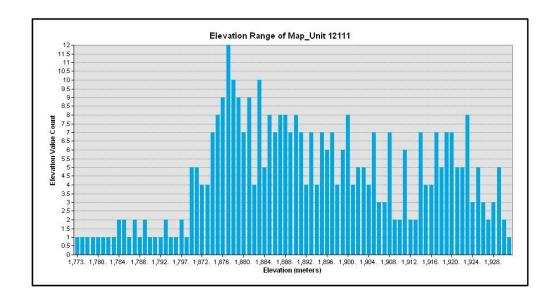
TYPES WITH SIMILAR PHOTOINTERPRETATION SIGNATURES:

 Prunus emarginata Association (31121): Vegetation dominated by this montane cold season deciduous chaparral can look like shrubby aspen, especially since the two species can co-occur in close proximity to one another. There is generally less dieback and the overall signature is a darker green.

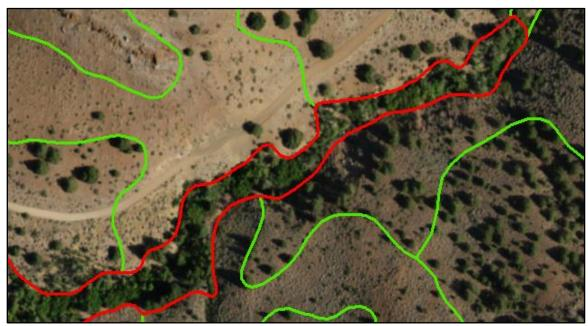
Populus tremuloides / Symphoricarpos rotundifolius Association (12111)



DISTRIBUTION: This Association is rarely mapped, with one site east of Chicken Spring in the Whitinger Mountain subunit, and one site southwest of Spring Hill in the Applegate Extension.



Populus trichocarpa Alliance (13110) Black cottonwood forest Alliance

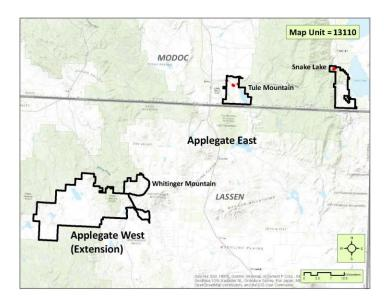


This image depicts a mixed stand of Populus trichocarpa with Betula occidentalis and Salix spp.



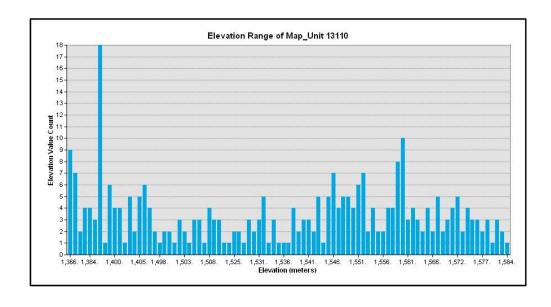
This photo shows *Populus trichocarpa* in the foreground along the South Fork of the Pit River.

Populus trichocarpa Alliance (13110)



DESCRIPTION: Populus trichocarpa is dominant to co-dominant in the tree layer along persistent streams. If co-dominant with *Populus tremuloides* then the stand is considered as the *Populus trichocarpa* Alliance.

DISTRIBUTION: This Alliance is mapped only along the South Fork of the Pit River in the Tule Mountain subunit, and along Emerson Creek in the Snake Lake subunit. Environmental correlates and/or photointerpretation signature attributes cannot reliably be established for this project.



APPENDIX B-2: Shrubs

Arctostaphylos patula - Arctostaphylos nevadensis Alliance (31130)

Arctostaphylos patula Association (31131)

Arctostaphylos patula – Ceanothus velutinus Association (31132)

Artemisia arbuscula Alliance (22210)

Artemisia arbuscula / Poa secunda Association (22211)

Artemisia arbuscula / Bromus spp. – Elymus caput-medusae Association (22213)

Artemisia arbuscula – Eriogonum (microthecum, sphaerocephalum) Association (22214)

Artemisia cana Alliance (41110)

Artemisia cana (ssp. bolanderi, ssp. viscidula) / Poa secunda Association (41111)

Artemisia tridentata Alliance (22310)

Artemisia tridentata / Distichlis spicata Provisional Association (22311)

Artemisia tridentata Association (22313)

Artemisia tridentata – (Ericameria nauseosa) / Bromus tectorum Association (22317)

Artemisia tridentata ssp. vaseyana Alliance (22320)

Artemisia tridentata ssp. vaseyana – Symphoricarpos oreophilus / Bromus carinatus Association (22321

Symphoricarpos oreophilus Association (22322

Artemisia tridentata ssp. vaseyana / Festuca idahoensis Association (22323)

Betula occidentalis Alliance (41210)

Ceanothus velutinus Alliance (31110)

Ceanothus velutinus Association (31111)

Ceanothus velutinus – Prunus emarginata – Artemisia tridentata Association (31112)

Cercocarpus ledifolius Alliance (16210)

Cercocarpus ledifolius – Artemisia tridentata ssp. vaseyana Association (16211)

Cercocarpus ledifolius Association (16212

Chrvsothamnus viscidiflorus Alliance (24110)

Chrysothamnus viscidiflorus Association (24111)

Cornus sericea – Rosa woodsii – Ribes spp. Alliance (43130)

Rosa woodsii Association (43132)

Ericameria nauseosa Alliance (22110)

Ericameria nauseosa Association (22111)

Ericameria nauseosa / Bromus tectorum Association (22112)

Eriogonum spp. / Poa secunda Alliance (22230)

Eriogonum sphaerocephalum / Poa secunda Association (22231)

Prunus emarginata – Holodiscus discolor Alliance (31120)

Prunus emarginata Association (31121)

Prunus virginiana Alliance (41130)

Prunus virginiana / Symphoricarpos rotundifolius Shrubland Association (41131)

Purshia tridentata - Artemisia tridentata Alliance (22330)

Purshia tridentata – Artemisia tridentata Association (22335)

Purshia tridentata – Artemisia tridentata / Achnatherum hymenoides Association (22333)

Rocky Mountain-Great Basin Lowland-Foothill Riparian Shrubland Group (41100)

Salix boothii – Salix geyeriana – Salix lutea Alliance (43120)

Salix lucida / Poa pratensis Association (43121)

Salix exigua Alliance (41120)

Salix lasiolepis Alliance (43110)

Salix lasiolepis – Rosa woodsii / Mixed Herbs Association (43111)

Sarcobatus vermiculatus Alliance (47110)

Sarcobatus vermiculatus – Artemisia tridentata Association (47111)

Western North American Montane Scrub Group (31100)

Arctostaphylos patula – Arctostaphylos nevadensis Alliance (31130)

Greenleaf manzanita - Pinemat manzanita chaparral Alliance

DESCRIPTION: Arctostaphylos patula is strongly dominant to co-dominant in the shrub layer with Ceanothus velutinus, Cercocarpus ledifolius, and/or Artemisia tridentata ssp. vaseyana.

This Alliance was mapped at the Association level and not at the Alliance level. The Association descriptions follow.

Arctostaphylos patula Association (31131)

Greenleaf manzanita Association



The aerial view shows a dense stand of *Arctostaphylos patula* with emergent *Pinus jeffreyi*.



The ground view shows the shiny green foliage of *A. patula* in a dense cover setting greater than 60%

Arctostaphylos patula Association (31131)

DESCRIPTION: Arctostaphylos patula is strongly dominant in the shrub layer, though many other shrub species may be present at low cover including Cercocarpus ledifolius, Purshia tridentata, and/or Ceanothus velutinus. Herb layer is usually sparse and may include Poa secunda, Achillea millefolium or Castilleja applegatei.

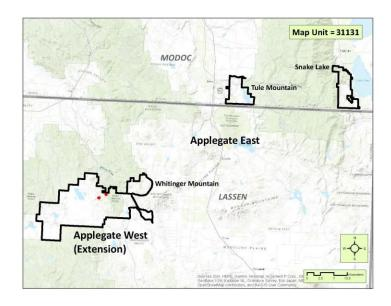
Mapped stands tend to have patchy shrub cover, but within the patches, cover is extremely high, often over 70%. Stands are often dotted with widely scattered emergent pine or fir, usually under 3% cover.

PHOTOINTERPRETATION SIGNATURE: *Arctostaphylos patula* has a bright medium green color. Although common in other *Arctostaphylos* species in drier settings, there is almost no affect from the reddish color to the stems due to the high leaf cover. Pure stands yield a smooth texture; stands with a component of other montane chaparral species such as *Ceanothus velutinus* will interrupt the smoothness of the texture slightly. Stands where *Prunus spp.* and/or young sapling trees share dominance will yield a more complex and variable texture.

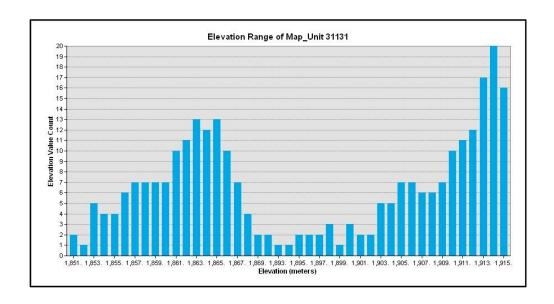
TYPES WITH SIMILAR PHOTOINTERPRETATION SIGNATURES:

Arctostaphylos patula – Ceanothus velutinus Association (31132): Stands where
these two species co-dominate are significantly more common, occurring at
somewhat lower elevations. Ceanothus velutinus has a somewhat darker green
color, however, overlap is significant, and color distinction alone is an unreliable
indicator. In general, determining relative cover of A. patula and C. velutinus in a
stand is difficult if not impossible in most circumstances.

Arctostaphylos patula Association (31131)

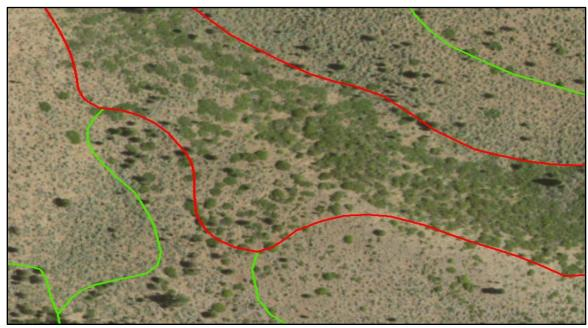


DISTRIBUTION: Stands dominated by *Arctostaphylos patula* are mapped infrequently. Two polygons are mapped in the Applegate Extension subunit in the hills just east of Silva Flat.



Arctostaphylos patula – Ceanothus velutinus Association (31132)

Greenleaf manzanita – Tobacco brush Association



The aerial view shows an open stand of *Arctostaphylos patula* and *Ceanothus velutinus*. Both species of montane chaparral have a similar signature. *Artemisia tridentata* ssp. *vaseyana* surrounds the stand.



The photo shows both *Ceanothus velutinus* (in flower) and *Arctostaphylos patula* in the background (medium green color).

Arctostaphylos patula – Ceanothus velutinus Association (31132)

DESCRIPTION: Arctostaphylos patula and Ceanothus velutinus co-dominate in the shrub layer with Cercocarpus ledifolius, Prunus emarginata, and/or Ceanothus prostratus. The herb layer is sparse and variable in species composition but may include Viola purpurea, Wyethia mollis, or Elymus elymoides.

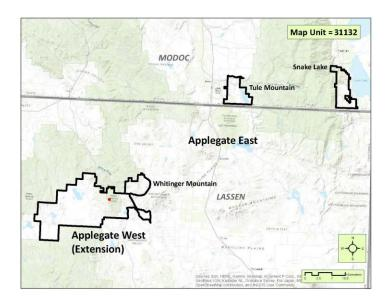
Stands are mapped to this Association when the presence of several montane chaparral species are characteristic throughout the stand. Species other than *C. velutinus* and *A. patula* are recognizable and make the co-dominance of the two montane species defining this Association more likely.

PHOTOINTERPRETATION SIGNATURE: Arctostaphylos patula and Ceanothus velutinus yield similar signatures, but the presence of other chaparral species in the shrub layer indicate a somewhat greater likelihood that the two indicator species (*C. velutinus & A. patula*) co-dominate. Arctostaphylos patula has a bright medium green color. The characteristically red stems of manzanita is not normally visible in this species due to the dense foliage in most individual plants. Pure stands yield a smooth texture; stands with a component of other montane chaparral species such as Ceanothus velutinus will interrupt the smoothness of the texture slightly. Stands where Prunus spp. and/or young sapling trees share dominance will yield a more complex and variable texture.

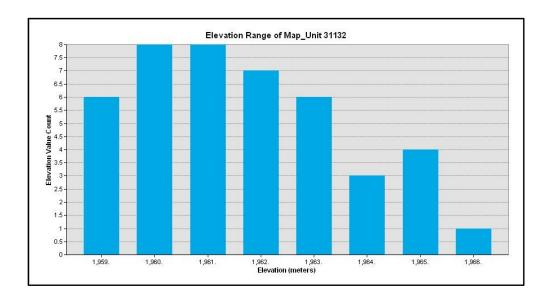
TYPES WITH SIMILAR PHOTOINTERPRETATION SIGNATURES:

Arctostaphylos patula Association (31131): In most cases, the signature between
the two associations is indistinguishable. There may be partial success using the
presence of high elevation conifer species such as emergent Abies concolor to
model out this type.

Arctostaphylos patula – Ceanothus velutinus Association (31132)



DISTRIBUTION: Only one polygon of this Association is mapped, in the Applegate Extension subunit east of Silva Flat, north of Box Spring.



Artemisia arbuscula Alliance (22210)

Low sagebrush Alliance

DESCRIPTION: Artemisia arbuscula is strongly dominant to co-dominant in the shrub layer. Purshia tridentata, Artemisia tridentata, Ericameria spp., and Chrysothamnus spp. may be co-dominant to sub-dominant. A. arbuscula stands tend to grow on flats or gradual slopes and tolerate heavier clay soils ("pimpled plains" clay accretion mounds), or otherwise more impervious (shallow, or very rocky) soil than the various subspecies of A. tridentata. Stands are susceptible to type conversion. Many stands are in transition between Artemisia arbuscula and non-native annual grasses (Bromus tectorum, Ventenata dubia, and Elymus caput-medusae) or are sites of rapid and recent colonization by Juniperus occidentalis. Artemisia arbuscula ssp. arbuscula dominates. Artemisia nova is absent.

This Alliance was mapped at the Association level and not at the Alliance level. The Association descriptions follow.

Artemisia arbuscula / Poa secunda Association (22211)

Low sagebrush / Pine bluegrass Association



The central portion of the aerial view shows an average cover of approximately 12% *Artemisia arbuscula* over a sparse herbaceous layer of *Poa secunda*.



The ground view shows a low cover of *A. arbuscula* increasing towards the juniper. The green herbaceous vegetation is dominated by *P. secunda*.

Artemisia arbuscula / Poa secunda Association (22211)

DESCRIPTION: Artemisia arbuscula is dominant and evenly distributed in the shrub layer and is usually greater than 10% absolute cover although it may be as low as 3% absolute cover. Herb layer is sparse to moderately dense and is usually dominated by native grasses such as *Poa secunda* and *Pseudoroegneria spicata* although non-native annual grasses can exceed cover of natives. Other herbs may include *Blepharipappus scaber*, *Epilobium brachycarpum*, and *Antennaria dimorpha*. Typically found on flats or gentle slopes (0-5 degrees) with variable cover (0 to greater than 35%) of surficial rock (cobble, stone, boulder, and/or bedrock). Although not common, stands at slightly higher elevations can have a component of *Festuca idahoensis* or may locally dominate the herbaceous cover. Settings with *F. idahoensis* may also occur in cold air basins at slightly lower elevations.

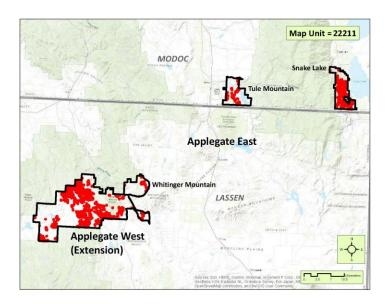
This Association is mapped where visible disturbance (especially intensive grazing and clearing) is minimal and the herbaceous layer appears not to be overwhelmed by non-native grasses. *A. arbuscula* in most stands appear most frequently to range from 7-16% cover, inconsistently distributed within the stand. Stands dominated by this species of sagebrush are only slightly less common than stands of *A. tridentata*.

PHOTOINTERPRETATION SIGNATURE: *Artemisia arbuscula* is generally a third to half the size of *A. tridentata* and occurs generally in lower cover. On medium resolution imagery (NAIP), stands where cover is greater than 5-7% it appear as darker gray fuzzy dots on a buffy tan to grayish brown substrate. In stands where herbaceous cover is higher, the substrate appears tawnier with a more straw-like colored hue.

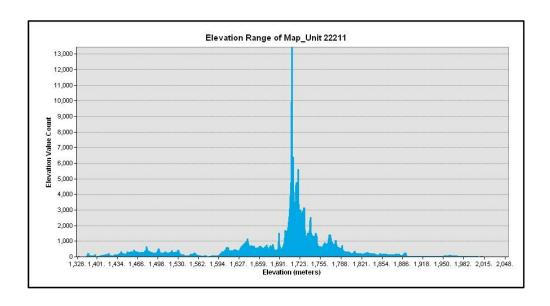
TYPES WITH SIMILAR PHOTOINTERPRETATION SIGNATURES:

Artemisia arbuscula / Bromus spp. – Elymus caput-medusae Association
(22213): This type is mapped where disturbance is evident. Where disturbance
has occurred more recently, the herbaceous layer appears similar in cover to
less altered sites. In older disturbance settings, annual grasses give off the
characteristic straw color indicative to a denser herbaceous cover. This
association is difficult to separate out, therefore it is sparingly mapped where
disturbance patterns appear severe.

Artemisia arbuscula / Poa secunda Association (22211)



DISTRIBUTION: This Association is mapped throughout all the subunits. It is found extensively in lower elevations by Silva Flat Reservoir, in similar settings west of the West Valley Reservoir, and low lying flats around Snake Lake.



Artemisia arbuscula / Bromus spp. – Elymus caput-medusae Association (22213) Low sagebrush / Brome – Medusa head Association



The central portion of the aerial view depicts a stand dominated by *Artemisia arbuscula* with a variable cover across the stand. The stand is locally dominated by dense patches of *Bromus tectorum*.



The ground view depicts widely scattered A. arbuscula over dense B. tectorum.

Artemisia arbuscula / Bromus spp. – Elymus caput-medusae Association (22213)

DESCRIPTION: *A. arbuscula* is dominant in the shrub layer although it may have a low as 5% absolute cover. Stands are in a degraded state from clearing, grazing, fire, or other disturbances (although the mode of disturbance may not be obvious). The herbaceous layer typically has higher cover than more pristine stands of the Alliance and is dominated by non-native annual grasses such as *Bromus tectorum* and *Elymus caput-medusae*. Native herbaceous cover is usually insignificant.

Stands are mapped infrequently in highly disturbed settings, usually from intensive grazing, where *A. arbuscula* falls below 5% cover.

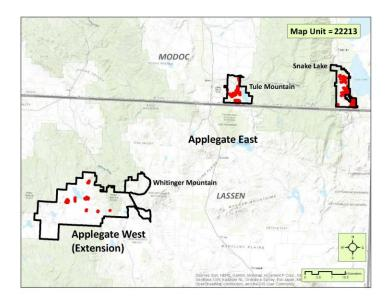
PHOTOINTERPRETATION SIGNATURE: *Artemisia arbuscula* is generally a third to half the size of *A. tridentata* and occurs generally in lower cover. On medium resolution imagery (NAIP), stands where cover is greater than 5-7% it appear as darker gray fuzzy dots on a buffy tan to grayish brown substrate. In stands where herbaceous cover is higher, the substrate appears tawnier with a more straw-like colored hue.

Artemisia arbuscula is more difficult to discern in this Association generally because of the denser and taller herbaceous cover. Photo interpretation signature characteristics indicate a generally less cobble strewn presence and the higher herbaceous cover tends to smooth out the texture across the stand. Cobble patches occur less frequently in this Association.

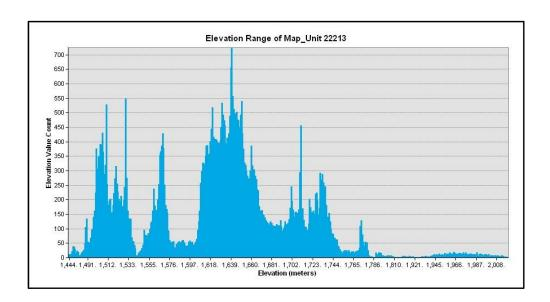
TYPES WITH SIMILAR PHOTOINTERPRETATION SIGNATURES:

- Artemisia arbuscula / Poa secunda Association (22211): Stands defined to this type generally have a lower herbaceous cover and visible disturbance is minimal. Shrub cover is generally higher in this association.
- Bromus tectorum Association (22121): In settings where A. arbuscula is below 5%, it is extremely difficult to separate out nonnative grasslands from very sparse stands of A. arbuscula.
- Elymus caput-medusae Provisional Association (22122): In settings where *A. arbuscula* is below 5%, it is extremely difficult to separate out nonnative grasslands from very sparse stands of *A. arbuscula*.

Artemisia arbuscula / Bromus spp. – Elymus caput-medusae Association (22213)



DISTRIBUTION: This Association is mapped in the area around Silva Flat, on gentle slopes west of West Valley Reservoir, and throughout the Snake Lake subunit.



Artemisia arbuscula – Eriogonum (microthecum, sphaerocephalum) Association (22214)

Low sagebrush / Slender buckwheat Association



The aerial view shows the fine stippling of small stature *Artemisia arbuscula* with sparse

Eriogonum spp. Substrate soil is somewhat more orange than other Associations within this Alliance.



The ground view is composed primarily of *A. arbuscula* with *Eriogonum* spp. (light yellow flowers) scattered in the stand.

Artemisia arbuscula – Eriogonum (microthecum, sphaerocephalum) Association (22214)

DESCRIPTION: Artemisia arbuscula is the dominant shrub and one or more *Eriogonum* spp. subshrubs is characteristically present. Soils are very shallow with insignificant organic content, and the substrate is often derived from ash flows or pumice and may often be less weathered than other local sub-shrub vegetation. Herb layer is very sparse but typically high in native forb diversity including *Phlox hoodii*, *Balsamorhiza hookeri*, *Phoenicaulis cheiranthoides*, *Lomatium* spp., and annual *Eriogonum* spp.

This Association is mapped in fairly sparse settings where shrub cover averages approximately 11-12%. The substrate yields a distinct rust tint, and emergent tree cover is extremely low to non-existent. Herbaceous cover is also quite low. Note that several examples of this type containing a high component of *Ericameria nauseosa* are mapped in the study area. These phases are currently being placed into this Association per the floristic classification analysis.

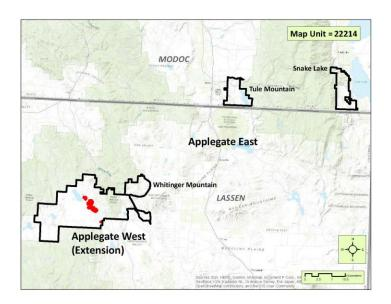
PHOTOINTERPRETATION SIGNATURE: *Artemisia arbuscula* is generally a third to half the size of *A. tridentata* and occurs generally in lower cover. On medium resolution imagery (NAIP), stands where cover is greater than 5-7% it appear as darker gray fuzzy dots on a buffy tan to grayish brown substrate. In stands where herbaceous cover is higher, the substrate appears tawnier with a more straw-like colored hue.

Artemisia arbuscula in this setting is sparse; this Association is mapped using the distinctive gravelly rust-colored volcanic substrate.

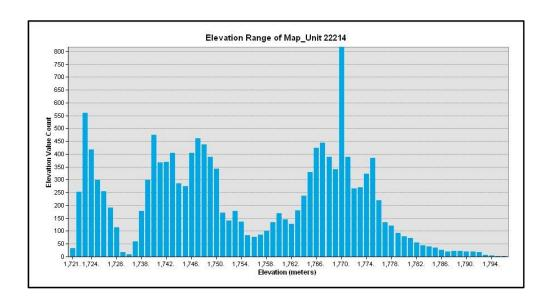
TYPES WITH SIMILAR PHOTOINTERPRETATION SIGNATURES:

- Artemisia arbuscula / Poa secunda Association (22211): This Association differs
 primarily in substrate signature. The harsh clay substrate characteristic of this
 type yield a tawny to grayish brown color compared with the volcanic rust tinge
 unique to the A. arbuscula Eriogonum spp. Association.
- Eriogonum sphaerocephalum / Poa secunda Association (22231): Occurring on similar substrate with the only difference being the dominance of Eriogonum instead of A. arbuscula make distinguishing these two types extremely difficult.

Artemisia arbuscula – Eriogonum (microthecum, sphaerocephalum) Association (22214)

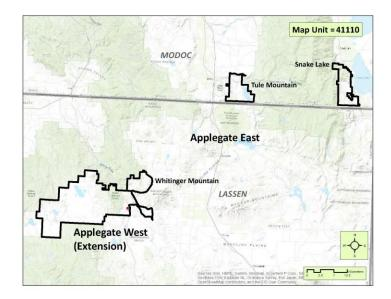


DISTRIBUTION: This Association is mapped only in the Applegate Extension, as small to medium sized stands near Long Flat and Clay Flat Reservoirs.



Artemisia cana Alliance (41110)

Silver sagebrush wet shrubland Alliance



DESCRIPTION: *Artemisia cana* is dominant in the shrub canopy. *Chrysothamnus* species may co-dominate.

This type is usually mapped to the Association level and typically is not mapped at the more generalized level across the study area.

DISTRIBUTION: Only one polygon is mapped on a small island in Said Valley Reservoir.

Due to small aerial extent no Elevation Range Chart is provided

Artemisia cana (ssp. bolanderi, ssp. viscidula) / Poa secunda Association (41111) Silver sagebrush / Pine bluegrass Association



The aerial view depicts *Artemisia cana* with fairly consistent cover across the stand, with an understory of *Eleocharis* spp.



The ground view shows openings in the *Artemisia cana* shrub cover dominated by early growth *Eleocharis* spp. (bright green) in a vernally flooded setting.

Artemisia cana (ssp. bolanderi, ssp. viscidula) / Poa secunda Association (41111)

DESCRIPTION: Artemisia cana (ssp. bolanderi) is strongly dominant in the shrub layer. Chrysothamnus species may co-dominate in disturbed versions of this type. Herb layer may include vernal pool indicators such as *Psilocarphus brevissimus* and *Navarretia* spp. or more generally moist herbs such as *Hordeum brachyantherum*, *Muhlenbergia richardsonis*, and *Juncus* spp. Stands of this type occur on mesic sites including basin bottoms, stream terraces, swales, and flats.

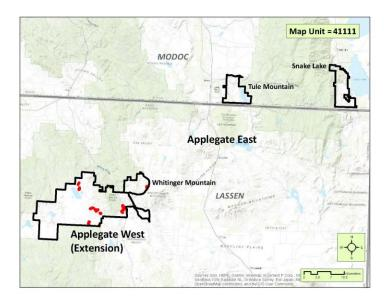
This type is mapped often with the aid of reconnaissance and other ground defined data, in mesic settings that do not occur on meadow edges, but are more likely found in vernally wet settings. The best examples are where *A. cana* occurs in extensive, larger than average stands. These larger stands tend to yield plants that occur across the landscape and are evenly well-spaced from one another.

PHOTOINTERPRETATION SIGNATURE: Artemisia cana stands give off a gray signature that rarely has any hint of bluish tinges common to upland species of Artemisia. Meadow substrate is wet but not to the point where there is any green herbaceous signature. This results in a gray shrub signature occurring over a tan to tangray substrate. The indicator here is that this signature occurs in a wetland meadow setting in areas where water does not appear to flow laterally but instead evaporates vernally. However, even by evaluating all these photointerpretation models and signature characteristics, the reliability of mapping this association can at times can be challenging.

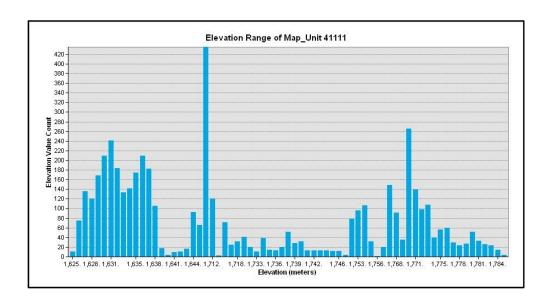
TYPES WITH SIMILAR PHOTOINTERPRETATION SIGNATURES:

Artemisia tridentata Association (22313): Stands dominated by this species of
Artemisia can occur in moist meadow environments. Herbaceous understory in
these settings is generally bright green, and in viewing slope characteristics and
drainage patterns one can ascertain that there is lateral water movement in this
kind of topography.

Artemisia cana (ssp. bolanderi, ssp. viscidula) / Poa secunda Association (41111)



DISTRIBUTION: Several stands of this Association are mapped in the Applegate Extension, including Long Flat, northeast of Silva Flat Reservoir, north and east along Said Valley Reservoir; and Spooner Trough Canyon in the Whitinger Mountain subunit.



Artemisia tridentata Alliance (22310)

Big sagebrush Alliance



The aerial view shows scattered *Artemisia tridentata* and *Grayia spinosa* on an east facing steep rocky slope.



This photo shows *Artemisia tridentata* and *Grayia spinosa* mixing on a rocky slope, with a grassy matrix.

Artemisia tridentata Alliance (22310)

DESCRIPTION: Artemisia tridentata is dominant to co-dominant in the shrub layer (if A. tridentata ssp. vaseyana is present see Associations in the Artemisia tridentata ssp. vaseyana Alliance). Purshia tridentata may be present as a co-dominant, but if it is greater than 50% relative cover, it is considered as the Purshia tridentata — Artemisia tridentata Alliance. Ephedra viridis, Ericameria nauseosa, and/or Chrysothamnus viscidiflorus may be present to co-dominant.

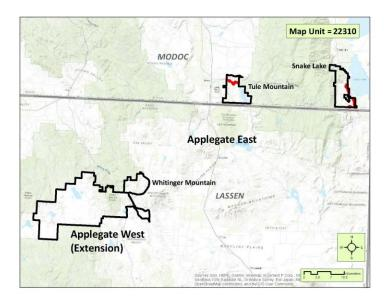
This type is usually mapped to the Association level and typically is not mapped at the more generalized level across the study area.

PHOTOINTERPRETATION SIGNATURE: Artemisia tridentata is found with a wide range of photointerpretation characteristics. Stands can average up to 5-6 feet in height, and their cover density can range from less than 5% to over 30%. Shrub canopy height is highly variable depending on soil depth, stand age, and water availability. Generally, stands appear silver-gray to blue-green depending on leaf vigor. Stand edges can be gradational or definitive and can at times have a high cover of regenerating juniper.

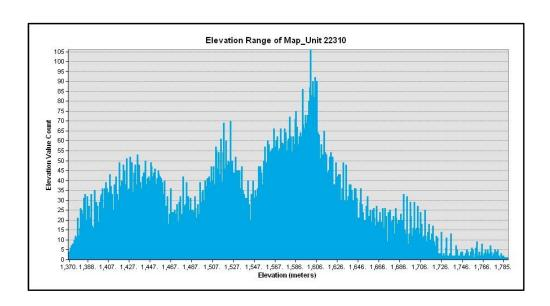
TYPES WITH SIMILAR PHOTOINTERPRETATION SIGNATURES:

Purshia tridentata – Artemisia tridentata Association (22331): When mixing with
 A. tridentata, this type must be reviewed at a very fine scale to see the subtle
 color differences between the two shrubs and to ascertain relative cover.

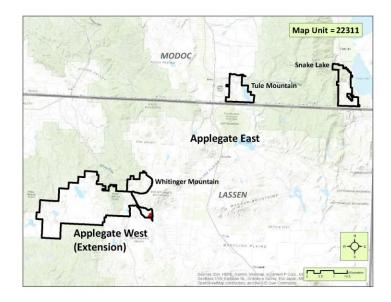
Artemisia tridentata Alliance (22310)



DISTRIBUTION: Stands were mapped to the Alliance level on south facing bluffs along the South Fork of the Pit River, and on the steep slopes facing Lower Alkali Lake.

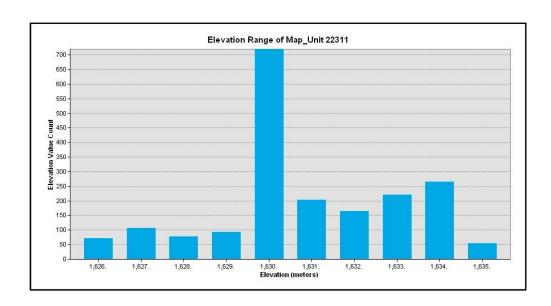


Artemisia tridentata / Distichlis spicata Provisional Association (22311) Big sagebrush / Salt grass Association



DESCRIPTION: Artemisia tridentata is dominant to co-dominant with alkali- or salt-tolerant species such as *Distichlis spicata* and *Iva axillaris*. Stands are restricted to valleys or Pleistocene lakebeds with somewhat alkaline soils.

DISTRIBUTION: Stands of this Association were infrequently mapped in the study area. Environmental correlates and/or photointerpretation signature attributes cannot reliably be established for this project due to a very limited presence of this type at sizes above MMU in the study area. Only one polygon was mapped on the northern portion of Dry Valley.



Artemisia tridentata Association (22313)

Big sagebrush Association



The aerial view shows a stand of *Artemisia tridentata* in varying cover. *Juniperus occidentalis* dominates the lower left portion of the image, also with *A. tridentata* in the understory.



The photo shows an open cobbly understory with variable amounts of *A. tridentata*, with a sparse young juniper overstory.

Artemisia tridentata Association (22313)

DESCRIPTION: Artemisia tridentata is strongly dominant to co-dominant with Chrysothamnus viscidiflorus or Purshia tridentata (if P. tridentata is greater than 50% relative cover then the stand is considered as the Purshia tridentata – Artemisia tridentata Alliance). The herb layer is sparse to moderately dense with high relative cover of native herbs. Stands are on lower slopes to bottom topographic positions with heavy soils. Many have significant regeneration of Juniperus occidentalis. If A. tridentata is co-dominating with Chrysothamnus viscidiflorus or Ericameria nauseosa then the herb layer has high relative nativity and signs of disturbance are minimal.

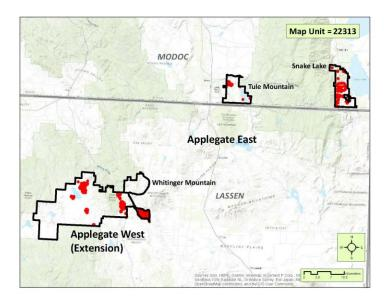
Stands are mapped primarily using models of elevation (generally below 5500 feet), and associated vegetation. This particular Association is mapped in a wide variety of settings from meadow edges to steep sideslopes in cover averaging slightly under 20%. Associated conifers are generally limited to *Juniperus occidentalis*, whereas higher elevation conifers such as *Pinus jeffreyi* will usually have an understory of *A. tridentata* ssp. *vaseyana*.

PHOTOINTERPRETATION SIGNATURE: Artemisia tridentata is found with a wide range of photointerpretation characteristics. Stands can average up to 5-6 feet in height, and their cover density can range from less than 5% to over 30%. Shrub canopy height is highly variable depending on soil depth, stand age, and water availability. Generally, stands appear silver-gray to blue-green depending on leaf vigor. Stand edges can be gradational or definitive and can at times have a high cover of regenerating juniper.

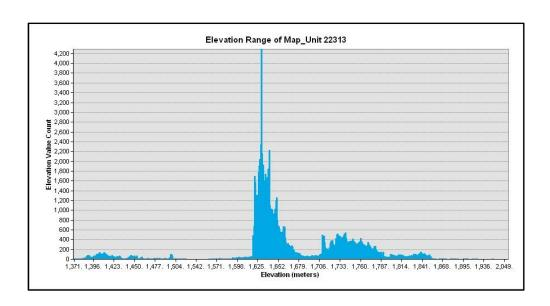
TYPES WITH SIMILAR PHOTOINTERPRETATION SIGNATURES:

- Artemisia tridentata ssp. vaseyana / Festuca idahoensis Association (22323):
 Both associations are separated based on elevation and associated and/or
 adjacent vegetation. Overall, this type has an appearance of a smoother texture
 due possibly to mature stands having a slightly more consistent canopy height,
 however, this signature characteristic is anecdotal and should not be used solely
 in separating out high elevation stands dominated by A. tridentata ssp. vaseyana.
- Artemisia tridentata (Ericameria nauseosa) / Bromus tectorum Association (22317): Stands are mapped in this Association where disturbance (mainly intensive grazing or clearing) is noted. Individual *E. nauseosa* plants can trend medium green, silver-white, or dark gray, depending primarily on leaf vigor. Crowns of *E. nauseosa* tend to have a distinct edge and are slightly more rounded, which can be detected especially where the plants contrast noticeably with the substrate.

Artemisia tridentata Association (22313)



DISTRIBUTION: In the Applegate Extension, this Association is mapped the at northern edge of Grasshopper Valley and adjacent Said Valley and Dry Valley, on Summers Hill, and around Juniper Lake. It is also mapped on a few sites in the Likely Tablelands and at West Valley Reservoir, and throughout the Snake Lake subunit.



Artemisia tridentata – (Ericameria nauseosa) / Bromus tectorum Association (22317)

Big sagebrush – (Rabbitbrush) / Cheatgrass Association



The aerial view shows a patchy stand of *Artemisia tridentata* with *Ericameria nauseosa* co-dominating the stand. Note the lower shrub cover west of the road.



The ground view depicts *Artemisia tridentata* in the foreground with young *Ericameria* on the other side of the fence.

Artemisia tridentata – (Ericameria nauseosa) / Bromus tectorum Association (22317)

DESCRIPTION: Artemisia tridentata is dominant to co-dominant with or without *Ericameria nauseosa* and/or *Chrysothamnus viscidiflorus*. Shrub cover averages around 10% cover but may be as low as 2% and herb cover is typically greater than 10% absolute cover, with very low relative cover of native herbs. Signs of disturbance such as fire, grazing, and roads/trails are present and typically severe. Herb layer is characterized by high non-native grass cover and very low nativity in general.

This Association is mapped conservatively where a minimum amount of an *E. nauseosa* component is visible in the shrub layer in settings which indicate obvious disturbance.

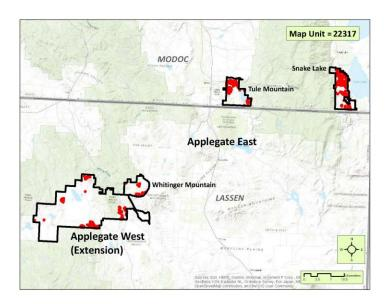
PHOTOINTERPRETATION SIGNATURE: Artemisia tridentata is found with a wide range of photointerpretation characteristics. Stands can average up to 5-6 feet in height, and their cover density can range from less than 5% to over 30%. Shrub canopy height is highly variable depending on soil depth, stand age, and water availability. Generally, stands appear silver-gray to blue-green depending on leaf vigor. Stand edges can be gradational or definitive and can at times have a high cover of regenerating juniper.

Ericameria nauseosa has a wide variability of signature characteristics, especially color, which is generally determined based on stress variables which affect leaf vigor. Shrubs can be silver, silver-gray, medium to dark gray, or medium green. Individual shrubs can at times yield a distinct shadow if it is contrasted against a light-colored substrate.

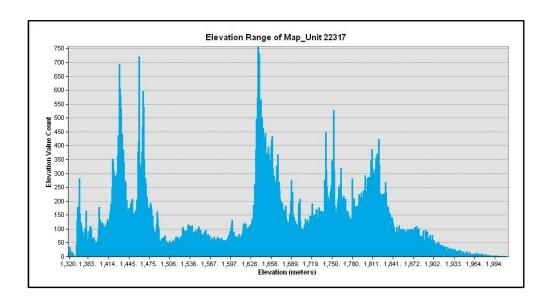
TYPES WITH SIMILAR PHOTOINTERPRETATION SIGNATURES:

• Chrysothamnus viscidiflorus Association (24111): This Association occurs in similar disturbance-related settings but is much less common. Plants for the most part have a distinct green to dark green color.

Artemisia tridentata – (Ericameria nauseosa) / Bromus tectorum Association (22317)



DISTRIBUTION: This Association is mapped in the Said Valley and the vicinity of Acre-Foot Reservoir, on the Likely Tablelands, on the slopes around West Valley Reservoir, throughout the Snake Lake subunit, and on several sites in the Whitinger Mountain subunit.

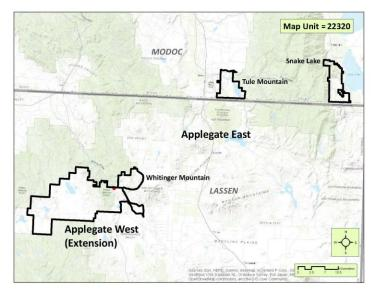


Artemisia tridentata ssp. vaseyana Alliance (22320)

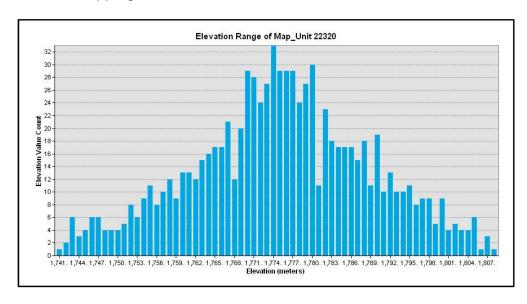
Mountain big sagebrush Alliance

DESCRIPTION: Artemisia tridentata ssp. vaseyana and/or Symphoricarpos rotundifolius dominate in the shrub layer. Found at higher elevations on slopes and ridges, often associated with Cercocarpus ledifolius, Abies concolor, and the winter-deciduous shrubs Holodiscus discolor, Prunus virginiana, P. emarginata, and shrubby Populus tremuloides. Purshia tridentata, Tetradymia canescens, Salvia dorrii, Chamaebatiaria millefolium, and/or Chrysothamnus viscidiflorus may co-dominate.

This type is usually mapped to the Association level and typically is not mapped at the more generalized level across the study area.

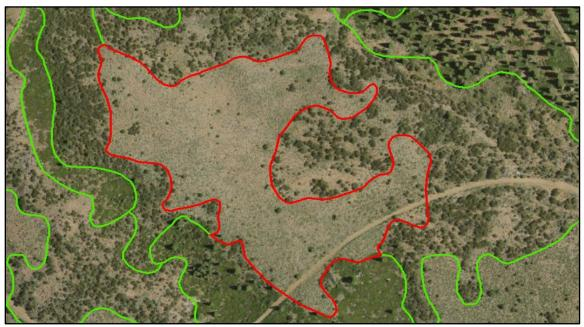


DISTRIBUTION: Only one polygon was mapped at the Alliance level, north of Wing Reservoir in the Applegate Extension.



Artemisia tridentata ssp. vaseyana – Symphoricarpos oreophilus / Bromus carinatus Association (22321)

Mountain big sagebrush - Mountain snowberry / California bromegrass Association



The aerial view shows a dense stand of *Artemisia tridentata* ssp. *vaseyana* with adjacent high elevation shrubs such as *Cercocarpus* and *Arctostaphylos*, and *Abies concolor* in the northeast corner of the image.



The photo depicts an indicator species (*Wyethia mollis* – yellow flowers) common to this Association with *Artemisia tridentata* ssp. *vaseyana* dominating. Note white fir in an adjacent stand in the background.

Artemisia tridentata ssp. vaseyana – Symphoricarpos oreophilus / Bromus carinatus Association (22321)

DESCRIPTION: Artemisia tridentata ssp. vaseyana dominates or co-dominates with mesic shrubs such as *Symphoricarpos rotundifolius* (a synonym for the Jepson manual's *S. oreophilus*), *Ribes velutinum*, and/or *Prunus virginiana*. Bromus carinatus and other mesic herbs are found in the understory.

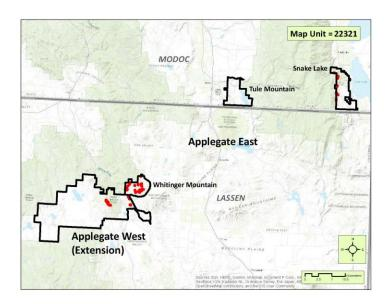
The Association is mapped based in part on substrate and signature color.

PHOTOINTERPRETATION SIGNATURE: This Association is less frequently mapped than the adjacent lower elevation type where just *A. tridentata* ssp. *vaseyana* is characteristic in the vegetation. It is mapped where a significant portion of the stand shares a consistently greener component to the shrubs, which generally indicate the presence of *S. oreophilus*. Overall, this type is mapped at slightly higher elevations on a somewhat rockier substrate.

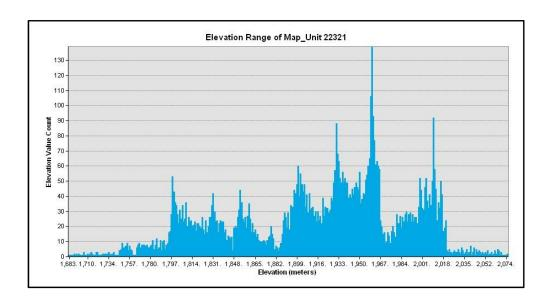
TYPES WITH SIMILAR PHOTOINTERPRETATION SIGNATURES:

Artemisia tridentata ssp. vaseyana / Festuca idahoensis Association (22323):
 This association lacks the green component to the shrub color. It tends to concentrate further away from rockier talus settings where other mesic shrubs such as S. oreophilus may share dominance in the vegetation cover.
 Differentiating these two associations however, is extremely difficult.

Artemisia tridentata ssp. vaseyana – Symphoricarpos oreophilus / Bromus carinatus Association (22321)

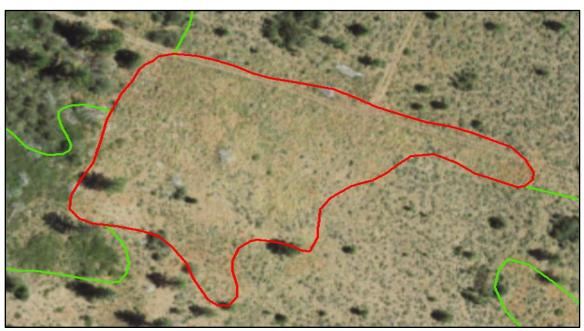


DISTRIBUTION: This Association is mapped at a number of sites in the Whitinger Mountain subunit; on sites north of Box Spring and on the north slopes of South Knob in the Applegate Extension; and at a few sites in the western edge of the Snake Lake subunit.



Symphoricarpos oreophilus Association (22322)

Mountain snowberry Association



The aerial view shows *Wyethia mollis* along a ridgeline in a post-fire setting. *W. mollis* is a common indicator to this Association.



Wyethia mollis dominates the herbaceous cover with Pinus jeffreyi in the background in this ground view.

Symphoricarpos oreophilus Association (22322)

DESCRIPTION: Symphoricarpos rotundifolius (a synonym for the Jepson manual's *S. oreophilus*) co-dominates in the shrub layer with *Chrysothamnus viscidiflorus*, but without *Artemisia tridentata* ssp. *vaseyana*. Stands with high cover of *Wyethia mollis* and low shrub cover are included in this type. This type is indicative of disturbance (fire, grazing, clearing) and is related to successional stands formerly dominated or codominated by *Artemisia tridentata* ssp. *vaseyana*.

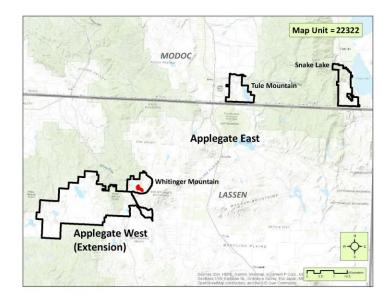
This Association is mapped primarily on upper slopes and ridges in post-disturbance settings where *W. mollis* strongly dominates or shares dominance with *C. viscidiflorus*. In the study area *W. mollis* is the dominant species in this Association.

PHOTOINTERPRETATION SIGNATURE: Where *W. mollis* dominates the stand, it has a medium green color and a stipple-like texture. Cover densities vary across the stand considerably. In the Fredonyer Peak examples where both *W. mollis* and *C. viscidiflorus* share dominance, signature color is more variable but still trend a medium to dark green.

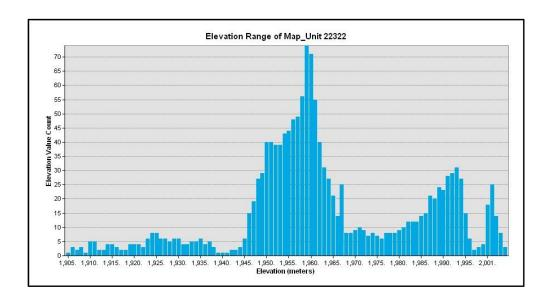
TYPES WITH SIMILAR PHOTOINTERPRETATION SIGNATURES:

Artemisia tridentata ssp. vaseyana – Symphoricarpos oreophilus / Bromus carinatus Association (22321): In this Association there is a significant component of Artemisia. This yields a blue-gray component to the signature color not found in the Association with W. mollis.

Symphoricarpos oreophilus Association (22322)



DISTRIBUTION: This Association is mapped infrequently, only on upper slopes and ridges in post-disturbance settings in the Whitinger Mountain subunit.



Artemisia tridentata ssp. vaseyana / Festuca idahoensis Association (22323) Mountain big sagebrush / Idaho fescue Association



The aerial view to the right shows a dense cover of *Artemisia tridentata* ssp. *vaseyana. Juniperus occidentalis* increases in cover in the left portion of the image. There is a small patch of *Arctostaphylos patula* at the bottom right.



The ground view shows a dense cover of *A. tridentata* ssp. *vaseyana* with a characteristically even height across the stand

Artemisia tridentata ssp. vaseyana / Festuca idahoensis Association (22323)

DESCRIPTION: Artemisia tridentata ssp. vaseyana is strongly dominant to co-dominant in the shrub layer with *Purshia tridentata*, *Tetradymia canescens*, and/or *Chrysothamnus viscidiflorus*. Emergent *Pinus jeffreyi* and *Juniperus occidentalis* are often present although at low cover. *Festuca idahoensis* is dominant to co-dominant in the herb layer with *Poa secunda, Achnatherum thurberianum, Pseudoroegneria spicata* and/or *Achillea millefolium*.

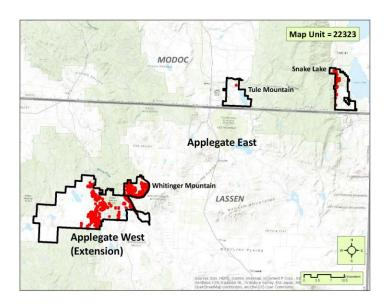
This is the most frequently mapped Association of *A. tridentata* ssp. *vaseyana* in the study area. Most stands are mapped in elevations over 5500 feet. Stands are generally mapped in cover from 15 to 30%, which is higher on average than the lower elevation sagebrush types.

PHOTOINTERPRETATION SIGNATURE: *Artemisia tridentata* ssp. *vaseyana* yields a signature that has a slightly healthier leaf vigor than lower elevation, drier *A. tridentata* subspecies. This often results in a stronger, more vibrant blue-green signature. Canopy cover is high for a shrub type and mature stands tend to have a fairly even height across the stand.

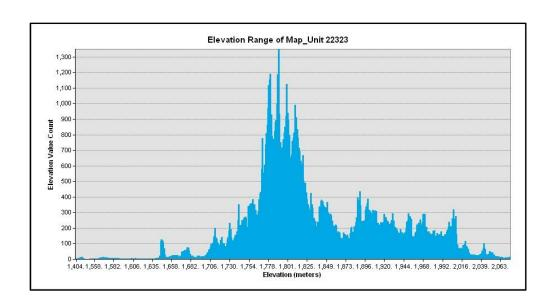
TYPES WITH SIMILAR PHOTOINTERPRETATION SIGNATURES:

• Artemisia tridentata Association (22313): This is a lower elevation Association, which is extremely difficult to separate out. Modeling based on elevation is the most important criteria in differentiating the two Associations. Associated vegetation in adjacent communities, including conifer identification, is an important secondary modeling approach. In general, conifers other than the exclusive dominance of western juniper would tend to point to the A tridentata ssp. vaseyana Association. These often include Abies concolor and/or Pinus jeffreyi. The presence of any number of montane chaparral species would also indicate an elevation which supports A. tridentata ssp. vaseyana.

Artemisia tridentata ssp. vaseyana / Festuca idahoensis Association (22323)

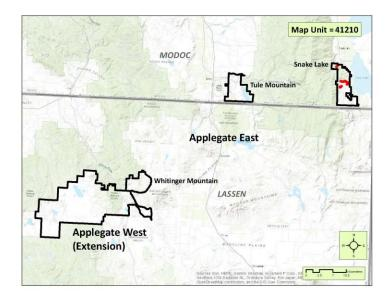


DISTRIBUTION: Stands of this Association for the most part are limited to the higher elevation eastern half of the Applegate Extension. It is also mapped throughout the Whitinger Mountain subunit, and in the western edge of the Snake Lake subunit, in the Warner Mountains. One site is mapped along the South Fork of the Pit River.



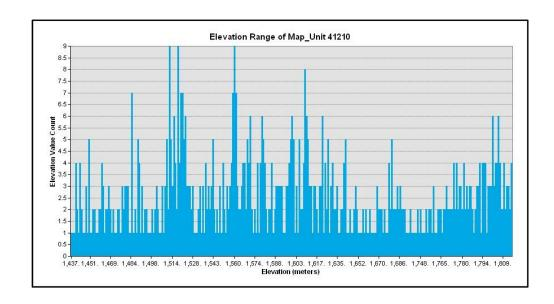
Betula occidentalis Alliance (41210)

Water birch thicket Alliance



DESCRIPTION: Betula occidentalis is dominant in the shrub layer with Salix lasiolepis and Rosa woodsii.

DISTRIBUTION: Stands of this Alliance were infrequently mapped in the study area. It is mapped only in the Snake Lake subunit, including along Emerson Creek and South Barber Creek. Due to a very limited presence at sizes above MMU in the study area, environmental correlates and/or photointerpretation signature attributes cannot reliably be established for this project.

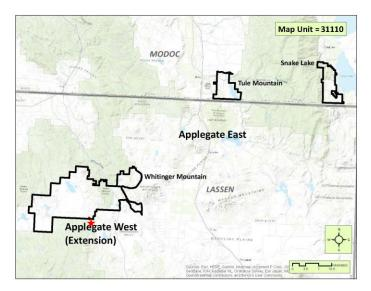


Ceanothus velutinus Alliance (31110)

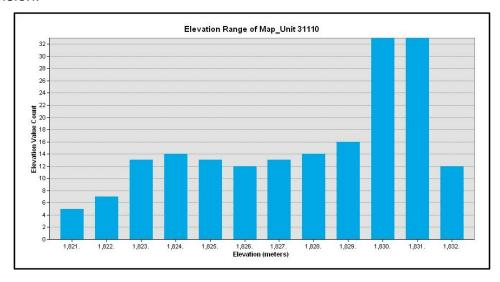
Tobacco brush or Snow bush chaparral Alliance

DESCRIPTION: Ceanothus velutinus is dominant to co-dominant in the shrub layer with Prunus emarginata, Symphoricarpos rotundifolius, and Artemisia tridentata. If C. velutinus is co-dominating with Arctostaphylos patula then the stand is considered as the Arctostaphylos patula — Ceanothus velutinus Association of the Arctostaphylos patula — Arctostaphylos nevadensis Alliance. Typically found on moderately steep (greater than 10 degrees), north-facing slopes. Emergent Abies concolor may be present. Herb layer may include Bromus carinatus, Wyethia angustifolia, and/or Crepis acuminata. Evidence of fire is common (locally after fires, C. velutinus germinates from seed bank within burned stands of conifers or Cercocarpus).

This type is usually mapped to the Association level and typically is not mapped at the more generalized level across the study area.



DISTRIBUTION: One polygon was mapped west of Willow Springs, in the Applegate Extension.



Ceanothus velutinus Association (31111)

Tobacco brush Association



The aerial view depicts Ceanothus velutinus with variable cover in a post-fire setting.



Ceanothus velutinus in bloom dominates the shrub cover in this post-fire setting with emergent juniper and Jeffrey pine snags.

Ceanothus velutinus Association (31111)

DESCRIPTION: Ceanothus velutinus is strongly dominant in the shrub layer. Prunus emarginata and Artemisia tridentata (ssp. vaseyana) might be present as subdominants.

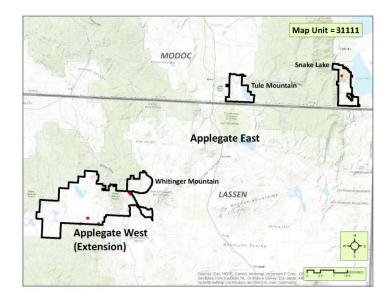
Mapped in higher elevations where *C. velutinus* dominates the shrub layer. Stands are generally dense in cover except in post-fire settings.

PHOTOINTERPRETATION SIGNATURE: Pure stands of *Ceanothus velutinus* are for the most part indistinguishable from *Arctostaphylos patula*, both species have a characteristically smooth even-color medium green across the stand.

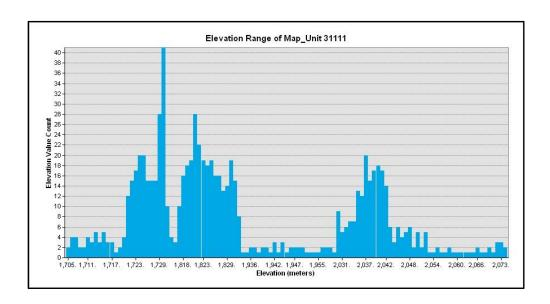
TYPES WITH SIMILAR PHOTOINTERPRETATION SIGNATURES:

• Arctostaphylos patula – Ceanothus velutinus Association (31132): Stands mapped to this Association are strongly dominated by or mixing with Arctostaphylos patula, and are difficult to distinguish from strongly dominated C. velutinus. A. patula generally is mapped in higher elevations.

Ceanothus velutinus Association (31111)



DISTRIBUTION: In the study area, *Ceanothus velutinus* Association is infrequently mapped, with a few sites scattered in the southern Applegate Extension, and one site in the Snake Lake subunit.



Ceanothus velutinus – Prunus emarginata – Artemisia tridentata Association (31112)

Tobacco brush – Bitter cherry – Big sagebrush Association



The aerial view shows a dense shrub cover of *Artemisia tridentata* ssp. *vaseyana* co-dominating the stand with *Ceanothus velutinus*.



In this ground photo, *C. velutinus* (sprawling, medium bright green colored shrub) co-dominates with the blue-gray sagebrush.

Ceanothus velutinus – Prunus emarginata – Artemisia tridentata Association (31112)

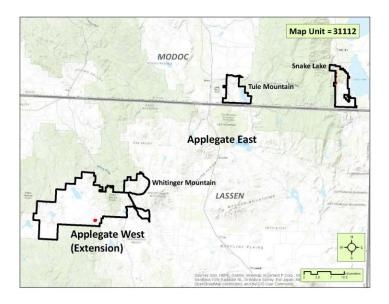
DESCRIPTION: Ceanothus velutinus co-dominates with *Prunus emarginata* and/or *Artemisia tridentata* ssp. *vaseyana*. Other shrubs like *Symphoricarpos rotundifolius* are often present.

PHOTOINTERPRETATION SIGNATURE: The bright green *C. velutinus* signature contrasts significantly with that of the blue-gray *Artemisia*; they often co-dominate the landscape over large areas.

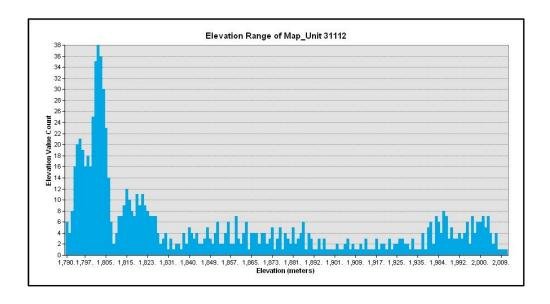
TYPES WITH SIMILAR PHOTOINTERPRETATION SIGNATURES:

• Prunus emarginata Association (31121): Artemisia tridentata ssp. vaseyana can be a component to this type also, but generally in much lower cover. P. emarginata photo signature is not as brightly colored as that of C. velutinus. This type is usually found in moister settings.

Ceanothus velutinus – Prunus emarginata – Artemisia tridentata Association (31112)



DISTRIBUTION: This Association is infrequently mapped, with three sites on the western edge of the Snake Lake subunit, and one site in the Applegate Extension near Long Reservoir.



Cercocarpus ledifolius Alliance (16210)

Curl-leaf mountain mahogany scrub Alliance



The aerial view shows a highly disturbed stand of *Cercocarpus ledifolius* that has undergone juniper removal.

No ground photo is available for this Alliance.

Cercocarpus ledifolius Alliance (16210)

DESCRIPTION: Tall shrubs or small trees of *Cercocarpus ledifolius* are dominant to codominant in the mid/shrub layer. Other shrubs may include *Artemisia tridentata* (various subspecies), *Symphoricarpos rotundifolius*, *Prunus virginiana*, *Ribes velutinum* and/or *Purshia tridentata*. *Juniperus occidentalis* and *Pinus ponderosa* may be emergent in the tree layer but do not have enough cover to map as the *Juniperus occidentalis* Alliance or the *Pinus ponderosa* / Shrub Understory Alliance.

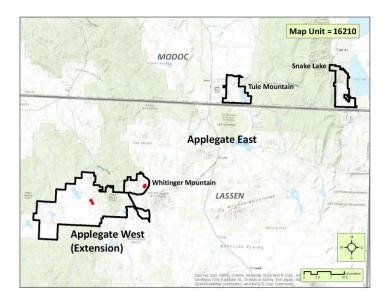
This type is usually mapped to the Association level and typically is not mapped at the more generalized level across the study area.

PHOTOINTERPRETATION SIGNATURE: Cercocarpus ledifolius has a narrowly defined easy to recognize signature which varies minimally despite settings or location. Crowns are tall for a shrub and irregularly shaped. Color ranges from dark green to dark green with a grayish tint. Cover densities tend to vary considerably across the stand creating numerous breaks where density changes.

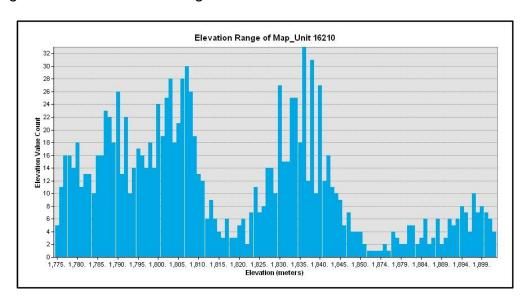
TYPES WITH SIMILAR PHOTOINTERPRETATION SIGNATURES:

None

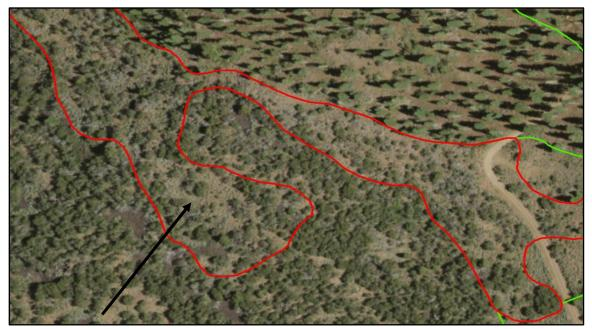
Cercocarpus ledifolius Alliance (16210)



DISTRIBUTION: Only four polygons were mapped to the Alliance level, within the Applegate Extension and Whitinger Mountain subunit.



Cercocarpus ledifolius – Artemisia tridentata ssp. vaseyana Association (16211) Curl-leaf mountain mahogany – Mountain big sagebrush Association



The aerial view shows an open stand of *Cercocarpus ledifolius* emergent to the lower growing *Artemisia tridentata* ssp. vaseyana. Adjacent to the north, white fir dominates. To the south and west, *Cercocarpus* dominates in higher cover without sagebrush.



This ground view depicts tree-form *Cercocarpus ledifolius* emergent to an *Artemisia tridentata* ssp. *vaseyana* shrub layer. Junipers are widely scattered in the stand.

Cercocarpus ledifolius – Artemisia tridentata ssp. vaseyana Association (16211)

DESCRIPTION: Cercocarpus ledifolius is co-dominant with Artemisia tridentata ssp. vaseyana in the shrub layer, and no other shrub species are present with comparable cover.

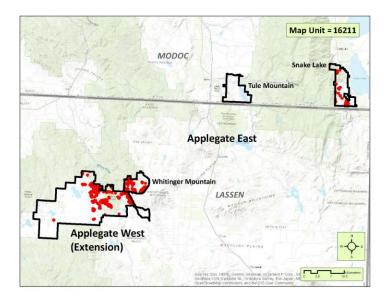
This Association is mapped on settings that are somewhat steeper and at times rockier than types mapped to the *Artemisia* Alliances. In this Association, stands of *Cercocarpus ledifolius* occur as a tall emergent shrub to *Artemisia tridentata* ssp. *vaseyana*.

PHOTOINTERPRETATION SIGNATURE: Cercocarpus ledifolius has a narrowly defined easy to recognize signature which varies minimally despite settings or location. Crowns are tall for a shrub and irregularly shaped. Color ranges from dark green to dark green with a grayish tint. Cover densities tend to vary considerably across the stand creating numerous breaks where density changes. Openings in the tall shrub canopy are dominated by Artemisia tridentata ssp. vaseyana. There is often a significant die-off component to the canopy which is the only significant factor altering its signature.

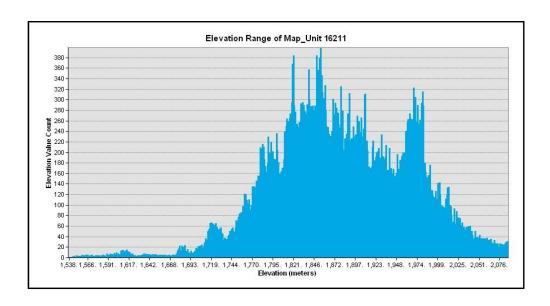
TYPES WITH SIMILAR PHOTOINTERPRETATION SIGNATURES:

Cercocarpus ledifolius Association (16212): In this Association, shrub cover is
extremely high and is strongly dominated by Cercocarpus. Stands tend to occur
on steeper topography in somewhat rockier settings. Closer to the actual rocky
outcroppings, mesic shrubs such as Prunus spp. and/or Symphoricarpos
rotundifolius are often identifiable in the stand.

Cercocarpus ledifolius – Artemisia tridentata ssp. vaseyana Association (16211)

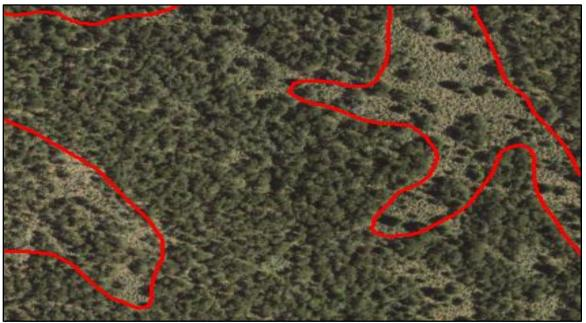


DISTRIBUTION: This Association is mapped in all subunits except in the Likely Tablelands. In the Applegate Extension, stands are primarily found in the eastern half on upper ridges of the South Knob and on similar settings west towards Silva Flat Reservoir. It is found throughout Whitinger Mountain subunit, and on various sites in the Snake Lake subunit.



Cercocarpus ledifolius Association (16212)

Curl-leaf mountain mahogany Association



The aerial view shows a dense cover of *Cercocarpus ledifolius*, with canopy openings co-dominated with *Artemisia tridentata* ssp. *vaseyana* in the adjacent polygons.



Dense *Cercocarpus ledifolius* is depicted here as a tall shrub with decadent branching; some *Symphoricarpos* is scattered in the understory.

Cercocarpus ledifolius Association (16212)

DESCRIPTION: Cercocarpus ledifolius is strongly dominant with low cover of other shrubs such as *Ribes velutinum*, *Symphoricarpos rotundifolius*, and/or *Prunus virginiana*. Artemisia tridentata is usually present at low cover. Typically found on rocky, north facing slopes and/or where *Cercocarpus ledifolius* is dense with a closed canopy.

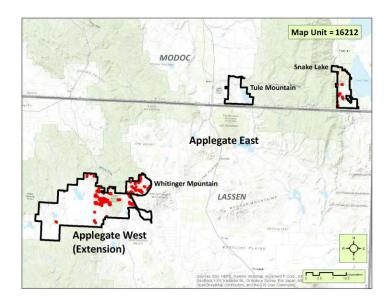
This Association is mapped where the tall shrub layer often is so dense that it can obscure the understory vegetation cover altogether. Mesic shrubs are visible inconsistently across the stand in areas that are in close proximity to rocky outcroppings and talus. This type is less frequently mapped than the more open Association described above, and occurs in more limited but similar locations in all study areas except the Likely Tablelands.

PHOTOINTERPRETATION SIGNATURE: Cercocarpus ledifolius has a narrowly defined easy to recognize signature which varies minimally despite settings or location. Crowns are tall for a shrub and irregularly shaped. Color ranges from dark green to dark green with a grayish tint. The tall shrub cover averages 40-55% cover, frequently obscuring the understory. Small patches of *Prunus* spp. adjacent to talus and rock outcroppings contrast fairly well from the drier *Cercocarpus* and are generally a brighter green color.

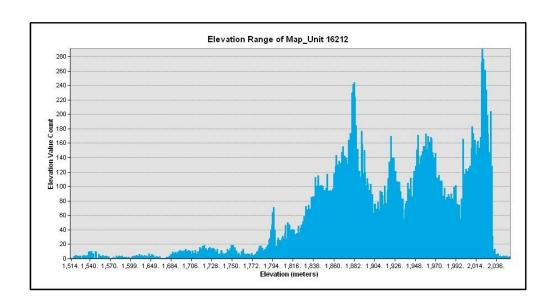
TYPES WITH SIMILAR PHOTOINTERPRETATION SIGNATURES:

 Cercocarpus ledifolius – Artemisia tridentata ssp. vaseyana Association (16211): In this Association shrub cover is more open. Cover densities tend to vary considerably across the stand creating numerous breaks where density changes. Openings in the tall shrub canopy are dominated by Artemisia tridentata ssp. vaseyana.

Cercocarpus ledifolius Association (16212)



DISTRIBUTION: This Association is mapped in all but the Tule Lake subunit. It is common in the Whitinger Mountain subunit and the eastern half of the Applegate Extension, and occupies several sites in the Snake Lake subunit.



Chrysothamnus viscidiflorus Alliance (24110) Yellow rabbitbrush shrubland Alliance

DESCRIPTION: Chrysothamnus viscidiflorus dominates in the shrub layer.

This Alliance was mapped at the Association level and not at the Alliance level. The Association descriptions follow.

Chrysothamnus viscidiflorus Association (24111)

Yellow rabbitbrush Association



The aerial view shows an inconsistent shrub cover of *Chrysothamnus viscidiflorus* over a dense herbaceous layer of native and non-native species in a post-fire setting.



Chrysothamnus viscidiflorus (in flower) dominates the shrub layer in a post-fire setting. The stand has numerous downed conifers.

Chrysothamnus viscidiflorus Association (24111)

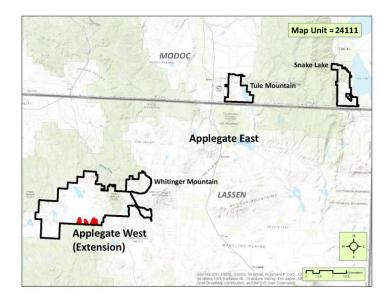
DESCRIPTION: Chrysothamnus viscidiflorus dominates in the shrub layer without significant cover of Artemisia tridentata or Purshia tridentata. Poa secunda is generally present in the herb layer. In disturbed sites, Bromus tectorum may dominate the herb layer.

PHOTOINTERPRETATION SIGNATURE: Chrysothamnus viscidiflorus yields a medium to dark green signature and distinctly contrasts where it shares dominance with *E. nauseosa.* Post-burn tree snags and downed trees can be visible in the stand.

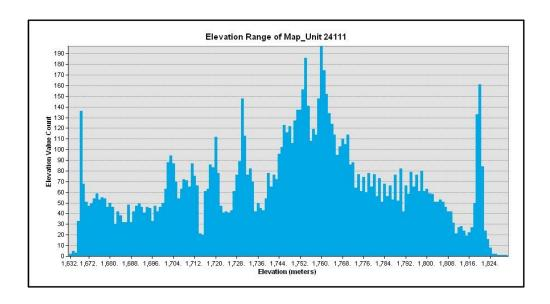
TYPES WITH SIMILAR PHOTOINTERPRETATION SIGNATURES:

Artemisia tridentata – (Ericameria nauseosa) / Bromus tectorum Association
(22317): This Association has little or no *C. viscidiflorus* and therefore lacks a
green color component to the vegetation. Stands defined to this Association
occur in similar post-disturbance settings, although not exclusively in post-burn
disturbances as stands characterized by *C. viscidiflorus*.

Chrysothamnus viscidiflorus Association (24111)



DISTRIBUTION: This Association is infrequently mapped based on field data. It is found almost exclusively in post-fire settings on or near the State Game Refuge near the Corral Valley and Acre Foot Reservoirs, where it occurs dominating the shrub layer or where it shares dominance with *Ericameria nauseosa*.



Cornus sericea – Rosa woodsii – Ribes spp. Alliance (43130)

Red osier dogwood – Interior rose – Currant thickets Alliance

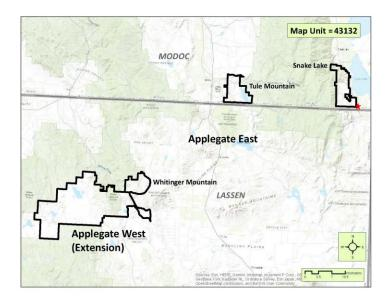
DESCRIPTION: Cornus sericea or Rosa woodsii is dominant or co-dominant in the shrub canopy.

This Alliance was mapped at the Association level and not at the Alliance level. The Association descriptions follow.

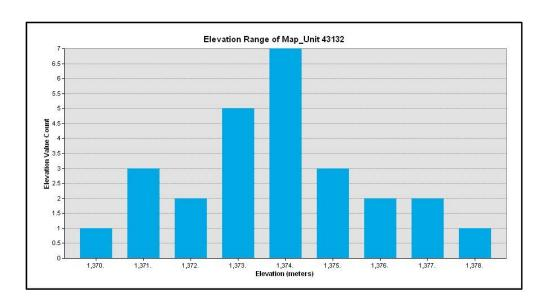
Rosa woodsii Association (43132)

Woods' rose Association

DESCRIPTION: Rosa woodsii is greater than 50% relative cover in the shrub layer.



DISTRIBUTION: Stands of this Association were infrequently mapped in the study area. One polygon was mapped in Surprise Valley adjacent to Surprise Valley Road. Due to a very limited presence at sizes above MMU in the study area, environmental correlates and/or photointerpretation signature attributes cannot reliably be established for this project.



Ericameria nauseosa Alliance (22110)

Rubber rabbitbrush scrub Alliance

DESCRIPTION: *Ericameria nauseosa* is typically strongly dominant in the shrub layer with or without *Artemisia arbuscula* or *Artemisia tridentata*.

This Alliance was mapped at the Association level and not at the Alliance level. The Association descriptions follow.

Ericameria nauseosa Association (22111)

Rubber rabbitbrush Association



The aerial view shows a large stand of *Ericameria nauseosa* over a grassy understory. There is evidence of clearing in portions of the stand.



The ground view shows *E. nauseosa* with significant dieback in the foreground plants yielding the dark signature on the imagery. A mix of wet meadow grasses characterize the understory vegetation.

Ericameria nauseosa Association (22111)

DESCRIPTION: *Ericameria nauseosa* is typically strongly dominant in the shrub layer. The understory herb layer is characteristically sparse (less than 10% cover) and has a decent native component that may include *Poa secunda*, *Epilobium brachycarpum*, and/or *Pseudoroegneria spicata*.

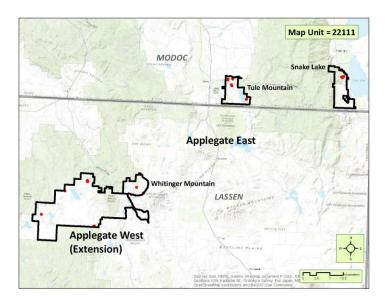
This Association is mapped where *Ericameria nauseosa* dominates the shrub layer in settings that do not have noticeable disturbance activity. Several stands appear to be along dry meadow edges.

PHOTOINTERPRETATION SIGNATURE: *Ericameria nauseosa* ranges broadly in signature with a blue-green, light silver to dark gray color depending on leaf vigor. Frequently there is substantial plant dieback which yields the common dark gray color contrasting with the substrate. This type is often mapped where *E. nauseosa* contrasts with the sparsely vegetated herbaceous layer.

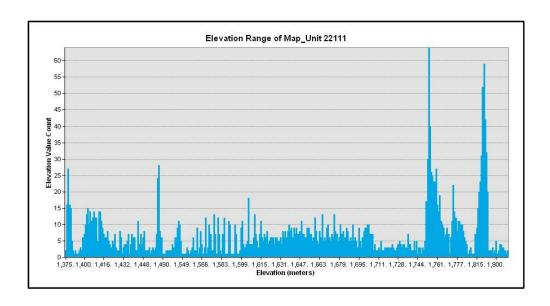
TYPES WITH SIMILAR PHOTOINTERPRETATION SIGNATURES:

- Artemisia tridentata (Ericameria nauseosa) / Bromus tectorum Association
 (22317): This type is extremely difficult to differentiate, however, the presence of
 visible Artemisia in the shrub layer would be the key in any possible distinctions
 between the two Associations.
- Ericameria nauseosa / Bromus tectorum Association (22112): The presence of disturbance and higher herbaceous cover may possibly aid in distinguishing this type. Extremely difficult to differentiate.

Ericameria nauseosa Association (22111)



DISTRIBUTION: *Ericameria nauseosa* Association is infrequently mapped in all the subunits at scattered locations.



Ericameria nauseosa / Bromus tectorum Association (22112)

Rubber rabbitbrush / Cheatgrass Association



This aerial view is of the uppermost cliff face between the South Fork of the Pit River drainage and the Likely Tablelands. The stand contains sparse *Ericameria nauseosa* over a dense annual grassland of *Elymus caput-medusae* and *Bromus tectorum*.



Ericameria nauseosa dominates the sparse shrub layer with minimal dieback which yields the blue-gray signature on the above imagery. Non-native annuals dominate the herbaceous layer.

Ericameria nauseosa / Bromus tectorum Association (22112)

DESCRIPTION: *Ericameria nauseosa* is typically strongly dominant in the shrub layer. Evidence of disturbance from fire, grazing, or other clearing is present. Typically, the low diversity herbaceous layer is dominated by non-native annual herbs such as *Bromus tectorum*, *Sisymbrium altissimum*, and *Taeniatherum caput-medusae*.

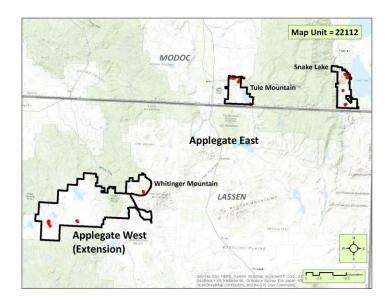
This Association is mapped sparingly, in stands averaging 12-17% shrub cover in settings that appear to have a high component of annual grasses and noticeable disturbance patterns.

PHOTOINTERPRETATION SIGNATURE: *Ericameria nauseosa* in these settings appear light silver to dark gray, individual shrubs are small with a dense crown and yield a distinct small shadow over a smooth light tan colored herbaceous layer.

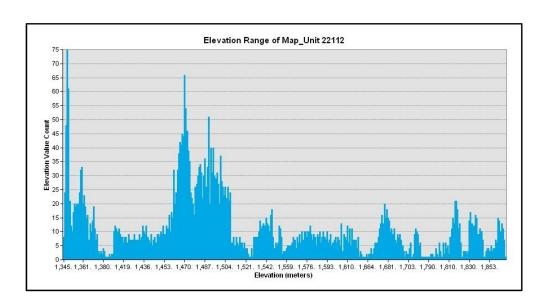
TYPES WITH SIMILAR PHOTOINTERPRETATION SIGNATURES:

- Artemisia tridentata (Ericameria nauseosa) / Bromus tectorum Association
 (22317): This type is extremely difficult to differentiate, however, the presence of
 visible Artemisia in the shrub layer would be the key in any possible distinctions
 between the two associations.
- Ericameria nauseosa Association (22111): The lack of disturbance and lower herbaceous cover may possibly aid in distinguishing this type. Extremely difficult to differentiate.

Ericameria nauseosa / Bromus tectorum Association (22112)



DISTRIBUTION: This Association is mapped on scattered sites in all the subunits, mostly on the slopes above Menlo Baths in the Snake Lake subunit, and the Likely Tablelands. A few sites occur by Indian Creek.



Eriogonum spp. / *Poa secunda* Alliance (22230) Buckwheat / Bluegrass dwarf shrubland Alliance

This Alliance was mapped at the Association level and not at the Alliance level. The Association descriptions follow.

Eriogonum sphaerocephalum / Poa secunda Association (22231)

Buckwheat / Pine bluegrass Association



At left, the aerial view shows a low cover of *Eriogonum* spp. with isolated *Artemisia* arbuscula over a sparse herbaceous layer of *Poa secunda* and other grasses. The distinct orange substrate color is a fairly reliable indicator of this type.



The photo depicts *Eriogonum* spp. in bloom over a cobbly substrate.

Eriogonum sphaerocephalum / Poa secunda Association (22231)

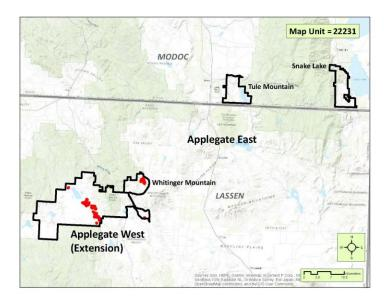
DESCRIPTION: Dwarf shrubs *Eriogonum* spp. (*E. vimineum*, *E. sphaerocephalum*, *E. prociduum*) are characteristically present even as low as less than 1% cover and usually no other shrubs are present with greater cover. Generally, on flats or exposed hilltops with significant volcanic cobble and/or gravel covering the soil surface. Total vegetation cover is usually less than 10% and often less than 5%. This type is related to the *Artemisia arbuscula – Eriogonum* (*microthecum*, *sphaerocephalum*) Association, but occurs on harsher sites where an evenly-distributed sub-shrub layer dominated by *Artemisia arbuscula* is unlikely.

PHOTOINTERPRETATION SIGNATURE: This Association is mapped based on its orange- to rust-colored volcanic gravelly substrate. The shrub layer is so sparse that over most of the stand the shrubs are not discernable. In areas where shrub cover becomes more distinct and regular across the landscape, it is most likely to co-dominate with *A. arbuscula*.

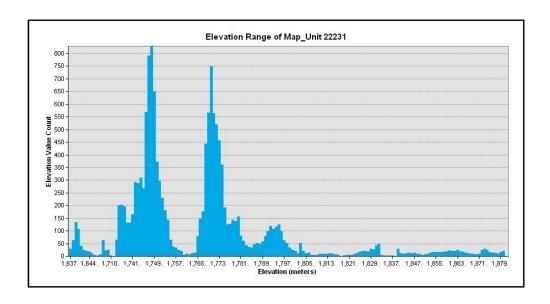
TYPES WITH SIMILAR PHOTOINTERPRETATION SIGNATURES:

 Artemisia arbuscula – Eriogonum (microthecum, sphaerocephalum) Association (22214): This Association has similar soil characteristics and has a slightly higher shrub cover that can be visible on the imagery over portions of the stand. Separating out the two Associations is difficult and may not be reliable on shrub cover alone.

Eriogonum sphaerocephalum / Poa secunda Association (22231)



DISTRIBUTION: The best examples of this Association occur between Silva Flat Reservoir and Long Flat in the Applegate Extension. Additional sites are south to Long Reservoir, and in the Whitinger Mountain subunit. Most examples have between 5 and 7 percent cover of shrubs over a very sparse herbaceous layer.



Prunus emarginata – Holodiscus discolor Alliance (31120)

Bitter cherry - Ocean spray brush Alliance

DESCRIPTION: Holodiscus discolor, Prunus emarginata and/or Ribes velutinum dominate in the shrub layer. Symphoricarpos rotundifolius, Chrysothamnus viscidiflorus, Ericameria nauseosa, and Artemisia tridentata may be present as co-dominants or subdominants. Stands are found in forest openings or on rock outcrops.

This Alliance was mapped at the Association level and not at the Alliance level. The Association descriptions follow.

Prunus emarginata Association (31121)

Bitter cherry Association



The aerial view depicts a small, dense patch of *Prunus emarginata* just below a *Cercocarpus ledifolius* stand. Pines and juniper increase toward the southwest.



The ground view portrays a dense, nearly pure stand of *Prunus emarginata* with a consistent canopy height which yield the smooth to stipple-trending texture on the imagery.

Prunus emarginata Association (31121)

DESCRIPTION: Prunus emarginata is dominant in the shrub layer with Symphoricarpos rotundifolius, Ribes velutinum, and/or Amelanchier utahensis. Holodiscus discolor is absent.

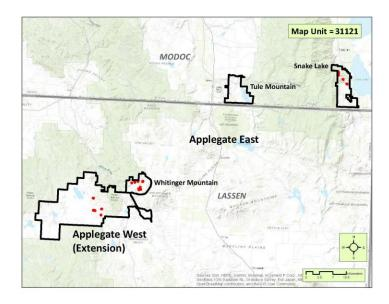
This Association is mapped where *Prunus emarginata* occurs in a wide range of cover averaging from less than 10% over a rocky or talus substrate, to over 50%, where it is found in mesic montane chaparral settings.

PHOTOINTERPRETATION SIGNATURE: *Prunus emarginata* has a medium to dark green signature that is not as bright and distinct as other montane chaparral such as *Arctostaphylos patula* or *Ceanothus velutinus*. Signature texture tends to be smooth to stippled, especially where cover is high.

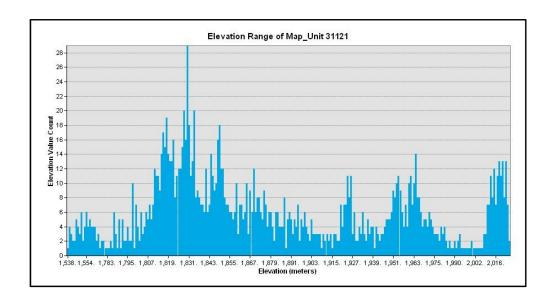
TYPES WITH SIMILAR PHOTOINTERPRETATION SIGNATURES:

Ceanothus velutinus Association (31111): Montane chaparral mapped to this
Association tends to have a brighter green color with a smooth even texture. This
type occurs in less mesic settings and often has a component of Artemisia
tridentata ssp. vaseyana.

Prunus emarginata Association (31121)



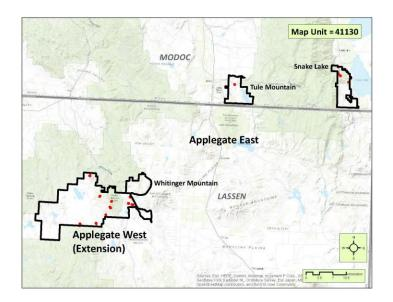
DISTRIBUTION: This Association occurs sporadically within all the subunits with the exception of the Likely Tablelands. In the Applegate Extension it is mapped in the hills surrounding Long Flat; on upper north facing slopes of the Whitinger Mountain subunit; and in the Snake Lake subunit it is mapped on a few northeast facing slopes south of Emerson Creek.



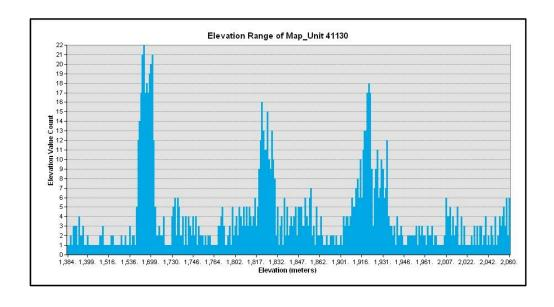
Prunus virginiana Alliance (41130)

Choke cherry thickets Alliance

DESCRIPTION: *Prunus virginiana* or *Prunus subcordata* is dominant to co-dominant in the shrub layer. Typically found on rocky, moderately steep to steep (>10 degrees) north facing slopes.

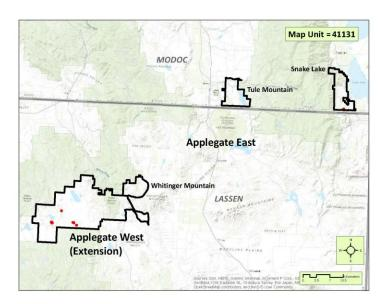


DISTRIBUTION: Stands at the Alliance level were infrequently mapped in all but the Whitinger Mountain subunit. Due to a very limited presence at sizes above MMU in the study area, environmental correlates and/or photointerpretation signature attributes cannot reliably be established for this project.

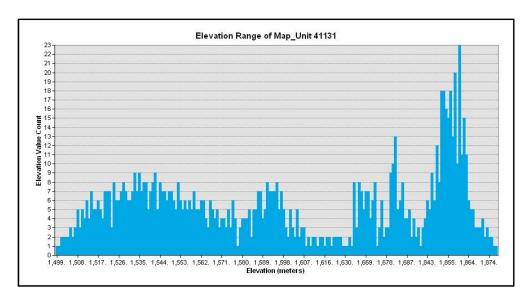


Prunus virginiana – *Symphoricarpos rotundifolius* Shrubland Association (41131) Choke cherry / Mountain snowberry Association

DESCRIPTION: Prunus virginiana is dominant in the shrub layer with Symphoricarpos rotundifolius, Ribes spp., and/or Cercocarpus ledifolius. Herb layer is usually sparse and may include Leymus cinereus, Lupinus argenteus, Agastache urticifolia, and/or Crepis acuminata.



DISTRIBUTION: Stands of this Association were infrequently mapped in the study area, generally north of Corral Valley Reservoir, and on the northeast face of Indian Mountain, in the Applegate Extension. One polygon was mapped east of Sworinger Reservoir in the Snake Lake subunit. Due to a very limited presence at sizes above MMU in the study area, environmental correlates and/or photointerpretation signature attributes cannot reliably be established for this project.

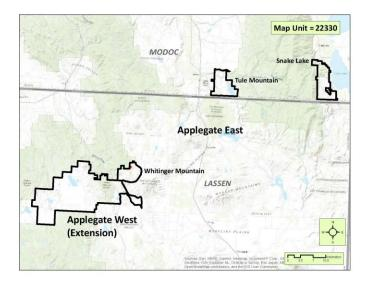


Purshia tridentata - Artemisia tridentata Alliance (22330)

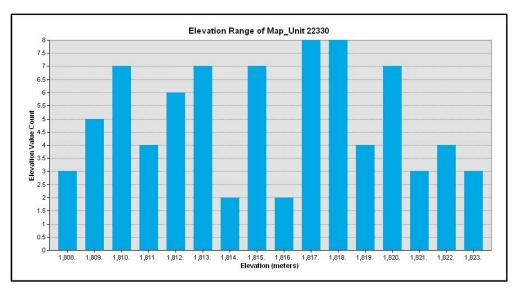
Antelope bitterbrush - Big sagebrush scrub Alliance

DESCRIPTION: *Purshia tridentata* is always present with at least 50% relative cover and dominant to co-dominant in the shrub layer with *Artemisia tridentata*, *Chrysothamnus viscidiflorus, Ericameria nauseosa,* and/or *Tetradymia canescens. A. tridentata* may or may not be present in the stand. If *P. tridentata* does not have at least 50% relative cover, and *A. tridentata* is important, then the stand is considered as the *Artemisia tridentata* Alliance. *Juniperus occidentalis* may be present in the overstory at low cover. Typically found on moderately steep, north facing slopes. If stands are disturbed by clearing or fire, *Tetradymia canescens* may replace *P. tridentata* as the dominant shrub as an Association of this Alliance.

This type is usually mapped to the Association level and typically is not mapped at the more generalized level across the study area.

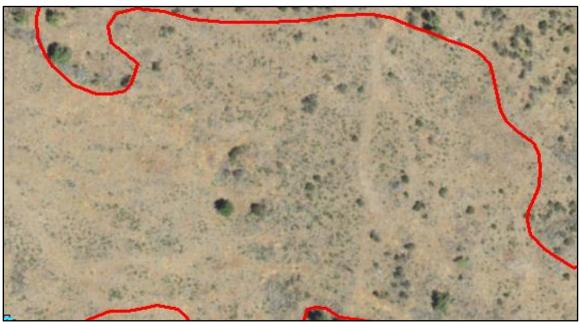


DISTRIBUTION: Only one polygon was mapped in the Whitinger Mountain subunit.



Purshia tridentata – Artemisia tridentata Association (22335)

Antelope bitterbrush – Big sagebrush Association



The aerial view shows a stand where juniper has been removed and *Purshia tridentata* is returning as a dominant to co-dominant shrub with *Artemisia tridentata*.



The aerial view shows *Purshia tridentata* strongly co-dominating the stand with *A. tridentata*. Jeffrey pine and juniper can be seen in the background.

Purshia tridentata – Artemisia tridentata Association (22335)

DESCRIPTION: Purshia tridentata is dominant to co-dominant in the shrub layer with or without Artemisia tridentata. The herb layer is dominated by grasses including Poa secunda, Pseudoroegneria spicata, Achnatherum thurberianum, Festuca idahoensis, and/or Bromus tectorum.

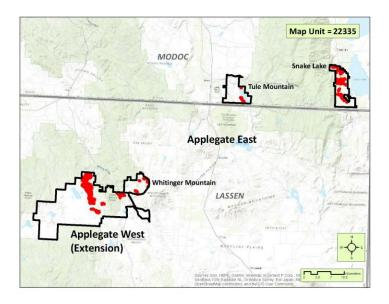
This Association is mapped where *Purshia tridentata* mixes with and has higher cover than *A. tridentata*. They appear to follow disturbance patterns, possibly caused by fire or where clearing has occurred for rangeland grazing.

PHOTOINTERPRETATION SIGNATURE: *Purshia tridentata* has a dark green color whereas *Artemisia tridentata* varies from silver gray to light blue. In mixed settings, it can be difficult to determine relative cover.

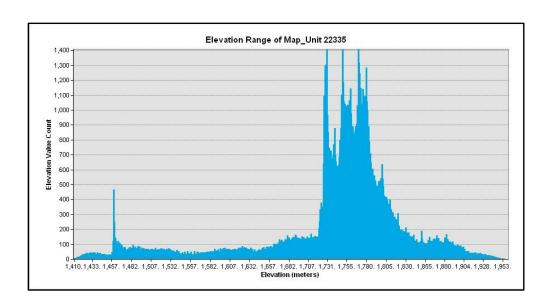
TYPES WITH SIMILAR PHOTOINTERPRETATION SIGNATURES:

Artemisia tridentata ssp. vaseyana / Festuca idahoensis Association (22323):
 These types can be difficult to separate out due to a high variability of mixing of the Artemisia spp. and Purshia tridentata over widespread areas. The green color of the Purshia tridentata can be subtle and in larger stands requires extensive review.

Purshia tridentata - Artemisia tridentata Association (22335)



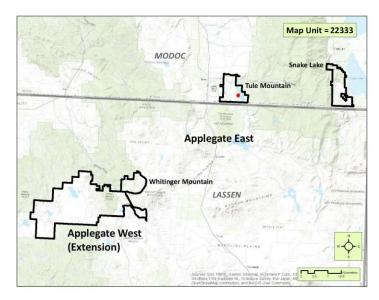
DISTRIBUTION: This Association is common in the Applegate Extension and Snake Lake subunits. It is mapped extensively in the hills east of Silva Flat, and in Long Flat, as well as throughout the Snake Flat subunit. There are a number of sites surrounding West Valley Reservoir, and within the Whitinger Mountain subunit.



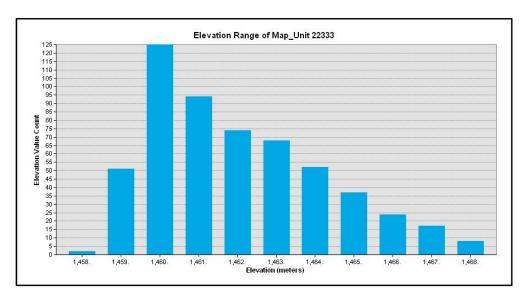
Purshia tridentata – Artemisia tridentata / Achnatherum hymenoides Association (22333)

Antelope bitterbrush – Big sagebrush / Indian ricegrass Association

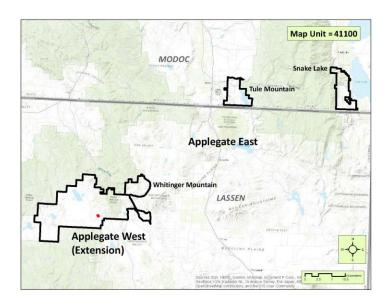
DESCRIPTION: Purshia tridentata is dominant to co-dominant with Chrysothamnus viscidiflorus, Ericameria nauseosa, and/or Artemisia tridentata in the shrub layer. Substrate is very sandy and supports a very sparse herb layer that may include Achnatherum hymenoides, Phacelia ramosissima, and/or Hesperostipa comata. Locally stands are best represented on the stabilized dunes on the east side of the Madeline Plain.



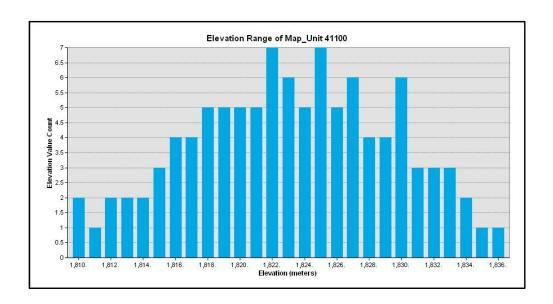
DISTRIBUTION: Stands of this Association were infrequently mapped in the study area. Only one polygon was mapped on the west side of West Valley Reservoir. Due to a very limited presence at sizes above MMU in the study area, environmental correlates and/or photointerpretation signature attributes cannot reliably be established for this project.



Rocky Mountain-Great Basin Lowland-Forest Riparian Shrubland Group (41100)



DISTRIBUTION: A stand was mapped at the Group level because the Alliance was not discernible from the imagery. One polygon was mapped near Catfish Reservoir in the Applegate Extension. Environmental correlates and/or photointerpretation signature attributes cannot reliably be established for this project.

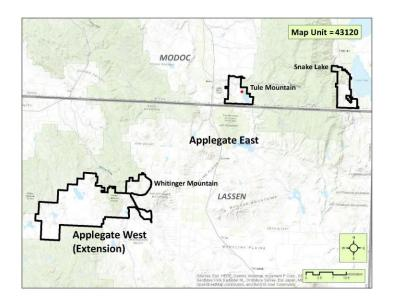


Salix boothii – Salix geyeriana – Salix lutea Alliance (43120

Booth's willow - Geyer's willow - Yellow willow thickets Alliance

DESCRIPTION: Shrubby *Salix lasiandra* var. *lasiandra* or S. *lasiandra* var. *caudata* (*Salix lucida*, *Salix lasiandra* in some taxonomies) is characteristic of the large shrub layer. *Salix lasiolepis* may be dominant.

This type is usually mapped to the Association level and typically is not mapped at the more generalized level across the study area.



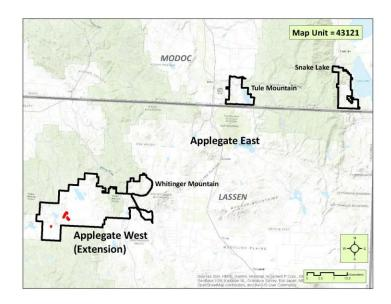
DISTRIBUTION: Only one polygon was mapped at the Alliance level on the edge of West Valley Reservoir in the Tule Mountain subunit. Due to a very limited presence at sizes above MMU in the study area, environmental correlates and/or photointerpretation signature attributes cannot reliably be established for this project.

Due to small aerial extent no Elevation Range Chart is provided

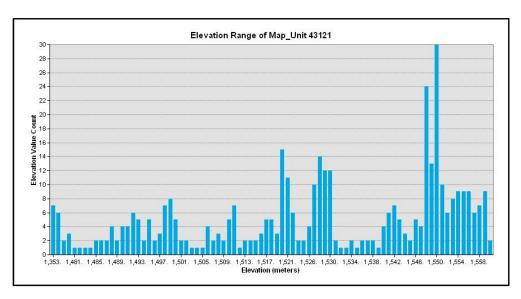
Salix lucida / Poa pratensis Association (43121)

Shining willow / Kentucky bluegrass Association

DESCRIPTION: Shrubby *Salix lasiandra* var. *lasiandra* or S. *lasiandra* var. *caudata* (*Salix lucida*, *Salix lasiandra* in some taxonomies) is characteristic of the large shrub layer. *Poa pratensis* is often in the herb layer although it may have very low cover. Other herbaceous species may include *Epilobium ciliatum*, *Agrostis gigantea*, *Mimulus guttatus*, and/or *Equisetum arvense*.

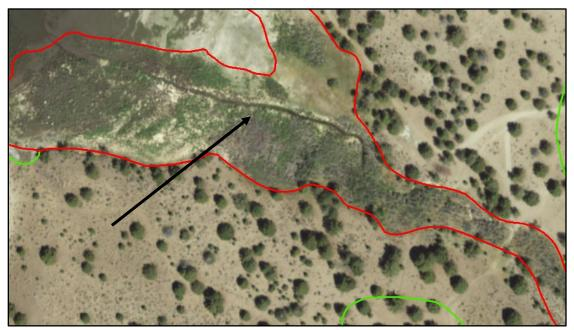


DISTRIBUTION: Stands of this Association were infrequently mapped in the study area, mainly along the Sheep Valley creek and Indian Creek in the Applegate Extension. Due to a very limited presence in the study area at sizes above MMU, environmental correlates and/or photointerpretation signature attributes cannot reliably be established for this project.



Salix exigua Alliance (41120)

Sandbar willow thickets Alliance



The aerial view shows a pure stand of *Salix exigua* along the margins of the West Valley Reservoir adjacent to the Likely Tablelands. This example has a high percentage of die-off.



Salix exigua is the sole dominant willow in this stand.

Salix exigua Alliance (41120)

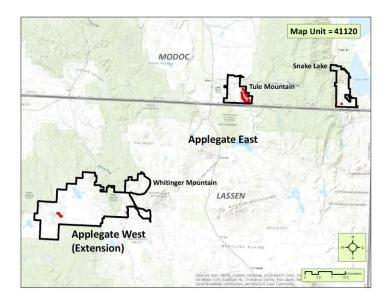
DESCRIPTION: Salix exigua is dominant or co-dominant in the shrub layer with Salix lasiolepis, Rosa woodsii and/or Ribes cereum.

PHOTOINTERPRETATION SIGNATURE: *Salix exigua* yields a stipple-like texture that ranges from dull green or dark gray to a light blue. There appears to be die-off along the lake margins as well as new growth.

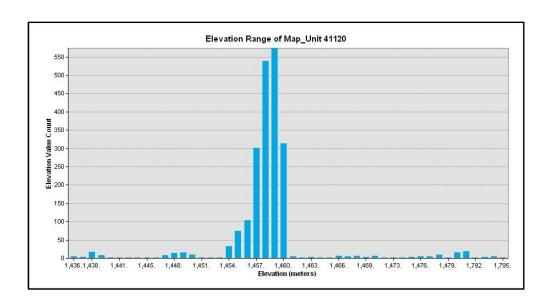
TYPES WITH SIMILAR PHOTOINTERPRETATION SIGNATURES:

• Salix lasiolepis – Rosa woodsii / Mixed Herbs Association (43111): Most stands have a brighter and greener trending color with a variable texture. S. exigua generally has a stipple-like texture. S. lasiolepis is more often found in narrow canyons in contrast to S. exigua where it occurs along lake margins.

Salix exigua Alliance (41120)



DISTRIBUTION: Salix exigua was mapped in dense cover along the margins of and surrounding West Valley Reservoir in the Tule Mountain subunit, on the eastern edge of Sworinger Reservoir in the Snake Lake subunit, and along Sheep Valley creek in the Applegate Extension.

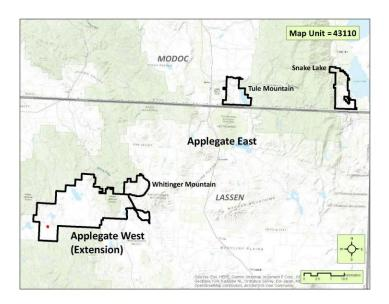


Salix lasiolepis Alliance (43110)

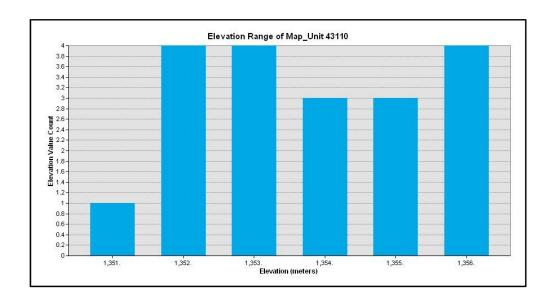
Arroyo willow thickets Alliance

DESCRIPTION: Salix lasiolepis is strongly dominant to co-dominant with Cornus sericea in the shrub layer. If Salix exigua is present, it is sub-dominant. Salix lasiandra var. lasiandra is absent.

This type is usually mapped to the Association level and typically is not mapped at the more generalized level across the study area.



DISTRIBUTION: Only one polygon was mapped at the Alliance level, along Indian Creek in the Applegate Extension.



Salix Iasiolepis – Rosa woodsii / Mixed Herbs Association (43111)

Arroyo willow – Woods' rose / Mixed herbs Association



In this image, Rosa woodsii dominates the riparian shrub cover with some Salix spp.



The ground view depicts a dense tall thicket of *Rosa woodsii* with some *Salix*, following a small perennial creek.

Salix lasiolepis – Rosa woodsii / Mixed Herbs Association (43111)

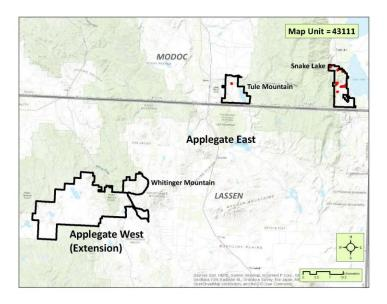
DESCRIPTION: Salix lasiolepis is the dominant to co-dominant shrub. Rosa woodsii may be present in the shrub layer. A variety of wetland species can be found in the herb layer including Carex simulata, Artemisia douglasiana, Scirpus microcarpus, or Achillea millefolium.

PHOTOINTERPRETATION SIGNATURE: The signature characteristics of *Salix lasiolepis* can be found in narrow stands yielding a hummocky texture. Colors trend medium to dark green, and stands are often interrupted by small upland flats of sagebrush.

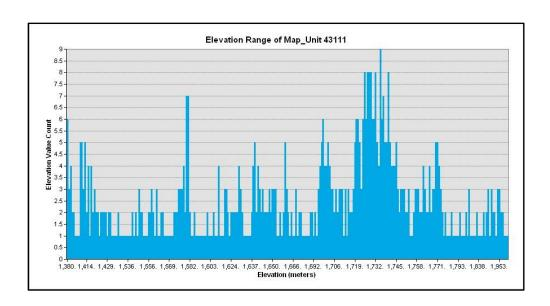
TYPES WITH SIMILAR PHOTOINTERPRETATION SIGNATURES:

 Rosa woodsii Association (43132): Stands dominated by Rosa woodsii have a smoother signature and trend darker green. They form small patchy stands, often adjacent to willow.

Salix Iasiolepis - Rosa woodsii / Mixed Herbs Association (43111)



DISTRIBUTION: This Association is mapped along narrow perennially flowing streams east of Horse Mountain including South Barber Creek and associated tributaries, in the Snake Lake subunit. One polygon is mapped on the South Fork of the Pit River in the Likely Tablelands.



Sarcobatus vermiculatus Alliance (47110)

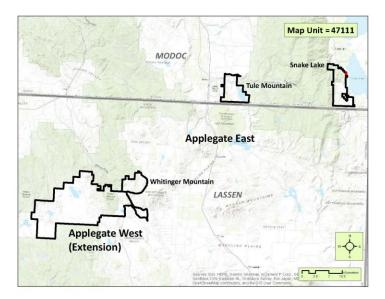
Greasewood scrub Alliance

DESCRIPTION: Stands associated with larger playas or former Pleistocene lakebeds on fine, clayey soils often with a distinctly light color relative to adjacent upland substrates. *Sarcobatus vermiculatus* is dominant to sub-dominant in the shrub layer with *Artemisia tridentata*, *Atriplex confertifolia*, and/or *Chrysothamnus* spp. Herb layer is sparse, typically <10%. Stands are found on flats adjacent to playas.

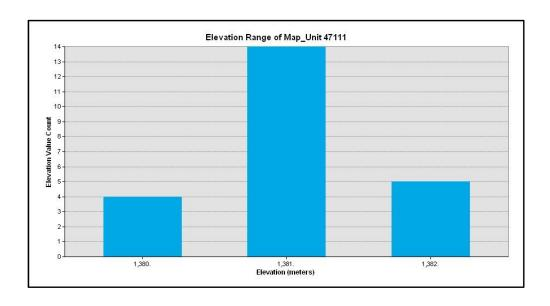
This Alliance was mapped at the Association level and not at the Alliance level. The Association descriptions follow.

Sarcobatus vermiculatus – Artemisia tridentata Association (47111) Greasewood – Big sagebrush Association

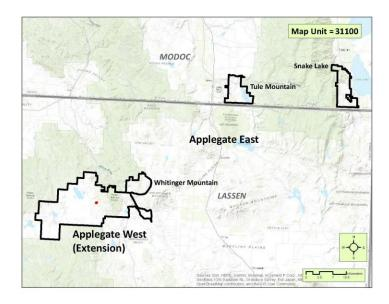
DESCRIPTION: Sarcobatus vermiculatus is dominant to sub-dominant with Chrysothamnus viscidiflorus and/or Artemisia tridentata in the shrub layer.



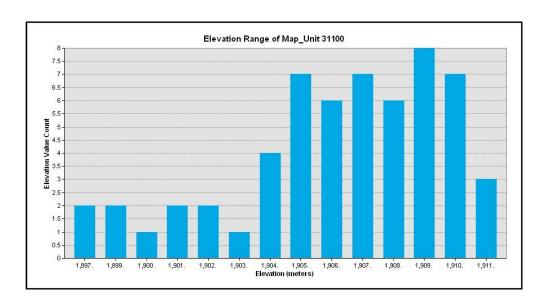
DISTRIBUTION: Stands of this Association were infrequently mapped in the study area. One polygon was mapped near Menlo Baths on the edge of the Surprise Valley in the Snake Lake subunit. Due to a very limited presence at sizes above MMU in the study area, environmental correlates and/or photointerpretation signature attributes cannot reliably be established for this project.



Western North American Montane Scrub Group (31100)



DISTRIBUTION: This stand, in the hills north of Long Flat in the Applegate Extension, was mapped at the Group level because the Alliance was not discernible from the imagery. Environmental correlates and/or photointerpretation signature attributes cannot reliably be established for this project.



APPENDIX B-3: Herbaceous

Arid West Interior Freshwater Marsh Group (45100)

Bromus tectorum – Elymus caput-medusae Alliance (22120)

Bromus tectorum Association (22121)

Elymus caput-medusae Provisional Association (22122)

Californian Vernal Pool Group (44100)

Danthonia californica – Deschampsia cespitosa – Camassia quamash Alliance (41360)

Deschampsia cespitosa Association (41331)

Distichlis spicata Alliance (48110)

Eleocharis (acicularis, macrostachya) Alliance (44110)

Eleocharis macrostachya Provisional Association (44111)

Elymus cinereus – Elymus triticoides Alliance (48120)

Elymus cinereus Association (48121)

Elymus smithii Stands (32120)

Festuca idahoensis – Pseudoroegneria spicata – Poa secunda Alliance (32110)

Pseudoroegneria spicata – Poa secunda Association (32111)

Festuca idahoensis – Pseudoroegneria spicata Association (32112)

Juncus balticus – Juncus mexicanus Alliance (41370)

Juncus arcticus var. balticus – (var. mexicanus) Association (41371)

Lotus unifoliolatus Provisional Alliance (34110)

Navarretia leucocephala ssp. minima – Plagiobothrys cusickii Alliance (44210)

Taraxia tanacetifolia – Iva axillaris Provisional Association (41382)

North American Desert Alkaline – Saline Marsh & Playa Group (48100)

Oregon – Washington – British Columbia Vernal Pool Group (44200)

Poa secunda – Muhlenbergia richardsonis – Carex douglasii Alliance (41380)

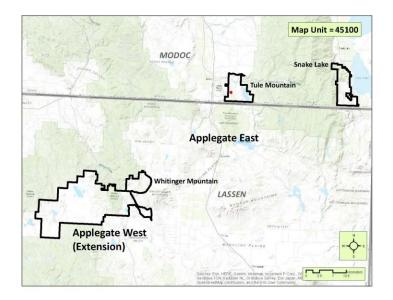
Typha domingensis – Typha latifolia – Typha angustifolia Alliance (45110)

Vancouverian – Rocky Mountain Montane Wet Meadow & Marsh Group (41300)

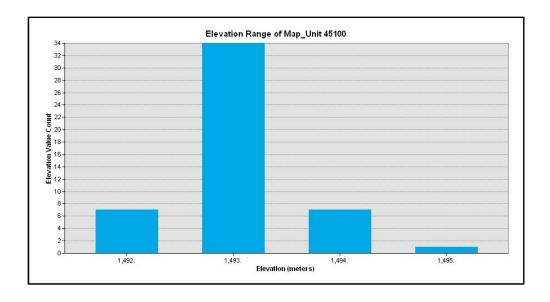
Western North American Ruderal Marsh, Wet Meadow & Shrubland Macrogroup (46000)

Arid West Interior Freshwater Marsh Group (45100)

DESCRIPTION: Stands of plants with stems or leaves (such as cattails or bulrushes) emergent out of water during peak growing season, but not supported by water.



DISTRIBUTION: This stand was mapped at the Group level since the Alliance was not discernible from the imagery. One polygon was mapped in the Tule Mountain subunit, west of Mud Lake at the 4800 foot level. Environmental correlates and/or photointerpretation signature attributes in some settings cannot reliably be established for this project.

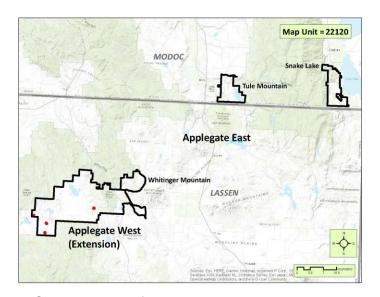


Bromus tectorum – Elymus caput-medusae Alliance (22120)

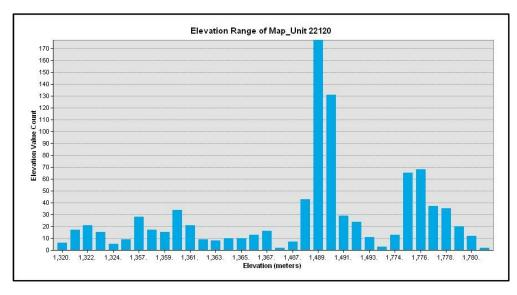
Cheatgrass - Medusa head grassland Alliance

DESCRIPTION: Stand with greater than 75% relative cover of non-native herbs and grasses such as *Bromus tectorum*, *Elymus caput-medusae*, *Ventenata dubia*, *Poa bulbosa*, and *Sisymbrium altissimum*. *Elymus elymoides* may dominate or co-dominate although no single native species with significant cover is present. Signs of disturbance are typically present, such as fire, roads or trails, grazing, or *Juniperus occidentalis* removal.

Stands of this type were mapped to the Alliance and where possible to both associations described on the following pages.



DISTRIBUTION: Stands were infrequently mapped to the Alliance level in the study area, at scattered sites in the Applegate Extension. Environmental correlates and/or photointerpretation signature attributes cannot reliably be established for this project.



Bromus tectorum Association (22121)

Cheatgrass Association



The aerial view shows *Bromus tectorum* in a less recent juniper removal effort. Junipers are visible at both margins of the image.



The ground view depicts an old juniper removal stand with a sparse cover *Bromus tectorum* over a cobbly substrate.

Bromus tectorum Association (22121)

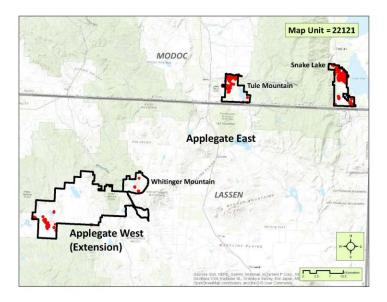
with Elymus elymoides, Sisymbrium altissimum, Erodium cicutarium, and/or Descurainia sophia. Elymus caput-medusae may be present but only as a sub-dominant. Elymus elymoides may be strongly dominant in areas with juniper removal. Low cover of shrubs such as Chrysothamnus viscidiflorus, Ericameria nauseosa, and/or Tetradymia glabrata may be present but usually patchy.

PHOTOINTERPRETATION SIGNATURE: Most examples tend to have a golden color early in the drying season trending to a light beige towards the end of summer. Texture is finely stippled to smooth.

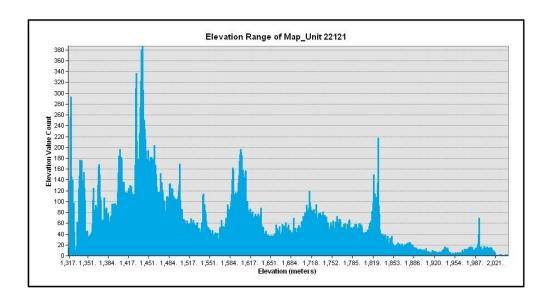
TYPES WITH SIMILAR PHOTOINTERPRETATION SIGNATURES:

• Elymus caput-medusae Provisional Association (22122): Possibly found in slightly less xeric topography and perhaps more likely in post fire settings. These two associations are very difficult to tell apart.

Bromus tectorum Association (22121)



DISTRIBUTION: Stands of this Association are mapped in all the subunits. It is mapped primarily in the northern portion of the Snake Lake subunit, on the Lively Tablelands, and along Indian Creek in the Applegate Extension.



Elymus caput-medusae Provisional Association (22122)

Medusa head Association



The aerial view depicts a large stand of *Elymus caput-medusae* near the edge of the Likely Tablelands.



The aerial view shows *Elymus caput-medusae* over thin soil. Overall, the photo portrays a slightly lighter straw color compared to the more golden color of *Bromus tectorum*.

Elymus caput-medusae Provisional Association (22122)

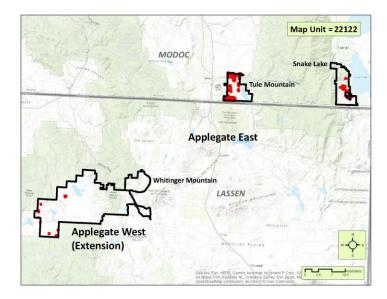
DESCRIPTION: *Elymus caput-medusae* is strongly dominant to co-dominant with *Bromus tectorum, Bromus arvensis, Erodium cicutarium*, and/or *Lactuca serriola*. If co-dominant with *Ventenata dubia* the stand is considered as the *Ventenata dubia* Provisional Association.

PHOTOINTERPRETATION SIGNATURE: Most examples tend to have a golden color early in the drying season trending to a light beige towards the end of summer. Texture is finely stippled to smooth. Although color overlap between the two associations within the Alliance is high, this association may yield a color trending slightly more towards the beige.

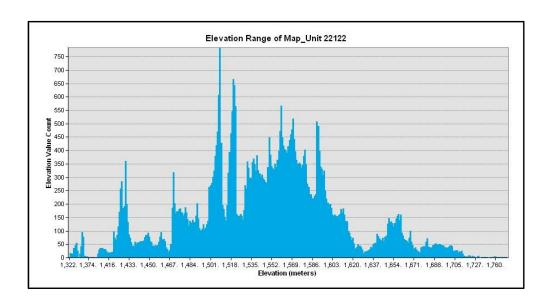
TYPES WITH SIMILAR PHOTOINTERPRETATION SIGNATURES:

 Bromus tectorum Association (22121): The two Associations are nearly impossible to differentiate although Bromus tectorum tends to have a more golden, less straw-like color.

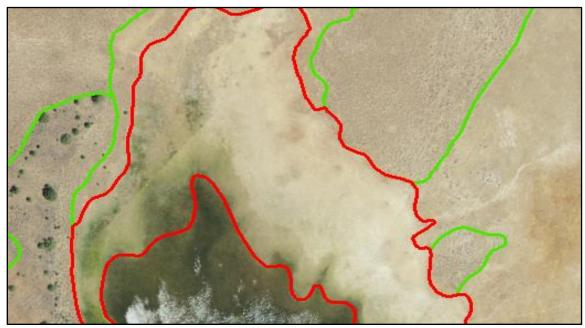
Elymus caput-medusae Provisional Association (22122)



DISTRIBUTION: This Association is mapped on the gentle slopes of the Snake Lake subunit, throughout the Tule Mountain subunit, and on several sites in the western half of the Applegate Extension.



Californian Vernal Pool Group (44100)



The aerial view shows an early summer-drying lake margin.



The ground view depicts a patchy cover of *Cuscuta* with *Psilocarphus* and *Plagiobothrys*.

Californian Vernal Pool Group (44100)

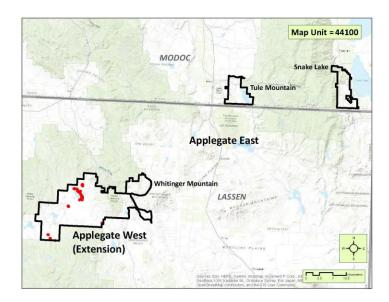
DESCRIPTION: This group consists of wet meadows that form concentric rings around shallow ephemeral pools. Due to drawdown characteristics, vernal pool plant communities typically form concentric rings of similar forb-rich vegetation. Stands, in peak phenology, contain several genera typical of California vernal pools, including: *Eleocharis* (especially *E. acicularis*, or *E. macrostachya*), *Psilocarphus*, *Downingia* spp., *Gratiola*, and/or *Epilobium* (subgenus *Boisduvalia*).

PHOTOINTERPRETATION SIGNATURE: Ideally, signature patterns that can be derived from water regimes and flooding mechanisms can aid in determining vernal pools. Photo interpreters look for vernal drying within areas of minimal slope that appear not to drain out or into the vegetation. There is rarely any green in the signature color since the imagery was flown after the spring drying period.

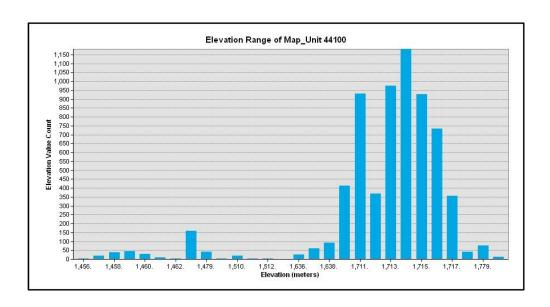
TYPES WITH SIMILAR PHOTOINTERPRETATION SIGNATURES:

 Dry meadows that occur in the above mentioned settings that have dried since the imagery date but do not contain the species defined in this group.

Californian Vernal Pool Group (44100)



DISTRIBUTION: This Group is mapped in a narrow band along the eastern edge of Silva Flat Reservoir, and in several other circumstances along the drying margins of small ponds and swales. It was not mapped in the Tule Mountain, Whitinger Mountain, or Snake Lake subunits. These stands were mapped at the Group level because the Alliance was not discernible from the imagery. Environmental correlates and/or photointerpretation signature attributes cannot reliably be established for this project.



Danthonia californica – Deschampsia cespitosa – Camassia quamash Alliance (41360)

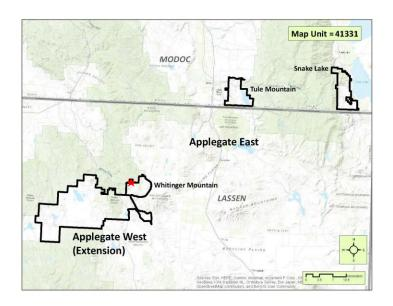
Oatgrass - Tufted hairgrass - Camas wet meadow Alliance

This Alliance was mapped at the Association level and not at the Alliance level. The Association descriptions follow.

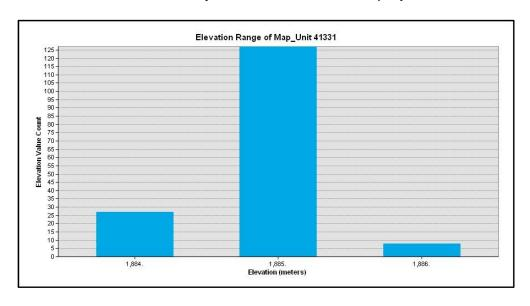
Deschampsia cespitosa Association (41331) App1

Tufted hairgrass Association

DESCRIPTION: Stands with co-dominant *Deschampsia cespitosa* with other wet meadow herbs including *Juncus balticus*, *Eleocharis macrostachya*, and *Juncus nevadensis*.



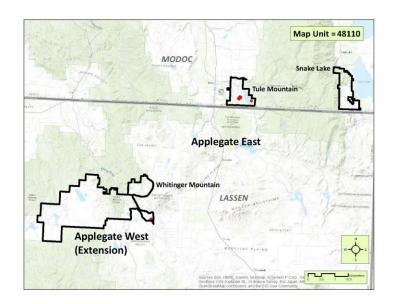
DISTRIBUTION: One stand of this Association was mapped in the study area, based on field information. The stand is at a small meadow in Diaz Flat at the 6200' level just south of county road 37N24. Environmental correlates and/or photointerpretation signature attributes cannot reliably be established for this project.



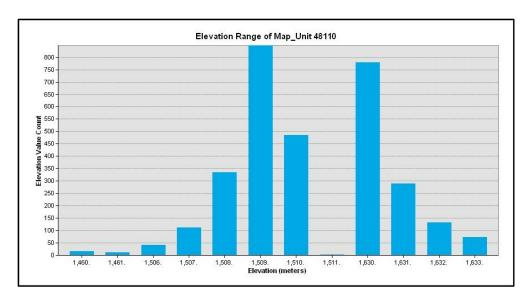
Distichlis spicata Alliance (48110)

Salt grass flats Alliance

DESCRIPTION: Stands characterized by saltgrass, *Distichlis spicata*, though other herbaceous species may have higher cover. May have other halophytes (*Bassia*, *Nitrophila*, etc.). Found at Horse Lake and expected on other Pleistocene alkaline lakebeds/playas. If *Juncus balticus* co-dominates stand also considered as *Distichlis spicata* Alliance.



DISTRIBUTION: Stands of this Alliance were infrequently mapped (most likely under mapped) in the study area. Sites mapped are on the north end of Dry Valley, around Mud Lake, and one site east of West Valley Reservoir. Environmental correlates and/or photointerpretation signature attributes cannot reliably be established for this project.

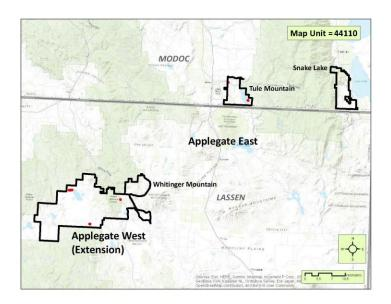


Eleocharis (acicularis, macrostachya) Alliance (44110)

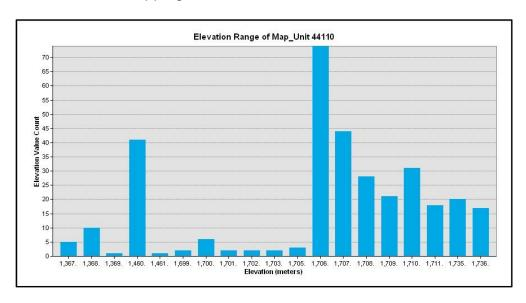
Needle spike rush and pale spike rush marshes Alliance

DESCRIPTION: Stands, in peak phenology, contain several genera typical of California vernal pools, including: *Eleocharis* (especially *E. acicularis*, or *E. macrostachya*), *Psilocarphus*, *Downingia* spp., *Gratiola*, and/or *Epilobium* (subgenus *Boisduvalia*).

This type is usually mapped to the Association level and typically is not mapped at the more generalized level across the study area.



DISTRIBUTION: Two sites were mapped at the Alliance level in the Tule Mountain subunit, and four in the Applegate Extension.



Eleocharis macrostachya Provisional Association (44111)

Common spike rush Association



The aerial view shows a vernal pool setting within a narrow band from the top center to bottom right of the image. The stand is late phenology with no visible wetness in the soil.



The ground photo shows an *Eleocharis* dominated late phenology vernal meadow with some *Juncus*.

Eleocharis macrostachya Provisional Association (44111)

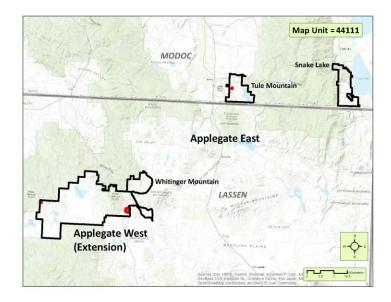
DESCRIPTION: *Eleocharis macrostachya* is co-dominant with other vernal pool species including *Downingia bacigalupii, Marsilea vestita*, and *Trifolium cyathiferum*.

PHOTOINTERPRETATION SIGNATURE: Image color varies considerably depending on how late in the season water is present. Mapped primarily in setting where photointerpreters focus on swale-like topography where the likelihood that vernal pools would occur. In these swale settings, features are subtle, however, in marginal settings non-vernal pool species area also frequently present. It is difficult to ascertain a direct link to vernal pool species using phenology & topographical setting from the imagery.

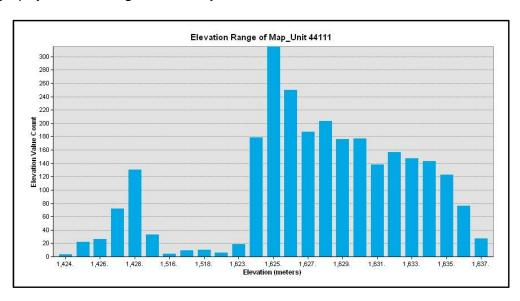
TYPES WITH SIMILAR PHOTOINTERPRETATION SIGNATURES:

 Non-vernal seasonal drying meadow types that are difficult to ascertain as a classic vernal pool setting of late spring evaporation.

Eleocharis macrostachya Provisional Association (44111)



DISTRIBUTION: In the study area, *Eleocharis macrostachya* Association is mapped infrequently, based on limited field information; and for the most part limited to low lying topography surrounding Said Valley Reservoir, and the Tule Mountain subunit.



Elymus cinereus – Elymus triticoides Alliance (48120)

Ashy ryegrass - Creeping wildrye turfs Alliance

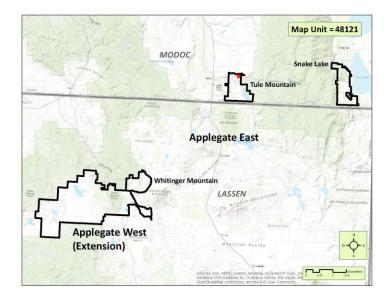
DESCRIPTION: Grassland stands of relatively heavy soils (including clay mounds), not always in obvious alkaline basins, but often moist in early summer. *Elymus triticoides* or *E. cinereus* are obvious and consistent throughout stand and are dominant to subdominant in the herbaceous layer with *Bromus tectorum*, *Poa secunda*, and/or *Descurainia sophia*. Stands are on lower slopes, often conspicuous following fires.

This Alliance was mapped at the Association level and not at the Alliance level. The Association descriptions follow.

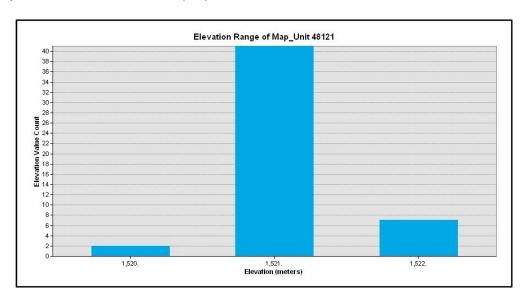
Elymus cinereus Provisional Association (48121)

Ashy ryegrass Association

DESCRIPTION: The large tufted perennial grass *Elymus* (*Leymus*) *cinereus* is dominant to co-dominant with *Poa secunda* and/or *Bromus tectorum*.



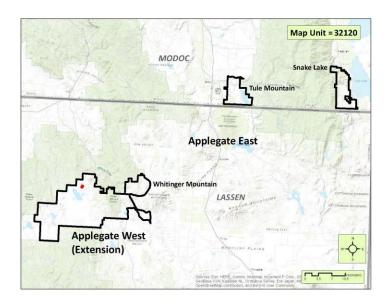
DISTRIBUTION: One stand of this Association was mapped on the Likely Tablelands based on field information and edge match to the larger GIC vegetation mapping study area. Environmental correlates and/or photointerpretation signature attributes cannot reliably be established for this project.



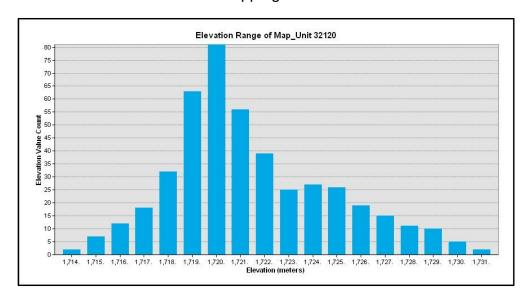
Elymus smithii Stands (32120)

Western wheatgrass stands

DESCRIPTION: *Elymus smithii* is present, with at least 20% relative cover, with other mesic herbs such as *Juncus balticus* and *Eleocharis* spp. The most extensive stands of this vegetation occur on the northern slopes of Shinn Mountain and adjacent areas to the north between 6000 and 7000 feet elevation. Stands range from concavities and swales to mesic middle slopes. Much of this area was affected by the 2012 Rush fire and the grasslands dominated or co-dominated by *E. smithii* as sampled 4-6 years after the fire appear successional to *Purshia tridentata-Artemisia tridentata*, or *A. tridentata* var. *vaseyana* Alliance stands.



DISTRIBUTION: One polygon was mapped for this Alliance from field data on the northwest toe of Summers Hill in the Applegate Extension.



Festuca idahoensis – Pseudoroegneria spicata – Poa secunda Alliance (32110)

Idaho fescue – Bluebunch wheatgrass – Pine bluegrass grassland Alliance



Aerial image shows dense Festuca grassland stand with a few Juniperus occidentalis.



Ground photo depicting dense grass with Festuca idahoensis, with Elymus caput-medusae.

Festuca idahoensis – Pseudoroegneria spicata – Poa secunda Alliance (32110)

DESCRIPTION: Stands dominated and/or characterized by *Festuca idahoensis*, *Elymus spicatus*, *Pseudoroeneria spicata*, and/or *Poa secunda*, without significant cover of *Elymus smithii*. Non-native annual grasses such as *Bromus tectorum* and *Taeniatherum caput-medusae* may exceed the cover of native grasses but total herbaceous nativity is usually greater than 20% relative cover.

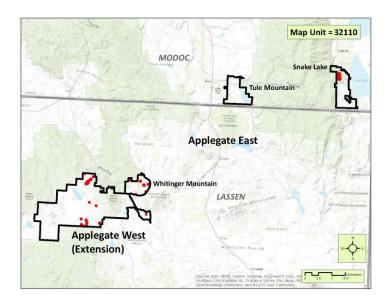
Stands of this type were mapped to the Alliance and where possible to both associations described on the following pages.

PHOTOINTERPRETATION SIGNATURE: Late spring early summer season imagery yields typical upland grass patterns with colors ranging from light tan or beige to medium brown. Texture is smooth but mottled, possibly due to non-native grass components common in this Alliance. Environmental correlates and/or photointerpretation signature attributes are only partially reliable in mapping to the finer levels.

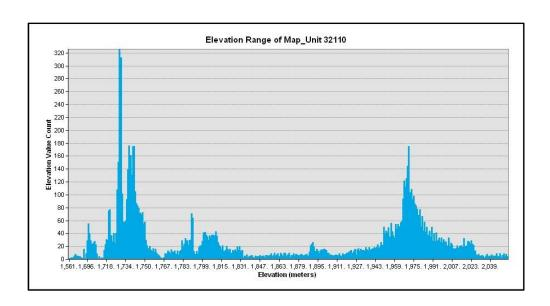
TYPES WITH SIMILAR PHOTOINTERPRETATION SIGNATURES:

 Bromus tectorum – Elymus caput-medusae Alliance (22120): This Alliance is very similar in color, texture, and patterning. Photo interpreters look for disturbance, especially from post-fire and scraping, however, these disturbance indicators are at best only partially reliable.

Festuca idahoensis – Pseudoroegneria spicata – Poa secunda Alliance (32110)



DISTRIBUTION: Stands were mapped to the Alliance level primarily in post-disturbance (mainly clearing) settings in the lower elevations east and south of Silva Flat Reservoir in the Applegate Extension. It is also mapped at scattered sites in the Whitinger Mountain subunit, and the Snake Lake subunit.



Pseudoroegneria spicata – Poa secunda Association (32111)

Bluebunch wheatgrass – Pine bluegrass Association



The aerial view shows a stand of sparse herbaceous vegetation in a small opening in the *Artemisia* along a rocky sloping ridgeline. The grassland is dominated by *Poa secunda*.



The ground view depicts a small rocky portion of the *Poa* stand. An example of the *E. nauseosa* component is visible in the upper left portion of the photo.

Pseudoroegneria spicata – Poa secunda Association (32111)

DESCRIPTION: Stands are characterized by *Pseudoroegneria spicata* and/or *Poa secunda*, usually on warmer aspects with rocky substrate. Non-native species such as *Bromus tectorum* or *Elymus caput-medusae* often co-dominate or dominate the herb layer, but native cover is usually greater than 20%. Other native herb species present include *Elymus elymoides*, *Epilobium brachycarpum*, *Blepharipappus scaber*, *Achnatherum thurberianum*, and/or *Lomatium* spp. *Festuca idahoensis* may be present but sub-dominant. Stands have typically burned within the past 10 years.

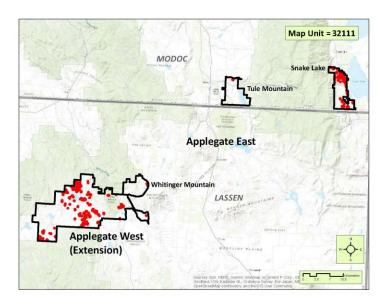
This Association was mapped based on 2019 and 2020 reconnaissance observations, and 2019 classification survey point data.

PHOTOINTERPRETATION SIGNATURE: Late spring-early summer season imagery yields typical upland grass patterns with colors ranging from light tan or beige to medium brown. Texture is smooth but mottled, possibly due to non-native grass components common in this Alliance. The Associations are modeled on elevation and adjacent vegetation. This particular Association generally occurs at elevations below 5500-6000 feet.

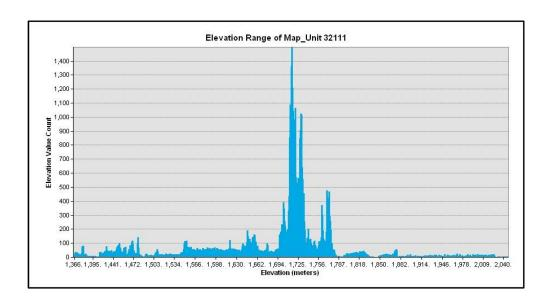
TYPES WITH SIMILAR PHOTOINTERPRETATION SIGNATURES:

- Bromus tectorum Elymus caput-medusae Alliance (22120): Very similar in color, texture, and patterning. Photointerpreters look for disturbance, especially post-fire and scraping, however, these disturbance indicators are at best only partially reliable.
- Festuca idahoensis Pseudoroegneria spicata Association (32112): Modeled at elevations above 5500-6000 feet and by their associated woody vegetation. This Association is more likely to have adjacent woodlands with a component of *Pinus* jeffreyi or Cercocarpus ledifolius than the Association co-dominated with *Poa* secunda.

Pseudoroegneria spicata – Poa secunda Association (32111)

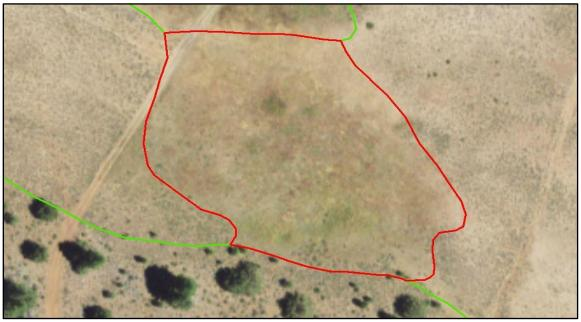


DISTRIBUTION: This Association is common in the central portions of the Applegate Extension, as well as east of Adobe Flat and north of Black Hole, and in northern Said Valley. Many sites are located in the Snake Lake subunit; and one site mapped each in the Tule Mountain and Whitinger Mountain subunits.



Festuca idahoensis – Pseudoroegneria spicata Association (32112)

Idaho fescue – Bluebunch wheatgrass Association



This aerial view shows a fairly uniform stand of Festuca idahoensis, Elymus, and Poa.



The ground photo shows *Festuca idahoensis* in the foreground with a stand of *Pinus ponderosa* and *Juniperus occidentalis* in the background.

Festuca idahoensis – Pseudoroegneria spicata Association (32112)

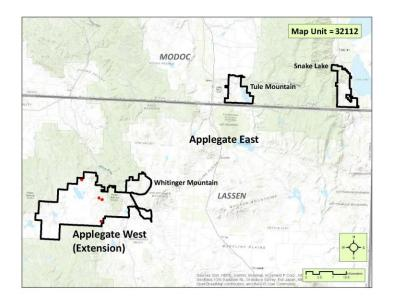
DESCRIPTION: Stands dominated or co-dominated by *Festuca idahoensis* with *Bromus tectorum, Elymus elymoides, Pseudoroegneria spicata*, and/or *Achnatherum thurberianum.* Compared to the *Pseudoroegneria spicata* – *Poa secunda* Grassland Association, stands are generally found on upper slopes on neutral to cooler aspects above 5500 feet.

PHOTOINTERPRETATION SIGNATURE: Similar to the lower elevation *Pseudoroegneria spicata – Poa secunda* Association, but more limited in distribution and smaller stand size. Stands dominated by the tall shrub *Cercocarpus ledifolius* can indicate the presence of this high elevation grassland nearby.

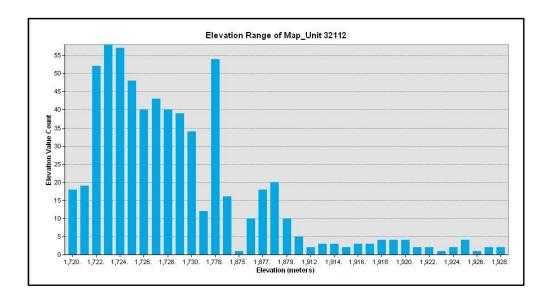
TYPES WITH SIMILAR PHOTOINTERPRETATION SIGNATURES:

• Pseudoroegneria spicata – Poa secunda Association (32111): Not separable based on the imagery alone; it is modeled out at lower elevations where adjacent shrubs are dominated frequently by *Artemisia tridentata* or *A. arbuscula*.

Festuca idahoensis – Pseudoroegneria spicata Association (32112)

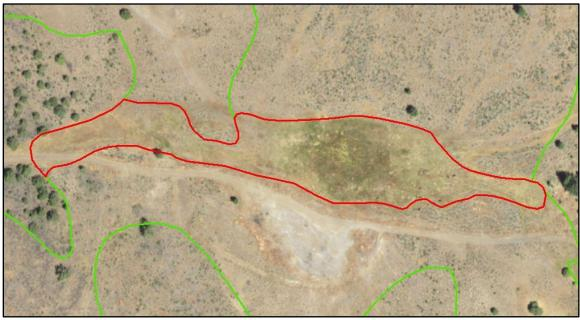


DISTRIBUTION: This Association is infrequently mapped, with four polygons scattered through the central Applegate Extension.



Juncus balticus – Juncus mexicanus Alliance (41370)

Baltic and Mexican rush marshes Alliance



This aerial view shows a broad drainage with *Juncus balticus, Poa, Hordeum brachyantherum*, and *Epilobium* in a grazing rangeland.



Ground view along a meadow, with Juncus balticus in the foreground.

Juncus balticus – Juncus mexicanus Alliance (41370)

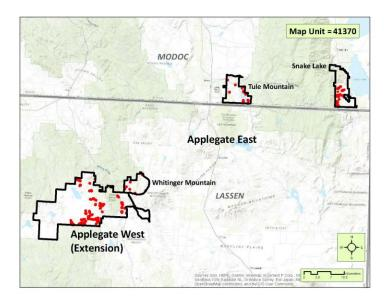
DESCRIPTION: Mapped to the Alliance level in stands that appear to have components of vegetation that may be characteristic of other types.

PHOTOINTERPRETATION SIGNATURE: *Juncus* spp. has a wide range of signature attributes depending on species composition and phenology. Healthy stands with plenty of near-surface water tend to be medium to dark green. Mottling patterns in the stand are the result of variable water presence near the surface. Older late-season and drier stands tend to have either a light green to yellow or orange-brown color patterns. Texture is smooth to slightly mottled. Flooding characteristics tend to favor lateral movement of water and therefore many of the *Juncus* dominated meadows tend to be long and fairly narrow with sloping terrain often near and along the margins of the stand.

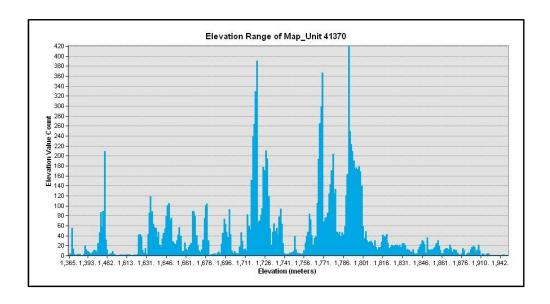
TYPES WITH SIMILAR PHOTOINTERPRETATION SIGNATURES:

Most other meadow types that remain wet through most of the growing season.
The key in mapping this wetland meadow from other types lies in determining the
flooding characteristics described above and the ability to observe them on the
imagery.

Juncus balticus – Juncus mexicanus Alliance (41370)



DISTRIBUTION: Many stands are mapped to the Alliance level, especially in the central and eastern Applegate Extension, a few sites in the western portion of Whitinger Mountain, and east of Horse Mountain in the Snake Lake subunit. In the Tule Mountain subunit, many sites surround West Valley Reservoir and two sites are along the South Fork of the Pit River.



Juncus arcticus var. *balticus* – (var. *mexicanus*) Association (41371) Baltic rush – (Mexican rush) Association



The aerial view shows a late season relatively wet meadow with regenerating juniper/sagebrush toward the upper portions of the image. Some of the juniper saplings are encroaching into the northeastern portion of the meadow.



The aerial view shows a wet meadow dominated by *Juncus* spp. with some *Poa* and vernal pool species.

Juncus arcticus var. balticus – (var. mexicanus) Association (41371)

DESCRIPTION: Juncus (balticus, mexicanus, arcticus) is dominant to co-dominant with Trifolium hybridum, Poa pratensis, Achillea millefolium, and other wetland herbs. If co-dominant with Deschampsia cespitosa then the stand is considered as the Deschampsia cespitosa Association in the Danthonia californica – Deschampsia cespitosa – Camassia quamash Alliance. If co-dominant with Distichlis spicata then the stand is considered as the Distichlis spicata Alliance.

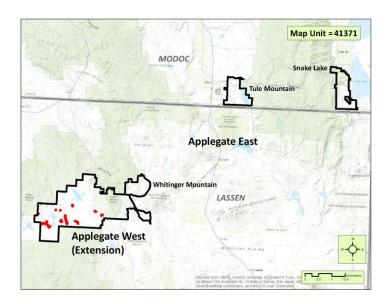
The *Juncus balticus* – *Juncus mexicanus* Association and the closely related Alliance is the most frequently mapped wetland in both the study area.

PHOTOINTERPRETATION SIGNATURE: *Juncus* spp. has a wide range of signature attributes depending on species composition and phenology. Healthy stands with plenty of near-surface water tend to be medium to dark green. Mottling patterns in the stand are the result of variable water presence near the surface. Older late-season and drier stands tend to have either a light green to yellow or orange-brown color patterns. Texture is smooth to slightly mottled. Flooding characteristics tend to favor lateral movement of water and therefore many of the *Juncus* dominated meadows tend to be long and fairly narrow with sloping terrain often near and along the margins of the stand.

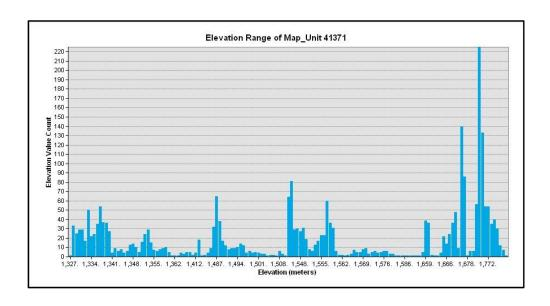
TYPES WITH SIMILAR PHOTOINTERPRETATION SIGNATURES:

Most other meadow types that remain wet through most of the growing season.
The key in mapping this wetland meadow from other types lies in determining the
flooding characteristics described above and the ability to observe them on the
imagery.

Juncus arcticus var. balticus - (var. mexicanus) Association (41371)

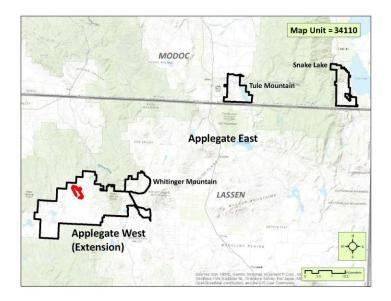


DISTRIBUTION: This Association is found in lower elevations below 5500 feet. It is only mapped along drainages in the Applegate Extension, including Sheep Valley, Indian Creek, and Long Flat.

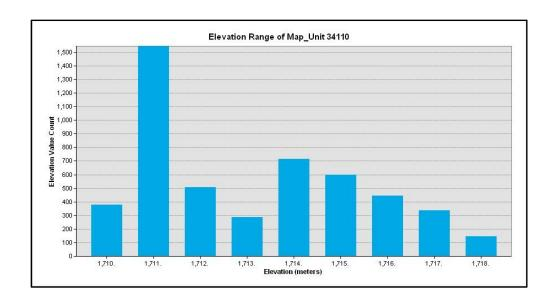


Lotus unifoliolatus Provisional Alliance (34110)

DESCRIPTION: Small moist meadow stands dominated by the conspicuous trifoliate, hairy-leafed, pink-flowered, annual *Lotus unifoliolatus* (*Lotus purshianus*; *Acmispon americanus*).



DISTRIBUTION: Stands of this Alliance were infrequently mapped in the study area, based on field information. It was mapped as a narrow band along the margins of Silva Flat Reservoir in the Applegate Extension. Environmental correlates and/or photointerpretation signature attributes cannot reliably be established for this project.



Navarretia leucocephala ssp. minima – Plagiobothrys cusickii Alliance (44210)

Little white Navarretia – Cusick's popcorn flower vernal pools Alliance



The aerial view shows a wet meadow with open water dominated by *Eleocharis, Juncus, Plagiobothrys,* and other vernal pool indicators.



The aerial view depicts series of small vernal pools described by a Relevé sample around the margins of Steep Post Reservoir.

Navarretia leucocephala ssp. minima – Plagiobothrys cusickii Alliance (44210)

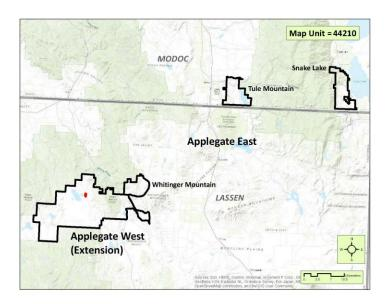
DESCRIPTION: Stands, in peak phenology, contain several genera typical of seasonal or ephemeral wetlands of the Great Basin, from montane eastern California, to eastern Oregon, and eastern Washington. Settings include vernally saturated or flooded flats and smaller vernal pools. The key species include *Navarretia leucocephala*, *Muhlenbergia richardsonis*, *Polygonum aviculare*, and/or *Downingia bacigalupii*.

PHOTOINTERPRETATION SIGNATURE: Characteristic of early season drying, most stands tend to have a light beige or light to medium tan signature with a smooth to slightly mottled texture.

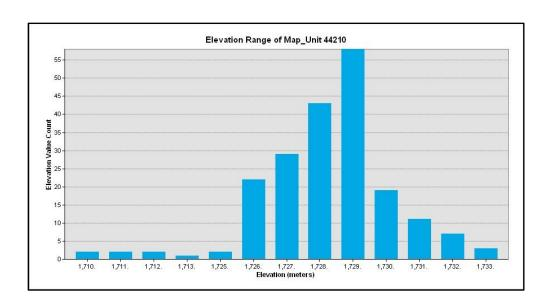
TYPES WITH SIMILAR PHOTOINTERPRETATION SIGNATURES:

 Other meadow types in the Oregon-Washington-British Columbia Vernal Pool Group or the Californian Vernal Pool Group.

Navarretia leucocephala ssp. minima – Plagiobothrys cusickii Alliance (44210)



DISTRIBUTION: Stands of this Alliance were infrequently mapped in the study area, based on field information. Stands area located near Dillon Lake in the Applegate Extension. Environmental correlates and/or photointerpretation signature attributes cannot reliably be established for this project.

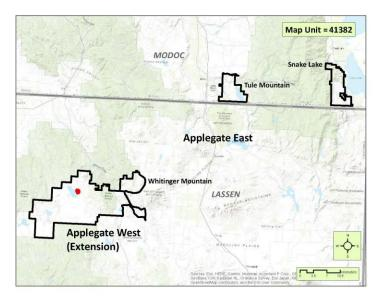


Taraxia tanacetifolia – Iva axillaris Provisional Association (41382)

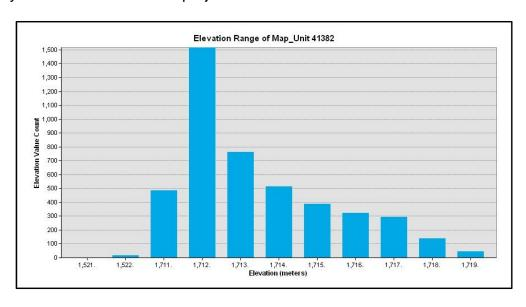
Tansy leaf evening primrose – Povertyweed Association

DESCRIPTION: Taraxia tanacetifolia and/or Iva axillaris dominate to co-dominate with other Great Basin vernal pool species such as Polygonum aviculare, Psilocarphus brevissimus, and/or Muhlenbergia richardsonis.

Stands were mapped based field information, and GIC vegetation database edge-match polygons along the margins of the study area.



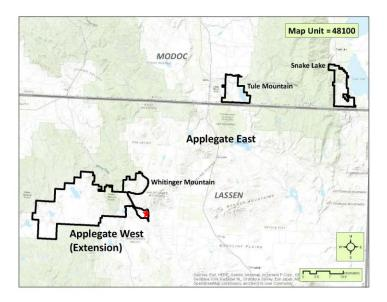
DISTRIBUTION: Only two polygons were mapped in the study area, one in the Applegate Extension where most of Dillon Lake was mapped as this type, which was dry at the time of the imagery; and on the Likely Tablelands in the Tule Mountain subunit. Environmental correlates and/or photointerpretation signature attributes cannot reliably be established for this project.



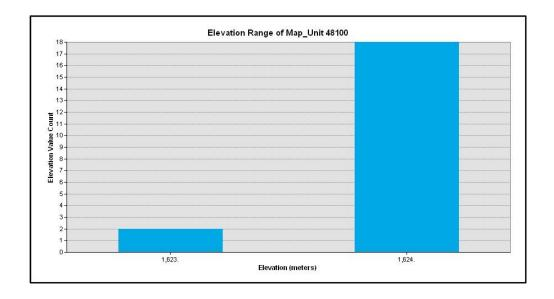
North American Desert Alkaline – Saline Marsh & Playa Group (48100)

DESCRIPTION: Stands composed largely of short to tall perennial grasses and/or graminoids associated with alkaline and/or heavy soils of large basins, playas, or flats.

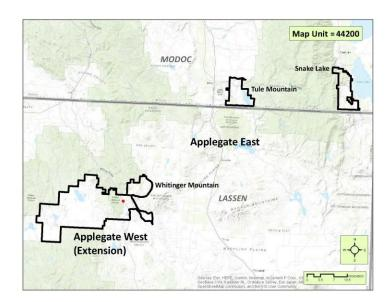
Mapping represents sparsely vegetated playas.



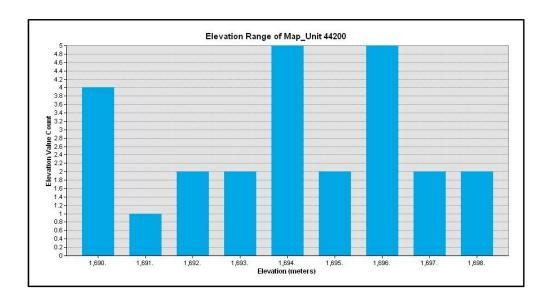
DISTRIBUTION: One small polygon was mapped at 5400 feet, in Dry Valley along the southeastern edge of the Applegate Extension.



Oregon – Washington – British Columbia Vernal Pool Group (44200)

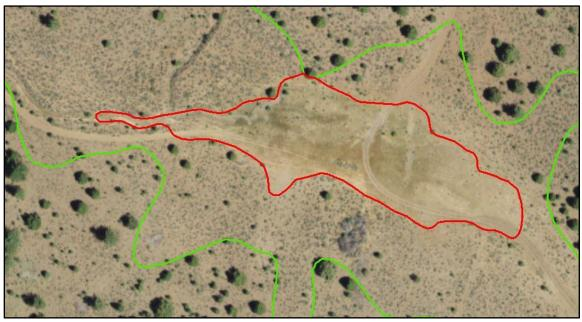


DISTRIBUTION: One stand was mapped at the Group level, southwest of Wing Reservoir, because the Alliance was not discernible from the imagery. Environmental correlates and/or photointerpretation signature attributes cannot reliably be established for this project.



Poa secunda – Muhlenbergia richardsonis – Carex douglasii Alliance (41380)

Pine bluegrass – Mat muhly – Douglas' sedge moist meadow Alliance



The aerial view shows a dry meadow consisting of *Carex douglasii*, *Muhlenbergia richardsonis*, and *Poa secunda*.



Extensive dry meadow with *Carex douglasii* in the foreground, Note *Artemisia cana* lightly scattered.

Poa secunda – Muhlenbergia richardsonis – Carex douglasii Alliance (41380)

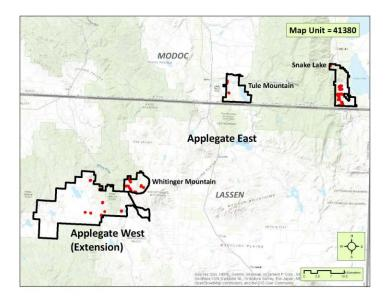
DESCRIPTION: Stands without strong representatives from either the Californian or Eastern Oregon/Washington Vernal Pool Groups, but species more widespread and typical of slightly alkaline western interior seasonal wetlands such as *Muhlenbergia* spp., *Carex douglasii, Poa secunda* (moist meadow ecotypes), and *Taraxia tanacetifolia*.

PHOTOINTERPRETATION SIGNATURE: Colors are intermediate between those of the ephemeral and vernally drying meadows and meadows that are wet through the growing season. Their modal color trends tan or light beige (indicating dryness) but can have numerous light green inclusions indicative of late season moisture. Their flooding regime is more like those where *Juncus* spp. dominates in that they are adjacent to sloping land where water seeps or migrates into the lower wetland.

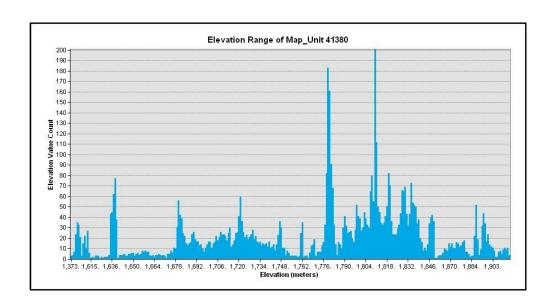
TYPES WITH SIMILAR PHOTOINTERPRETATION SIGNATURES:

- Juncus balticus Juncus mexicanus Alliance (4137): Stands in this Alliance are in similar settings but are wetter and yield more of a medium to dark green signature.
- Vernal pool groups: Meadows in these groups tend to dry in late spring around swales or ephemeral lake margins. Image color indicate drier conditions, with no visible green colors shown on the imagery.

Poa secunda – Muhlenbergia richardsonis – Carex douglasii Alliance (41380)



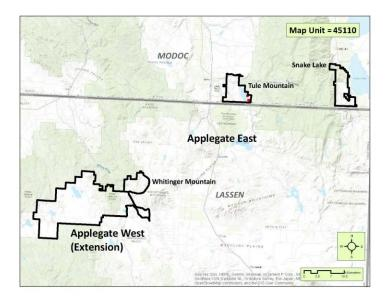
DISTRIBUTION: Stands of this Alliance are mapped in the Snake Lake subunit east of the Warner Mountains on an ephemeral lake east of Sworinger Reservoir, and on dry meadows north of that same reservoir. It is also mapped in long narrow meadow settings east of Spooner Trough in the Whitinger Mountain subunit, and several sites in the eastern half of the Applegate Extension. Two polygons are mapped in the Tule Mountain subunit.



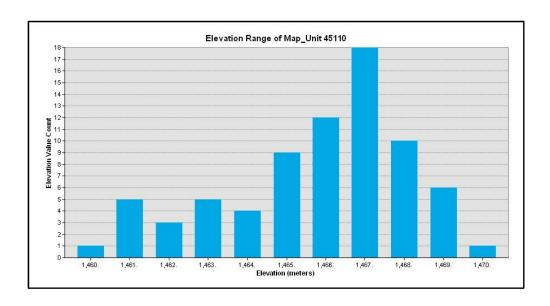
Typha domingensis – Typha latifolia – Typha angustifolia Alliance (45110)

Cattail marshes Alliance

DESCRIPTION: Wetlands (ponds, ditches, lake margins) dominated by *Typha* species.



DISTRIBUTION: Two polygons of this Alliance were mapped in the study area, as two narrow stands in canyons just east of the West Valley Reservoir. Environmental correlates and/or photointerpretation signature attributes cannot reliably be established for this project.



Vancouverian – Rocky Mountain Montane Wet Meadow & Marsh Group (41300)



The aerial imagery depicts a small relatively wet meadow in peak phenology similar to the ground photo below.



The ground view depicts dense herbaceous cover. Based on the ground data, the meadow is dominated by *Eleocharis, Deschampsia, Trifolium, and Ranunculus.*

Vancouverian – Rocky Mountain Montane Wet Meadow & Marsh Group (41300)

DESCRIPTION: Stands occurring in flooded, wet, moist, or saturated meadows, stream-sides, springs, or swales. Water is usually fresh and not strongly alkaline or salty. This is a large group that encompasses stands that hold moisture in the soil until mid to late summer, or stands that dry out before mid-summer. Dominated by wet meadow sedges, rushes, and grasses.

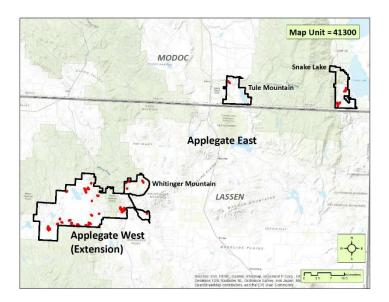
This is the most frequently mapped Group in the study area. It is mapped where the photointerpreters are reasonably certain of the flooding mechanisms (not vernal, ephemeral or evaporating). Beyond that, there are rarely any distinct color patterns that can be used to identify Alliances or Associations within the Group.

PHOTOINTERPRETATION SIGNATURE: Stands are more often linear or linear-trending than not. Most meadows are bounded by some topography along or near the meadow edges. Color patterning ranges from light yellow-green to dark green, often with a high degree of variability in one polygon.

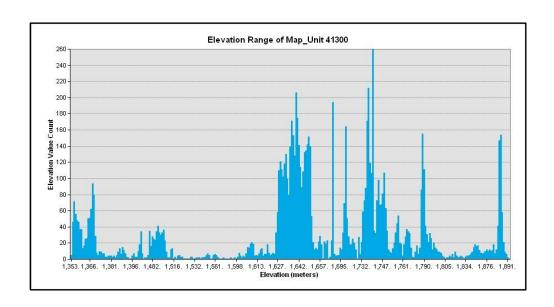
TYPES WITH SIMILAR PHOTOINTERPRETATION SIGNATURES:

 Unidentified vegetation in non-vernal meadows that are indiscernible at the Alliance or Association levels of the hierarchy can in many cases be defined to this particular group.

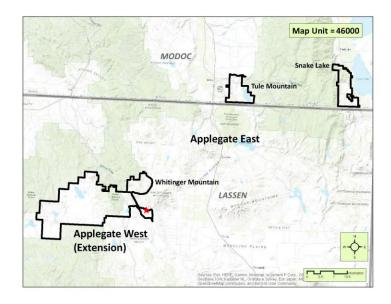
Vancouverian – Rocky Mountain Montane Wet Meadow & Marsh Group (41300)



DISTRIBUTION: Stands of this Group are found in all the subunits. They are mapped around Silva Flat, north of Said Valley Reservoir, and in narrow stream bottoms north and west of Corral Valley and near Acre Foot Reservoir, of the Applegate Extension. A few stands are mapped on the north side of Sworinger Reservoir, as well as other sites in Snake Lake subunit. Additional polygons are mapped in a few locations in the Tule Mountain and Whitinger Mountain subunits.

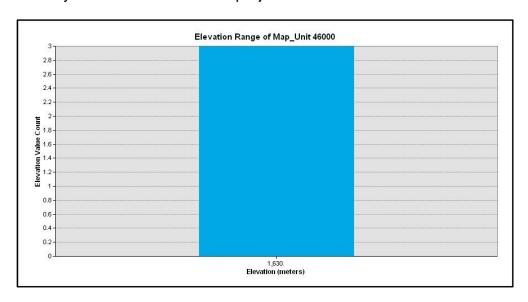


Western North American Ruderal Marsh, Wet Meadow & Shrubland Macrogroup (46000)



DESCRIPTION: Stands dominated by larger non-native perennial pasture grasses (including *Phalaris arundinacea*, *Phleum pratense*, *Poa pratensis*, *Agrostis gigantea*).

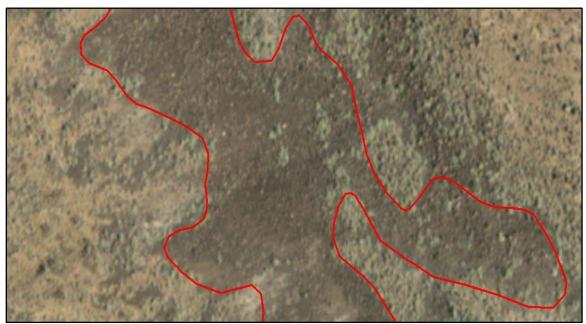
DISTRIBUTION: These stands were mapped at the Macrogroup level because the Alliance was not discernible from the imagery and from edge-match to GIC vegetation database. Environmental correlates and/or photointerpretation signature attributes cannot reliably be established for this project.



Sparse Vegetation

Columbia Plateau cliff, scree and rock Mapping Unit (61100)

Columbia Plateau cliff, scree and rock Mapping Unit (61100)



The aerial view shows a steep scree slope on slopes above Lower Alkaline Lake; *Artemisia tridentata* lines the margins of the scree in dense narrow strips.



The ground view depicts a steep sparsely vegetated surface of larger cobbles and boulders below the finer scree upslope.

Columbia Plateau cliff, scree and rock Mapping Unit (61100)

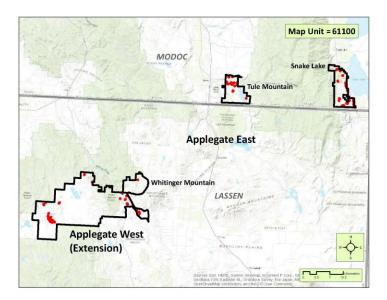
DESCRIPTION: Stands are on steep slopes, rock outcrops or cliff faces where there is very little soil for plants to inhabit and therefore, living vegetation is very sparse, not evenly distributed, and does not meet the minimum cover required to fit any of the tree, shrub, or herbaceous vegetation types listed above.

PHOTOINTERPRETATION SIGNATURE: Usually mapped where overall vegetative cover is less than 3-4%. Settings include differing formations of rocky substrate including talus, scree, rock outcroppings, and cliff-escarpments.

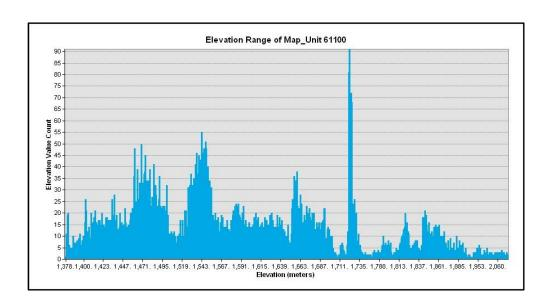
TYPES WITH SIMILAR PHOTOINTERPRETATION SIGNATURES:

• Sparse vegetation that is slightly above 3-4% cover, over rocky substrate; includes sparse stands of *Holodiscus*, *Prunus* spp., or other types occurring on rocky substrate.

Columbia Plateau cliff, scree and rock Mapping Unit (61100)



DISTRIBUTION: Occurs throughout the study area, including a cluster of scree slopes on the upper slopes of Indian Mountain just south of the Coyote Reservoir; sites scattered along a northwest-southeast trend from the South Knob area to Dry Valley; and sites just above the South Fork of the Pit River east of Likely. In addition, numerous scree slopes occur on the lower slopes of the Warner Mountains east of Lower Alkali Lake in the Surprise Valley.

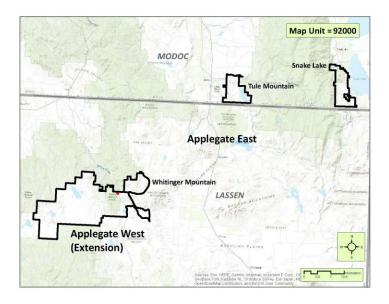


Miscellaneous Classes

Agriculture (92000)
Woody Agriculture (orchards, vineyards) (92100)
Non-woody Row and Field Agriculture (92200)
Irrigated Pastures (92300)
Built-up & Urban Disturbance (93000)
Anthropogenic Areas of Little or No Vegetation (93200)
Water (98000)
Perennial Stream Channel (Open Water) (98010)
Small Earthen-Dammed Ponds & Natural Lakes (98030)

Agriculture (92000)

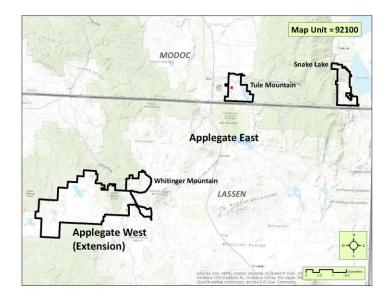
DESCRIPTION: The Agriculture map unit includes land used primarily for the production of food, fiber, and livestock. For this project, only one agriculture related polygon was mapped at this generalized level, a small holding corral along State Highway139 just north of Wing Reservoir in the Applegate study. The generic map unit (92000) was applied to this polygon where specific agricultural use cannot be determined with existing imagery (e.g., plots of land in an agricultural area that were previously used as orchard but have been cleared with no obvious land use on the base imagery). It is also used to describe field plantings where it is not evident that the site is a nursery but is covered with linear patterns of plastic. Finally, it can be used for miscellaneous types such as corrals and stables.



DISTRIBUTION: One site is mapped off State Highway 139 (west side) about ½ mile south of Forest Service Road 36N04, in the Applegate Extension.

Woody Agriculture (orchards, vineyards) (92100)

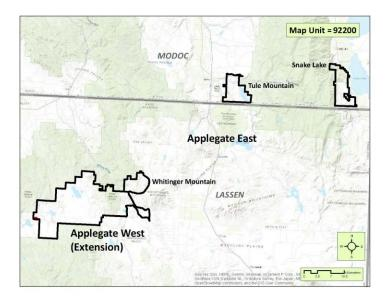
DESCRIPTION: Woody agriculture consists of commercially productive tree, bush, and vine crops. This class includes orchards, vineyards, etc. active within the five-year set of imagery prior to the base imagery. The only example mapped in the study is a partially abandoned cold season deciduous crops (unknown type). This class remains valid for abandoned orchards until the trees are removed.



DISTRIBUTION: One site is mapped about 1 mile south of County Road 64 east of County Road 66 on a small dirt road leading south to the West Valley Reservoir, in the Tule Mountain subunit.

Non-woody Row and Field Agriculture (92200)

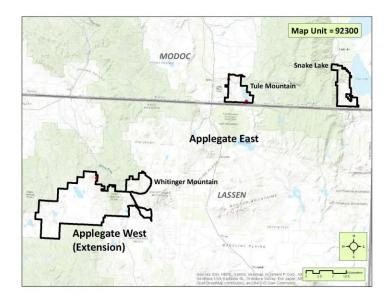
DESCRIPTION: This class of agriculture consists of annual non-woody row and field crops. Croplands include cultivated, in crop, harvested, fallow, or temporarily idle land. Fields lay fallow for at least one season within the year. Croplands idle for more than five years are designated with a natural vegetation class. The one example is most likely a grain feed crop near the Indian Creek drainage on the western portion of the study area, in the eastern end of the Dixie Valley.



DISTRIBUTION: One site is mapped about 2 ½ miles east of the Dixie Ranch in the Applegate Extension.

Irrigated Pastures (92300)

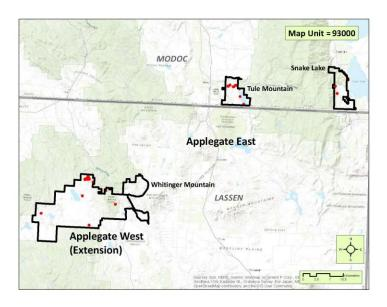
DESCRIPTION: This class of agriculture consists of annual non-woody herbaceous crops that are used for grazing purposes. In the Modoc-Lassen study area, this category is used primarily for pasturelands that are irrigated during the growing season. Water is diverted from small streams that are channeled into ditches and flumes that parallel the contours of the landscape. Herbaceous cover may consist of *Lolium* spp., *Phleum* spp., *Trifolium* spp., alfalfa, or other species used for feed. In most settings, these grazing lands are mapped when the landscape is currently under irrigation. Emergent shrubs including *Ericameria nauseosa*, or *Rosa* spp. can occur in cover as high as 3 to 5 percent.



DISTRIBUTION: One stand is located along Forest Service Road 37N42 south of Indian Springs in the Applegate Extension. In the Tule Mountain subunit two sites were mapped, one along the South Fork of the Pit River and one at West Valley Ranch.

Built-up & Urban Disturbance (93000)

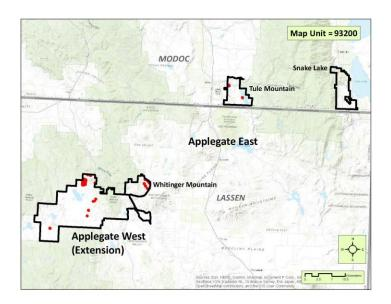
DESCRIPTION: Built-up areas include permanent and semi-permanent structures that are occupied/used or abandoned. Built-up areas can include residential, commercial and services, industrial, and transportation uses, as well as their associated disturbed lands. Areas under construction are also included. Associated impervious surfaces such as parking lots and playgrounds are normally included in the built-up area. Small areas of naturally occurring vegetation may be included in the built-up area. Examples are scattered across all study areas and primarily consist of ranches, small residences, open pit mines, and major highways.



DISTRIBUTION: These sites are typically ranches or residences, located at scattered sites within the Applegate Extension, along the South Fork of the Pit River and at the West Valley Reservoir in the Tule Mountain subunit, and in the Snake Lake subunit.

Anthropogenic Areas of Little or No Vegetation (93200)

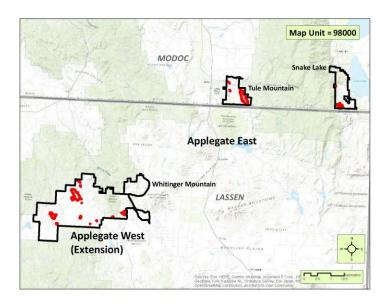
DESCRIPTION: Anthropogenically cleared areas contain less than 2 percent vegetative cover and have been cleared by human impact. These areas can be temporal in nature and are based on the project base imagery timeframe. Surfaces are generally permeable and can either be covered by fill dirt from another source or contain the original soil and/or substrate layer. Small remnant impervious pavement surfaces can make up a portion of the site. Examples include areas which have recently been cleared for construction, demolition sites which have most of their impervious surface removed. In the Modoc-Lassen study area, most of the examples are of recent juniper removal which are totally denuded of vegetation and often have piles of cut juniper throughout. They generally don't contain permanent structures. Examples are scattered across all of the study areas except east of the Warner Mountains.



DISTRIBUTION: A number of scattered sites are mapped in the Tule Mountain, Whitinger Mountain, and Applegate Extension subunits.

Water (98000)

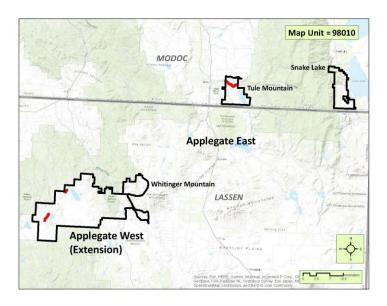
DESCRIPTION: The Water map unit includes open water bodies, either natural or artificially created, that may or may not contain water at the time of the project base imagery. For this project, water was further broken down into two categories: perennial stream channels (9801) and small earthen-dammed ponds and naturally occurring lakes (9803). However, in this project the more generalized 9800 code is applied to artificially created water bodies containing water supplied from sources other than the watershed upslope from the mapped feature. Examples in this study include the larger reservoirs.



DISTRIBUTION: Water bodies are widely scattered throughout all of the study areas, except Whitinger Mountain subunit. The largest water bodies are Sworinger Reservoir, West Valley Reservoir, Silva Flat Reservoir, Said Valley Reservoir, and Coyote Reservoir.

Perennial Stream Channel (Open Water) (98010) App1 AGW2

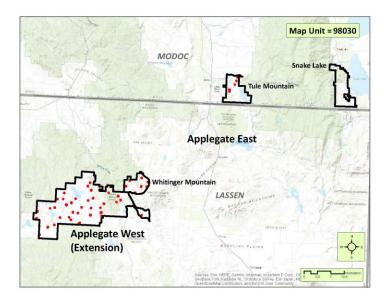
DESCRIPTION: The Perennial Stream Channel map unit consists of stream channels in which water is present during all or most of the year. This category may also include temporarily exposed flats adjacent to the main channel. This sparsely vegetated category is mapped when riparian vegetation comprises less than 8 to 10 percent cover. Water must be present over most of the polygon on all image datasets. Temporarily exposed flats and channels can be visible during several weeks of the year or during longer periods in seasons with below-average rainfall.



DISTRIBUTION: Examples include the South Fork of the Pit River, along with portions of Coyote and Juniper Creeks,

Small Earthen-Dammed Ponds & Natural Lakes (98030)

DESCRIPTION: This class includes perennial or seasonally flooded water bodies, either occurring naturally in the landscape or impounded by earthen dams that receive their water completely from the upstream watershed. Most of these features are seasonal and become completely dry usually in the late summer to early fall. Bermed ponds in agricultural areas are not included.



DISTRIBUTION: These types of water bodies are widely scattered throughout most of the study area, especially the Applegate Extension, and the Whitinger Mountain and Tule Mountain subunits.

APPENDIX C: Summaries of Acreage and Polygon Count by Map Unit

Three tables are presented on the following pages. The first table lists each of the map units occurring in the final database of the current Applegate project, in numerical order by code value. The number of polygons is presented, followed by four columns relating to area: the total area covered by the map unit in the study area expressed in hectares; total area in acres; the percent of the total study area mapped as the given map unit; and the map unit's average polygon size in acres. The second table is identical to the first, except the map units are presented in alphabetical order. The third table lists the map units in order by total area from highest to lowest.

Table C-1: Map Unit Acreage, Listed Numerically

Map Unit	Map Unit Description	# of Polygons	Total Area (hectares)	Total Area (acres)	% of Total Area	e Polygo n Size (ac.)
11110	Abies concolor Alliance	24	71.7	177.3	0.2%	7.4
11111	Abies concolor - Pinus ponderosa / Amelanchier alnifolia Association	13	75.3	186.0	0.2%	14.3
12110	Populus tremuloides Alliance	15	6.2	15.4	0.0%	1.0
12111	Populus tremuloides / Symphoricarpos rotundifolius Association	2	3.8	9.3	0.0%	4.7
13110	Populus trichocarpa Alliance	7	3.1	7.6	0.0%	1.1
14111	Pinus ponderosa – Juniperus occidentalis / Artemisia tridentata – Purshia tridentata Association	14	76.9	189.9	0.2%	13.6
14112	Pinus (jeffreyi, ponderosa) / (Ceanothus prostratus – Purshia tridentata) Association	81	2,440.0	6,029.0	7.1%	74.4
14120	Pinus ponderosa / Shrub Understory Alliance	55	281.6	695.9	0.8%	12.7
15123	Pinus ponderosa / Arctostaphylos patula – Purshia tridentata Association	7	43.2	106.7	0.1%	15.2
15124	Pinus jeffreyi / Artemisia tridentata ssp. vaseyana / Festuca idahoensis Association	163	1,780.8	4,400.3	5.2%	27.0

Table C-1: Map Unit Acreage, Listed Numerically

Map Unit	Map Unit Description	# of Polygons	Total Area (hectares)	Total Area (acres)	% of Total Area	e Polygo n Size (ac.)
16110	Juniperus occidentalis Alliance	44	95.7	236.4	0.3%	5.4
	Juniperus occidentalis / (Poa secunda – Festuca idahoensis –					
16115	Pseudoroegneria spicata) Association	125	1,585.9	3,918.8	4.6%	31.4
	Juniperus occidentalis – (Pinus jeffreyi – Pinus ponderosa) /					
16117	Cercocarpus ledifolius Association	285	2,979.1	7,361.3	8.7%	25.8
16118	Juniperus occidentalis / Artemisia arbuscula / Poa secunda Association	421	8,394.7	20,743.1	24.5%	49.3
	Juniperus occidentalis / Artemisia tridentata – Purshia tridentata					
16119	Association	337	3,419.3	8,448.9	10.0%	25.1
16210	Cercocarpus ledifolius Alliance	4	12.3	30.5	0.0%	7.6
	Cercocarpus ledifolius – Artemisia tridentata ssp. vaseyana					
16211	Association	167	611.6	1,511.4	1.8%	9.1
16212	Cercocarpus ledifolius Association	89	273.5	675.9	0.8%	7.6
22111	Ericameria nauseosa Association	12	25.8	63.8	0.1%	5.3
22112	Ericameria nauseosa / Bromus tectorum Association	27	42.3	104.6	0.1%	3.9

Table C-1: Map Unit Acreage, Listed Numerically

Map Unit	Map Unit Description	# of Polygons	Total Area (hectares)	Total Area (acres)	% of Total Area	e Polygo n Size (ac.)
22120	Bromus tectorum – Elymus caput-medusae Alliance	4	9.3	23.1	0.0%	5.8
22121	Bromus tectorum Association	88	468.9	1,158.8	1.4%	13.2
22122	Elymus caput-medusae Provisional Association	48	528.5	1,305.9	1.5%	27.2
22211	Artemisia arbuscula / Poa secunda Association	341	3,029.3	7,485.4	8.9%	22.0
22213	Artemisia arbuscula / Bromus spp. – Elymus caput-medusae Association	68	565.4	1,397.0	1.7%	20.5
22214	Artemisia arbuscula – Eriogonum (microthecum, sphaerocephalum) Association	6	142.8	352.9	0.4%	58.8
22231	Eriogonum sphaerocephalum / Poa secunda Association	31	144.4	356.7	0.4%	11.5
22310	Artemisia tridentata Alliance	11	133.4	329.5	0.4%	30.0
22311	Artemisia tridentata / Distichlis spicata Provisional Association	1	19.7	48.7	0.1%	48.7
22313	Artemisia tridentata Association	96	999.6	2,469.9	2.9%	25.7
22317	Artemisia tridentata – (Ericameria nauseosa) / Bromus tectorum Association	162	924.2	2,283.6	2.7%	14.1

Table C-1: Map Unit Acreage, Listed Numerically

Map Unit	Map Unit Description	# of Polygons	Total Area (hectares)	Total Area (acres)	% of Total Area	e Polygo n Size (ac.)
22320	Artemisia tridentata ssp. vaseyana Alliance	1	8.7	21.6	0.0%	21.6
	Artemisia tridentata ssp. vaseyana – Symphoricarpos oreophilus /					
22321	Bromus carinatus Association	37	75.5	186.5	0.2%	5.0
22322	Symphoricarpos oreophilus Association	12	14.7	36.4	0.0%	3.0
22323	Artemisia tridentata ssp. vaseyana / Festuca idahoensis Association	197	1,056.3	2,610.2	3.1%	13.2
22330	Purshia tridentata – Artemisia tridentata Alliance	1	0.8	2.0	0.0%	2.0
	Purshia tridentata – Artemisia tridentata / Achnatherum hymenoides					
22333	Association	1	5.5	13.6	0.0%	13.6
22335	Purshia tridentata – Artemisia tridentata Association	85	1,091.3	2,696.6	3.2%	31.7
24111	Chrysothamnus viscidiflorus Association	10	111.4	275.2	0.3%	27.5
31100	Western North American Montane Scrub Group	1	0.6	1.5	0.0%	1.5
31110	Ceanothus velutinus Alliance	1	1.9	4.6	0.0%	4.6
31111	Ceanothus velutinus Association	6	7.9	19.6	0.0%	3.3

Table C-1: Map Unit Acreage, Listed Numerically

Map Unit	Map Unit Description	# of Polygons	Total Area (hectares)	Total Area (acres)	% of Total Area	e Polygo n Size (ac.)
	Ceanothus velutinus – Prunus emarginata – Artemisia tridentata	_			2 22/	
31112	Association	4	8.8	21.8	0.0%	5.4
31121	Prunus emarginata Association	18	15.2	37.6	0.0%	2.1
31131	Arctostaphylos patula Association	2	2.8	6.9	0.0%	3.5
31132	Arctostaphylos patula – Ceanothus velutinus Association	1	0.4	1.1	0.0%	1.1
32110	Festuca idahoensis – Pseudoroegneria spicata – Poa secunda Alliance	28	102.9	254.2	0.3%	9.1
32111	Pseudoroegneria spicata – Poa secunda Association	139	475.5	1,174.9	1.4%	8.5
32112	Festuca idahoensis – Pseudoroegneria spicata Association	4	6.4	15.9	0.0%	4.0
32120	Elymus smithii Stands	1	4.5	11.1	0.0%	11.1
34110	Lotus unifoliolatus Provisional Alliance	2	49.5	122.3	0.1%	61.2
	Rocky Mountain – Great Basin Lowland – Foothill Riparian Shrubland					
41100	Group	1	1.0	2.6	0.0%	2.6
41110	Artemisia cana Alliance	1	0.2	0.4	0.0%	0.4

Table C-1: Map Unit Acreage, Listed Numerically

Map Unit	Map Unit Description	# of Polygons	Total Area (hectares)	Total Area (acres)	% of Total Area	e Polygo n Size (ac.)
4444	Artemisia cana (ssp. bolanderi, ssp. viscidula) / Poa secunda	10	40.0	420.0	0.40/	6.4
41111	Association	19	48.9	120.9	0.1%	6.4
41120	Salix exigua Alliance	23	21.3	52.7	0.1%	2.3
41130	Prunus virginiana Alliance	17	12.4	30.5	0.0%	1.8
41131	Prunus virginiana / Symphoricarpos rotundifolius Association	5	10.3	25.4	0.0%	5.1
41210	Betula occidentalis Alliance	5	7.7	19.1	0.0%	3.8
	Vancouverian – Rocky Mountain Montane Wet Meadow & Marsh					
41300	Group	50	93.3	230.5	0.3%	4.6
41331	Deschampsia cespitosa Association	1	1.6	4.0	0.0%	4.0
41370	Juncus balticus – Juncus mexicanus Alliance	109	146.5	362.0	0.4%	3.3
41371	Juncus arcticus var. balticus – (var. mexicanus) Association	17	26.7	65.9	0.1%	3.9
41380	Poa secunda – Muhlenbergia richardsonis – Carex douglasii Alliance	43	62.5	154.4	0.2%	3.6
41382	Taraxia tanacetifolia – Iva axillaris Provisional Association	2	44.8	110.6	0.1%	55.3

Table C-1: Map Unit Acreage, Listed Numerically

Map Unit	Map Unit Description	# of Polygons	Total Area (hectares)	Total Area (acres)	% of Total Area	e Polygo n Size (ac.)
43110	Salix lasiolepis Alliance	1	0.2	0.4	0.0%	0.4
43111	Salix lasiolepis – Rosa woodsii / Mixed Herbs Association	12	6.9	17.0	0.0%	1.4
43120	Salix boothii – Salix geyeriana – Salix lutea Alliance	1	0.1	0.2	0.0%	0.2
43121	Salix lucida / Poa pratensis Association	4	4.2	10.3	0.0%	2.6
43132	Rosa woodsii Association	1	0.2	0.6	0.0%	0.6
44100	Californian Vernal Pool Group	8	65.3	161.5	0.2%	20.2
44110	Eleocharis (acicularis, macrostachya) Alliance	6	3.3	8.1	0.0%	1.4
44111	Eleocharis macrostachya Provisional Association	6	26.4	65.2	0.1%	10.9
44200	Oregon-Washington-British Columbia Vernal Pool Group	1	0.2	0.6	0.0%	0.6
44210	Navarretia leucocephala ssp. minima – Plagiobothrys cusickii Alliance	3	2.0	5.0	0.0%	1.7
45100	Arid West Interior Freshwater Marsh Group	1	0.5	1.2	0.0%	1.2
45110	Typha domingensis – Typha latifolia – Typha angustifolia Alliance	2	0.7	1.7	0.0%	0.9

Table C-1: Map Unit Acreage, Listed Numerically

Map Unit	Map Unit Description	# of Polygons	Total Area (hectares)	Total Area (acres)	% of Total Area	e Polygo n Size (ac.)
46000	Western North American Ruderal Marsh, Wet Meadow & Shrubland		0.0	0.1	0.00/	0.0
46000	Macrogroup	2	0.0	0.1	0.0%	0.0
47111	Sarcobatus vermiculatus – Artemisia tridentata Association	1	0.2	0.6	0.0%	0.6
48100	North American Desert Alkaline-Saline Marsh & Playa Group	1	0.2	0.5	0.0%	0.5
48110	Distichlis spicata Alliance	3	31.2	77.0	0.1%	25.7
48121	Elymus cinereus Association	1	0.5	1.3	0.0%	1.3
61100	Columbia Plateau cliff, scree and rock mapping unit	85	74.8	184.9	0.2%	2.2
92000	Agriculture (within the current 5-year cycle)	1	0.6	1.5	0.0%	1.5
92100	Woody Agriculture (orchards, vineyards)	1	0.3	0.8	0.0%	0.8
92200	Non-woody Row and Field Agriculture	1	13.6	33.6	0.0%	33.6
92300	Irrigated Pastures	3	20.4	50.3	0.1%	16.8
93000	Built-up & Urban Disturbance	24	52.2	128.9	0.2%	5.4
93200	Anthropogenic Areas of Little or No Vegetation	19	115.7	285.9	0.3%	15.0

Table C-1: Map Unit Acreage, Listed Numerically

Map Unit	Map Unit Description	# of Polygons	Total Area (hectares)	Total Area (acres)	% of Total Area	e Polygo n Size (ac.)
98000	Water	26	1,074.5	2,655.0	3.1%	102.1
98010	Perennial Stream Channel (Open Water)	3	10.2	25.2	0.0%	8.4
98030	Small Earthen-dammed Ponds & Natural Lakes	58	16.7	41.3	0.0%	0.7
	Totals	3,867	34,227.3	84,574.5	100.0%	21.9

Table C-2: Map Unit Acreage, Listed Alphabetically

Map Unit	Map Unit Description	# of Polygons	Total Area (hectares)	Total Area (acres)	% of Total Area	Average Polygon Size (ac.)
11111	Abies concolor - Pinus ponderosa / Amelanchier alnifolia Association	13	75.3	186.0	0.2%	14.3
11110	Abies concolor Alliance	24	71.7	177.3	0.2%	7.4
92000	Agriculture (within the current 5-year cycle)	1	0.6	1.5	0.0%	1.5
93200	Anthropogenic Areas of Little or No Vegetation	19	115.7	285.9	0.3%	15.0
31132	Arctostaphylos patula – Ceanothus velutinus Association	1	0.4	1.1	0.0%	1.1
31131	Arctostaphylos patula Association	2	2.8	6.9	0.0%	3.5
45100	Arid West Interior Freshwater Marsh Group	1	0.5	1.2	0.0%	1.2
22214	Artemisia arbuscula – Eriogonum (microthecum, sphaerocephalum) Association	6	142.8	352.9	0.4%	58.8
22213	Artemisia arbuscula / Bromus spp. – Elymus caput-medusae Association	68	565.4	1,397.0	1.7%	20.5
22211	Artemisia arbuscula / Poa secunda Association	341	3,029.3	7,485.4	8.9%	22.0
41111	Artemisia cana (ssp. bolanderi, ssp. viscidula) / Poa secunda Association	19	48.9	120.9	0.1%	6.4
41110	Artemisia cana Alliance	1	0.2	0.4	0.0%	0.4

Table C-2: Map Unit Acreage, Listed Alphabetically

Map Unit	Map Unit Description	# of Polygons	Total Area (hectares)	Total Area (acres)	% of Total Area	Average Polygon Size (ac.)
	Artemisia tridentata – (Ericameria nauseosa) / Bromus tectorum					
22317	Association	162	924.2	2,283.6	2.7%	14.1
22311	Artemisia tridentata / Distichlis spicata Provisional Association	1	19.7	48.7	0.1%	48.7
22310	Artemisia tridentata Alliance	11	133.4	329.5	0.4%	30.0
22313	Artemisia tridentata Association	96	999.6	2,469.9	2.9%	25.7
	Artemisia tridentata ssp. vaseyana – Symphoricarpos oreophilus /					
22321	Bromus carinatus Association	37	75.5	186.5	0.2%	5.0
22323	Artemisia tridentata ssp. vaseyana / Festuca idahoensis Association	197	1,056.3	2,610.2	3.1%	13.2
22320	Artemisia tridentata ssp. vaseyana Alliance	1	8.7	21.6	0.0%	21.6
41210	Betula occidentalis Alliance	5	7.7	19.1	0.0%	3.8
22120	Bromus tectorum – Elymus caput-medusae Alliance	4	9.3	23.1	0.0%	5.8
22121	Bromus tectorum Association	88	468.9	1,158.8	1.4%	13.2
93000	Built-up & Urban Disturbance	24	52.2	128.9	0.2%	5.4
44100	Californian Vernal Pool Group	8	65.3	161.5	0.2%	20.2

Table C-2: Map Unit Acreage, Listed Alphabetically

Map Unit	Map Unit Description	# of Polygons	Total Area (hectares)	Total Area (acres)	% of Total Area	Average Polygon Size (ac.)
	Ceanothus velutinus – Prunus emarginata – Artemisia tridentata					
31112	Association	4	8.8	21.8	0.0%	5.4
31110	Ceanothus velutinus Alliance	1	1.9	4.6	0.0%	4.6
31111	Ceanothus velutinus Association	6	7.9	19.6	0.0%	3.3
	Cercocarpus ledifolius – Artemisia tridentata ssp. vaseyana					
16211	Association	167	611.6	1,511.4	1.8%	9.1
16210	Cercocarpus ledifolius Alliance	4	12.3	30.5	0.0%	7.6
16212	Cercocarpus ledifolius Association	89	273.5	675.9	0.8%	7.6
24111	Chrysothamnus viscidiflorus Association	10	111.4	275.2	0.3%	27.5
61100	Columbia Plateau cliff, scree and rock mapping unit	85	74.8	184.9	0.2%	2.2
41331	Deschampsia cespitosa Association	1	1.6	4.0	0.0%	4.0
48110	Distichlis spicata Alliance	3	31.2	77.0	0.1%	25.7
44110	Eleocharis (acicularis, macrostachya) Alliance	6	3.3	8.1	0.0%	1.4
44111	Eleocharis macrostachya Provisional Association	6	26.4	65.2	0.1%	10.9
22122	Elymus caput-medusae Provisional Association	48	528.5	1,305.9	1.5%	27.2

Table C-2: Map Unit Acreage, Listed Alphabetically

Мар		# of	Total Area	Total Area	% of Total	Average Polygon
Unit	Map Unit Description	Polygons	(hectares)	(acres)	Area	Size (ac.)
48121	Elymus cinereus Association	1	0.5	1.3	0.0%	1.3
32120	Elymus smithii Stands	1	4.5	11.1	0.0%	11.1
22112	Ericameria nauseosa / Bromus tectorum Association	27	42.3	104.6	0.1%	3.9
22111	Ericameria nauseosa Association	12	25.8	63.8	0.1%	5.3
22231	Eriogonum sphaerocephalum / Poa secunda Association	31	144.4	356.7	0.4%	11.5
32110	Festuca idahoensis – Pseudoroegneria spicata – Poa secunda Alliance	28	102.9	254.2	0.3%	9.1
32112	Festuca idahoensis – Pseudoroegneria spicata Association	4	6.4	15.9	0.0%	4.0
92300	Irrigated Pastures	3	20.4	50.3	0.1%	16.8
41371	Juncus arcticus var. balticus – (var. mexicanus) Association	17	26.7	65.9	0.1%	3.9
41370	Juncus balticus – Juncus mexicanus Alliance	109	146.5	362.0	0.4%	3.3
	Juniperus occidentalis – (Pinus jeffreyi – Pinus ponderosa) /					
16117	Cercocarpus ledifolius Association	285	2,979.1	7,361.3	8.7%	25.8
16115	Juniperus occidentalis / (Poa secunda – Festuca idahoensis – Pseudoroegneria spicata) Association	125	1,585.9	3,918.8	4.6%	31.4

Table C-2: Map Unit Acreage, Listed Alphabetically

Map Unit	Map Unit Description	# of Polygons	Total Area (hectares)	Total Area (acres)	% of Total Area	Average Polygon Size (ac.)
16118	Juniperus occidentalis / Artemisia arbuscula / Poa secunda Association	421	8,394.7	20,743.1	24.5%	49.3
16119	Juniperus occidentalis / Artemisia tridentata – Purshia tridentata Association	337	3,419.3	8,448.9	10.0%	25.1
16110	Juniperus occidentalis Alliance	44	95.7	236.4	0.3%	5.4
34110	Lotus unifoliolatus Provisional Alliance	2	49.5	122.3	0.1%	61.2
44210	Navarretia leucocephala ssp. minima – Plagiobothrys cusickii Alliance	3	2.0	5.0	0.0%	1.7
92200	Non-woody Row and Field Agriculture	1	13.6	33.6	0.0%	33.6
48100	North American Desert Alkaline-Saline Marsh & Playa Group	1	0.2	0.5	0.0%	0.5
44200	Oregon-Washington-British Columbia Vernal Pool Group	1	0.2	0.6	0.0%	0.6
98010	Perennial Stream Channel (Open Water)	3	10.2	25.2	0.0%	8.4
14112	Pinus (jeffreyi, ponderosa) / (Ceanothus prostratus – Purshia tridentata) Association	81	2,440.0	6,029.0	7.1%	74.4
15124	Pinus jeffreyi / Artemisia tridentata ssp. vaseyana / Festuca idahoensis Association	163	1,780.8	4,400.3	5.2%	27.0

Table C-2: Map Unit Acreage, Listed Alphabetically

Map Unit	Map Unit Description	# of Polygons	Total Area (hectares)	Total Area (acres)	% of Total Area	Average Polygon Size (ac.)
	Pinus ponderosa – Juniperus occidentalis / Artemisia tridentata –					
14111	Purshia tridentata Association	14	76.9	189.9	0.2%	13.6
	Pinus ponderosa / Arctostaphylos patula – Purshia tridentata					
15123	Association	7	43.2	106.7	0.1%	15.2
14120	Pinus ponderosa / Shrub Understory Alliance	55	281.6	695.9	0.8%	12.7
41380	Poa secunda – Muhlenbergia richardsonis – Carex douglasii Alliance	43	62.5	154.4	0.2%	3.6
12111	Populus tremuloides / Symphoricarpos rotundifolius Association	2	3.8	9.3	0.0%	4.7
12110	Populus tremuloides Alliance	15	6.2	15.4	0.0%	1.0
13110	Populus trichocarpa Alliance	7	3.1	7.6	0.0%	1.1
31121	Prunus emarginata Association	18	15.2	37.6	0.0%	2.1
41131	Prunus virginiana / Symphoricarpos rotundifolius Association	5	10.3	25.4	0.0%	5.1
41130	Prunus virginiana Alliance	17	12.4	30.5	0.0%	1.8
32111	Pseudoroegneria spicata – Poa secunda Association	139	475.5	1,174.9	1.4%	8.5
22222	Purshia tridentata – Artemisia tridentata / Achnatherum hymenoides	_		42.5	0.004	12.5
22333	Association	1	5.5	13.6	0.0%	13.6

Table C-2: Map Unit Acreage, Listed Alphabetically

Map Unit	Map Unit Description	# of Polygons	Total Area (hectares)	Total Area (acres)	% of Total Area	Average Polygon Size (ac.)
22330	Purshia tridentata – Artemisia tridentata Alliance	1	0.8	2.0	0.0%	2.0
22335	Purshia tridentata – Artemisia tridentata Association	85	1,091.3	2,696.6	3.2%	31.7
41100	Rocky Mountain – Great Basin Lowland – Foothill Riparian Shrubland Group	1	1.0	2.6	0.0%	2.6
43132	Rosa woodsii Association	1	0.2	0.6	0.0%	0.6
43120	Salix boothii – Salix geyeriana – Salix Iutea Alliance	1	0.1	0.2	0.0%	0.2
41120	Salix exigua Alliance	23	21.3	52.7	0.1%	2.3
43111	Salix lasiolepis – Rosa woodsii / Mixed Herbs Association	12	6.9	17.0	0.0%	1.4
43110	Salix lasiolepis Alliance	1	0.2	0.4	0.0%	0.4
43121	Salix lucida / Poa pratensis Association	4	4.2	10.3	0.0%	2.6
47111	Sarcobatus vermiculatus – Artemisia tridentata Association	1	0.2	0.6	0.0%	0.6
98030	Small Earthen-dammed Ponds & Natural Lakes	58	16.7	41.3	0.0%	0.7
22322	Symphoricarpos oreophilus Association	12	14.7	36.4	0.0%	3.0
41382	Taraxia tanacetifolia – Iva axillaris Provisional Association	2	44.8	110.6	0.1%	55.3

Table C-2: Map Unit Acreage, Listed Alphabetically

				Total	% of	Average
Мар		# of	Total Area	Area	Total	Polygon
Unit	Map Unit Description	Polygons	(hectares)	(acres)	Area	Size (ac.)
45110	Typha domingensis – Typha latifolia – Typha angustifolia Alliance	2	0.7	1.7	0.0%	0.9
	Vancouverian – Rocky Mountain Montane Wet Meadow & Marsh					
41300	Group	50	93.3	230.5	0.3%	4.6
98000	Water	26	1,074.5	2,655.0	3.1%	102.1
31100	Western North American Montane Scrub Group	1	0.6	1.5	0.0%	1.5
	Western North American Ruderal Marsh, Wet Meadow & Shrubland					
46000	Macrogroup	2	0.0	0.1	0.0%	0.0
92100	Woody Agriculture (orchards, vineyards)	1	0.3	0.8	0.0%	0.8
	Totals	3,867	34,227.3	84,574.5	100.0%	21.9

Appendix C C18

Table C-3: Map Units By Total Area

Map Unit	Map Unit Description	# of Polygons	Total Area (hectares)	Total Area (acres)	% of Total Area	Average Polygon Size (ac.)
16118	Juniperus occidentalis / Artemisia arbuscula / Poa secunda Association	421	8,394.7	20,743.1	24.5%	49.3
16119	Juniperus occidentalis / Artemisia tridentata – Purshia tridentata Association	337	3,419.3	8,448.9	10.0%	25.1
22211	Artemisia arbuscula / Poa secunda Association	341	3,029.3	7,485.4	8.9%	22.0
16117	Juniperus occidentalis – (Pinus jeffreyi – Pinus ponderosa) / Cercocarpus ledifolius Association	285	2,979.1	7,361.3	8.7%	25.8
14112	Pinus (jeffreyi, ponderosa) / (Ceanothus prostratus – Purshia tridentata) Association	81	2,440.0	6,029.0	7.1%	74.4
15124	Pinus jeffreyi / Artemisia tridentata ssp. vaseyana / Festuca idahoensis Association	163	1,780.8	4,400.3	5.2%	27.0
16115	Juniperus occidentalis / (Poa secunda – Festuca idahoensis – Pseudoroegneria spicata) Association	125	1,585.9	3,918.8	4.6%	31.4
22335	Purshia tridentata – Artemisia tridentata Association	85	1,091.3	2,696.6	3.2%	31.7
98000	Water	26	1,074.5	2,655.0	3.1%	102.1
22323	Artemisia tridentata ssp. vaseyana / Festuca idahoensis Association	197	1,056.3	2,610.2	3.1%	13.2

Appendix C C19

Table C-3: Map Units By Total Area

Map Unit	Map Unit Description	# of Polygons	Total Area (hectares)	Total Area (acres)	% of Total Area	Average Polygon Size (ac.)
22313	Artemisia tridentata Association	96	999.6	2,469.9	2.9%	25.7
22317	Artemisia tridentata – (Ericameria nauseosa) / Bromus tectorum Association	162	924.2	2,283.6	2.7%	14.1
16211	Cercocarpus ledifolius – Artemisia tridentata ssp. vaseyana Association	167	611.6	1,511.4	1.8%	9.1
22213	Artemisia arbuscula / Bromus spp. – Elymus caput-medusae Association	68	565.4	1,397.0	1.7%	20.5
22122	Elymus caput-medusae Provisional Association	48	528.5	1,305.9	1.5%	27.2
32111	Pseudoroegneria spicata – Poa secunda Association	139	475.5	1,174.9	1.4%	8.5
22121	Bromus tectorum Association	88	468.9	1,158.8	1.4%	13.2
14120	Pinus ponderosa / Shrub Understory Alliance	55	281.6	695.9	0.8%	12.7
16212	Cercocarpus ledifolius Association	89	273.5	675.9	0.8%	7.6
41370	Juncus balticus – Juncus mexicanus Alliance	109	146.5	362.0	0.4%	3.3
22231	Eriogonum sphaerocephalum / Poa secunda Association	31	144.4	356.7	0.4%	11.5

Appendix C

Table C-3: Map Units By Total Area

Map Unit	Map Unit Description	# of Polygons	Total Area (hectares)	Total Area (acres)	% of Total Area	Average Polygon Size (ac.)
	Artemisia arbuscula – Eriogonum (microthecum,					
22214	sphaerocephalum) Association	6	142.8	352.9	0.4%	58.8
22310	Artemisia tridentata Alliance	11	133.4	329.5	0.4%	30.0
93200	Anthropogenic Areas of Little or No Vegetation	19	115.7	285.9	0.3%	15.0
24111	Chrysothamnus viscidiflorus Association	10	111.4	275.2	0.3%	27.5
	Festuca idahoensis – Pseudoroegneria spicata – Poa secunda					
32110	Alliance	28	102.9	254.2	0.3%	9.1
16110	Juniperus occidentalis Alliance	44	95.7	236.4	0.3%	5.4
41300	Vancouverian – Rocky Mountain Montane Wet Meadow & Marsh Group	50	93.3	230.5	0.3%	4.6
14111	Pinus ponderosa – Juniperus occidentalis / Artemisia tridentata – Purshia tridentata Association	14	76.9	189.9	0.2%	13.6
14111	Pulsina triuentata Association	14	70.9	109.9	0.270	15.0
	Artemisia tridentata ssp. vaseyana – Symphoricarpos oreophilus /					
22321	Bromus carinatus Association	37	75.5	186.5	0.2%	5.0
11111	Abies concolor - Pinus ponderosa / Amelanchier alnifolia	42	75.2	100.0	0.20/	14.2
11111	Association	13	75.3	186.0	0.2%	14.3

Appendix C C21

Table C-3: Map Units By Total Area

Map Unit	Map Unit Description	# of Polygons	Total Area (hectares)	Total Area (acres)	% of Total Area	Average Polygon Size (ac.)
61100	Columbia Plateau cliff, scree and rock mapping unit	85	74.8	184.9	0.2%	2.2
11110	Abies concolor Alliance	24	71.7	177.3	0.2%	7.4
44100	Californian Vernal Pool Group	8	65.3	161.5	0.2%	20.2
41380	Poa secunda – Muhlenbergia richardsonis – Carex douglasii Alliance	43	62.5	154.4	0.2%	3.6
93000	Built-up & Urban Disturbance	24	52.2	128.9	0.2%	5.4
34110	Lotus unifoliolatus Provisional Alliance	2	49.5	122.3	0.1%	61.2
41111	Artemisia cana (ssp. bolanderi, ssp. viscidula) / Poa secunda Association	19	48.9	120.9	0.1%	6.4
41382	Taraxia tanacetifolia – Iva axillaris Provisional Association	2	44.8	110.6	0.1%	55.3
15123	Pinus ponderosa / Arctostaphylos patula – Purshia tridentata Association	7	43.2	106.7	0.1%	15.2
22112	Ericameria nauseosa / Bromus tectorum Association	27	42.3	104.6	0.1%	3.9
48110	Distichlis spicata Alliance	3	31.2	77.0	0.1%	25.7
41371	Juncus arcticus var. balticus – (var. mexicanus) Association	17	26.7	65.9	0.1%	3.9
44111	Eleocharis macrostachya Provisional Association	6	26.4	65.2	0.1%	10.9

Appendix C

Table C-3: Map Units By Total Area

Map Unit	Map Unit Description	# of Polygons	Total Area (hectares)	Total Area (acres)	% of Total Area	Average Polygon Size (ac.)
22111	Ericameria nauseosa Association	12	25.8	63.8	0.1%	5.3
41120	Salix exigua Alliance	23	21.3	52.7	0.1%	2.3
92300	Irrigated Pastures	3	20.4	50.3	0.1%	16.8
22311	Artemisia tridentata / Distichlis spicata Provisional Association	1	19.7	48.7	0.1%	48.7
98030	Small Earthen-dammed Ponds & Natural Lakes	58	16.7	41.3	0.0%	0.7
31121	Prunus emarginata Association	18	15.2	37.6	0.0%	2.1
22322	Symphoricarpos oreophilus Association	12	14.7	36.4	0.0%	3.0
92200	Non-woody Row and Field Agriculture	1	13.6	33.6	0.0%	33.6
41130	Prunus virginiana Alliance	17	12.4	30.5	0.0%	1.8
16210	Cercocarpus ledifolius Alliance	4	12.3	30.5	0.0%	7.6
41131	Prunus virginiana / Symphoricarpos rotundifolius Association	5	10.3	25.4	0.0%	5.1
98010	Perennial Stream Channel (Open Water)	3	10.2	25.2	0.0%	8.4
22120	Bromus tectorum – Elymus caput-medusae Alliance	4	9.3	23.1	0.0%	5.8

Appendix C C23

Table C-3: Map Units By Total Area

Map Unit	Map Unit Description	# of Polygons	Total Area (hectares)	Total Area (acres)	% of Total Area	Average Polygon Size (ac.)
	Ceanothus velutinus – Prunus emarginata – Artemisia tridentata					
31112	Association	4	8.8	21.8	0.0%	5.4
22320	Artemisia tridentata ssp. vaseyana Alliance	1	8.7	21.6	0.0%	21.6
31111	Ceanothus velutinus Association	6	7.9	19.6	0.0%	3.3
41210	Betula occidentalis Alliance	5	7.7	19.1	0.0%	3.8
43111	Salix lasiolepis – Rosa woodsii / Mixed Herbs Association	12	6.9	17.0	0.0%	1.4
32112	Festuca idahoensis – Pseudoroegneria spicata Association	4	6.4	15.9	0.0%	4.0
12110	Populus tremuloides Alliance	15	6.2	15.4	0.0%	1.0
	Purshia tridentata – Artemisia tridentata / Achnatherum					
22333	hymenoides Association	1	5.5	13.6	0.0%	13.6
32120	Elymus smithii Stands	1	4.5	11.1	0.0%	11.1
43121	Salix lucida / Poa pratensis Association	4	4.2	10.3	0.0%	2.6
12111	Populus tremuloides / Symphoricarpos rotundifolius Association	2	3.8	9.3	0.0%	4.7
44110	Eleocharis (acicularis, macrostachya) Alliance	6	3.3	8.1	0.0%	1.4
13110	Populus trichocarpa Alliance	7	3.1	7.6	0.0%	1.1

Appendix C

Table C-3: Map Units By Total Area

Map Unit	Map Unit Description	# of Polygons	Total Area (hectares)	Total Area (acres)	% of Total Area	Average Polygon Size (ac.)
31131	Arctostaphylos patula Association	2	2.8	6.9	0.0%	3.5
	Navarretia leucocephala ssp. minima – Plagiobothrys cusickii					
44210	Alliance	3	2.0	5.0	0.0%	1.7
31110	Ceanothus velutinus Alliance	1	1.9	4.6	0.0%	4.6
41331	Deschampsia cespitosa Association	1	1.6	4.0	0.0%	4.0
	Rocky Mountain – Great Basin Lowland – Foothill Riparian					
41100	Shrubland Group	1	1.0	2.6	0.0%	2.6
22330	Purshia tridentata – Artemisia tridentata Alliance	1	0.8	2.0	0.0%	2.0
45110	Typha domingensis – Typha latifolia – Typha angustifolia Alliance	2	0.7	1.7	0.0%	0.9
31100	Western North American Montane Scrub Group	1	0.6	1.5	0.0%	1.5
92000	Agriculture (within the current 5-year cycle)	1	0.6	1.5	0.0%	1.5
48121	Elymus cinereus Association	1	0.5	1.3	0.0%	1.3
45100	Arid West Interior Freshwater Marsh Group	1	0.5	1.2	0.0%	1.2
31132	Arctostaphylos patula – Ceanothus velutinus Association	1	0.4	1.1	0.0%	1.1
92100	Woody Agriculture (orchards, vineyards)	1	0.3	0.8	0.0%	0.8

Appendix C

Table C-3: Map Units By Total Area

Map Unit	Map Unit Description	# of Polygons	Total Area (hectares)	Total Area (acres)	% of Total Area	Average Polygon Size (ac.)
43132	Rosa woodsii Association	1	0.2	0.6	0.0%	0.6
47111	Sarcobatus vermiculatus – Artemisia tridentata Association	1	0.2	0.6	0.0%	0.6
44200	Oregon-Washington-British Columbia Vernal Pool Group	1	0.2	0.6	0.0%	0.6
48100	North American Desert Alkaline-Saline Marsh & Playa Group	1	0.2	0.5	0.0%	0.5
41110	Artemisia cana Alliance	1	0.2	0.4	0.0%	0.4
43110	Salix lasiolepis Alliance	1	0.2	0.4	0.0%	0.4
43120	Salix boothii – Salix geyeriana – Salix lutea Alliance	1	0.1	0.2	0.0%	0.2
	Western North American Ruderal Marsh, Wet Meadow &					
46000	Shrubland Macrogroup	2	0.0	0.1	0.0%	0.0
	Totals	3,867	34,227.3	84,574.5	100.0%	21.9

Appendix C C26

APPENDIX D: Field Forms for Vegetation Sampling and Accuracy Assessment

CNPS RECON FIELD FORM (March 6, 2019, with slope/aspect)

Recorder:	Other Surveyors:	Date: Return?	
Waypoint ID:	GPS Name Projected? No / Yes / Base	e / Digitized	
	GPS Name	Inclination (°):	
UID:	If Yes or Digitized, enter: Base Waypoint ID:		
Location Name:	Base / Projected (circle one) Record either UTMs or Decimal Degrees	GPS error: ft./ m./ PDOP _	
	UTMs: UTME UTMN		
	Decimal degrees: LAT LONG -		
Stand Size: <1 1-5 >5	Camera: Photos	View Radius_	
Exposure, Actual °:	NE NW SE SW Flat Variable Steepness, Actual °:	_ 0° 1-5° > 5-25° > 2	25
Field Alliance name:			
Comments:			
Comments.			
% Cover: Conifer Hard Strata Species		Total Veg Exotics (L,M,H) aSpecies) % cover
	· ·	1	
Recorder:	Other Surveyors:	Date: Return?	
Recorder: Waypoint ID:	GPS Name Projected? No / Yes / Base	e / Digitized	
Waypoint ID:	GPS Name Projected? No / Yes / Base If Yes, enter: Bearing (°): Distance (m):	e / Digitized (°):	
CONTROL OF	GPS Name Projected? No / Yes / Base If Yes, enter: Bearing (°): Distance (m): If Yes or Digitized, enter: Base Waypoint ID:	e / Digitized (°):	
Waypoint ID:	GPS Name Projected? No / Yes / Base If Yes, enter: Bearing (°): Distance (m): If Yes or Digitized, enter: Base Waypoint ID: Base / Projected (circle one) Record either UTMs or Decimal Degrees	e / Digitized Inclination (°): GPS error: ft./ m./ PDOP _	
Waypoint ID: UID:	GPS Name Projected? No / Yes / Base If Yes, enter: Bearing (°): Distance (m): If Yes or Digitized, enter: Base Waypoint ID:	e / Digitized Inclination (°): GPS error: ft./ m./ PDOP _	
Waypoint ID: UID:	GPS Name Projected? No / Yes / Base If Yes, enter: Bearing (°): Distance (m): If Yes or Digitized, enter: Base Waypoint ID: Base / Projected (circle one) Record either UTMs or Decimal Degrees	e / Digitized Inclination (°): GPS error: ft./ m./ PDOP	
Waypoint ID: UID:	GPS Name Projected? No / Yes / Base If Yes, enter: Bearing (°): Distance (m): If Yes or Digitized, enter: Base Waypoint ID: Base / Projected (circle one) Record either UTMs or Decimal Degrees UTMs: UTME UTMN	e / Digitized Inclination (°): GPS error: ft./ m./ PDOP	
Waypoint ID: UID: Location Name: Stand Size: <1 1-5 >5	GPS Name Projected? No / Yes / Base If Yes, enter: Bearing (°): Distance (m): If Yes or Digitized, enter: Base Waypoint ID: Base / Projected (circle one) Record either UTMs or Decimal Degrees UTMs: UTME UTMN Decimal degrees: LAT LONG -	e / Digitized Inclination (°): GPS error: ft./ m./ PDOP View Radius _	
Waypoint ID: UID: Location Name: Stand Size: <1 1-5 >5	GPS Name Projected? No / Yes / Base If Yes, enter: Bearing (°): Distance (m): If Yes or Digitized, enter: Base Waypoint ID: Base / Projected (circle one) Record either UTMs or Decimal Degrees UTMs: UTME UTMN Decimal degrees: LAT LONG - Camera: Photos:	e / Digitized Inclination (°): GPS error: ft./ m./ PDOP View Radius _	
Waypoint ID: UID: Location Name: Stand Size: <1 1-5 >5 Exposure, Actual °:	GPS Name Projected? No / Yes / Base If Yes, enter: Bearing (°): Distance (m): If Yes or Digitized, enter: Base Waypoint ID: Base / Projected (circle one) Record either UTMs or Decimal Degrees UTMs: UTME UTMN Decimal degrees: LAT LONG - Camera: Photos:	e / Digitized Inclination (°): GPS error: ft./ m./ PDOP View Radius _	
Waypoint ID: UID: Location Name: Stand Size: <1 1-5 >5 Exposure, Actual °: Field Alliance name:	GPS Name Projected? No / Yes / Base If Yes, enter: Bearing (°): Distance (m): If Yes or Digitized, enter: Base Waypoint ID: Base / Projected (circle one) Record either UTMs or Decimal Degrees UTMs: UTME UTMN Decimal degrees: LAT LONG - Camera: Photos:	e / Digitized Inclination (°): GPS error: ft./ m./ PDOP View Radius _	
Waypoint ID: UID: Location Name: Stand Size: <1 1-5 >5 Exposure, Actual °: Field Alliance name:	GPS Name Projected? No / Yes / Base If Yes, enter: Bearing (°): Distance (m): If Yes or Digitized, enter: Base Waypoint ID: Base / Projected (circle one) Record either UTMs or Decimal Degrees UTMs: UTME UTMN Decimal degrees: LAT LONG - Camera: Photos:	e / Digitized Inclination (°): GPS error: ft./ m./ PDOP View Radius _	
Waypoint ID: UID: Location Name: Stand Size: <1 1-5 >5 Exposure, Actual °: Field Alliance name: Comments:	GPS Name Projected? No / Yes / Base If Yes, enter: Bearing (°): Distance (m): If Yes or Digitized, enter: Base Waypoint ID: Base / Projected (circle one) Record either UTMs or Decimal Degrees UTMs: UTME UTMN Decimal degrees: LAT LONG - Camera: Photos: NE NW SE SW Flat Variable Steepness, Actual °:	e / Digitized	25
Waypoint ID: UID: Location Name: Stand Size: <1 1-5 >5 Exposure, Actual °: Field Alliance name: Comments:	GPS Name Projected? No / Yes / Base If Yes, enter: Bearing (°): Distance (m): If Yes or Digitized, enter: Base Waypoint ID: Base / Projected (circle one) Record either UTMs or Decimal Degrees UTMs: UTME UTMN Decimal degrees: LAT LONG Camera: Photos: NE NW SE SW Flat Variable Steepness, Actual °: Wood Total Tree Regen Tree Shrub Herb	e / Digitized Inclination (°): GPS error: ft./ m./ PDOP View Radius 0° 1-5° > 5-25° > 2	2.5
Waypoint ID: UID: Location Name: Stand Size: <1 1-5 >5 Exposure, Actual °: Field Alliance name: Comments: % Cover: Conifer Hard	GPS Name Projected? No / Yes / Base If Yes, enter: Bearing (°): Distance (m): If Yes or Digitized, enter: Base Waypoint ID: Base / Projected (circle one) Record either UTMs or Decimal Degrees UTMs: UTME UTMN Decimal degrees: LAT LONG Camera: Photos: NE NW SE SW Flat Variable Steepness, Actual °: Wood Total Tree Regen Tree Shrub Herb	Page Page	2.5
Waypoint ID: UID: Location Name: Stand Size: <1 1-5 >5 Exposure, Actual °: Field Alliance name: Comments: % Cover: Conifer Hard	GPS Name Projected? No / Yes / Base If Yes, enter: Bearing (°): Distance (m): If Yes or Digitized, enter: Base Waypoint ID: Base / Projected (circle one) Record either UTMs or Decimal Degrees UTMs: UTME UTMN Decimal degrees: LAT LONG Camera: Photos: NE NW SE SW Flat Variable Steepness, Actual °: Wood Total Tree Regen Tree Shrub Herb	Page Page	2.5
Waypoint ID: UID: Location Name: Stand Size: <1 1-5 >5 Exposure, Actual °: Field Alliance name: Comments: % Cover: Conifer Hard	GPS Name Projected? No / Yes / Base If Yes, enter: Bearing (°): Distance (m): If Yes or Digitized, enter: Base Waypoint ID: Base / Projected (circle one) Record either UTMs or Decimal Degrees UTMs: UTME UTMN Decimal degrees: LAT LONG Camera: Photos: NE NW SE SW Flat Variable Steepness, Actual °: Wood Total Tree Regen Tree Shrub Herb	Page Page	2.5
Waypoint ID: UID: Location Name: Stand Size: <1 1-5 >5 Exposure, Actual °: Field Alliance name: Comments: % Cover: Conifer Hard	GPS Name Projected? No / Yes / Base If Yes, enter: Bearing (°): Distance (m): If Yes or Digitized, enter: Base Waypoint ID: Base / Projected (circle one) Record either UTMs or Decimal Degrees UTMs: UTME UTMN Decimal degrees: LAT LONG Camera: Photos: NE NW SE SW Flat Variable Steepness, Actual °: Wood Total Tree Regen Tree Shrub Herb	Page Page	25

Appendix D D1

Accuracy Assessment - Modoc-Lassen 2020									w	(9/18/20	JZU)		
Surv	eyor: Oth						Date:						
Loca	tion Name:												
Decimal degrees: LAT									ecimal	Degree:	Error	: +/	_
Cam	era name:	Photo #s:										_	
Strata	Species		% cover	С	Strata	Species					96 c	over	С
<u> </u>											_		
_													\vdash
													\vdash
Cont	Unit Name: ndence in map unit ID	LM	Explain:	tation	Tert	ondary: iary:	on chang	ze.					
Descr	ibe above: Linework p	roblams 🗆	pe in this polyg		- 1		agery tak	-		Restor	ration t		
Adja	acent Alliances/direct	ion & distance	(m):										
1_		/		_	2_					/_			-
3_					4_					_/_			
Coni	fer Cover:	Hardwood (Cover:	_ T	otal Tr	ee Cove	er:	SI	ırub Co	over: _			
Herb	Cover Class	<2%	2–9% 1	10-40)%	>40%	,						
Tree	Height <0.5m	0.5-1m 1-2r	n 2-5m 5	-10m	ı 10-	15m	15-20m	20-35m	35-5	50m	>50 m	NA	
Tree	DBH		<1"	1- 6"	>(6-11"	>11-2	24" >24	422				
Exot	ics (relative cover)		None or	not v	risible	<3	3%	33-66%	>669	%			
Junip	per Expansion (% you	ng trees, <6" db	h) None vi	sible	0.	.2-1%	1-4%	6 4-109	% >l	0%			
Isola	ted Tree		NO		Y	ES							
Roug	h % of polygon viewed												

Appendix D D2

APPENDIX E: Key to the Vegetation of Modoc and Lassen Counties

This is the vegetation key for Modoc and Lassen Counties. It is based on 2,050 vegetation samples; 627 surveys collected between 2016 and 2019 specifically for the classification and 1,192 surveys collected for other projects and/or by other agencies. This key follows the hierarchy from the most current National Vegetation Classification System (NVCS). This is not a dichotomous key. Follow the instructions in each section carefully and sequentially to arrive at the correct vegetation type. Note that this vegetation key may include types that are not accurately detectable in remotely sensed imagery.

Alliance and association names are frequently followed by a number, e.g. (n=5). This is the number of vegetation samples that were classified to the type. If there is not a number following the vegetation type, then none of the samples collected thus far have classified to that type. In some cases, the number of samples recorded for an alliance will equal the sum of the samples recorded for the associations below it. If this is not the case, then some samples could not be classified below the alliance level.

- III. Annual or perennial herbs, including grasses, graminoids (sedges and rushes), and forbs, average >2% cover and are evenly distributed across the stand. Trees and shrubs, if present, each average less than 4% cover and/or are not evenly distributed.

 Herbaceous stands

I. Forest and Woodland

- 1) Overstory dominated by coniferous tree species.
 - a) Juniperus occidentalis is the sole coniferous tree species in the overstory or is strongly dominant with *Pinus jeffreyi*. Juniperus occidentalis may have as little as 3% cover but the trees will include mature individuals, be evenly distributed throughout the stand, there will be obvious regenerating juniper in the understory, and the shrub layer will usually be less than 10% absolute cover.

Juniperus occidentalis Alliance (n=343)

i) Juniperus occidentalis is dominant with sub-dominant Pinus jeffreyi and/or Pinus ponderosa or has a shrub understory that is indicative of higher elevations. Pines may have as little as 1% cover or occasionally may not be present. Shrub understory is variable. When pines are present the understory can be dominated by Artemisia tridentata and Purshia tridentata with some Cercocarpus ledifolius and/or may include other higher elevation shrub species. When pines are not present, higher elevation shrub species such as Cercocarpus ledifolius, Ribes spp., Artemisia tridentata ssp. vaseyana, and Symphoricarpos spp. are present in the understory which differentiate this type from Juniperus occidentalis / Artemisia tridentata — Purshia tridentata Association. If pines are strongly dominant (>60% relative cover in the tree layer) then key to Pinus ponderosa / Shrub Understory Alliance.

Juniperus occidentalis – (Pinus jeffreyi – Pinus ponderosa) / Cercocarpus ledifolius Association (n=112)

ii) Pines are typically absent, and stands are at lower elevations compared to Juniperus occidentalis – (Pinus jeffreyi – Pinus ponderosa) / Cercocarpus ledifolius Association. Artemisia tridentata present with at least 1% cover but typically dominates or co-dominates the shrub layer. Purshia tridentata usually present with A. tridentata and may dominate. However, A. tridentata is commonly the dominant shrub. Cercocarpus ledifolius and Prunus spp. are typically absent.

Juniperus occidentalis / Artemisia tridentata – Purshia tridentata Association (n=87)

iii) Artemisia arbuscula is strongly dominant to co-dominant in the shrub layer with Purshia tridentata and Eriogonum spp. Rarely, A. arbuscula is absent (usually disturbance-related), but associated herbs will still be present. Native grasses are common and diverse, including Poa secunda, Festuca idahoensis, Pseudoroegneria spicata, Achnatherum thurberianum, and Danthonia unispicata. Other herbs may include Blepharipappus scaber, Epilobium brachycarpum, and Lomatium spp. Stands are rocky with typically >30% cover of surficial rocks (cobble-bedrock).

Juniperus occidentalis / Artemisia arbuscula / Poa secunda Association (n=112)

iv) Juniperus occidentalis stands with minimal shrub component (typically <4% absolute cover). Juniper cover is usually greater than 10% and trees are of mixed age classes. Herb layer is sparse to moderate, sometimes with significant cover of non-native grasses such as Bromus tectorum. However, native grasses including Poa secunda, Pseudoroegneria spicata, Festuca

idahoensis, and/or Achnatherum thurberianum are characteristic in the herb layer. If shrubs are present, they are patchy and insignificant.

Juniperus occidentalis / (Poa secunda – Festuca idahoensis – Pseudoroegneria spicata) Association (n=30)

- b) Other coniferous tree species characterize the overstory with or without *Juniperus occidentalis* as a co-dominant.
 - i) Quercus kelloggii is dominant to co-dominant with pines.

Quercus kelloggii Alliance (n=3)

- ii) Pinus ponderosa¹and/or Pinus jeffreyi is characteristic in the tree layer and are dominant to co-dominant with either Calocedrus decurrens or Juniperus occidentalis. If Abies concolor is present, it is typically sub-dominant in the tree layer and is not evenly distributed
 - (1) Pinus ponderosa and/or Pinus jeffreyi is dominant to co-dominant with Juniperus occidentalis in the overstory. Calocedrus decurrens is absent. Pinus ponderosa / Shrub Understory Alliance (n=179)
 - (a) Juniperus occidentalis is often sub-dominant with Pinus ponderosa and/or Pinus jeffreyi. Shrub layer is sparse to moderately dense with a variety of higher elevation, cold-tolerant shrubs present including Amelanchier utahensis, Cercocarpus ledifolius, Ceanothus prostratus, Prunus virginiana, and Symphoricarpos spp. Artemisia tridentata is typically absent or only a small component of the shrub layer.

 Pinus (jeffreyi, ponderosa) / (Ceanothus prostratus Purshia tridentata) Association (n=105)
 - (b) Juniperus occidentalis is typically present to co-dominant with Pinus ponderosa and lower elevation shrub species such as Purshia tridentata, Artemisia tridentata, and Cercocarpus ledifolius dominate the shrub layer. Arctostaphylos patula is typically absent or insignificant.

¹ Treatment of Ponderosa pine in this study: Based on recent taxonomy, "Washoe" pine (formerly *Pinus washoensis*) as discussed by Calliham (2013) is now subsumed into *Pinus ponderosa* ssp. *ponderosa*, Columbia Ponderosa pine. although we use the name here, *Pinus ponderosa* ssp. *ponderosa* is the most widespread subspecies in the study area, although some individuals on the northwest side of the Likely Tableland are probably more closely related to *P. ponderosa* ssp. *critchfieldiana*, Pacific Ponderosa pine.

Pinus ponderosa – Juniperus occidentalis / Artemisia tridentata – Purshia tridentata Association (n=22)

- (c) Pinus jeffreyi is dominant in the overstory while Juniperus occidentalis may just be present. Though there may be high shrub diversity, Artemisia tridentata ssp. vaseyana is the dominant shrub. Festuca idahoensis is characteristically present and typically the dominant herb. Pinus jeffreyi / Artemisia tridentata ssp. vaseyana / Festuca idahoensis Association (n=6)
- (d) Pinus ponderosa is dominant in the overstory while Juniperus occidentalis may be present to co-dominant. Artemisia tridentata is absent or insignificant in the understory and Purshia tridentata, Ceanothus prostratus, and Arctostaphylos patula dominate the shrub layer. Stands occur at higher elevations in the western portions of the study area or the Warner Mtns., where winter precipitation is relatively greater and persistent snow is more frequent.

Pinus ponderosa / Arctostaphylos patula – Purshia tridentata Association (n=37)

- (e) Pinus ponderosa var. washoensis is dominant in the tree layer with Arctostaphylos nevadensis in the understory.

 Pinus ponderosa var. washoensis / Arctostaphylos nevadensis

 Association (n=1)
- (f) Pinus ponderosa var. washoensis is dominant in the tree layer with Abies concolor and/or Pinus contorta. Symphoricarpos spp. is characteristically present in the shrub layer and Pseudostellaria jamesiana is characteristically present in the herb layer. Stands of this type are more typical of higher elevation sites in the Warner Mountains (>6500 ft) and are, therefore, not common in the study area.

Pinus ponderosa var. washoensis / Symphoricarpos spp. / Pseudostellaria jamesiana Association (n=6)

(2) Calocedrus decurrens is dominant to co-dominant with *Pinus ponderosa*. Abies concolor may be present but is sub-dominant to the other conifers. Juniperus occidentalis is absent or <1% cover. Pseudotsuga menziesii is not likely to occur in these stands within the study area.

Pinus ponderosa – Calocedrus decurrens – Pseudotsuga menziesii Alliance (n=17)

(a) The mat-forming shrub *Ceanothus prostratus* may be present in the understory, though it may have very little cover.

**Pinus ponderosa – Calocedrus decurrens / Ceanothus prostratus

Association (n=17)

iii) Abies concolor is dominant to co-dominant in the tree layer with Pinus ponderosa or Pinus jeffreyi.

Abies concolor Alliance (n=32)

(1) Pinus ponderosa or Pinus jeffreyi is co-dominant to absent. Juniperus occidentalis may be present but insignificant. Cercocarpus ledifolius may or may not be present in the understory. Other higher elevation, cold-tolerant shrubs are present and may include Ribes spp., Symphoricarpos rotundifolius, Amelanchier utahensis, Artemisia tridentata ssp. vaseyana, and Prunus spp. The shrub and herb layers are characteristically sparse (<10% absolute cover) and are low in species diversity.

Abies concolor – Pinus ponderosa / Cercocarpus ledifolius Association (n=28)

- 2) Overstory dominated by broad-leaved evergreen or deciduous trees.
 - Trees are deciduous and depending upon site conditions, may be short and shrubby.
 - i) Quercus kelloggii is dominant to co-dominant with pines.

Quercus kelloggii Alliance (n=3)

ii) Quercus garryana is dominant to co-dominant with Juniperus occidentalis, Quercus kelloggii, and/or Pinus sabiniana. Ceanothus cuneatus is co-dominant in the shrub layer with Cercocarpus montanus and Rhus trilobata.

Quercus garryana / Ceanothus cuneatus / Festuca idahoensis

Association (n=4)

7.0300iation (n=+)

of the Quercus garryana Alliance (n=4)

iii) Populus tremuloides is dominant to co-dominant in the tree layer (note: stands may be short, resprouting, shrubby "trees"). If co-dominating with Populus trichocarpa, then key to Populus trichocarpa Alliance.

Populus tremuloides Alliance (n=26)

(1) Symphoricarpos rotundifolius and/or other mesic shrubs are characteristic in the shrub layer. Stands are usually in concavities or on steep sheltered and rocky slopes

Populus tremuloides / Symphoricarpos rotundifolius Association (n=20)

iv) Populus trichocarpa is dominant to co-dominant in the tree layer along persistent streams. If co-dominant with Populus tremuloides key here.

Populus trichocarpa Alliance (n=2)

- b) Trees are evergreen.
 - i) Tall shrubs or small trees of Cercocarpus ledifolius dominant to co-dominant in the mid/shrub layer. Other shrubs may include Artemisia tridentata (various subspecies), Symphoricarpos rotundifolius, Prunus virginiana, Ribes velutinum and/or Purshia tridentata. Juniperus occidentalis and Pinus ponderosa may be emergent in the tree layer but do not have enough cover to key to the Juniperus occidentalis Alliance or the Pinus ponderosa / Shrub Understory Alliance.

Cercocarpus ledifolius² Alliance (n=49)

(1) Artemisia tridentata ssp. vaseyana is typically co-dominant in the shrub layer with Cercocarpus ledifolius, and no other shrub species are present with comparable cover.

Cercocarpus ledifolius – Artemisia tridentata ssp. vaseyana Association (n=16)

(2) Cercocarpus ledifolius is strongly dominant with low cover other shrubs such as Ribes velutinum, Symphoricarpos rotundifolius, and/or Prunus virginiana. Artemisia tridentata is typically present at low cover.

Cercocarpus ledifolius Association (n=25)

² Cercocarpus ledifolius is considered under separate tree and shrub alliances in the NVCS. However, there is much overlap in California so we put it in one shrub alliance following Sawyer et al. (2009).

II. Shrubland

- 1) Upland shrub stands dominated or co-dominated by a species of *Artemisia* and/or *Purshia tridentata*.
 - a) Stands characterized by the low subshrub *Artemisia arbuscula* and/or *A. nova* (dominant layer is generally < 0.5 m tall).
 - i) Artemisia arbuscula is strongly dominant to co-dominant in the shrub layer. Purshia tridentata, Artemisia tridentata, Ericameria spp., and Chrysothamnus spp. may be co-dominant to sub-dominant. A. arbuscula stands tend to grow on flats or gradual slopes and tolerate heavier clay soils ("pimpled plains" clay accretion mounds), or otherwise more impervious (shallow, or very rocky) soil than the various subspecies of A. tridentata. Stands are susceptible to type conversion. Many stands are in transition between Artemisia arbuscula and non-native annual grasses (Bromus tectorum, Ventenata dubia, and Elymus caput-medusae) or are sites of rapid and recent colonization by Juniperus occidentalis. Artemisia arbuscula ssp. arbuscula dominates. Artemisia nova is absent.

Artemisia arbuscula Alliance (n=192)

(1) Artemisia arbuscula is dominant and evenly distributed in the shrub layer and is usually >10% absolute cover although it may be as low as 3% absolute cover. Herb layer is sparse to moderately dense and is usually dominated by native grasses such as Poa secunda and Pseudoroegneria spicata although non-native annual grasses can exceed cover of natives. Other herbs may include Blepharipappus scaber, Epilobium brachycarpum, and Antennaria dimorpha. Typically found on flats or gentle slopes (0-5 degrees) with variable cover (0->35%) of surficial rock (cobble, stone, boulder, and/or bedrock).

Artemisia arbuscula / Poa secunda Association (n=130)

(2) Stands are in a degraded state from clearing, grazing, fire, or other disturbances (although the mode of disturbance may not be obvious). A. arbuscula is dominant in the shrub layer although it may be as low as 5% absolute cover. The herbaceous layer typically has higher cover than more pristine stands of the alliance and is dominated by non-native annual grasses such as Bromus tectorum and Elymus caput-medusae. Native herbaceous cover is usually insignificant.

Artemisia arbuscula / Bromus spp. – Elymus caput-medusae Association (n=19)

(3) Artemisia arbuscula is the dominant shrub and one or more Eriogonum spp. subshrubs is characteristically present. Soils are very shallow with insignificant organic content, and the substrate is often derived from ash

flows or pumice and may often be less weathered than other local subshrub vegetation. Herb layer is very sparse but typically high in native forb diversity including *Phlox hoodii*, *Balsamorhiza hookeri*, *Phoenicaulis cheiranthoides*, *Lomatium* spp., and annual *Eriogonum* spp.

Artemisia arbuscula – Eriogonum (microthecum, sphaerocephalum)
Association (n=27)

(4) Festuca idahoensis dominates the herb layer. Stands occur in the northern portion of the study area at higher elevations where it is cooler and there is more precipitation.

Artemisia arbuscula ssp. arbuscula / Festuca idahoensis Shrub Grassland (n=15)

ii) Artemisia nova is dominant to co-dominant in the shrub layer with Artemisia arbuscula. Overall shrub cover may be as low as 3% and is often under 10%. Although stands are ecologically similar and often co-dominate with Artemisia arbuscula, A. nova is much less common than A. arbuscula in the study area.

Artemisia nova Alliance (n=11)

(1) Poa secunda is characteristically present in the herb layer. Other common herbs may include Antennaria dimorpha, Blepharipappus scaber, and Pseudoroegneria spicata.

Artemisia nova / Poa secunda Association (n=8)

- b) Artemisia tridentata (ssp. tridentata or vaseyana) is dominant to co-dominant with Purshia tridentata, Ericameria nauseosa, Symphoricarpos rotundifolius, Artemisia arbuscula, or Chrysothamnus viscidiflorus in the shrub layer. If Purshia tridentata is >50% relative cover then key to Purshia tridentata Artemisia tridentata Alliance. Juniperus occidentalis may occur at <3% cover in the overstory. Shrub cover is often >10% absolute cover and herb cover often <10% absolute cover with high relative cover of native herbs.
 - i) Artemisia tridentata is dominant to co-dominant in the shrub layer (if A. tridentata ssp. vaseyana is present see associations in the Artemisia tridentata ssp. vaseyana Alliance). Purshia tridentata may be present as a co-dominant but if it is >50% relative cover then key to Purshia tridentata Artemisia tridentata Alliance.

Artemisia tridentata Alliance³ (n=179)

Appendix E E2

-

³ In the NVCS, *Artemisia tridentata* and its subspecies have been divided into multiple alliances in the cool deserts of Western North America. Thus, the names for some of the associations technically fall within multiple alliances, including *Artemisia tridentata* ssp. *tridentata* – *Artemisia tridentata* ssp. *xericensis* Mesic Shrubland & Steppe

(1) Artemisia tridentata is strongly dominant to co-dominant with Chrysothamnus viscidiflorus or Purshia tridentata (if P. tridentata is >50% relative cover key to Purshia tridentata – Artemisia tridentata Alliance). The herb layer is sparse to moderately dense with high relative cover of native herbs. Stands are on lower slopes to bottom topographic positions with heavy soils. Many have significant regeneration of Juniperus occidentalis. If A. tridentata is co-dominating with Chrysothamnus viscidiflorus or Ericameria nauseosa then the herb layer has high relative nativity and signs of disturbance are minimal.

Artemisia tridentata Association (n=118)

(2) Artemisia tridentata is dominant to co-dominant with or without Ericameria nauseosa and/or Chrysothamnus viscidiflorus. Shrub cover averages around 10% cover but may be as low as 2% and herb cover is typically >10% absolute cover, with very low relative cover of native herbs. Signs of disturbance such as fire, grazing, and roads/trails are present and typically severe. Herb layer is characterized by high non-native grass cover and very low nativity in general.

Artemisia tridentata – (Ericameria nauseosa) / Bromus tectorum Association (n=35)

- (3) Ephedra viridis is characteristically present in the shrub layer, subdominant to dominant with Artemisia tridentata. E. viridis may be <1%.

 Artemisia tridentata may not be present if the stand has had recent disturbance. Pseudoroegneria spicata may co-dominate in the herb layer.

 Artemisia tridentata Ephedra viridis / Pseudoroegneria spicata

 Provisional Association (n=21)
- (4) Artemisia tridentata is dominant to co-dominant with alkali- or salt-tolerant species such as Distichlis spicata and Iva axillaris. Stands are restricted to valleys or Pleistocene lakebeds with somewhat alkaline soils. Type is uncommon in the study area.

Alliance, Artemisia tridentata ssp. tridentata – Artemisia tridentata ssp. xericensis Dry Steppe & Shrubland Alliance, Artemisia tridentata – Mixed Shrub Dry Steppe & Shrubland Alliance and Artemisia tridentata ssp. wyomingensis Mesic Steppe & Shrubland Alliance. The gradational nature of infraspecific taxa in A. tridentata, outside of subsp. vaseyanana, seem insufficiently differentiated in the California botanical collections and the currently accepted associations in the USNVC lack strongly diagnostic species. We currently follow the second edition of A Manual of California Vegetation (Sawyer et al. 2009) by recognizing only Artemisia tridentata ssp. vaseyana (mountain big sagebrush) Alliance and a more broadly defined Artemisia tridentata.

Appendix E

_

Artemisia tridentata / Distichlis spicata Provisional Association (n=3)

ii) Artemisia tridentata ssp. vaseyana and/or Symphoricarpos rotundifolius dominate in the shrub layer. Found at higher elevations on slopes and ridges, often associated with Cercocarpus ledifolius, Abies concolor, and the winter-deciduous shrubs Holodiscus discolor, Prunus virginiana, P. emarginata, and shrubby Populus tremuloides.

Artemisia tridentata ssp. vaseyana Alliance (n=92)

(1) Artemisia tridentata ssp. vaseyana is strongly dominant to co-dominant in the shrub layer with Purshia tridentata, Tetradymia canescens, and/or Chrysothamnus viscidiflorus. Emergent Pinus jeffreyi and Juniperus occidentalis are often present although at low cover. Festuca idahoensis is dominant to co-dominant in the herb layer with Poa secunda, Achnatherum thurberianum, Pseudoroegneria spicata and/or Achillea millefolium.

Artemisia tridentata ssp. vaseyana / Festuca idahoensis Association (n=33)

(2) The sparse shrub layer is co-dominated by *Artemisia tridentata*, *Salvia dorrii* and/or *Chamaebatiaria millefolium*. Shrub diversity can be high but other shrub species will usually have very little cover. Herb cover is usually <10% absolute cover and may include *Penstemon deustus*, *Achnatherum thurberianum*, and *Mimulus suksdorfii*. Stands are on lava breaks or small escarpments where jumbled boulders of basalt and other volcanic rock are present.

Artemisia tridentata – Salvia dorrii – Chamaebatiaria millefolium Association (n=19)

- (3) Artemisia tridentata ssp. vaseyana dominates or co-dominates with mesic shrubs such as Symphoricarpos rotundifolius (a synonym for the Jepson manual's S. oreophilus), Ribes velutinum, and/or Prunus virginiana.

 Bromus carinatus and other mesic herbs are found in the understory.

 Artemisia tridentata ssp. vaseyana Symphoricarpos oreophilus / Bromus carinatus Association (n=29)
- (4) Symphoricarpos rotundifolius (a synonym for the Jepson manual's S. oreophilus) co-dominates in the shrub layer with Chrysothamnus viscidiflorus, but without Artemisia tridentata ssp. vaseyana. Stands with high cover of Wyethia mollis and low shrub cover key here. This type is indicative of disturbance (fire, grazing, clearing) and is successionally

related to stands formerly dominated or co-dominated by *Artemisia tridentata* ssp. *vaseyana*.

Symphoricarpos oreophilus Association (n=10)

c) Artemisia cana (ssp. bolanderi) is strongly dominant in the shrub layer. Chrysothamnus species may co-dominate in disturbed versions of this type. Herb layer may include vernal pool indicators such as Psilocarphus brevissimus and Navarretia spp. or more generally moist herbs such as Hordeum brachyantherum, Muhlenbergia richardsonis, and Juncus spp. Stands of this type occur on mesic sites including basin bottoms, stream terraces, swales, and flats.

Artemisia cana Alliance (n=55)

Artemisia cana (ssp. bolanderi, ssp. viscidula) / Poa secunda Association (n=44)

d) Purshia tridentata is always present with at least 50% relative cover and dominant to co-dominant in the shrub layer with Artemisia tridentata and/or Tetradymia canescens. If P. tridentata does not have at least 50% relative cover, and A. tridentata is important, key to Artemisia tridentata Alliance. A. tridentata may or may not be present. Juniperus occidentalis may be present in the overstory at low cover. Typically found on moderately steep, north facing slopes. If stands are disturbed by clearing or fire, Tetradymia canescens may replace P. tridentata as dominant shrub.

Purshia tridentata – Artemisia tridentata Alliance (n=51)

i) Purshia tridentata is dominant to co-dominant in the shrub layer with or without Artemisia tridentata. The herb layer is dominated by grasses including Poa secunda, Pseudoroegneria spicata, Achnatherum thurberianum, Festuca idahoensis, and/or Bromus tectorum.

Purshia tridentata – Artemisia tridentata Association (n=31)

ii) Purshia tridentata is dominant to co-dominant with Chrysothamnus viscidiflorus, Ericameria nauseosa, and/or Artemisia tridentata in the shrub layer. Substrate is very sandy and supports a very sparse herb layer that may include Achnatherum hymenoides, Phacelia ramosissima, and/or Hesperostipa comata. Locally stands are best represented on the stabilized dunes on the east side of the Madeline Plain.

Purshia tridentata – Artemisia tridentata / Achnatherum hymenoides Association (n=4)

iii) Tetradymia canescens or Tetradymia glabrata are strongly dominant in the shrub layer with other disturbance related species such as Chrysothamnus viscidiflorus and Ericameria nauseosa. Severe disturbance is indicated by lack of Purshia tridentata and Artemisia tridentata cover. The herb layer is

dominated by non-natives such as *Bromus tectorum*, *Tragopogon dubius*, and/or *Sisymbrium altissimum*.

Tetradymia canescens Provisional Association (n=11)

- 2) Stands of upland or wetland (riparian, basins, etc.) shrubs without conspicuous presence or dominance of the genus *Artemisia*.
 - a) Upland shrub stands.
 - i) Amelanchier utahensis or Cercocarpus montanus are dominant in the shrub layer.

Amelanchier utahensis – Cercocarpus montanus – Cercocarpus intricatus Alliance (n=2)

- (1) Amelanchier utahensis is strongly dominant in the shrub layer.

 Amelanchier utahensis Association (n=1)
- (2) Cercocarpus montanus is co-dominant to dominant in the shrub layer with *Artemisia arbuscula*.

Cercocarpus montanus / Pseudoroegneria spicata Association (n=1)

ii) Tetradymia canescens or Tetradymia glabrata are strongly dominant in the shrub layer with other disturbance related species such as Chrysothamnus viscidiflorus and Ericameria nauseosa. Significant recent disturbance is indicated by lack of Purshia tridentata and Artemisia tridentata cover. The herb layer is dominated by non-natives such as Bromus tectorum, Tragopogon dubius, and/or Sisymbrium altissimum.

Tetradymia canescens Provisional Association (n=11) of the **Purshia tridentata – Artemisia tridentata Alliance**

iii) Ribes velutinum is dominant in the shrub layer with Cercocarpus ledifolius, Ericameria nauseosa, Prunus virginiana, and/or Prunus subcordata. Leymus cinereus may be dominant in the herb layer.

Ribes velutinum Provisional Association (n=3) of the **Prunus emarginata – Holodiscus discolor Alliance**

iv) Chrysothamnus viscidiflorus dominates in the shrub layer without significant cover of Artemisia tridentata or Purshia tridentata. Poa secunda is generally present in the herb layer. In disturbed sites, Bromus tectorum may dominate the herb layer.

Chrysothamnus viscidiflorus Association (n=13) of the **Chrysothamnus viscidiflorus Alliance** (n=13)

v) Stands are composed of shrubs with evergreen, stiff or thickened leaves.

(1) Ceanothus velutinus is dominant to co-dominant in the shrub layer with Prunus emarginata, Symphoricarpos rotundifolius, and Artemisia tridentata. If C. velutinus is co-dominating with Arctostaphylos patula then key to the Arctostaphylos patula – Ceanothus velutinus Association (Arctostaphylos patula – Arctostaphylos nevadensis Alliance). Typically found on moderately steep (>10 degrees), north-facing slopes. Emergent Abies concolor may be present. Herb layer may include Bromus carinatus, Wyethia angustifolia, and/or Crepis acuminata. Evidence of fire is common (locally after fires, C. velutinus germinates from seed bank within burned stands of conifers or Cercocarpus).

Ceanothus velutinus Alliance (n=16)

(a) Ceanothus velutinus is strongly dominate in the shrub layer. Prunus emarginata and Artemisia tridentata (ssp. vaseyana) might be present as sub-dominants.

Ceanothus velutinus Association (n=11)

(b) Ceanothus velutinus is co-dominant with Prunus emarginata. Other shrubs like Symphoricarpos rotundifolius and Artemisia tridentata (ssp. vaseyana) are often present.

Ceanothus velutinus – Prunus emarginata – Artemisia tridentata Association (n=5)

(2) Tall shrubs or small trees of Cercocarpus ledifolius dominant to codominant in the mid/shrub layer. Other shrubs may include Artemisia tridentata (various subspecies), Symphoricarpos rotundifolius, Prunus virginiana, Ribes velutinum and/or Purshia tridentata. Juniperus occidentalis and Pinus ponderosa may be emergent in the tree layer but do not have enough cover to key to the Juniperus occidentalis Alliance or the Pinus ponderosa / Shrub Understory Alliance

Cercocarpus ledifolius⁴ Alliance (n=49)

(a) Artemisia tridentata ssp. vaseyana is typically co-dominant in the shrub layer with Cercocarpus ledifolius, and no other shrub species are present with comparable cover.

Cercocarpus ledifolius – Artemisia tridentata ssp. vaseyana Association (n=16)

(b) Cercocarpus ledifolius is strongly dominant with low cover of other shrubs such as Ribes velutinum, Symphoricarpos rotundifolius, and/or

⁴ *Cercocarpus ledifolius* is considered under separate tree and shrub alliances in the NVCS. However, there is much overlap in California so we put it in one shrub alliance following Sawyer et al. (2009).

Prunus virginiana. Artemisia tridentata is typically present at low cover. Typically found on rocky, north facing slopes and/or where Cercocarpus ledifolius is dense with a closing canopy.

Cercocarpus ledifolius Association (n=25)

(3) Arctostaphylos patula is strongly dominant to co-dominant in the shrub layer with Ceanothus velutinus, Cercocarpus ledifolius, and/or Artemisia tridentata ssp. vaseyana.

Arctostaphylos patula – Arctostaphylos nevadensis Alliance (n=13)

(a) Arctostaphylos patula is strongly dominant in the shrub layer though many other shrub species may be present at low cover including Cercocarpus ledifolius, Purshia tridentata, and/or Ceanothus velutinus. Herb layer is usually sparse and may include Poa secunda, Achillea millefolium or Castilleja applegatei.

Arctostaphylos patula Association (n=6)

(b) Arctostaphylos patula and Ceanothus velutinus co-dominate in the shrub layer with Cercocarpus ledifolius, Prunus emarginata, and/or Ceanothus prostratus. Herb layer is sparse and variable in species composition but may include Viola purpurea, Wyethia mollis, or Elymus elymoides.

Arctostaphylos patula – Ceanothus velutinus Association (n=7)

(4) *Chrysolepis sempervirens* is dominant in the shrub layer. Stands of this type are rare in this study area.

Chrysolepis sempervirens Association (n=1) of the Chrysolepis sempervirens Alliance (n=1)

- vi) Dominant or characteristic shrubs are soft-leaved members of the genus *Ericameria* or *Eriogonum*.
 - (1) Ericameria nauseosa is typically strongly dominant in the shrub layer with or without Artemisia arbuscula or Artemisia tridentata.

Ericameria nauseosa Alliance (n=64)

(a) The understory herb layer is characteristically sparse (<10%) and has a decent native component that may include *Poa secunda*, *Epilobium brachycarpum*, and/or *Pseudoroegneria spicata*.

Ericameria nauseosa Association (n=45)

(b) Evidence of disturbance from fire, grazing, or other clearing is present. Typically, the low diversity herbaceous layer is dominated by non-

native annual herbs such as *Bromus tectorum*, *Sisymbrium altissimum*, and *Taeniatherum caput-medusae*.

Ericameria nauseosa / Bromus tectorum Association (n=18)

(2) Dwarf shrub *Eriogonum* spp. (*E. vimineum*, *E. sphaerocephalum*, *E. prociduum*) are characteristically present even as low as <1% cover and usually no other shrubs are present with greater cover. Generally, on flats or exposed hilltops with significant volcanic cobble and/or gravel covering the soil surface. Total vegetation cover is usually <10% and often <5%. This type is related to the *Artemisia arbuscula* – *Eriogonum* (*microthecum*, *sphaerocephalum*) Association, but occurs on harsher sites where an evenly-distributed subshrub layer dominated by *Artemisia arbuscula* is unlikely.

Eriogonum spp. / Poa secunda Alliance (n=36)

Eriogonum sphaerocephalum / Poa secunda Association (n=35)

- vii) Dominant or characteristic shrubs are associated with old playas or lakeshores occurring on semi-alkaline, sandy, or clayey soils. Stands are only known from the southern portion of the study area.
 - (1) Krascheninnikovia lanata is dominant to co-dominant in the shrub layer.

Krascheninnikovia lanata Alliance (n=1)

(2) Atriplex canescens is dominant to co-dominant in the shrub layer with Psorothamnus polydenius and Tetradymia glabrata.

Atriplex canescens Alliance (n=1)

- viii)Dominant or characteristic shrubs are winter-deciduous members of the genus *Prunus* or *Holodiscus*.
 - (1) Holodiscus discolor, Prunus emarginata and/or Ribes velutinum dominate in the shrub layer. Symphoricarpos rotundifolius, Chrysothamnus viscidiflorus, Ericameria nauseosa, and Artemisia tridentata may be present as co-dominants or sub-dominants. Stands are found in forest openings or on rock outcrops.

Prunus emarginata – Holodiscus discolor Alliance (n=12)

(a) *Ribes velutinum* is dominant to co-dominant in the shrub layer with *Cercocarpus ledifolius* and/or *Prunus* spp.

Ribes velutinum Provisional Association (n=3)

(b) Holodiscus discolor is dominant in the shrub layer with Ericameria nauseosa, Chamaebatiaria millefolium, Artemisia tridentata ssp. vaseyana, Cercocarpus ledifolius, and/or Ribes velutinum.

Holodiscus discolor Association (n=4)

(c) Prunus emarginata is dominant in the shrub layer with Symphoricarpos rotundifolius, Ribes velutinum, and/or Amelanchier utahensis.

Holodiscus discolor is absent.

Prunus emarginata Association (n=8)

(2) *Prunus virginiana* or *Prunus subcordata* is dominant to co-dominant in the shrub layer. Typically found on rocky, moderately steep to steep (>10 degrees) north facing slopes.

Prunus virginiana Alliance (n=22)

(a) Prunus virginiana is dominant in the shrub layer with Symphoricarpos rotundifolius, Ribes spp., and/or Cercocarpus ledifolius. Herb layer is usually sparse and may include Leymus cinereus, Lupinus argenteus, Agastache urticifolia, and/or Crepis acuminata.

Prunus virginiana – Symphoricarpos rotundifolius Association (n=14)

- (b) Prunus subcordata is strongly dominant in the shrub layer with Ericameria nauseosa, Prunus virginiana, and/or Ribes velutinum. Prunus subcordata Provisional Association (n=4)
- b) Wetland shrub stands.
 - i) Stands associated with larger playas or former Pleistocene lakebeds on fine, clayey soils often with a distinctly light color relative to adjacent upland substrates. Sarcobatus vermiculatus is dominant to sub-dominant in the shrub layer with Artemisia tridentata, Atriplex confertifolia, and/or Chrysothamnus spp. Herb layer is sparse, typically <10%. Stands are found on flats adjacent to playas.</p>

Sarcobatus vermiculatus Alliance (n=26)

- (1) Sarcobatus vermiculatus is dominant to sub-dominant with Chrysothamnus viscidiflorus and/or Artemisia tridentata in the shrub layer.

 Sarcobatus vermiculatus Artemisia tridentata Association (n=15)
- (2) Sarcobatus vermiculatus is dominant to sub-dominant with Picrothamnus desertorum and/or Atriplex confertifolia.

Sarcobatus vermiculatus – Atriplex confertifolia – (Picrothamnus desertorum, Suaeda moquinii) Association (n=7)

ii) Shrub stands associated with non-alkaline wetlands such as streams, lakes, sloughs, or ditches. The genus *Salix* is dominant.

(1) Salix exigua is dominant or co-dominant in the shrub layer with Salix lasiolepis, Rosa woodsii and/or Ribes cereum.

Salix exigua Alliance (n=6)

(2) Salix lasiolepis is strongly dominant to co-dominant with Cornus sericea in the shrub layer. If Salix exigua is present, it is sub-dominant. Salix lasiandra var. lasiandra is absent.

Salix lasiolepis Alliance (n=9)

- (a) Rosa woodsii may be present in the shrub layer. A variety of wetland species can be found in the herb layer including Carex simulata, Artemisia douglasiana, Scirpus microcarpus, or Achillea millefolium.

 Salix lasiolepis Rosa woodsii / Mixed Herbs Association (n=9)
- (3) Shrubby Salix lasiandra var. lasiandra or S. lasiandra var. caudata (Salix lucida, Salix lasiandra in some taxonomies) is characteristic of the large shrub layer. Salix lasiolepis may be dominant.

Salix boothii –Salix geyeriana – Salix lutea Alliance (n=10)

- (a) Poa pratensis is often in the herb layer although it may have very low cover. Other herbaceous species may include Epilobium ciliatum, Agrostis gigantea, Mimulus guttatus, and/or Equisetum arvense.

 Salix lucida / Poa pratensis Association (n=9)
- (4) Betula occidentalis is dominant in the shrub layer with Salix lasiolepis and Rosa woodsii.

Betula occidentalis Alliance (n=1)

(5) Cornus sericea or Rosa woodsii is dominant or co-dominant in the shrub canopy.

Cornus sericea – Rosa woodsii – Ribes spp. Alliance (n=5)

(a) Cornus sericea is dominant to co-dominant in the shrub layer with Prunus virginiana or Salix scouleriana.

Cornus sericea Association (n=4)

(b) Rosa woodsii is greater than 50% relative cover in the shrub layer.

Rosa woodsii Association (n=1)

III. Herbaceous stands

- 1) Upland stands without any long-term accumulation of water. Stands may be on slopes, flats, or ridges, but are not typical of concave drainages or basins.
 - a) Stands dominated and/or characterized by native perennial grasses such as *Elymus smithii*, *Pseudoroegneria spicata*, *Elymus elymoides*, *Poa secunda*, and/or *Festuca idahoensis*.

Central Rocky Mountain Lower Montane, Foothill & Valley Grassland Group

i) Elymus smithii is present, with at least 20% relative cover, with other mesic herbs such as Juncus balticus and Eleocharis spp. The most extensive stands of this vegetation occur on the northern slopes of Shinn Mountain and adjacent areas to the north between 6000 and 7000 ft elevation. Stands range from concavities and swales to mesic middle slopes. Much of this area was affected by the 2012 Rush fire and the grasslands dominated or codominated by E. smithii as sampled 4-6 years after the fire appear successional to Purshia tridentata-Artemisia tridentata, or A. tridentata var. vaseyana alliance stands.

Elymus smithii Stands (n=1)

ii) Stands dominated and/or characterized by Festuca idahoensis, Elymus spicatus, and/or Poa secunda, without significant cover of Elymus smithii. Non-native annual grasses such as Bromus tectorum and Taeniatherum caput-medusae may exceed the cover of native grasses but total herbaceous nativity is usually >20% relative cover.

Festuca idahoensis – Pseudoroegneria spicata – Poa secunda Alliance (n=137)

- (1) Stands are characterized by *Pseudoroegneria spicata* and/or *Poa secunda*, usually on warmer aspects with rocky substrate. Non-native species such as *Bromus tectorum* or *Elymus caput-medusae* often codominate or dominate the herb layer but native cover is usually >20%. Other native herb species present include *Elymus elymoides*, *Epilobium brachycarpum*, *Blepharipappus scaber*, *Achnatherum thurberianum*, and/or *Lomatium spp. Festuca idahoensis* may be present but subdominant. Stands have typically burned within the past 10 years. *Pseudoroegneria spicata Poa secunda* Association (n=128)
- (2) Stands dominated or co-dominated by Festuca idahoensis with Bromus tectorum, Elymus elymoides, Pseudoroegneria spicata, and/or Achnatherum thurberianum. Compared to the Pseudoroegneria spicata –

Poa secunda Grassland Association, stands are generally found on upper slopes on neutral to cooler aspects above 5500 ft.

Festuca idahoensis – Pseudoroegneria spicata Provisional Association (n=6)

- b) Upland stands dominated by non-native annual grasses and/or herbs.
 - i) Stands widespread and not solely associated with pastures or human habitation. Usually associated with recent fire or clearing and often formerly dominated by woody plants including *Artemisia arbuscula*, *Artemisia* tridentata, Cercocarpus ledifolius, or Juniperus occidentalis (evidence of charred stems or stumps is often found nearby).

Intermountain Ruderal Steppe and Shrubland Group

(1) Stand with >75% relative cover of non-native herbs and grasses such as Bromus tectorum, Elymus caput-medusae, Ventenata dubia, Poa bulbosa, and Sisymbrium altissimum. Elymus elymoides may dominate or codominate although no single native species with significant cover is present. Signs of disturbance are typically present, such as fire, roads or trails, grazing, or Juniperus occidentalis removal.

Bromus tectorum – Elymus caput-medusae Alliance (n=109)

(a) Bromus tectorum is usually strongly dominant to co-dominant in the herb layer with Elymus elymoides, Sisymbrium altissimum, Erodium cicutarium, and/or Descurainia sophia. Elymus caput-medusae may be present but only as a sub-dominant. Elymus elymoides may be strongly dominant in areas with juniper removal. Low cover of shrubs such as Chrysothamnus viscidiflorus, Ericameria nauseosa, and/or Tetradymia glabrata may be present but usually patchy.

Bromus tectorum Association (n=53)

(b) Elymus caput-medusae is strongly dominant to co-dominant with Bromus tectorum, Bromus arvensis, Erodium cicutarium, and/or Lactuca serriola. If co-dominant with Ventenata dubia key to Ventenata dubia Provisional Association.

Elymus caput-medusae Provisional Association (n=33)

(c) Ventenata dubia is dominant to co-dominant with Elymus caputmedusae, Bromus tectorum, Bromus arvensis, and/or Elymus caputmedusae. Stands are in slightly more mesic sites compared to stands of Elymus caput-medusae Intermontane Provisional Association, including small swales and rocky flats with some water accumulation possible from spring to early summer.

Ventenata dubia Provisional Association (n=20)

ii) Stands strongly dominated by *Elymus elymoides* with all other herbaceous species with very little cover. Species diversity is very low and may have obvious signs of disturbance such as fire and/or Juniper removal.

Intermountain Semi-Desert Grassland Group

Aristida purpurea – Elymus elymoides – Poa secunda Alliance Elymus elymoides Provisional Association (n=4)

- iii) Stands of moist or upland lower slopes locally associated with ranch buildings and maintained pastures.
 - (1) Stands dominated by non-native Lolium perenne (Festuca perennis), with the bright-yellow flowered Lotus corniculatus conspicuous. Uncommon. Found in heavily grazed or disturbed lands adjacent to human modification.

Californian Ruderal Grassland, Meadow & Scrub Group Lolium perenne Alliance (n=1)

Lolium perenne – Lotus corniculatus Association (n=1)

- 2) Stands of marshes, bottomlands, basins, swales, meadows, vernal pools, or other areas that are moist, wet, or saturated for much of the growing season. Depending on the year some areas may be dry but have evidence of water flow or ponding.
 - a) Stands composed largely of short to tall perennial grasses and/or graminoids associated with alkaline and/or heavy soils of large basins, playas, or flats.
 North American Desert Alkaline-Saline Marsh & Playa Group
 - i) Stands characterized by saltgrass, *Distichlis spicata*, though other herbaceous species may have higher cover. May have other halophytes (*Bassia*, *Nitrophila*, etc.). Found at Horse Lake and expected on other Pleistocene alkaline lakebeds/playas. If *Juncus balticus* co-dominates then key here.

Distichlis spicata Alliance (n=4)

ii) Eleocharis rostellata is dominant in the herb layer. Rare and local at mineralized springs, forming a raised peat fen strongly dominated by *E. rostellata*. This species is a strong indicator of basic pH wetlands and is only locally represented from a few known sites in California.

Eleocharis rostellata Association (n=1)

of the *Eleocharis (palustris, rostellata)* Alliance (n=1)

iii) Grassland stands of relatively heavy soils (including clay mounds), not always in obvious alkaline basins, but often moist in early summer. *Elymus triticoides* or *E. cinereus* are obvious and consistent throughout stand and are dominant

to sub-dominant in the herbaceous layer with *Bromus tectorum*, *Poa secunda*, and/or *Descurainia sophia*. Stands are on lower slopes, often conspicuous following fires.

Elymus cinereus – Elymus triticoides Alliance (n=19)

(1) The large tufted perennial grass *Elymus* (*Leymus*) *cinereus* is dominant to co-dominant with *Poa secunda* and/or *Bromus tectorum*.

Elymus cinereus Association (n=14)

(2) Elymus triticoides dominant to co-dominant with Poa secunda. Poa secunda may be absent.

Elymus triticoides – Poa secunda Association (n=3)

- Stands of persistent fresh-water wetlands (wet meadows and stream-sides) or stands of seasonal fresh or somewhat alkaline wetlands.
 - Stands of seasonally drying edges of reservoirs, lakes, livestock ponds, or vernal pools and swales.
 - (1) Stands, in peak phenology, contain several genera typical of California vernal pools, including: *Eleocharis* (especially *E. acicularis*, or *E. macrostachya*), *Psilocarphus*, *Downingia* spp., *Gratiola*, and/or *Epilobium* (subgenus *Boisduvalia*).

Eleocharis macrostachya Alliance (n=17) of the Californian Vernal Pool Group

(a) Eleocharis macrostachya is co-dominant with other vernal pool species including Downingia bacigalupii, Marsilea vestita, and Trifolium cyathiferum.

Eleocharis macrostachya Vernal Pool Provisional Association (n=12)

(2) Stands, in peak phenology, contain several genera typical of seasonal or ephemeral wetlands of the Great Basin, from montane Eastern California, to E Oregon, and E Washington. Settings include vernally saturated or flooded flats and smaller vernal pools. The key species include *Navarretia*

leucocephala, Muhlenbergia richardsonis, Polygonum aviculare, and/or Downingia bacigalupii.

Navarretia leucocephala ssp. minima – Plagiobothrys cusickii
Alliance (n=37)
of the Oregon-Washington-British Columbia Vernal Pool Group

- (a) Taraxia tanacetifolia and/or Iva axillaris dominate to co-dominate with other Great Basin vernal pool species such as Polygonum aviculare, Psilocarphus brevissimus and/or Muhlenbergia richardsonis.

 Taraxia tanacetifolia Iva axillaris Provisional Association (n=24)
- (3) Stands without strong representatives from either the Californian or Eastern Oregon/Washington Vernal Pool Groups, but species more widespread and typical of slightly alkaline western interior seasonal wetlands such as *Muhlenbergia* spp., *Carex douglasii*, *Poa secunda* (moist meadow ecotypes), *Taraxia tanacetifolia*.
 - (a) Stands characterized by the presence of *Carex douglasii*.

 Carex douglasii Association (n=5)

 of the **Poa secunda Muhlenbergia richardsonis Carex douglasii**

of the *Poa secunda – Muhlenbergia richardsonis – Carex douglasii*Alliance (n=6) of the Rocky Mountain-North Pacific SubalpineMontane Mesic Grassland & Meadow Group

ii) Stands occurring in flooded, wet, moist, or saturated meadows, stream-sides, springs, or swales. Water is usually fresh and not strongly alkaline or salty. This is a large group that encompasses stands that hold moisture in the soil until mid to late summer or stands that dry out before mid-summer. Dominated by wet meadow sedges, rushes, and grasses.

Vancouverian – Rocky Mountain Montane Wet Meadow & Marsh Group

(1) Stands dominated by Solidago canadensis.

Solidago canadensis Alliance (n=1)

- (2) Stands dominated or co-dominated by Scirpus microcarpus.
 - Scirpus microcarpus Alliance (n=1)
- (3) Stands dominated or co-dominated by rushes (*Juncus* spp.) of several species. May be mixed with sedges or grasses, but rushes are most conspicuous.
 - (a) Juncus nevadensis is dominant to co-dominant with Juncus arcticus.

 Juncus nevadensis Association (n=3)

 of the Juncus nevadensis Alliance

(b) Juncus (balticus, mexicanus, arcticus) is dominant to co-dominant Trifolium hybridum, Poa pratensis, Achillea millefolium and other wetland herbs. If co-dominant with Deschampsia cespitosa then key to Deschampsia cespitosa Association in the Deschampsia cespitosa Alliance. If co-dominant with Distichlis spicata then key to Distichlis spicata Alliance.

Juncus arcticus var. balticus – (var. mexicanus) Association (n=27)

of the Juncus balticus - Juncus mexicanus Alliance (n=29)

- (4) Stands not clearly dominated by sedges or rushes. May be moist to relatively dry later in the growing season. Dominated by grasses or herbs of small to large stature.
 - (a) Stands dominated by relatively short native grasses.
 - (i) Hordeum brachyantherum dominant to co-dominant in herb layer with Juncus arcticus, Poa secunda, and/or Phleum pratense.

Hordeum brachyantherum Association (n=4)

of the **Danthonia californica – Deschampsia cespitosa – Camassia quamash Alliance** (n=4)

(ii) Moist meadow stands with *Danthonia unispicata*, and/or broad-leaved bulbiferous monocots such as *Triteleia hyacinthina* or *Camassia* spp. conspicuous. *Poa secunda* is usually present to codominant. Other herbs may include *Lomatium bicolor*, *Blepharipappus scaber*, and *Epilobium minutum*.

Danthonia unispicata – Poa secunda Association (n=25)

of the *Danthonia californica* – *Deschampsia cespitosa* – *Camassia quamash* Alliance (n=32)

- (5) Stands dominated by wet meadow sedges or spike rushes.
 - (a) Carex aquatilis and/or Carex lenticularis dominate the herb layer.

Carex aquatilis - Carex lenticularis Association (n=4)

of the Carex (aquatilis, lenticularis) Alliance (n=4)

(b) Carex simulata present and conspicuous.

Carex simulata Association (n=3)

of the *Carex simulata* Alliance (n=3)

(c) Carex scopulorum is dominant in the herb layer.

Carex scopulorum Association (n=1)

of the Carex scopulorum Alliance (n=1)

(d) Carex praegracilis is dominant to co-dominant in the herb layer.

Carex praegracilis Association (n=2)

of the Carex (pansa, praegracilis) Alliance (n=2)

(e) *Carex nebrascensis* is present and conspicuous and is evenly distributed. Stands may be dominated by other meadow species including *Juncus bufonius*.

Carex nebrascensis Association (n=5)

of the Carex nebrascensis Alliance (n=5)

(f) *Eleocharis quinqueflora* is dominant in the herb layer, stands are small and often associated with fens.

Eleocharis quinqueflora Alliance (n=1)

(6) Stands with co-dominant *Deschampsia cespitosa* with other wet meadow herbs including *Juncus balticus*, *Eleocharis macrostachya*, and *Juncus nevadensis*.

Deschampsia cespitosa Association (n=3)

of the *Danthonia californica* – *Deschampsia cespitosa* – *Camassia quamash* Alliance (n=3)

- iii) Stands dominated by larger non-native perennial pasture grasses (including Phalaris arundinacea, Phleum pratense, Poa pratensis, Agrostis gigantea).

 Western North American Ruderal Marsh, Wet Meadow & Shrubland

 Group
 - (1) Phalaris arundinacea is dominant in the herb layer with Juncus arcticus, Carex lenticularis, and/or Euthamia occidentalis.

Phalaris arundinacea Association (n=2)

of the **Phalaris aguatica – Phalaris arundinacea Alliance** (n=2)

(2) Stands dominated by Agrostis gigantea, A. stolonifera, Alopecurus pratensis, Phleum pratense, or Poa pratensis.

Poa pratensis – Agrostis gigantea – Agrostis stolonifera Alliance (n=4)

(a) Agrostis gigantea is dominant in the herb layer.

Agrostis (gigantea, stolonifera) Association (n=1)

(b) *Phleum pratense* and/or *Poa pratense* dominate or co-dominate in the herb layer.

Poa pratensis Association (n=3)

- iv) Stands dominated by broad-leaved annual or perennial herbs. These often have a shorter early season saturation period than typically adjacent meadows of the *Juncus balticus Juncus mexicanus* and the *Danthonia* spp. *Camassia* spp. Wet Meadow alliances.
 - (1) Small moist meadow stands dominated by the conspicuous trifoliate, hairy-leafed, pink-flowered, annual *Lotus unifoliolatus* (*Lotus purshianus*).

Californian Annual Grassland & Forb Meadow Group

Lotus unifoliolatus Provisional Alliance (n=4)

(2) Stands dominated by *Artemisia douglasiana*. Only known along an intermittent stream channel surrounded by coniferous forest on the western edge of the study area.

Temperate Pacific Freshwater Wet Mudflat Group Bidens cernua – Euthamia occidentalis – Ludwigia palustris

Alliance (n=1)

Artemisia douglasiana Provisional Association (n=1)

- v) Stands perennially flooded or saturated during the summer. Plants either emergent or floating at peak phenology.
 - (1) Stands of plants with stems or leaves emergent out of water during peak growing season, but not supported by water.

Arid West Interior Freshwater Marsh Group

(a) Wetlands (ponds, ditches, lake margins) dominated by *Typha* species. *Typha domingensis* Association (n=1)

of the Typha domingensis - Typha latifolia - Typha angustifolia Alliance (n=1)

(b) Wetlands dominated by Schoenoplectus americanus.

Schoenoplectus americanus Alliance

(2) Stands composed of anchored or unanchored floating-leafed hydrophytes on ponds, shallow lakes, or in slow moving streams or sloughs.

Western North American Temperate Freshwater Aquatic Vegetation Group (n=2)

3) Stands are on steep slopes, rock outcrops or cliff faces where there is very little soil for plants to inhabit and therefore, living vegetation is very sparse, not evenly distributed, and does not meet the minimum cover required to fit any of the tree, shrub, or herbaceous vegetation types listed above

Columbia Plateau cliff, scree and rock mapping unit

APPENDIX F: Glossary

The following terms with their respective definitions have been established in developing the vegetation classification, keys, and descriptions.

- Constancy, Cover-Abundance, and Related Terms Used in the key, descriptions and the vegetation constancy tables (codes from tables in parentheses):
 - Constancy (Con) Number of occurrences divided by the number of samples X 100%
 - Diagnostic A species or group of species whose relative constancy or abundance differentiates one vegetation type from another; the term can include character, constant, differential, and indicator species (Jennings et al. 2006).
 - Strongly dominant A species in the dominant lifeform stratum has 60% or greater relative cover.
 - Dominant A species in the dominant lifeform stratum has 50% or greater relative cover.
 - o **Co-dominant** Each species has between 30% and 60% relative cover.
 - Characteristic Present in at least 80% of the samples for that vegetation type, with no restriction on cover.
 - Abundant Present in 50 to 75% of the samples, with at least 50% relative cover
 - Usually/Often Present in 50 to 75% of the samples, with no restriction on cover.
 - Sometimes Present in 25 to 50% of the samples, with no restriction on cover.
 - Average (Avg) and Relative Cover Average cover for a taxon in a vegetation type is calculated as the sum of its 'absolute' cover values divided by the total sample size; relative cover is calculated as the comparative sum of cover values for one taxon compared to the sum of cover values of other taxa, in which proportional numbers are derived (see Cover section for more details).
 - Minimum (Min) and Maximum (Max) The minimum and maximum cover values that a taxon had from the surveys of a vegetation type. Values could be an absolute cover value (e.g., 1%) and/or a mid-point value of a cover class (e.g., 2.5% for a cover class of 1–5 %) depending on data available
- Cover The primary metric used to quantify the abundance of a particular species or a particular vegetation layer within a plot. It was measured by estimating the aerial extent of the living plants, or the "bird's-eye view" looking from above for each category. Cover in this mapping project uses the concept of "porosity" or foliar cover rather than "opacity" or crown cover. Thus, field crews are trained to estimate the amount of light versus shade produced by the canopy of a plant or a stratum by taking into account the amount of shade it casts excluding the openings it may have in the interstitial spaces (e.g., between leaves or branches). This is assumed to provide a more realistic estimate of the actual amount of shade cast by the individual

Appendix F

or stratum which, in turn, relates to the actual amount of light available to individual species or strata beneath it. However, as a result, cover estimates can vary substantially between leaf-on versus leaf-off conditions. Stands dominated by deciduous species (e.g., *Populus tremuloides*, *Toxicodendron diversilobum*) should be sampled during leaf-on since they will have substantially less cover when leaves are absent and may key to another type. Various subcategories of cover for species and vegetation are defined as follows:

- Absolute cover Refers to the actual percentage of the ground (surface of the plot or stand) that is covered by a species or group of species. For example, Pinus jeffreyi covers between 5% and 10% of the stand. Absolute cover of all species or groups if added in a stand or plot may total greater or less than 100% because it is not a proportional number.
- Relative cover Refers to the amount of the surface of the plot or stand sampled that is covered by one species (or physiognomic group) as compared to (relative to) the amount of surface of the plot or stand covered by all species (in that group). Thus, 50% relative cover means that half of the total cover of all species or physiognomic groups is composed of the single species or group in question. Relative cover values are proportional numbers and, if added, total 100% for each stand (sample).
- Dense/Continuous cover Used to describe individual layers of vegetation (tree, shrub, herb, or subdivisions of them) where there is greater than 66 percent absolute cover.
- Intermittent cover Used to describe individual layers of vegetation (tree, shrub, herb, or subdivisions of them) where there is 33-66 percent absolute cover.
- Open cover Used to describe individual layers of vegetation (tree, shrub, herb, or subdivisions of them) where the cover is less than 33 percent absolute cover.
- Sparse cover Used to describe individual layers of vegetation (tree, shrub, herb, or subdivisions of them) where the average cover value is <2% absolute cover (though the range in cover could be <1-9% cover).
- Emergent A plant (or vegetation layer) is considered emergent if it includes plants that rises above a predominant vegetation layer, but that are sparse in cover. It is considered as a member of the next tallest layer, but typically has an absolute cover < 10%.

Lifeform terms:

- Tree Is a one-stemmed woody plant that normally grows to be greater than 5
 meters tall. In some cases trees may be multiple-stemmed (ramifying) after fire or
 other disturbance, but size of mature plants is typically greater than 5 m and
 undisturbed individuals of these species are usually single stemmed.
- Shrub Is normally a multi-stemmed woody plant that generally has several erect, spreading, or prostrate stems and that is usually between 0.2 meters and 5 meters tall, giving it a bushy appearance. Definitions are blurred at the low and the high ends of the height scales. At the tall end, shrubs may approach trees based on disturbance frequencies (e.g., old-growth re-sprouting shrub species

Appendix F

- such as *Cercocarpus ledifolius*, etc., may frequently attain "tree size"). At the low end, woody perennial herbs or sub-shrubs of various species are often difficult to categorize into a single life-form; usually sub-shrubs (per USDA-NRCS 2011) were categorized in the "shrub" category.
- Subshrub (or Dwarf shrub): A multi-stemmed plant with noticeably woody stems less than 0.5 meter tall. May be easily confused with a perennial herb or small shrub. We lump them into the "shrub" category in stand tables and descriptions of vegetation types.
- Herb Is any vascular plant species that has no main woody stem-development, and includes grasses, forbs, and perennial species that die-back seasonally.
- Cryptogam Is a nonvascular plant or plant-like organism without specialized water or fluid conducting vascular tissue (i.e., xylem and phloem). Includes mosses, lichens, liverworts, hornworts, and algae.
- Stand Is the basic physical unit of vegetation in a landscape. It has no set size.
 Some vegetation stands are very small such as wetland seeps, and some may be several square kilometers in size such as desert or forest types. A stand is defined by two main unifying characteristics:
 - It has compositional integrity. Throughout the site, the combination of species is similar. The stand is differentiated from adjacent stands by a discernable boundary that may be abrupt or gradual.
 - o It has structural integrity. It has a similar history or environmental setting, affording relatively similar horizontal and vertical spacing of plant species. For example, a hillside forest formerly dominated by the same species, but that has burned on the upper part of the slope and not the lower is divided into two stands. Likewise, a sparse woodland occupying a slope with shallow rocky soils is considered a different stand from an adjacent slope of a denser woodland/forest with deep moister soil and the same species.
- Dominance by layer/stratum: Tree, shrub, and herbaceous layers are considered physiognomically distinct. Alliances are usually named by the dominant and/or characteristic species of the tallest characteristic layer (see tree-characterized, shrub-characterized, and herb-characterized vegetation definitions below). Average covers within the dominant layer reflect the "modal" concept of the health/age/environment of a particular vegetation type. For example, a higher average cover of woody plants within a stand not recently affected by disturbance reflects a mode of general availability of water, nutrition, and equitable climate, while lower average cover under similar conditions would reflect lower availability of these things.

Vegetation:

• Woodland and forest vegetation: In the National Vegetation Classification, a woodland is defined as a tree-dominated stand of vegetation with between 25 and 60 percent cover of trees and a forest is defined as a tree-dominated stand of vegetation with 60 percent or greater cover of trees.

Appendix F F3

- Shrubland vegetation: Shrubs (including dwarf-shrubs) are evenly distributed throughout the stand, providing a consistent (even if sparse) structural component, and one or both of the following criteria are met: (1) Shrubs influence the distribution or population dynamics of other plant species; (2) Shrubs play an important role in ecological processes within the stand. Shrub alliances typically have at least 10% absolute shrub cover.
- Herbaceous vegetation: Herbs are evenly distributed throughout the stand, providing a consistent (even if sparse) structural component, and play an important role in ecological processes within the stand, and the stand cannot be characterized as a tree or shrub stand.
- Nonvascular vegetation: Nonvascular organisms provide a consistent (even if sparse) structural component and play an important role in ecological processes within the stand.
- Semi-natural/ruderal vegetation: Stands characterized by naturalized non-native species. Examples include *Tamarix* spp., and *Brassica* spp. Note: the terminology for semi-natural versus ruderal plant communities is still under discussion with ESA Vegetation Panel and Hierarchy Review Working Group, and in the last 5 years the classification names have gone back and forth between these two terms.

National Vegetation Classification Hierarchy Levels:

- Class A vegetation classification unit of high rank (1st level) defined by a broad combination of dominant general growth forms adapted to basic moisture, temperature, and/or substrate or aquatic conditions (FGDC 2008).
- Subclass A vegetation classification unit of high rank (2nd level) defined by a combination of general dominant and diagnostic growth forms that reflect global mega- or macroclimatic factors driven primarily by latitude and continental position, or that reflect overriding substrate or aquatic conditions (FGDC 2008).
- Formation A vegetation classification unit of high rank (3rd level) defined by a Combination of dominant and diagnostic growth forms that reflect global macroclimatic conditions as modified by altitude, seasonality of precipitation, substrates, and hydrologic conditions (FGDC 2008).
- Division A vegetation classification unit of intermediate rank (4th level) defined by a combination of dominant and diagnostic growth forms and a broad set of diagnostic plant species that reflect biogeographic differences in composition and continental differences in mesoclimate, geology, substrates, hydrology, and disturbance regimes (FGDC 2008).
- Macrogroup A vegetation classification unit of intermediate rank (5th level) defined by a moderate set of diagnostic plant species and diagnostic growth forms that reflect biogeographic differences in composition and sub-continental to regional differences in mesoclimate, geology, substrates, hydrology, and disturbance regimes (FGDC 2008).
- Group A vegetation classification unit of intermediate rank (6th level) defined by combinations of relatively narrow sets of diagnostic plant species (including dominants and co-dominants), broadly similar composition, and diagnostic growth forms that reflect biogeographic differences in mesoclimate, geology,

Appendix F

- substrates, hydrology, and disturbance regimes (FGDC 2008).
- Alliance A classification unit of vegetation of low rank (7th level), containing one or more associations and defined by one or more diagnostic species, often of high cover, in the uppermost layer or the layer with the highest canopy cover. Alliances reflect physiognomy as well as regional to subregional climates, substrates, hydrology, and disturbance regimes (Jennings et al. 2006, FGDC 2008).
- Association A vegetation classification unit of low rank (8th level) defined by a diagnostic species, a characteristic range of species composition, physiognomy, and distinctive habitat conditions (Jennings et al. 2006). Associations reflect local topo-edaphic climates, substrates, hydrology, and disturbance regimes.

Other Classification Terms:

- Provisional Type A vegetation type that is not yet formally described, but expected to be an addition to the existing list of USNVC types for a project area. The type may be represented by plot samples (e.g, <10 samples), while it may or may not be particularly common or because it is localized in extent; however, it could be documented in additional location(s) outside of the study area.
- Conservation Rank Listed by the state Nature Conservancy Heritage Programs, including the California Department of Fish and Wildlife's Vegetation Classification and Mapping Program, these are the "Global" and "State" ranks, as seen below:
 - o **G1 and S1** Critically Imperiled—At very high risk of extinction due to extreme rarity. Often 5 or fewer viable occurrences and/or up to 518 hectares.
 - G2 and S2 Imperiled—At high risk of extinction due to very restricted range, very few occurrences, steep declines, or other factors. Often 6–20 viable occurrences, and/or 518–2,590 hectares
 - G3 and S3 Vulnerable—At moderate risk of extinction due to a restricted range, relatively few populations, recent and widespread declines, or other factors. Often 21–100 viable occurrences and/or 2,590–12,950 hectares.
 - G4 and S4 Apparently Secure—Uncommon but not rare; some cause for longterm concern due to declines or other factors. Often greater than 100 viable occurrences and/or more than 12,950 hectares.
 - G5 and S5 Secure—Common; widespread and abundant.

Abbreviations and Other Characters:

Parentheses "()" – When parentheses are used around a species name within a vegetation type name, it indicates that the species is often present as an indicator of that association or alliance, but it does not meet a threshold of 75% or more constancy. The parentheses may be used around the full scientific name or only around the species epithet. An example is the *Juniperus occidentalis / (Poa secunda – Festuca idahoensis – Pseudoroegneria spicata)* Woodland Association. If parentheses are only around the species epithet, it means that the genus is consistently present but another species could also be present from that genus. An example is the *Artemisia arbuscula – Eriogonum (microthecum,*

Appendix F F5

- *sphaerocephalum)* Shrubland Association, where the genus may be represented by one or more species found within the parentheses.
- Em dash "-" Separates taxa in a community name that are within the same stratum.

○ **Slash** "/" – Separates taxa in a community name that are in different strata.

Appendix F

APPENDIX G: Contingency Tables for the Applegate- Eagle Lake Subareas

The following contingency tables include both the Eagle Lake and the Applegate subareas to give the user a regional perspective of the types encountered in the region. Contingency tables are included for both the Alliance and the Association levels of the classification.

Appendix G 1

	Field Assessed Type Output O																															
																													300			
																				Sall 66 2 11 11 1 1 50 10 10 10 10 10 10 10 10 10 10 10 10 10				529				39 \$	*		To all some and to all some and the some and	
																								S			ď	18		Ø	S	
										3	Q												Š				13/	the	.0	ç,	1011	
										Ġ	Ĭ.											•	S.	**			200	8	A		The state of the s	
									69	0												S. Co	S			4	388	×	80		186	
									100	5			1720									A 16	š			çon.	Con Con	200	ð		Š	
									70				8	1			58			۶	8	, 50				100)	0	2	Š		5
								8	\$ 0	9			A STATE OF THE PARTY OF THE PAR				Ę,	5	S	in	80	9			ě	200	a. C	6	119	e .5	3 0	00
								Ċ	3 60	}		Q.	9			S	1		5	A.	8 6	30			2	100	0 .5	- 1	DY.	£ 6	6	'g
								öÇ	A.			S		_	9	Je !	0	25	لر	0, 8	0				(B)	8 3	00	3	A	4	A 4	Z
							c's	9 6	2		w.	E.		10	1	D. G	\$ 60	3	8	1	S)			,	100	\$	D'	1	30,	50	8 6	é
							S	000	م نھ	0 -	Q		13	20	20	100	3	Ş	8	S S	io ca			With the	6	\$ 5	10.1	, 3°	Di.	100		
				SS	155	8	5 :	5 .	F. 6	, 0	8	8	S	8	8	\$ 3	10	8	8 6	6	S. C.		128	5	3 2	00	.5	, to	S	Allie	00	
			Ò	o e	11/2	9.5	3	A	₹,	\$ 6	500	0	80	10	o' &	100	6		A	8 0	.0		0 3	\$ 0	8	0 0	70	6 %	0 3	3 8		
			Da	Syca	S	10	\$	1/18	ž 3	可	A	6	0	4	4	00	S	1.	\$ 5	000	in the	8 \$	8	8	500	1	8 3	2	50	10	A Mo	
			100	2	2	0 2	1	0/1/2	8	E.	S A	1	Tey.	167	500	Z E	The second	000	186	5	100	20	DO "	E .	2 72	A Co	F. 3	00	3	D 8	The Control of the Co	
		ż	2 %	De	4	80	Q C	8	6	2 5	200	S.	, O	8	2 2	420	100	No.	50 8		OF S	6	10	1	0 3		60	3 8	8	200	۶	
		300	Dougla Sando	5	o d	5 3	S. E.	2 3	0	Anonis and Inne	Friogon, 18 A. Miss. Caput	6 6	0	Mic	Western American	3	C. Co	10,00	5 5	Salivay III Unique Saloboy Obrallance	3 7	To Take	No.	100	Sale asology, Millows Tools Was	Flooding Alliano Dia Top Allianos	Silo	Syle	8	8 8	The company of the co	
Мар	é	5	0 3	3	S	Q	.00	S. C.	8	nie in	8, 20	The state of	mis	3	S. 20	lou.	3 0	30	3	\$ 5	S	0 %	S 5	8	. O .	S. S.	E .	3, 8	5	900	5	
Code Mapped Type	40	46	QO I	3	E :	5 0	\$ 15	5	2 4	A.	45	\$ \$	\$ Q5	3	200	g Q	\$0	4° 4	2 2	800	2 3	0	\$	QOO C	100	40 2	\$ 30	0	5	S 18	Â	
10000 Forest and Woodland Class	1	Ť	Ť	Т	Τ				Ť	Ť	Т	Τ,	ΠÌ			ΠÌ	Ť	Ť	ΓŤ	T	T	ΓÌ	Ť		П		T	Ť	Т	1	1	
11111 Abies concolor Alliance		13	1		1																								T	15	1	
12110 Populus tremuloides Alliance	П		5							T	1		M				į.										П		T	5	1	
14100 Central Rocky Mountain Ponderosa Pine Open Woodland Group		I	1	1		ijijij									ijĹ								ij	ijĹ					T	2		
14120 Pinus ponderosa / Shrub Understory Alliance				31	4	1						1					1													38	l .	
16110 Juniperus occidentalis Alliance	Ш	_		1	52	2				丄	1		Ш			\sqcup						Ш					Ш		丄	54	4	
16210 Cercocarpus ledifolius Alliance	Ш	_			2	29	Ш		Ш	丄		1	Ш		1	Ш	1		Ш			Ш	Ш				Ш	\perp		34	4	
22110 Ericameria nauseosa Alliance	Ш	4		1_	<u>_</u>		4	2	1	1	3	<u> </u>	Ш			ш			2		lacksquare	Щ		4_	\perp		1	1 1	Щ	16	4	
22120 Bromus tectorum - Elymus caput-medusae Alliance	Н	4	_	1	1	_	ш	13	2	4	4		Ш	_		\sqcup	_	_	1	_	\bot	Ш	_	_	\vdash	1	₩	1 1	4	19	4	
22210 Artemisia arbuscula Alliance	Н	4	_	1	1	-	\vdash	Ш	28	4	2		Н	4		\vdash	_	+	1	_	\perp	\vdash	4	4	\vdash	_	\vdash	_	4	32	4	
22220 Artemisia nova Alliance	\vdash	4	-		+	4-	\vdash		2	—	4 4	₩	Н	-			-	+	H		\vdash	H	-4-	4		_	\vdash	-	+	2	4	
22230 Eriogonum spp. / Poa secunda Alliance	H	+	-	+	+		H		3	#	1 1	1	2		-		-	+	2	+	\vdash	H	-			-	\vdash	4	+	5	4	
22310 Artemisia tridentata Alliance 22320 Artemisia tridentata ssp. vaseyana Alliance	\vdash	\dashv			-	4-			3	+	23	22	2			2	_	-	2	-	+	H	-4-	4	++	_	+	3	+	34 28	A	
22330 Purshia tridentata - Artemisia tridentata Alliance	\vdash	\dashv	+	╁	╁╴	4-	\vdash		1	+	2	22	12	\dashv	+-	2	+	+	H	┿	╁	\vdash		+-	╁┼	+	₩	+	┿	18	d	
24110 Chrysothamnus viscidiflorus Alliance	\vdash	\dashv	+	╁	╁	+-	2	H	-91	+	- 2	3	1.2	-+	1	+	-	+	\vdash	1	+	\vdash		+-	++	+	╁┼	+	┿	4	1	
31100 Western North American Montane Scrub Group	Н	\dashv	+	╁╴	╁╴	1	- 2	H	\vdash	+	+	+	Н	\dashv	+	+	\dashv	+	\vdash	+*	+	\vdash		+	++	+	\vdash	+	╈	0	1	
31110 Ceanothus velutinus Alliance	\vdash	\dashv	\dashv	╁	╁╴	+-	\vdash	H	\vdash	+	+	+	Н	\dashv	5	+	\dashv	+	\vdash	\dashv	+	\vdash		+-	+	_	\vdash	+	╈	5	1	
31120 Prunus emarginata – Holodiscus discolor Alliance	\vdash	✝	+	1	1	1	\vdash		\vdash	o	\top	1	H	_	Ť	5	十	+	\vdash	3	+	\vdash		+	1 1	_	1 1	_	╈	9	1	
31130 Arctostaphylos patula - Arctostaphylos nevadensis Alliance		7		#	1				H	十	\top		t		3		6	1	H				-1	7	1	-	Ħ	1	+	9	1	
32110 Festuca idahoensis - Pseudoroegneria spicata - Poa secunda Alliance	\Box	7	_	T.	1		1	4	3		1 2	1	H			П	1	1	П	_	5		7	1			\Box	丁	1	28	i	
32120 Elymus smithii Unique Stands	П	T								T			П														П		T	0	1	
41110 Artemisia cana Alliance	П	T								T	2		П					T	4					ΪD			П		T	6	1	
41120 Salix boothii – Salix geyeriana – Salix lutea Alliance																								1	1					2	l l	
41130 Prunus virginiana Alliance										I					1					3										4	l	
41300 Vancouverian - Rocky Mountain Montane Wet Meadow and Marsh Group	Ш												Ш								1		3				Ш	1		5		
41360 Danthonia californica – Deschampsia cespitosa – Camassia quamash Alliance																					1		1							2	Į.	
41370 Juncus balticus - Juncus mexicanus Alliance				ij.				3							i i				2		8	1	9	ij.				2	2	25		
41380 Poa secunda - Muhlenbergia richardsonis - Carex douglasii Alliance			-													-300 30	10				1		2	2		1				4		
43110 Salix exigua Alliance	Ш	_			_				Ш	丄						Ш			Ш	1		Ш					Ш		┸	1	4	
43110 Salix Iasiolepis Alliance	Щ	4			1		\vdash	Ш		Д.	\perp	_	Ш	4	4	\sqcup		\perp	Щ			Щ			$\perp \perp$		\sqcup		1	0	4	
44110 Eleocharis (acicularis, macrostachya) Alliance	ш	4	_	1_	1_	1	Ш	Ш	1	—	_	_	Ш	Щ	4	Ш	_	\bot	Ш		3	Щ	4	4	ш	1	\sqcup	2	_	7	4	
44210 Navarretia leucocephala ssp. minima - Plagiobothrys cusickii Alliance	₩	4	_	+	+	4	\vdash	Н	$\vdash \vdash$	+	+	-	\sqcup	4	4	+	_	+	${f \longmapsto}$	+	+	$\vdash \vdash$	4	4	\vdash	\perp	\sqcup	1	+	1	4	
47110 Sarcobatus vermiculatus Alliance	\vdash	4	_		+		\vdash	Н	$\vdash \vdash$	+	+	-	\vdash	4	4	\vdash	_	+	$\vdash \vdash$	+	+	\vdash	_	4	₩	+	\vdash	_	+	0	4	
48110 Distichlis spicata Alliance	\vdash	+	-	-	1		H	Н	$\vdash \vdash$	+	+	-	\vdash		-		- 4	+	$\vdash \vdash$	+	+	\vdash	_		H	-	↤	_	+	0	4	
48120 Elymus cinereus – Elymus triticoides Alliance 61100 Columbia Plateau cliff, scree and rock Mapping Unit	\vdash	\dashv		1	╁		\vdash	H	\vdash	+	+	-	Н	+	+	\vdash	_	+	$\vdash \vdash$	+	\vdash	\vdash		+	╁┼	+	\vdash	+	2	2	1	
Grand Total	1	13	6 4	20	60	20	7	22	11	1 1	2 20	20	17	0	1 10	7	8 1	1 1	12	1 7	10	1	13 7	7 1	1	0 2	1	6 5	2	417	1	
Grand rotal		13	U	3.	00	30		22	44	1 2	2 30	30	11	U	1 10		0		12		19		10 4	4	100	0 3		0 0	1	41/	1	

Appendix G 1

Contingency Table for the Applegate-Eagle Lake Subareas - Association

						Field Assessed Type														oe																
								* 45g	6	.6	(4)	1800 E										158 A330														
								Secondary Secondary	7	SSOCIETE	Salara Fortage	e e						Sold of the second		d	6	California								6		9				
					(C)		Puller	Somete)	Solution Sensis	Seudo			Colembo.				Soul William	1488		4500%	/Brom	491						Mars		Societo		A Sign	920			81138
					* 4 * 50 Q	To Seller	Tontage of	S. A.	TO SE	# 1848. P	2 8 8 W	17. 4sg	7			20	A CONTRACT	2	Sept.	Hara .	Salles S	1088					Carlos.	, (g		S A S	and a	, 40,	"Sall Alle		j	N NOW
				,		Wood and the state of the state	The same	The state of the s	W (Car)	19 Sep. 19 Sep	Talle I		(A)	8		Dominal Control	So-	4			and and a	10 m	}			g.		45500/8	4 8	, A	17 Sept. 18	4 3 2 3 2 3	3200 S	8	Se Contraction of the Contractio	,
				No.	100		8 4	Sales Sales	T. Ball	Soula,			7.4 %	Societios	o de la constante de la consta		S	A Coulse		Mayou.		A 48 00 00 00 00 00 00 00 00 00 00 00 00 00	9000		e	108		er	COUNE)	Maylour, S.			, ,		400	
							Set De la Contraction de la Co		To all	A TO				(5) at 4s.	A		() ()					Social Party		2.2				,38p. U.					1 4 1 1 1 1 1 1 1 1 1 1 1 1 1 1 1 1 1 1		e de la companya de l	24 480 70 704
		Chass	P Popular	8 July 4		5	The title of		A A	A Maria					Engo.	Sounds and a	Sales Sales			1 8 1 1 1 1 1 1 1 1 1 1 1 1 1 1 1 1 1 1	Samuel Semilate	STATE OF THE STATE	1800 P					Solation of the second	8 day	The state of the s	1 0 0 0 0 0 0 0 0 0 0 0 0 0 0 0 0 0 0 0	Taring S	Vorte 12 4 5 4 5 4 5 4 5 4 5 4 5 4 5 4 5 4 5 4	S 8 2 3	8 M	
		Soulana V	Page 1	1 2 m	1 1 1	8 4 F	The state of	The state of	Sellon Sellon		1 1 1 1 1 1 1 1 1 1 1 1 1 1 1 1 1 1 1			Sold Sold Sold Sold Sold Sold Sold Sold	The state of	Tale A					7 3 3	the month	Salar Salar	A Della	Special Section of the Section of th		A Man	S A A	B. C.	100				A STATE OF THE STA	1 1 1 1 1 1 1 1 1 1 1 1 1 1 1 1 1 1 1	and other
	1,00	888	Les from	A STATE OF THE STA		1 2 3	Sale Sale	200	Sale of the sale o	Sapas Salas	1 1 1 1 1 1 1 1 1 1 1 1 1 1 1 1 1 1 1 1			1/4 at 2)	Sa no	A ST	18 16 16 16 16 16 16 16 16 16 16 16 16 16				Sen Non	Sales of	San					1013	Shaffer	Sales de la constante de la co	A PARTY OF THE PAR		1000	10 80 E	The Pa	,
Map Code Mapped Type 10000 Forest and Woodland Class	1		1 3				1 1	The state of	888	19 19	1	1	4 4	4 4	A Ang	A A	* * * ·	\$ 5.		1 1	3 8	3 4	1			# .	1 6	1	1	28 L.			1 1	1	3 2	7 1
11110 Abies concolor Alliance 11111 Abies concolor - Pinus ponderosa / Amelanchier alnifolia Association	5	8	H		Н	H	1			\pm	8	H			\blacksquare	\blacksquare						\blacksquare										Н			6	
12/10 Populus tremuloides Alliance 12/11 Populus tremuloides / Symphoricarpos rotundifolius Association 14/100 Central Rocky Mountain Ponderosa Pine Open Woodland Group	Ħ	Ш	5 1	1				H	H			H			\dagger	+		+			+	+	+						\parallel				+		5 2	
14111 Pinus ponderosa - Juniperus occidentalis / Artemisia tridentata - Purshia tridentata Association 14112 Pinus (jeffreyi, ponderosa) / (Ceanothus prostratus - Purshia tridentata) Association		H	Ï	2 7	4		1		1						П	\blacksquare					\blacksquare	Ħ	\blacksquare	Н					\parallel						13	
14420 Pinus ponderosa / Shrub Understory Alliance 14420 Pinus ponderosa / Arctostaphylos patula - Punshia tridentata Association 15124 Pinus jeffreyi Artemisia tridentata ssp. vaseyana / Festuca idahoensis Association	Ħ	Ш	Ħ	1 1	2 0		1														\blacksquare	\pm		1											3	
16113 Juniperus occidentalis Alliance 16115 Juniperus occidentalis / (Poa secunda - Festuca idahoensis - Pseudoroegneria spicata) Association	Н	Ш	\pm		ĦŤ	1 1	1									\pm					\pm	\pm					H		\pm						2	
16117 Juniperus occidentalis - (Pinus jeffrey) - Pinus ponderosa) / Cercocarpus ledifolius Association 16118 Juniperus occidentalis / Arternisia arbuscula / Poa secunda Association 16119 Juniperus occidentalis / Arternisia tridentata - Purshia tridentata Association	Ħ	Н	H	1		1	19	2							Ħ	1					Ħ	Ħ	H			H							#		13	
16210 Cercocarpus ledifolius Alternisa tridentata sp. vaseyana Association	H		\blacksquare	Ħ	Ħ	H	1	1	16 1	H		#	Н		Ħ	16		1	H		Ħ	Ħ	1			#		H	Ħ		H		Ħ		2	
18212 Cercocarpus ledifolius Association 22111 Ericameria nauseosa Association 22112 Ericameria nauseosa /Bromus tectorum Association			П				1		6 5	1 1				1		\blacksquare					\blacksquare	Ħ				2							1	1	7	
22112 Enternina hatesector 3 fromus tector un Association 22120 Bromus tectorum - Elymus caput-medusae Alliance 22121 Bromus tectorum Association	Ħ	H	Ħ		H	H	Ħ	H	H		1 4	5	1	#	Ħ	#		Ħ	H		Ħ	Ħ	H		H	1	H		$^{+}$	1	H	Н	1	1	0	
22122 Elymus caput-medusae Provisional Association 2210 Arternisia arbuscula Alliance 22211 Arternisia arbuscula / Poa secunda Association		П	H						\blacksquare			3	1			\blacksquare			Ш		\blacksquare	H				Η,									0	
22213 Artemisia arbuscula / Bromus spp Elymus caput-medusae Association 22214 Artemisia arbuscula - Eriogonum (microthecum, sphaerocephalum) Association			Ħ				1					1	2 5	3	2	Ħ		H			Ħ	Ħ	H			Ħ	Ħ		H					Ħ	8	
22221 Artemisia nova / Poa secunda Association 22231 Eriogonum sphaerocephalum / Poa secunda Association		Ш	П										2	3	1	1		H			H						H						H		5	
22310 Artemisia tridentata Alliance 22311 Artemisia tridentata / Districhlis spicata Provisional Association 22313 Artemisia tridentata Association		H	Ħ			H				Ħ		H	1		Ħ	11 :	2	1		2			H			1					H		1		1 19	
22317 Artemisia tridentata - (Ericameria nauseosa) / Bromus tectorum Association 22320 Artemisia tridentata ssp. vaseyana Alliance		Ш						Е					2			5 5	5			1	П					1									14	
22321 Arternisia tridentata ssp. vaseyana - Symphoricarpos oreophilus / Bromus carinatus Association 22322 Symphoricarpos oreophilus Association 22323 Arternisia tridentata ssp. vaseyana / Festuca idahoensis Association	H	Н	H	Ħ				H								1	1 1 1	9	1	1		H							Н				H		1 14	
22330 Purshia tridentata - Artemisia tridentata Alliance 22331 Purshia tridentata - Artemisia tridentata Association 22335 Purshia tridentata - Artemisia tridentata Association		Ш										H	4			4	1 4 4	1		42	\blacksquare					H				2					0	
24111 Chrysotharmus viscidiflorus Association 31100 Western North American Montane Scrub Group	Ħ	Ħ	\pm				Ħ	Ħ	H	1 1		H			Ħ	#	Ħ			12	Ħ	1	H		Ħ	#	1		\forall	Ħ	H	Н	#		4	
31110 Ceanothus velutinus Alliance 31111 Ceanothus velutinus Association			H		Н				3			H				H		H				3	H			H						H			3	
31121 Prunus emarginata Association 31122 Holodiscus discolor Association 31123 Ribes velutinum Provisional Association	Ħ	H	\forall				Ħ	H	Н			- 14			†	+	H		н		Ħ	3 2						2	\Box			Н	#		2	
31131 Arctostaphylos patula Association 31132 Arctostaphylos patula - Ceanothus velutinus Association		Ш	П													П		H			1	1		2	П										6	
32110 Festuca idahoensis - Pseudoroegneria spicata - Poa secunda Alliance 32111 Pseudoroegneria spicata - Poa secunda Association 32112 Festuca idahoensis - Pseudoroegneria spicata Association	H	Н	+			H															\blacksquare	+			5 1			3	\blacksquare						19	
32120 Elymus smithii Unique Stands 41110 Artemisia cana Alliance		Ш	\Box						П						П						\Box							П	\neg							
41111 Artemisia cana (ssp. bolanderi, ssp. viscidula) / Poa secunda Association 41120 Salix exigua Alliance 41130 Prunus virginiana Alliance	H		Ħ				Ħ		H				Ħ		Ħ	-					1	Ħ				1 4	1 1		$^{+}$				#		1 2	
41131 Prunus virginiana / Symphoricarpos rotundifolius Association 41300 Vancouverian - Rocky Mountain Montane Wet Meadow and Marsh Group		Π	H		H			H				+4	Н			\blacksquare		+				\blacksquare					1	2	1 3	3 6	H			1	1 5	
41370 Juncus batticus - Juncus mexicarus Alliance 41371 Juncus arcticus var. batticus - (var. mexicarus) Association 41380 Pos secunda - Muhlenbergia richardsonis - Carex douglasii Alliance	H		Ħ								1	2			\parallel	H		H			Ħ	H	H			1 1	H	4	4 1	2			1	1 1	13	
41382 Taraxia tanac etifolia - Iva axillaris Provisional Association 41441 Hordeum brachyantherum Association	Н	Ш	\pm					Н	Н						\pm	\pm		$\pm \pm$			\pm	#								\pm	H		1		0	
43110 Salix lasiolepis Alliance 43120 Salix boothii - Salix geyeriana - Salix lutea Alliance 43121 Salix lucida / Poa pratensis Association	П		\Box			8.8		П	П		ПП				\neg	$\neg \neg$	\top	TT			\neg	\top	\Box	П				П	\neg		TT		$\neg \neg$		0	
44111 Eleocharis macrostachya Provisional Association 44210 Navarretia leucocephala ssp. minima - Plagiobothrys cusickii Alliance						9 9								19 9	П												1 11 1							1 1 2	0	
47110 Sarcobatus vermiculatus Alliance 48110 Distichiis spicata Alliance 48121 Elymus cinereus Association		Ш	\neg			38.8	8 8 8		П					3 2 1	П	\neg				18 8 1							3 3 3		\neg	8 8	10.0		1		1	
48122 Elymus triticoides - Poa secunda Association 61100 Columbia Plateau cliff, scree and rock Mapping Unit			Ħ									H			Ħ						\blacksquare														0 2 2	
Grand Total	1 5	8 1	5 1	4 8 2	2 17	1 8	27 13	11 1	22 7	3 4	3 4	15 1	22 13	6 1	2 2	0 22 1	4 2 13	2 0 16	1 0	16 0	1 1	5 4 2	1 1	7 2	7 2	1 2 10	1 3	2 19	5 8	2 1 1	1 1	0 0	2 1 6	3 2	2 409	l

Appendix G 2