# 2021 Suisun Marsh Vegetation Map Update Solano County, California

June 2024

A Report to the California Department of Water Resources

# Prepared by:

Geographical Information Center
North State Planning and Development Collective
California State University, Chico

Malak Saleh, Biologist Interpreter Kristin Quigley, Lead Biologist Interpreter Jaclyn Deloach, Biologist Interpreter Erik Fintel, Project Manager Laura Askim, Biologist Interpreter







# **Executive Summary**

This report summarizes the methods and results of the 2021 Suisun Marsh triennial vegetation map update. This update by the Geographical Information Center (GIC) of the North State Planning and Development Collective at California State University, Chico is part of an ongoing triennial vegetation monitoring program for the Suisun Marsh. The project tracks changes in the Suisun Marsh vegetation over time to fulfill specific permit requirements of the Suisun Marsh Plan of Protection of 1984, the Suisun Marsh Preservation Agreement of 1986, and the 2015 Suisun Marsh Preservation Agreement. This is the seventh update using the current mapping standards originally implemented in 1999. All of the previous vegetation maps from 1999 to 2018 can be viewed and downloaded using the online California Department of Fish and Wildlife (CDFW) Biogeographic Information and Observation System (BIOS); the links to the associated reports are included in the map metadata. For detailed information regarding the history and evolution of this project, see Appendix A in the 2012 update report (Boul and Keeler-Wolf 2016).

The final map covers 91,486 acres, containing vegetation and land use polygons ranging from 0.001 acres to 304 acres and averaging 1.7 acres. The tidally influenced acreage is covered by 6,665 vegetation polygons; 32,956 vegetation polygons cover the leveed acreage.

The primary and secondary Salt Marsh Harvest Mouse (SMHM) habitat types listed in the Bay Delta Conservation Plan (DWR 2013) were used to calculate the potential habitat for SMHM. The 2021 triennial vegetation update suggests there are 46,661 acres of potential habitat in Suisun Marsh, with approximately 81% of this habitat in leveed areas, and the remaining habitat in tidally influenced areas. The leveed areas have seen a 6.5% decrease in potential habitat since 2018, and an overall 9.2% decrease since 1999. The tidal areas of the Marsh have seen a 2.2% increase in potential SMHM habitat since 2018, with an overall 59.3% increase since 1999. Over the entire marsh, potential habitat has decreased by 5% since 2018 and 1% since 1999.

The distribution and spread of non-native plant species of concern were also analyzed across the entire marsh, as well as within each of the four management regions. The non-native species of concern include: *Arundo donax, Carpobrotus edulis, Cortaderia selloana, Eucalyptus* spp., *Lepidium latifolium, Phragmites australis,* and *Salsola soda*. Comparisons were made between current distributions and the original 1999 map and the previous 2018 map. The most substantial increase occurred in *Phragmites australis*, the most widespread non-native species of concern in the Marsh. *P. australis* has increased from 693 acres in 1999 to 4,296 acres in 2018, and 4,400 acres in 2021. Full change analysis and discussion of each species can be found further on in this report.

# **Table of Contents**

INTRODUCTION	1
METHODS	4
FIELD DATA COLLECTION	4
2021 AERIAL PHOTOGRAPH INTERPRETATION, HEADS-UP DIGITIZING, AND ATTRIBUTING	4
Mapping Rules	4
MAP ATTRIBUTES	4
Methods for Analysis	5
ACCURACY ASSESSMENT	7
RESULTS	8
Mapping	8
VEGETATION CHANGE ANALYSIS	8
Salt Marsh Harvest Mouse Habitat	
Non-Native Species of Concern	12
DISCUSSION, CONCLUSIONS, AND RECOMMENDATIONS	21
Salt Marsh Harvest Mouse Habitat	21
Change in Tidal Habitat	23
Non-Native Species of Concern	24
Changes in Slough Cover	24
_FUTURE MAPPING EFFORTS	24
LITERATURE CITED	26
Tables	
Table 1: Total acreage and polygons mapped in the 2021 Suisun Map Update	8
Figures	
Figure 1: Location of the Suisun Marsh study area	1
Figure 2: A map showing the four geographic management regions (1-4) in the Suisun Marsh	7
Figure 3: The acreage and distribution for the potential Salt Marsh Harvest Mouse habitat	
Figure 4: 2021 Salt Marsh Harvest Mouse habitat by region and habitat type (leveed or tidal)	10
Figure 5: Acreages of the less abundant non-native species of concern	
Figure 6: Acreages of the more abundant non-native species of concern	
Figure 7: Arundo donax distribution by management region	
Figure 8: Carpobrotus edulis distribution by management region	
Figure 9: Cortaderia selloana distribution by management region	
Figure 10: Eucalyptus spp. distribution by management region	
Figure 11: Lepidium latifolium distribution by management region	
Figure 12: Phragmites australis distribution by management region	
Figure 14: Example of Bare Ground	
Figure 15: Example of Levee Break.	
TIGUIC 19. Example of Levee Dicak	23

# **Appendices**

**Appendix A:** Suisun Marsh Vegetation Classification and Hierarchy

**Appendix B**: Vegetation Type Descriptions in Suisun Marsh

Appendix C: Map Classes Used to Map Suisun Marsh

**Appendix D**: 2021 Vegetation Mapping Attributes and Descriptions

**Appendix E**: Salt Marsh Harvest Mouse Habitat by Vegetation Mapping Type

**Appendix F:** Acreage and Acreage Change of Salt Marsh Harvest Mouse Habitat

**Appendix G:** Acreage and Acreage Change of the Non-Native Species of Concern

**Appendix H**: Reconnaissance Field Form and Protocol

# Introduction

Note: This introduction is credited to CDFW's Vegetation Classification and Mapping Program (VegCAMP 2018).

The Suisun Marsh is located in Solano County, CA, and is part of the San Francisco Bay / Sacramento—San Joaquin River Delta estuary ecosystem (Figure 1). It is one of the largest contiguous brackish marshes remaining in the United States, covering over 69,000 acres of tidal and managed seasonal wetlands. This Marsh is a key wintering area for waterfowl and supports several sensitive plant and animal species. Since 1999, the Marsh has experienced significant variations in salinity conditions, including prolonged droughts. Plant communities can be expected to change over time due to these natural environmental factors, but also from direct management activities such as flooding regime changes, weed control, and plantings, as well as from accidental introductions of invasive weeds and levee breaches.



Figure 1: Location of the Suisun Marsh study area.

As part of the monitoring program in the Plan of Protection for Suisun Marsh and as required in the 1981 US Fish and Wildlife Service Biological Opinion, a Triennial Vegetation Survey is necessary to monitor changes in Salt Marsh Harvest Mouse (SMHM) habitat. The current methodology for this survey was adopted in 1999 (Keeler-Wolf and Vaghti 2000) and uses aerial photography in combination with ground verification to document the overall vegetation composition of the Marsh and to monitor SMHM habitat. The methodology documents the changes in preferred habitat for the SMHM and gathers vegetation information for a variety of other purposes.

This methodology followed the National Vegetation Classification (NVC) standards and resulted in a vegetation classification based on quantitative vegetation sampling (Appendix A). The vegetation classification was used to create vegetation type descriptions (Appendix B) and a mapping classification (Appendix C). While the mapping classification is based on the vegetation classification, the mapping classification is limited by what is discernable from the aerial imagery. It also includes mapping units that are not currently accepted NVC vegetation types and mapping units that represent land use or non-vegetated types. Since the 1999 map, there have been updates in 2000, 2003, 2006, 2009, 2012, 2015, and 2018. This report documents changes based on the 2021 vegetation map update.

As requested by the Department of Water Resources (DWR) and with CDFW Bay Delta Region agreement, for each map update, vegetation change has been analyzed for tidal wetlands, leveed wetlands, and marsh-wide. Tidal wetlands (including muted tidal wetlands) are those areas naturally affected by regular tidal fluctuation. These areas may or may not be vegetated with vascular or non-vascular plants, and may or may not have any evidence of human modification such as ditches, excavations, levees, or berms. The leveed-managed wetlands are those areas that are completely enclosed by exterior levees, with water application and drainage controlled through water management infrastructure.

The 2000 remap effort (<u>Vaghti and Keeler-Wolf 2001</u>) was an exploratory change detection study designed to define significant changes in vegetation in the Suisun Marsh ecosystem. Less than 1% of the polygons changed between June 16, 1999, and July 2, 2000. These minor changes included a net loss of 65 acres for *Salicornia pacifica* vegetation types, an 18-acre increase in vegetation dominated by *Lepidium latifolium*, and a 143-acre decrease in Annual Grasses. From this exploratory change detection, it was determined that the map update process would occur every three years.

The 2003 remap effort (Vaghti and Keeler-Wolf 2004) showed a 16.8% change in the vegetation across the entire study area since the 1999 product. Medium Wetland Graminoids, *Bolboschoenus maritimus*, Short Wetland Herbs, Medium Wetland Herbs, and *Bolboschoenus maritimus* – *Salicornia pacifica* were the five types with the greatest increase in acreage. *Distichlis spicata*, *Salicornia*, *Distichlis spicata* – Annual Grasses, *Distichlis spicata* – *Salicornia pacifica*, and Open Water were the five types with the greatest decrease in acreage over the study period. Also determined was a 16.7% change in leveed wetland vegetation and a 17.2% change in tidal wetland vegetation.

The 2006 remap study (<u>Boul and Keeler-Wolf 2008</u>) used the 1999 vegetation map as the baseline and followed the 2000 and 2003 change detection methodology. Several vegetation changes found in the 2006 update were of note: 1) a 174% increase in flooded wetlands (due to severe storms resulting in levee breaches), 2) a net loss of 945 acres of *Salicornia pacifica* vegetation types since 1999, 3) a net gain of 780 acres of *Phragmites australis* since 1999, 580 acres of which established since 2003, and 4) acreage decrease or stabilization of several of the non-native species of concern. Several issues with the remapping process and change detection protocol emerged and VegCAMP suggested changes to the protocol. These were implemented in the 2009 vegetation remap.

The 2009 remap study (<u>VegCAMP 2012</u>) used an updated protocol developed to accommodate advances in available technology and mitigate past inconsistencies; polygon modification was discontinued, and

polygons were instead mapped anew, without using previous linework. The protocol update is discussed in detail in Appendix A in <u>Boul and Keeler-Wolf (2016)</u>. The 2009 remap showed that potential Salt Marsh Harvest Mouse habitat (*Salicornia pacifica* dominated vegetation) had increased since 1999 and that two non-native species of concern, *Phragmites australis*, and *Lepidium latifolium*, were still increasing within the Marsh. Interestingly, in the leveed areas of the Marsh, both *Phragmites australis* and *Salicornia pacifica* vegetation seemed to be increasing the most where there had been open water in 2006.

The 2012 remap study (<u>Boul and Keeler-Wolf 2016</u>) showed a marsh-wide 7% increase in potential habitat for SMHM since 2009 and a 1% increase since 1999. By 2012, *Phragmites australis* had increased threefold in acreage since the first map in 1999. The increase was and has been presumed to be in the non-native genotype. Stands dominated by *Lepidium latifolium* showed a marsh-wide decrease in total acreage since 1999 but showed a 63% increase in the tidal habitats of the Marsh.

The 2015 remap study (VegCAMP\_2018) showed a marsh-wide 3.9% decrease in potential habitat for SMHM since 2012 and a 7.3% decrease since 2009. From 2012 to 2015, the non-native *Phragmites australis* increased 18.5% marsh-wide, with a total increase of 325% (2,254 acres) since 1999. *Lepidium latifolium* acreage increased by 45% from 2012 to 2015. This remap also evaluated the potential use of satellite imagery instead of high-resolution imagery acquired by DWR for the mapping effort but determined that the lower-resolution satellite imagery taken at an uncontrolled time of day, year, and tidal stage made it unsuitable for the purposes of the triennial map update.

The 2018 remap study (GIC 2022) found a 12.4% increase in SMHM habitat since 2015 and a 4.2% increase since 1999. The study found a 46% increase in invasive *Phragmites australis* cover throughout the entire marsh from 2015 to 2018, and a total increase of 520% (3,603 acres) acres since 1999. *Lepidium latifolium* acreage increased by 90% from 2015 to 2018 but experienced an overall 68% decrease in cover since 1999.

This 2021 remap has shown an overall decrease in SMHM habitat since 2018. Overall, there has been a decrease of 2,444 acres (a 5% decrease) with a majority observed in leveed areas, where there was a 2,640-acre decrease, which reflects a 6.6% decrease in leveed habitat. The amount of tidal habitat increased by 196 acres and 2.23%. The findings of this remap indicate there has been a 0.9% decrease in habitat since 1999.

# **Methods**

### **Field Data Collection**

This mapping cycle included the collection of 309 reconnaissance points as well as 100 releves that were collected from June through September of 2021. Map interpreters use these points to discern vegetative signatures and guide mapping type determinations of map polygons. The field data collection form and protocol can be found in Appendix H.

# 2021 Aerial Photograph Interpretation, Heads-up Digitizing, and Attributing

To create the 2021 Suisun Marsh vegetation map, vegetation was interpreted from a mosaic of the true color imagery that was flown in June 2021. Polygons were delineated using heads-up digitizing (i.e., a photo interpreter manually drew polygons around each stand of vegetation) in Esri's ArcGIS Pro 3.1.2, and polygon attributes were recorded within a file geodatabase.

All attributes were interpreted using the Suisun Marsh 2021 imagery as the base imagery. The photo interpreters obtained information primarily from the 2018 map and 2021 reconnaissance points, which were used during mapping to determine vegetative signatures and the appropriate mapping type for each polygon. Several other imagery sources were used as ancillary data, including 2021 NAIP, 2021 NAIP Color Infrared, all imagery available through Google Earth (including street view), and the 2018 NAIP imagery.

# **Mapping Rules**

Minimum mapping unit (MMU): Typically, the minimum mapping size is 0.25 acres. However, the photo interpreters use their best judgment to determine if a stand below 0.25 acre should be separately delineated. For example, a smaller polygon would be appropriate for any new visible occurrence of a non-native species of concern, such as *Phragmites australis, Arundo donax, Carpobrotus edulis, Eucalyptus* spp., and *Lepidium latifolium*.

Minimum mapping width: There are many long and narrow polygons within the Suisun Marsh study area, most of which are roads, ditches, levees, and sloughs. The minimum mapping width is typically 10 feet; however, if small sections of a stand fell below the minimum width, the polygon was not split.

# **Map Attributes**

The vegetation mapping classification used for this project is based on the vegetation classification created in 1999 (Keeler-Wolf and Vaghti 2000). The names of the mapping units have been updated over the years to reflect current nomenclature and/or current understanding of vegetation classification. We used the same map classes for the 2021 map that were used for the 2015 and 2018 maps with the addition of two new mapping units (*Spartina foliosa* Herbaceous Alliance and the California Vernal Pool and Grassland Matrix Group), which had not been used in previous mapping efforts. The *Spartina foliosa* Herbaceous Alliance was added as a result of 2021 reconnaissance survey

data, as this species had not been surveyed in past mapping efforts. The California Vernal Pool and Grassland Matrix Group was added as a result of mapper experience mapping this group in similar environments, and its identification was aided by 2005 mapping data provided by the California Department of Fish and Wildlife. Mappers visually verified the vernal pool signature to account for changes that have occurred since the vernal pool complex map was created. See Appendix C for a list of all the mapping types.

In addition to the mapping unit, several other attributes are assigned to each polygon. These attributes include percent vegetation cover, average vegetation height, degree of human disturbance, relative cover of invasive species, and habitat type (tidal versus leveed). For more information about each attribute, see Appendix D.

# **Methods for Analysis**

As previously mentioned, DWR and CDFW Bay Delta Region have requested that change analysis be done for tidal wetlands, leveed (managed) wetlands, and marsh-wide. To determine the areas within the marsh that are tidally influenced versus areas that are leveed (or managed), the 2018 remap habitat attribute was used as a reference. This was determined originally from a shapefile created by CDFW in 2008 (VegCAMP 2018). For the current remap, the polygons that were contained completely within areas that were called tidal habitat in 2018 were given the tidal habitat attribute again, as tidal areas tend to remain tidal. Polygons that were completely within the leveed habitat in 2018 were given the leveed habitat attribute after confirmation by a photo interpreter that the general area was still leveed. Additionally, the map was reviewed for levee breaks or levee additions that may have altered the habitat attribute. Sloughs were attributed separately and were not given a habitat type.

The vegetation map was checked for changes in stand-forming non-native species of concern between 1999 and 2021 and between 2018 and 2021. The analysis was performed marsh-wide (total area, leveed habitats, and tidal habitats) and within the four management regions (total area, leveed habitats, and tidal habitats). The non-native species of concern are as follows: *Arundo donax, Carpobrotus edulis, Cortaderia selloana, Eucalyptus* species, *Lepidium latifolium, Phragmites australis* (predominantly the non-native strain), and *Salsola soda*. These species are represented by the following mapping units:

Arundo donax Herbaceous Semi-Natural Association
Carpobrotus edulis or Other Ice Plants Herbaceous Semi-Natural Alliance
Cortaderia (jubata, selloana) Herbaceous Semi-Natural Alliance
Eucalyptus (globulus, camaldulensis) Woodland Semi-Natural Alliance
Lepidium latifolium Herbaceous Semi-Natural Alliance
Phragmites australis Herbaceous Alliance
Salsola soda Mapping Unit

At the time of the 2000 and 2003 Suisun Marsh vegetation change detection, less specific information was known about the habitat requirements for the protected Salt Marsh Harvest Mouse (*Reithrodontomys raviventris halicoetes*) in Suisun Marsh. Ten *Salicornia pacifica* (or "pickleweed")

vegetation types or mapping units were collectively considered important habitat for the Salt Marsh Harvest Mouse (SMHM) in 2003 (Vaghti and Keeler-Wolf 2004). Since then, biologists have gained a better understanding of the habitat requirements of the SMHM and have considerably broadened the definition of what is considered SMHM habitat. The vegetation types that are considered SMHM habitat were updated in both 2013 and 2015. This report and the previous 2015 report use the 2013 habitat types. The updated 2015 habitat types include designating low-, medium-, and high-quality habitat, and will be beneficial to use in future reports, although the change in what is considered habitat will affect true change analysis for future remaps. See Appendix E for the full list of mapping units that are considered potential SMHM habitat in this report.

Vegetation change detection analysis for SMHM habitat and non-native species of concern was performed marsh-wide (separately for the total area, leveed areas, and tidal areas) and for each of the four management regions shown in Figure 2 (separately for the total area, leveed areas, and tidal areas). The percent change (acreage) was calculated using the following formula:

(Current Year Acreage – Previous Acreage) \* 100 Previous Acreage

See Appendices F and G for vegetation change in the SMHM habitat and non-native species of concern.

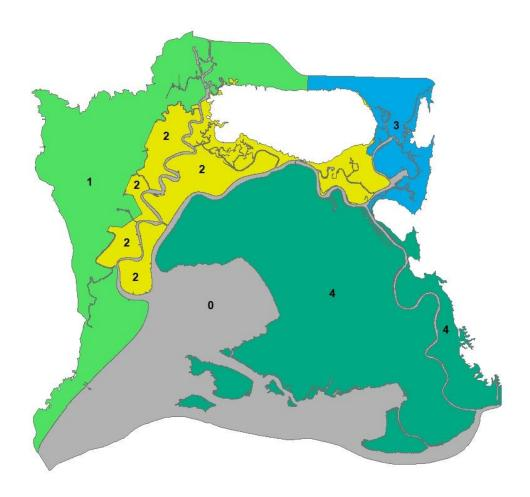


Figure 2: A map showing the four geographic management regions (0-4) in the Suisun Marsh.

'0' refers to areas outside of a defined management region.

# **Accuracy Assessment**

For this remap, an Accuracy Assessment was not performed due to delays in between the imagery flight date (June 2021) and the completion of the map (April 2024). Ideally, due to the fluctuating nature of the Marsh's vegetation, an Accuracy Assessment should be conducted no later than one year after the imagery was taken. A thorough Accuracy Assessment was conducted for the 2015 remap. For detailed methodology and results see <a href="VegCAMP">VegCAMP</a> 2018.

# Results

# **Mapping**

The mapped project area in 2021 was 91,486 acres, covering the same area as the 2018 mapping effort. The Suisun Bay made up 24.7% of this area, tidal sloughs made up 3.1%, and areas mapped as vegetation or land use (such as roads or development) made up 72.2%. Of the vegetation and land use area, 16.3% was tidally influenced and the rest was leveed.

The current map consists of 39,643 polygons, while the 2018 map had 39,566 polygons. The total mapped acreage of vegetation changes slightly with each map update due to the tide level at the time the imagery was acquired and channel erosion or accretion since the area was last mapped.

**Table 1:** Total acreage and polygons mapped in the 2021 Suisun Map Update. This table is based on the values in the "habitat" attribute.

Area mapped as:	Acres	Polygons
Suisun Bay	22,627.45	1
Sloughs	2,797	22
Tidal vegetation/land use	11,206	6,664
Leveed vegetation/land use	54,854.86	32,956
Total project area	91,486	39,643

# **Vegetation Change Analysis**

The changes in Salt Marsh Harvest Mouse habitat and non-native species of concern were analyzed marsh-wide from 2018 to 2021. Changes from 1999 to 2021 are also discussed, and data from the 2015 map study were included for comparison purposes. These year-to-year comparisons are straightforward, as the total area designated as Suisun Marsh has remained static from 1999 to 2021. SMHM habitat and non-native species changes were also analyzed within each of the four management regions.

### Salt Marsh Harvest Mouse Habitat

### Marsh-wide

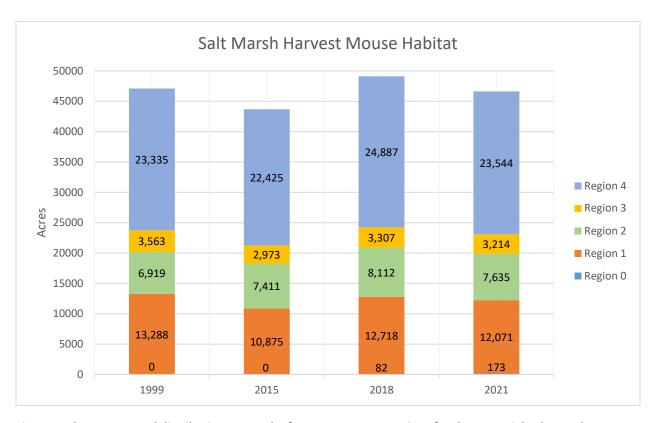


Figure 3: The acreage and distribution across the four management regions for the potential Salt Marsh Harvest Mouse habitat mapped within the Suisun Marsh triennial vegetation maps in 1999, 2015, 2018, and 2021.

Of the 66,062 acres of vegetation/land use (total area excluding sloughs and Suisun Bay) mapped in the Marsh in 2021, 71% (46,662 acres) is considered potential SMHM habitat, an overall decrease of 5% since 2018 (Figure 3). SMHM habitat comprises 80% of the tidal vegetation/land use areas and 69% of the leveed areas.

Excluding the non-native *Phragmites australis*, which has been used by SMHM and is considered low-quality habitat, there are 42,221 acres of habitat throughout the Marsh. In 2018, *Phragmites* accounted for 9% of the total SMHM habitat, and in 2021 it accounted for 9.5%.

There are 9,006 acres of SMHM habitat in tidal areas throughout the marsh, an increase of 2.2% since 2018 and 59% since 1999 (Appendix F). *Schoenoplectus* (*acutus*, *californicus*) mapping units (including *Schoenoplectus* mixed with *Rosa*, wetland herbs, and *Typha*) account for 3,804 acres of tidal habitat (42%, compared to 41% in 2018). *Phragmites* accounts for 1,910 acres of tidal habitat (remaining at 21% since 2018). *Distichlis* mapping units (including *Distichlis* mixed with annual grasses, *Cotula*, *Juncus*, *Salicornia*, and *Schoenoplectus americanus*) account for 1,286 acres of tidal habitat (14%, compared to 15% in 2018). *Schoenoplectus americanus* mapping units (including when mixed with *Lepidium*) account

for 1,377 acres of tidal habitat (remaining at 15% since 2018). These four vegetation types (Schoenoplectus acutus/californicus, Phragmites, Distichlis, and Schoenoplectus americanus) account for 93% of all tidal habitat acreage in 2021, an increase of 1% since 2018.

There are 37,656 acres of SMHM habitat in leveed areas throughout the marsh, a decrease of 6.6% since 2018 and a decrease of 9% since 1999 (Appendix F). *Salicornia pacifica* mapping units (including *Salicornia* mixed with annual grasses, *Cotula*, *Crypsis*, and *Sesuvium*) account for 14,994 acres of leveed habitat (40% compared to 39% in 2018). *Distichlis* mapping units account for 6,918 acres of leveed habitat (remaining at 18% since 2018). Mediterranean California Naturalized Annual and Perennial Grassland accounts for 5,845 acres of leveed habitat (16%, compared to 17% in 2018). The newly implemented California Vernal Pool and Grassland Matrix Group accounts for 788 acres of leveed habitat, or 2% of total leveed habitat. *Phragmites* accounts for 2,530 acres of leveed habitat (7%, compared to 6% in 2018). *Schoenoplectus* (*acutus*, *californicus*) mapping units account for 2,208 acres of leveed habitat (remaining at 6% since 2018). These six vegetation types (*Salicornia*, *Distichlis*, grassland, vernal pools, *Phragmites*, and *Schoenoplectus acutus/californicus*) account for 88% of all leveed habitat acreage in 2021 (86% in 2018).

### By management region

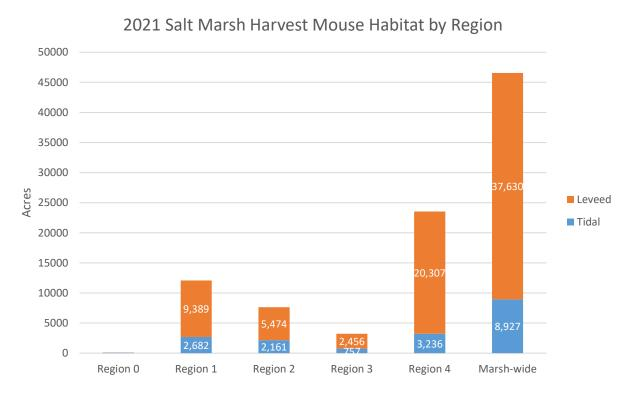


Figure 4: 2021 Salt Marsh Harvest Mouse habitat by region and habitat type (leveed or tidal)

### Region 0:

Management Region 0 covers 25,024 acres, the vast majority of which are open water (21,568 acres) and slough cover (2,443 acres) (Appendix F). The boundaries of this region contain just 3.73 acres of leveed SMHM habitat and 170 acres of tidal habitat (Figure 4). Tidal habitat in this region has increased by 115% since 2018 when there were just 79 acres of tidal habitat in this region. *Schoenoplectus* (acutus, californicus) mapping units occupy 140 acres (82%) of the tidal habitat in this region. *Phragmites* accounts for 14 acres (8%) of the habitat in this region.

### Region 1:

Management Region 1 covers 18,988 acres. This region contains 12,071 acres (26%) of the SMHM habitat in the Marsh (Figure 3). Habitat in this region has decreased by 5% (647 acres) since 2018, when there were 12,718 acres. 78% of the SMHM habitat of this region is in the leveed areas (9,388 acres), where it has decreased by 712 acres (6%) since 2018 (Appendix F). In the tidal areas, habitat has seen an extremely slight decrease from 2,684 acres in 2018 to 2,682 acres in 2021 (a change of just two acres total, and no substantial percentage change). Total SMHM habitat has decreased by 9% since 1999 in this region. *Phragmites* accounts for 979 acres (8%) of the habitat in this region (Appendix G).

### Region 2:

Management Region 2 covers 9,958 acres. This region contains 7,635 acres (16%) of the SMHM habitat in the Marsh (Appendix F). Habitat has decreased by 6% (477 acres) since 2018, when there were 8,112 acres. 72% of the SMHM habitat of this region is in the leveed areas (5,474 acres), where it has decreased by 505 acres (8%) since 2018 (Figure 4). In the tidal areas, habitat has increased from 2,137 acres in 2018 to 2,160 acres in 2021 (a 1% increase). Total SMHM habitat has increased by 10% since 1999 in this region (Appendix F). *Phragmites* accounts for 551 acres (7%) of the habitat in this region (Appendix G).

### Region 3:

Management Region 3 covers 4,720 acres. This region contains 3,213 acres (7%) of the SMHM habitat in the Marsh (Figure 3). Habitat has decreased by 3% (93 acres) since 2018, when there were 3,307 acres (Appendix F). 76% of SMHM habitat of this region is in the leveed areas (2,456 acres), where it has decreased by 192 acres (7%) since 2018 (Figure 4). In the tidal areas, habitat has increased from 652 acres in 2018 to 757 acres in 2021 (a 14% increase). Total SMHM habitat has decreased by 10% since 1999 in this region (Appendix F). *Phragmites* accounts for 225 acres (7%) of the habitat in this region (Appendix G).

# Region 4:

Management Region 4 covers 32,796 acres. This region contains 23,544 acres (50%) of the SMHM habitat in the marsh (Figure 3). Habitat has decreased by 5% (1,343 acres) since 2018, when there were 24,887 acres (Appendix F). 86% of the SMHM habitat of this region is in the leveed areas (20,307 acres), where it has decreased by 1,312 acres (6%) since 2018. In the tidal areas, habitat has decreased from 3,258 acres in 2018 to 3,237 acres in 2021 (a decrease of less than 1%). Total SMHM habitat has

increased by less than 1% since 1999 in this region. *Phragmites* accounts for 2,671 acres (11%) of the habitat in this region (Appendix G).

### **Non-Native Species of Concern**

All of the results of change detection for non-native species of concern are presented in Appendix G and are summarized or highlighted in the figure and discussion below.

### Marsh-wide

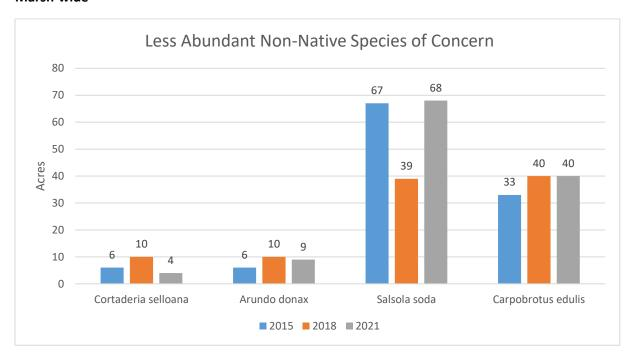


Figure 5: Acreages of the less abundant non-native species of concern between 2015, 2018, and 2021

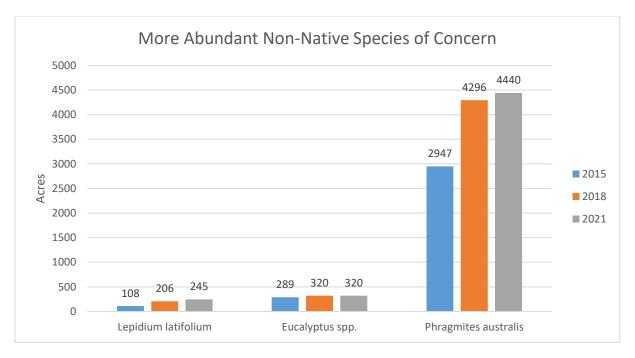


Figure 6: Acreages of the more abundant non-native species of concern between 2015, 2018, and 2021

Arundo donax has decreased by 1 acre since 2018 marsh-wide (Figure 5). There are currently 9 total acres; 5 acres are in leveed areas (a 24% decrease since 2018) and 4 acres are in tidal areas (a 14% increase since 2018). In 1999, there were 4.7 acres total throughout the marsh. The increase in Arundo donax cover since 1999 can be partially explained by improvements in imagery and mapping interpretation, as this species may not have been correctly identified in previous years. There is no minimum mapping unit (MMU) for invasive species, meaning there are mapped polygons of Arundo donax that cover less than .25 acres.

Carpobrotus edulis increased from 7.0 acres in 1999 to 40.2 acres in 2021 (Figure 5). The cover of Carpobrotus edulis has remained steady at 40.2 acres since 2018, and Carpobrotus does not appear to be spreading. However, this species has seen a 474% increase since mapping began in 1999 (Appendix G). Similarly to Arundo donax, the increase in acres is partially due to better photo interpretation and the lack of an MMU for invasive species in the later maps.

Cortaderia selloana has decreased from 10 acres in 2018 to 4.4 acres in 2021, falling below the 6 acres mapped in 2015 (Figure 5). 3.8 acres occur in leveed areas (a 34% decrease since 2018) and the remaining .6 acres are in tidal areas (an 84% decrease since 2018).

Mapped stands of *Eucalyptus* spp. have increased from 208.1 acres in 1999 to 320 acres in 2021 for an increase of 53.8%, with no observed increase from 2018 to 2021 (Appendix G). 306 of the 320 acres occur in leveed areas.

In 2018, there were 205.7 acres of *L. latifolium* mapped, which increased to 245 acres in 2021, a 19.1% increase over three years (Figure 6). This is the largest percent change of any non-native species of concern in the Marsh since the 2018 remap. 223 acres occur in leveed areas (a 29% increase since 2015)

and 22 acres occur in tidal areas (a 31% decrease since 2018). In 1999, there were 646.4 acres of the *Lepidium* mapping unit, indicating a 62% decrease overall from 1999 to 2021 (Appendix G). Due to imagery limitations, not including alliances where *Lepidium* is only a component, and not indicating *L. latifolium* presence throughout the Marsh, the actual acreage of *Lepidium* is likely higher than these numbers indicate.

The non-native variety of *Phragmites australis* is the most widespread non-native species of concern in the marsh (Figure 6). This and the previous mapping efforts do not distinguish between the native and non-native forms; however, what is mapped as the *Phragmites australis* mapping unit is presumed to be the non-native form, which forms dense, monotypic stands. Since 1999, *P. australis* has increased by 540% over the entire marsh, from 693.1 acres in 1999 to 4,440 acres in 2021 (Appendix G). In 2015 there were 4,296 acres mapped, for an increase of 3.3% over three years. As of 2021, *P. australis* covered 2,530 acres (4.6%) of the leveed marsh (a 4% increase since 2018) and 1910.8 acres (17.1%) of the vegetation/land use tidal marsh (a 2.5% increase since 2018). While *Phragmites australis* continues to expand its cover, the rate of increase seems to have slowed compared to the period between 2015 and 2018, where *P. australis* had increased in cover by 45.8%.

While *Salsola soda* decreased in cover from 67 acres in 2015 to 39.1 acres in 2018, its cover has rebounded to 68 acres in 2021 (Figure 6). Our results indicate this increase could be due to differences in imagery potentially not fully capturing the discernable signature of this species in previous years.

**Non-native species abundance by management region**: All of the results of change detection for non-native species of concern are presented in Figures 7-13 as well as in Appendix G and are summarized or highlighted in the discussion below.

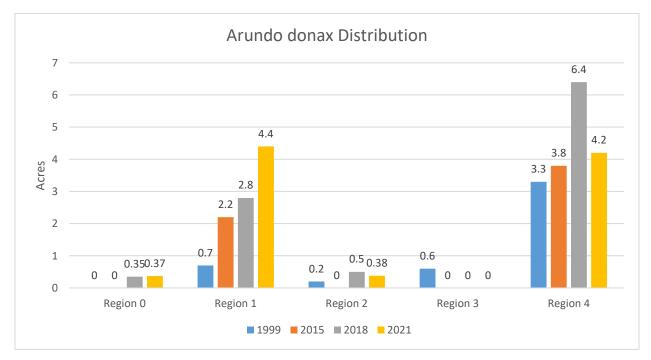


Figure 7: Arundo donax distribution by management region between 1999, 2015, 2018, and 2021

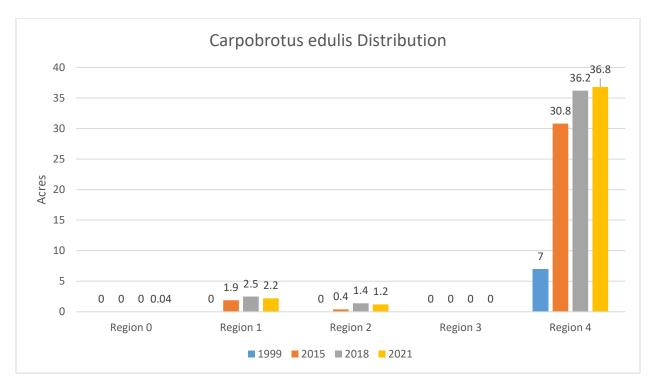


Figure 8: Carpobrotus edulis distribution by management region between 1999, 2015, 2018, and 2021

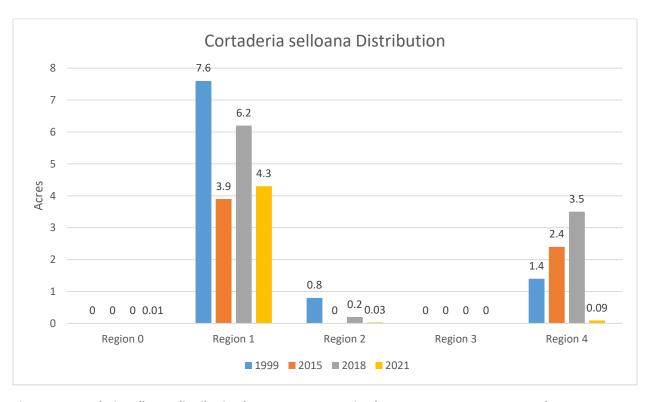


Figure 9: Cortaderia selloana distribution by management region between 1999, 2015, 2018, and 2021

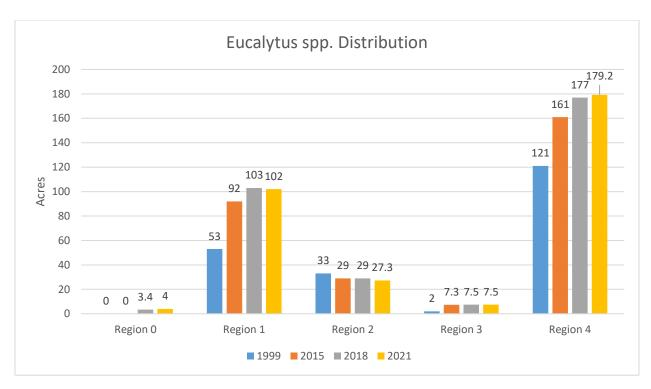


Figure 10: Eucalyptus spp. distribution by management region between 1999, 2015, 2018, and 2021

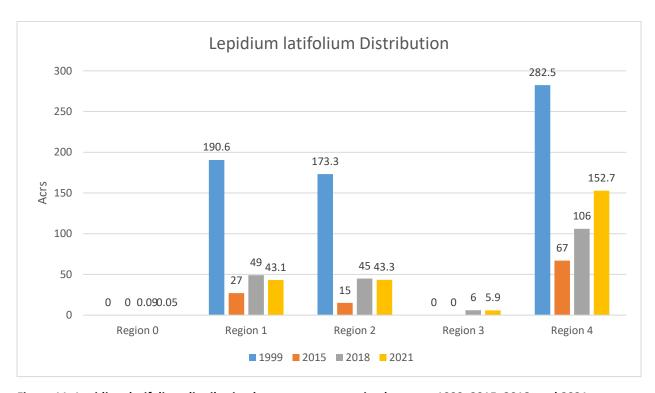


Figure 11: Lepidium latifolium distribution by management region between 1999, 2015, 2018, and 2021

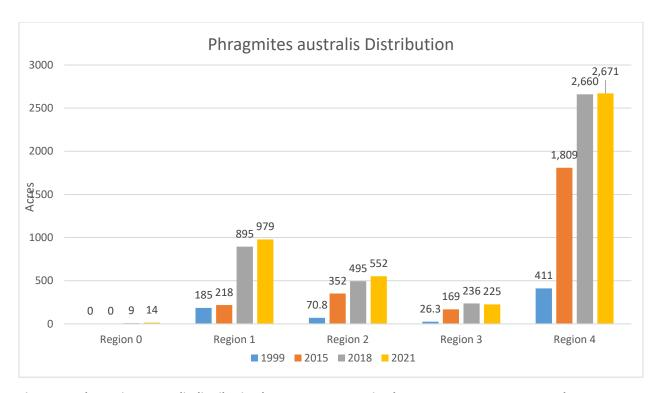


Figure 12: Phragmites australis distribution by management region between 1999, 2015, 2018, and 2021

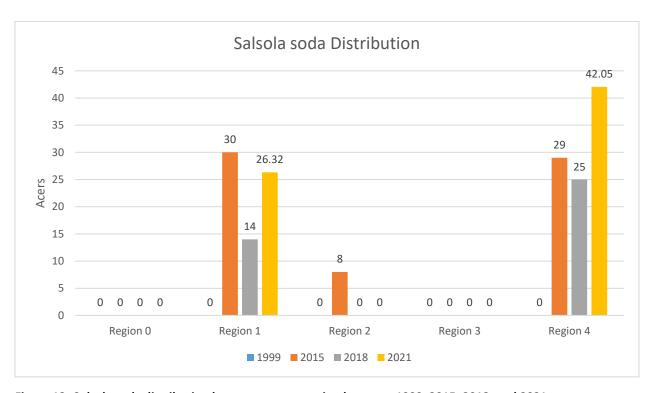


Figure 13: Salsola soda distribution by management region between 1999, 2015, 2018, and 2021

### Region 0:

Management Region 0 covers 25,024 acres (including 24,713 acres of Suisun Bay and sloughs). This region has a total of 310 acres of vegetation.

In 2021 this region included 0.37 acres of *Arundo do*nax, which constitutes 4% of *Arundo donax* in the marsh (Figure 7).

No acres of *Carpobrotus edulis* were mapped in this region in previous years. In 2021 there was a 0.04-acre inclusion of *Carpobrotus edulis in this region* (Figure 8).

No acres of *Cortaderia selloana* were mapped in this region in previous years, however in 2021 there were 0.01 acres included in the region (Figure 9).

The cover of *Eucalyptus* spp. increased from 3.4 acres to 4 acres in 2021 (Figure 10). This is an overall 18% in cover over the 3-year period.

Lepidium latifolium decreased in this region from .09 acres in 2018 to .05 acres in 2021, indicating a 44% decrease in cover for this region (Figure 11).

There were 9 acres of *Phragmites australis* throughout the region in 2018, and the cover of *Phragmites* has since increased to 14 acres (Figure 12). This is a 56% increase over the 3-year period.

There was no Salsola soda detected in this region in 2021 or previous years.

### Region 1:

Management Region 1 covers 18,988 acres (29% of the Marsh, excluding Suisun Bay and sloughs).

27% of the *Arundo donax,* 5.5% of the *Carpobrotus edulis,* 97% of the *Cortaderia selloana,* 32% of the *Eucalyptus* spp., 18% of the *Lepidium latifolium,* 22% of the *Phragmites australis,* and 38% of the *Salsola soda* occur within this management region.

*Arundo donax* has increased by 528% in this region since 1999. The increase from 2018 to 2021 has been 57%. There has been a 1.6-acre increase since 2018 (Figure 7).

*Carpobrotus edulis* has shown a 14% decrease from 2.5 acres in 2018 to 2.2 acres in 2021 (Figure 8). No *Carpobrotus* was mapped in this region in 1999.

Cortaderia has decreased by 31% since 2018, from 6.2 acres to 4.3 acres (Figure 9). There has been an overall 43% decrease since 1999 (Appendix G).

*Eucalyptus* spp. Has remained relatively static in this region since 2018. There has been a decrease of 1 acre from 103 acres in 2018 to 102 acres in 2021, a decrease of less than 1% (Figure 10). There has been an overall 94% increase since 1999 (Appendix G).

Vegetation dominated by *Lepidium latifolium* has decreased by 12% (6 acres) in this region since 2018 (Figure 11). There are currently 43 acres.

*Phragmites australis* has increased in this region by 794 acres since 1999 and 84 acres since 2018, for a total of 979 acres of *P. australis* in this region in 2021 (Figure 12). *P. australis* cover has increased by 9.4% over the 3-year period.

*Salsola soda* increased to 26 acres in 2021, an 89% increase since 2018 (Figure 13). All stands in this region, and throughout the Marsh in general, occur in leveed areas.

### Region 2:

Management Region 2 covers 9,958 acres (15% of the Marsh, excluding Suisun Bay and sloughs).

Five percent of the *Arundo donax*, 3% of the *Carpobrotus edulis*, 0.007% of the *Cortaderia selloana*, 9% of the *Eucalyptus* spp., 18% of the *Lepidium latifolium*, and 12% of the *Phragmites australis* occur within this management region. There were no mapped stands of *Salsola soda*.

There were 0.38 acres of *Arundo donax* in this region in 2021; a 24% decrease since there were 0.5 acres in 2018 (Figure 7).

Carpobrotus edulis has decreased from 1.4 acres in 2018 to 1.24 acres in 2018 (Figure 8).

There were 0.02 acres of *Cortaderia selloana* in 2018 and there has only been an increase of 0.01 acres for a total of 0.03 acres in 2021 (Figure 9).

There are 27 acres of Eucalyptus spp. in this region, a decrease of 5.5% since 2018 (Figure 10).

Vegetation dominated by *Lepidium latifolium* has decreased in this region by 3.8% (31 acres) since 2018 (Figure 11). There are currently 43 acres mapped in this region.

*Phragmites australis* has increased from 495 acres in 2018 to 551 acres in 2021, an 11% increase (Figure 12). Overall, there has been a 679% increase in this region since 1999.

*Salsola soda* was mapped in this region for the first time in 2015, with 8.2 acres in leveed areas. In 2021, there were no detectable stands present.

### Region 3:

Management Region 3 covers 4,720 acres (7% of the Marsh, excluding Suisun Bay and sloughs).

2% of the *Eucalyptus* spp. in the entire Marsh was found in this region, as was 2% of the *Lepidium latifolium*, and 5% of the *Phragmites australis*. There were no mapped stands of *Arundo donax*, *Carpobrotus edulis*, *Cortaderia selloana*, or *Salsola soda* in this region.

Eucalyptus spp. has shown no increase since 2018 and currently covers 7.5 acres (Figure 10).

There are 5.93 mapped acres of *Lepidium latifolium* in 2021, a 2.2% increase since 2021 (Figure 11).

*Phragmites australis* is the most abundant species of concern in this region. In the leveed areas, there are 94 acres, a 31% decrease since (Figure 12). There has been a 31% increase in tidal areas, from 101 acres in 2018 to 131 acres in 2021.

### Region 4:

Management Region 4 covers 32,796 acres (49% of the Marsh, excluding Suisun Bay and sloughs).

45% of the *Arundo donax*, 91% of the *Carpobrotus edulis*, less than 1% of the *Cortaderia selloana*, 56% of the *Eucalyptus* spp., 62% of the *Lepidium latifolium*, 60% of the *Phragmites australis*, and 62% of the *Salsola soda* occur within this management region.

Arundo donax has decreased from 6.4 acres in 2018 to 4.15 acres in 2021, a 35% decrease for this region (Figure 7).

Carpobrotus edulis has increased from 36 acres in 2018 to 37 acres in 2021, a 1.6% increase for the region (Figure 8).

Cortaderia selloana cover dropped by 3.4 acres overall in this region, a decrease of 97% since 2018 (Figure 9).

*Eucalyptus* spp. has increased from 177 acres in 2018 to 179 acres in 2021 (Figure 10). 98% of stands occur in leveed areas.

*Lepidium latifolium* has increased by 44% in this region since 2018, from 106 acres to 153 acres (Figure 11). 97% of stands occur in leveed areas.

Phragmites australis is the most abundant species of concern in this region, covering a total of 2,670 acres. It has decreased in tidal areas by 4% (43 acres) since 2018. It has increased by 3% (54 acres) in the leveed areas of the region since 2018 (Figure 12). It has increased by 550% (2,260 acres) since 1999 (Appendix G).

Salsola soda was mapped at 25 acres in 2018 and has increased by 67% since 2018 to 42 acres (Figure 13). All stands occurred in leveed areas.

# Discussion, Conclusions, and Recommendations

### Salt Marsh Harvest Mouse Habitat

Total SMHM habitat has decreased since 2018 (a total decrease of 2,444 acres and 5% throughout the marsh) with a majority observed in leveed areas, where there was a 2,640-acre decrease, which reflects a 6.6% decrease in total leveed SMHM habitat (Appendix F). The amount of total tidal SMHM habitat increased by 196 acres and 2.23%.

While there has been an overall decrease in total SMHM habitat, the amount of habitat remains higher than 2015 levels, when there were 43,683 acres of SMHM habitat compared to 46,662 in 2021. However, total SMHM habitat has dipped below 1999 levels when there were 47,105.3 acres, and there has been an overall 0.94% decrease in total SMHM habitat since 1999.

Some of the observed decreases in SMHM habitat may be due to the refinement of road mapping for this mapping effort. Mappers were encouraged to extract road cover from vegetation polygons, and as a result, there was a 241-acre increase in road cover for this mapping effort compared to 2018. Roads often run through vegetation areas that are mapped with the Mediterranean California Naturalized Annual and Perennial Grassland Group mapping unit, which may account for a portion of the acreage decrease for this group.

Additionally, there was a substantial increase in acreage with the "Bare Ground" mapping unit (this unit is up over 2,000 acres since 2018). As illustrated in Figure 14 (see next page), following periods of flooding, areas that were once covered in vegetation can appear to be bare ground for short (or potentially long) periods. Mappers make attribution calls based on the imagery flown for the mapping effort, so the potential for vegetation to rebound in these areas is not considered. It may be that the habitat will be recovered once the habitat has been able to regrow post-perturbation, but mappers do not predict future growth when attributing.

Figure 14: Salicornia pacifica pictured in 2018. The stand was flooded in 2020 and appears barren in 2021.







### **Change in Tidal Habitat**

For this mapping effort, mappers took note of levee breaches (both intentional and unintentional) that affect the habitat attribution of vegetation. Mappers found several examples of levee destruction that changed previously leveed habitat into tidal habitat. The newly formed nexus between sloughs and vegetation allows the habitat to be tidally influenced. Figure 15 below illustrates the demolition of a levee between 2018 and 2021 that has connected a slough to previously leveed habitat.

Figure 15: A levee is demolished between 2018 and 2021.



2018



2020



2021

### **Non-Native Species of Concern**

*Phragmites australis* is continuing to increase in cover; however, the rate of increase has reduced greatly since the 2018 remap. Since 2018, cover increased by 3.38%, whereas the rate of increase between 2015 and 2018 was 45%.

Lepidium latifolium, while at a much lower cover than *Phragmites*, has shown a greater rate of increase in recent years. From 2018 to 2021, *Lepidium* cover increased by 19%. Additionally, it may be that *Lepidium* is under-reported due to identification difficulty when it is not in flower at the time imagery is taken.

*Salsola soda* has made a rebound in its cover since 2018 and has returned to the levels it was recorded for the 2015 map. This can partially be attributed to the help of reconnaissance points that helped identify areas of rebound, and it should be noted that there was a 75% increase in cover for this species from 2018 to 2021.

Arundo donax, Carpobrotus edulis, Cortaderia selloana, and Eucalyptus spp. were all originally considered species of concern when mapping began. However, none of these species have shown increases in coverage (excluding increases due to better imagery) in recent years.

### **Changes in Slough Cover**

This mapping effort yielded a 489-acre decrease in slough cover. Previous maps of the bay from 2015 and 2018 misidentified a large water confluence for a slough, when in reality this confluence was not connected to the Suisun Bay and was surrounded by levees. Mappers correctly identified the habitat types for the vegetation surrounding this area, and the habitat types remained unaffected by this error. This error was corrected in the 2021 effort.

# **Future Mapping Efforts**

The Suisun map requires fine-scale vegetation classification and spatial delineation, which involves intensive effort on the part of ecologists. Consequently, the final map may be completed well after the base imagery is flown, a time lag that may not be acceptable to decision-makers. Vegetation mapping methods have changed with technology over the history of this project, becoming more efficient and accurate. However, we do not believe that fully automated mapping can achieve the same thematic accuracy as an experienced ecologist-mapper at this time. The time lag may be reduced by a combination of automated mapping techniques and manual attribution. Accuracy may be enhanced using a drone to acquire reconnaissance samples since access to field surveys is often hampered by flooded ditches or channels. A reevaluation of the required mapping resolution as well as periodic assessment of alternative mapping techniques, imagery acquisition, and field methods is recommended. Additionally, it may be beneficial for mappers to participate in data collection on the ground, to better understand ecological patterns of growth for the many species that occupy the marsh.

Data collected for this project included several surveys of species that are not included as map units for this project and are instead mapped at the group level. Future mapping efforts could include a review of

the data to identify consistent patterns of new species that could be added to the mapping hierarchy and evaluated as potential habitat. These additions should not be made based on a singular survey of a new species but rather repeated surveying of a new species throughout the marsh.

# **Literature Cited**

- Baldwin, B.G, D.H. Goldman, D.J. Keil, R. Patterson, T.J. Rosatti and D.H. Wilken, editors. 2012. The Jepson manual: vascular plants of California, second edition. University of California Press, Berkeley.
- Boul, R. and T. Keeler-Wolf. 2008. 2006 Vegetation Map Update for Suisun Marsh, Solano County,

  California. A Report to the California Department of Water Resources. VegCAMP, California

  Department of Fish and Wildlife, Sacramento, CA.
- Boul, R. and T. Keeler-Wolf. 2016. 2012 Vegetation Map Update for Suisun Marsh, Solano County,

  California. A Report to the California Department of Water Resources. VegCAMP, California

  Department of Fish and Wildlife, Sacramento, CA.
- California Department of Water Resources (DWR). 2013. Bay Delta Conservation Plan. Public Draft. November. Sacramento, CA. Prepared by ICF International (ICF 00343.12). Sacramento, CA.
- Congalton, R. and K. Green. 1999. Assessing the accuracy of remotely sensed data: principles and practices. Lewis Publishers, New York.
- Federal Geographic Data Committee (FGDC). 2008. National Vegetation Classification Standard, Version 2 FGDC-STD-005-2008 (version 2). Vegetation Subcommittee, FGDC Secretariat, U.S. Geological Survey. Reston, VA. 55 pp. + Appendices.
- Foody, G. 2002. Status of land cover classification accuracy assessment. Remote Sens Environ 80:185–201.
- Geographical Information Center (GIC). 2022. 2018 Vegetation Map Update for Suisun Marsh Solano
  County, California. A Report to the California Department of Water Resources. Geographical
  Information Center, North State Planning and Development Collective, California State
  University, Chico, CA.
- Gopal, S. and C. Woodcock. 1994. Theory and methods for accuracy assessment of thematic maps using fuzzy sets. Photogramm Eng Remote Sens 60:181–188.
- Hagen, A. 2003. Fuzzy set approach to assessing similarity of categorical maps. Int J Geogr Inf Sci 17(3):235–249.
- Keeler-Wolf, T. and M. Vaghti. 2000. Vegetation Mapping of Suisun Marsh, Solano County A Report to the California Department of Water Resources. Unpublished administrative report on file at Biogeographic Data Branch, California Department of Fish and Wildlife, Sacramento.
- Kincaid, T. and A. Olsen. 2011. survey: Spatial Survey Design and Analysis. R package version 2.2.
- Lea, C. and A. Curtis. 2010. Thematic accuracy assessment procedures: National Park Service Vegetation Inventory, version 2.0. Natural Resource Report NPS/2010/NRR—2010/204. National Park Service, Fort Collins, Colorado.

- Metzler, J. and S. Sader. 2005. Agreement assessment of spatially explicit regression-derived forest cover and traditional forest industry stand type maps. Photogramm Eng Remote Sens 71(11):1303–1309.
- San Francisco Estuary Institute (SFEI). 2011. Bay Area Aquatic Resources Inventory (BAARI) Basemap.
- Story, M. and R. Congalton. 1986. Accuracy Assessment: A User's Perspective. Photogrammetric Engineering and Remote Sensing 52:397–399.
- Sustaita, D., P. Frinfrock Quickert, L. Patterson, L. Barthman-Thompson, S. Estrella. Salt marsh harvest mouse demography and habitat use in the Suisun Marsh, California. Journal of Wildlife Management 75(6):1498-1507.
- USDA NRCS. 2015. The PLANTS Database (http://plants.usda.gov, 4 June 2015). National Plant Data Team, US Department of Agriculture, Natural Resources Conservation Service, Greensboro, NC 27401-4901 USA.
- <u>USDA Bureau of Reclamation, U.S. Fish and Wildlife Service, and California Department of Fish and Game. 2013. Suisun Marsh Habitat Management, Preservation and Restoration Plan. May 2013.</u>
- Vaghti, M., T. Keeler-Wolf. 2001. Suisun Marsh Vegetation Mapping Change Detection 2000. A Report to the California Department of Water Resources. Wildlife and Habitat Data Analysis Branch, California Department of Fish and Wildlife, Sacramento.
- <u>Vaghti, M. and T. Keeler-Wolf. 2004. Suisun Marsh Vegetation Mapping Change Detection 2003. A</u>

  <u>Report to the California Department of Water Resources. Wildlife and Habitat Data Analysis</u>

  <u>Branch, California Department of Fish and Wildlife, Sacramento.</u>
- <u>Vegetation Classification and Mapping Program (VegCAMP)</u>. 2012. 2009 Vegetation map update for <u>Suisun Marsh, Solano County, California</u>. A report to the California Department of Water <u>Resources</u>. VegCAMP, California Department of Fish and Wildlife, Sacramento, CA.
- <u>Vegetation Classification and Mapping Program (VegCAMP). 2018. 2015 Vegetation map update for Suisun Marsh, Solano County, California. A report to the California Department of Water Resources. VegCAMP, California Department of Fish and Wildlife, Sacramento, CA.</u>

# **Appendix A**

# **Suisun Marsh Vegetation Classification and Hierarchy**

The vegetation and mapping classification hierarchy of Suisun Marsh is compliant with the United States National Vegetation Classification (USNVC). The vegetation types are listed below within the full eight levels of the USNVC hierarchy. Each type that has been used in any Suisun Marsh map is followed by its mapping code in parentheses.

The original vegetation classification for Suisun Marsh was created in 1999. Since then, a great deal of vegetation work has been done in California, and the state and national hierarchies have been refined. Following the 2015 remap and accuracy assessment, the Suisun Marsh vegetation types were reviewed and modified to match the most current USNVC hierarchy more closely. Some types that were difficult to distinguish on the imagery were aggregated to higher levels of the hierarchy (group or macrogroup level). Some types that were equivalent to current USNVC types were renamed to conform to the current hierarchy. New mapping codes have been assigned to all vegetation types as of the 2015 map; the new codes are listed in parentheses following each type.

Although many alliances and associations from the original classification are equivalent to types in the current USNVC hierarchy, some have no comparable current types. These unmatched vegetation types are labeled "mapping units" and are placed within the appropriate alliances and groups in the hierarchy structure below.

Some of the original mapping units were defined too broadly to fit into the alliance and association levels of the current hierarchy. However, they do approximate some of the upper levels. For instance, although the Medium Upland Graminoids Mapping Unit does not fit into the species-oriented alliance structure, it can be considered part of the Mediterranean California Naturalized Annual and Perennial Grassland Group. These broadly defined mapping units are listed with their corresponding USNVC vegetation types under "Legacy Mapping Units" at the end of the hierarchy.

In the future, when the Suisun Marsh vegetation field data are reanalyzed with a larger data set, the mapping units will either be confirmed as distinct types or renamed to better fit an existing type. In future maps, the broadly defined mapping units will not be used but will be replaced by the corresponding USNVC vegetation types.

The USNVC hierarchy is composed of eight levels, organized into three upper, three middle, and two lower levels as shown below:

<u>Level</u>	<u>Example</u>
Upper	-
Level 1 - Class	Forest and Woodland
Level 2 - Subclass	Temperate Forest
Level 3 - Formation	Warm Temperate Forest
Middle	-
Level 4 - Division	Madrean Forest and Woodland
Level 5 - Macrogroup	California Forest and Woodland
Level 6 - Group	Californian Broadleaf Forest and Woodland
Lower	-
Level 7 - Alliance	Quercus agrifolia

Level 8 - Association

Quercus agrifolia / Salix lasiolepis

Descriptions of vegetation types in the 2015 map can be found in Appendix B.

- 1. Forest and Woodland Class
  - a. Temperate Forest Subclass
    - i. Warm Temperate Forest Formation (1000000)
      - 1. Madrean Forest and Woodland Division (1100000)
        - a. California Forest and Woodland Macrogroup (1110000)
          - i. Californian Broadleaf Forest and Woodland Group<sup>1</sup> (1111000)
            - 1. Quercus agrifolia Woodland Alliance (1111100)
              - a. Quercus agrifolia Association (1111101)
              - b. Quercus agrifolia / Salix lasiolepis Association (1111102)
            - 2. Quercus lobata Woodland Alliance (1111200)
    - ii. Cool Temperate Forest Formation (2000000)
      - 1. North American Introduced Evergreen Broadleaf and Conifer Forest Division (2100000)
        - a. Introduced North American Mediterranean Woodland and Forest Macrogroup (2110000)
          - i. no subdivision at group level
            - 1. Eucalyptus (globulus, camaldulensis) Woodland Semi-Natural Alliance (2110100)
              - a. Eucalyptus globulus Semi-Natural Association (2110101)
            - 2. Ailanthus altissima Woodland Semi-Natural Alliance (2110200)
        - b. Southwestern North American Riparian, Flooded and Swamp Forest Macrogroup (2120000)
          - i. Southwestern North American Riparian Evergreen and Deciduous Woodland Group<sup>2</sup> (2121000)
            - 1. Salix laevigata Woodland Alliance (2121100)
              - a. Salix laevigata / Salix lasiolepis Association (2121101)
          - ii. Southwestern North American Riparian/Wash Scrub Group (2122000)
            - 1. Salix exigua Shrubland Alliance (2122100)
              - a. Salix exigua Association (2122101)
            - 2. Rosa californica Shrubland Alliance (2122200)
              - a. Rosa californica Association (2122201)
              - b. Rosa californica Baccharis pilularis Association (2122202)
            - 3. Baccharis salicifolia Shrubland Alliance (2122300)
          - iii. Southwestern North American Introduced Riparian Scrub Group (2123000)
            - 1. Arundo donax Herbaceous Semi-Natural Alliance (2123100)
              - a. Arundo donax Semi-Natural Association (2123101)
            - 2. *Tamarix* spp. Shrubland Semi-Natural Alliance (2123200)
    - iii. Temperate Flooded and Swamp Forest Formation (3000000)
      - 1. Western North America Flooded and Swamp Forest Division (3100000)
        - a. Western Cordilleran Montane-Boreal Riparian Scrub Macrogroup (3110000)

<sup>&</sup>lt;sup>1</sup> Formerly named Oaks Mapping Unit

<sup>&</sup>lt;sup>2</sup> Formerly named Willow Trees Mapping Unit

- i. Vancouverian Riparian Deciduous Forest Group (3111000)
  - 1. Fraxinus latifolia Woodland Alliance (3111100)
    - a. Fraxinus latifolia Planted Stands Mapping Unit (3111101)
- 2. Temperate Flooded and Swamp Forest Mesomorphic Shrub and Herb Vegetation Class
  - a. Mediterranean Scrub and Grassland Subclass
    - i. Mediterranean Grassland and Forb Meadow Formation (4000000)
      - 1. California Grassland and Meadow Division (4100000)
        - a. California Annual and Perennial Grassland Macrogroup (4110000)
          - i. Mediterranean California Naturalized Annual and Perennial Grassland Group<sup>3</sup> (4111000)
            - 1. Brassica nigra and Other Mustards Herbaceous Semi-Natural Alliance (4111100)
              - a. Brassica nigra Semi-Natural Association (4111101)
              - b. Raphanus sativus Semi-Natural Association (4111102)
            - 2. Bromus (diandrus, hordeaceus) Brachypodium distachyon Herbaceous Semi-Natural Alliance (4111200)
            - 3. Centaurea (solstitialis, melitensis) Herbaceous Semi-Natural Alliance (4111300)
            - 4. *Conium maculatum Foeniculum vulgare* Herbaceous Semi-Natural Alliance (4111400)
              - a. Conium maculatum Semi-Natural Association (4111401)
              - b. Foeniculum vulgare Semi-Natural Association (4111402)
            - 5. Cortaderia (jubata, selloana) Herbaceous Semi-Natural Alliance (4111500)
            - 6. Festuca perennis Herbaceous Semi-Natural Alliance (4111600)
              - a. Festuca perennis Lepidium latifolium Semi-Natural Association (4111601)
              - b. Festuca perennis Lotus corniculatus Semi-Natural Association (4111602)
              - c. Festuca perennis Rumex spp. Mapping Unit (4111603)
              - d. Hordeum marinum Festuca perennis Mapping Unit (4111604)
            - 7. Elytrigia pontica Mapping Unit (4111700)
            - 8. Agrostis avenacea Mapping Unit (4111800)
            - 9. Vulpia spp. Euthamia occidentalis Mapping Unit (4111900)
- 3. Mesomorphic Shrub and Herb Vegetation Class
  - a. Temperate and Boreal Shrubland and Grassland Subclass
    - i. Temperate Grassland, Meadow, and Shrubland Formation (5000000)
      - 1. Vancouverian and Rocky Mountain Grassland and Shrubland Division (5100000)
        - a. Western North American Temperate Grassland and Meadow Macrogroup (5110000)
          - i. Vancouverian and Rocky Mountain Naturalized Perennial Grassland Group (5111000)
            - 1. Phalaris aquatica Herbaceous Semi-Natural Alliance (5111100)
              - a. Phalaris aquatica Semi-Natural Association (5111101)
        - b. Vancouverian Lowland Grassland and Shrubland Macrogroup (5120000)
          - i. Naturalized Non-Native Deciduous Scrub Group (5121000)
            - 1. Rubus armeniacus Shrubland Semi-Natural Alliance (5121100)
    - ii. Temperate and Boreal Scrub and Herb Coastal Vegetation Formation (6000000)

<sup>&</sup>lt;sup>3</sup> Formerly named Annual Grasses/Weeds Mapping Unit

- 1. Pacific Coast Scrub and Herb Littoral Vegetation Division (6100000)
  - a. Vancouverian Coastal Dune and Bluff Macrogroup (6110000)
    - i. California Coastal Evergreen Bluff and Dune Scrub Group<sup>4</sup> (6111000)
      - 1. Baccharis pilularis Shrubland Alliance (6111100)
        - a. Baccharis pilularis / Annual Grass-Herb Association (6111101)
    - ii. California–Vancouverian Semi-Natural Littoral Scrub and Herb Vegetation Group (6112000)
      - 1. Carpobrotus edulis or Other Ice Plants Herbaceous Semi-Natural Alliance (6112100)
- iii. Temperate and Boreal Freshwater Marsh Formation (7000000)
  - 1. Western North American Freshwater Marsh Division (7100000)
    - a. Western North American Freshwater Marsh Macrogroup (7110000)
      - i. Arid West Freshwater Emergent Marsh Group<sup>5</sup> (7111000)
        - 1. Typha (angustifolia, latifolia, domingensis) Herbaceous Alliance (7111100)
          - a. Typha (angustifolia, latifolia, domingensis) Association (7111101)
          - b. *Typha (angustifolia, latifolia, domingensis)* (dead stalks) Mapping Unit (7111102)
          - c. Typha (angustifolia, latifolia, domingensis) Echinochloa crus-galli Association (7111103)
          - d. *Typha (angustifolia, latifolia, domingensis) Distichlis spicata* Association (7111104)
          - e. *Typha (angustifolia, latifolia, domingensis) Phragmites australis* Association (7111105)
          - f. Typha (angustifolia, latifolia, domingensis) Schoenoplectus americanus Association (7111106)
        - 2. Schoenoplectus (acutus, californicus) Herbaceous Alliance (7111200)
          - a. Schoenoplectus californicus Schoenoplectus acutus Association (7111201)
          - b. Schoenoplectus (acutus, californicus) Mapping Unit (7111202)
          - c. Schoenoplectus (acutus, californicus) Rosa californica Association (7111203)
          - d. Schoenoplectus (acutus, californicus) Wetland Herbs Mapping Unit (7111204)
        - 3. Schoenoplectus (acutus, californicus) Typha (angustifolia, latifolia, domingensis) Mapping Unit (7111300)
        - 4. *Phragmites australis* Herbaceous Alliance (7111400)
          - a. Phragmites australis Association (7111401)
          - b. *Phragmites australis Schoenoplectus* spp. Association (7111402)
          - c. Phragmites australis Xanthium strumarium Mapping Unit (7111403)
        - 5. Alisma triviale Mapping Unit (7111500)
      - ii. Vancouverian Coastal/Tidal Marsh and Meadow Group (7112000)
        - 1. Potentilla anserina Herbaceous Alliance (7112100)

-

<sup>&</sup>lt;sup>4</sup> Formerly named Medium Upland Shrubs Mapping Unit

<sup>&</sup>lt;sup>5</sup> Formerly named Tall Wetland Graminoids Mapping Unit

#### b. Western North America Vernal Pool Macrogroup (7120000)

- i. California Vernal Pool and Grassland Matrix Group (7121000)
- ii. Californian Mixed Annual/Perennial Freshwater Vernal Pool/Swale Bottomland Group (7121000)
  - 1. Grindelia (stricta) Provisional Herbaceous Alliance (7121100)

#### c. Western North America Wet Meadow and Low Shrub Carr Macrogroup<sup>6</sup> (7130000)

- i. Californian Warm Temperate Marsh/Seep Group (7131000)
  - 1. Juncus arcticus (var. balticus, mexicanus) Herbaceous Alliance (7131100)
    - a. Juncus arcticus var. balticus Association (7131101)
    - b. Juncus arcticus var. balticus Conium maculatum Association (7131102)
    - c. Juncus arcticus var. balticus Lepidium latifolium Association (7131103)
    - d. *Juncus arcticus* var. *balticus Potentilla anserina* Association (7131104)
  - 2. Leymus triticoides Herbaceous Alliance (7131200)
- ii. Naturalized Warm-Temperate Riparian And Wetland Group (7132000)
  - 1. Lepidium latifolium Herbaceous Semi-Natural Alliance (7132100)
  - 2. Persicaria lapathifolia Xanthium strumarium Herbaceous Alliance (7132200)
    - a. *Persicaria* spp. *Xanthium strumarium Echinochloa crus-galli* Mapping Unit (7132201)
  - 3. *Cynodon dactylon Crypsis* spp. *Paspalum* spp. Moist Herbaceous Semi-Natural Alliance (7132300)
    - a. Crypsis schoenoides Mapping Unit (7132301)
    - b. Cynodon dactylon Mapping Unit (7132302)
  - 4. Polypogon monspeliensis Mapping Unit (7132400)
  - 5. Rumex spp. Mapping Unit (7132500)
  - 6. Salsola soda Mapping Unit (7132600)

#### iv. Temperate and Boreal Salt Marsh Formation (8000000)

- 1. Temperate and Boreal Pacific Coastal Salt Marsh Division (8100000)
  - a. North American Pacific Coastal Salt Marsh Macrogroup (8110000)
    - i. Temperate Pacific Tidal Salt and Brackish Meadow Group (8111000)
      - 1. Bolboschoenus maritimus Herbaceous Alliance (8111100)
        - a. Bolboschoenus maritimus Association (8111101)
        - b. Bolboschoenus maritimus Salicornia pacifica Association (8111102)
        - c. Bolboschoenus maritimus Sesuvium verrucosum Association (8111103)
      - 2. Distichlis spicata Herbaceous Alliance (8111200)
        - a. Distichlis spicata Association (8111201)
        - b. Distichlis spicata Annual Grasses Association (8111202)
        - c. Distichlis spicata Juncus arcticus var. balticus (J. arcticus var. mexicanus) Association (8111203)
        - d. Distichlis spicata Lotus corniculatus Mapping Unit (8111204)
        - e. Distichlis spicata Salicornia pacifica Association (8111205)
        - f. *Distichlis spicata Schoenoplectus americanus* Provisional Association (8111206)

\_

<sup>&</sup>lt;sup>6</sup> Formerly named Medium Wetland Graminoids Mapping Unit

<sup>&</sup>lt;sup>7</sup> Formerly named Short Wetland Graminoids Mapping Unit

- g. Distichlis spicata Cotula coronopifolia Association (8111207)
- h. Distichlis spicata Bolboschoenus maritimus Mapping Unit (8111208)
- i. Distichlis spicata Juncus balticus Triglochin spp. Glaux maritima Mapping Unit (8111209)
- j. Lepidium latifolium Distichlis spicata Semi-Natural Association (8111210)
- 3. Salicornia pacifica (Salicornia depressa) Herbaceous Alliance (8111300)
  - a. Salicornia pacifica Association (8111301)
  - b. Salicornia pacifica Annual Grasses Association (8111302)
  - c. Salicornia pacifica Atriplex prostrata Association (8111303)
  - d. Salicornia pacifica Crypsis schoenoides Association (8111304)
  - e. Salicornia pacifica Sesuvium verrucosum Association (8111305)
  - f. Salicornia pacifica Echinochloa crus-galli Polygonum Xanthium strumarium Association (8111306)
  - g. Salicornia pacifica Cotula coronopifolia Association (8111307)
- 4. Spartina foliosa Herbaceous Alliance (8111400)
- ii. Western North American Disturbed Alkaline Marsh and Meadow Group (8112000)
  - 1. Atriplex prostrata Cotula coronopifolia Herbaceous Semi-Natural Alliance (8112100)
    - a. Cotula coronopifolia Semi-Natural Association (8112101)
    - b. Atriplex prostrata Semi-Natural Association (8112102)
    - c. Atriplex prostrata Distichlis spicata Semi-Natural Association (8112103)
    - d. Atriplex prostrata Bolboschoenus maritimus Semi-Natural Association (8112104)
    - e. *Atriplex prostrata Sesuvium verrucosum* Semi-Natural Association (8112105)
    - f. Atriplex prostrata Annual Grasses Semi-Natural Association (8112106)
  - 2. Sesuvium verrucosum Herbaceous Alliance (8112200)
    - a. Sesuvium verrucosum Association (8112201)
    - b. Sesuvium verrucosum Distichlis spicata Association (8112202)
    - c. Sesuvium verrucosum Festuca perennis Association (8112203)
    - d. Sesuvium verrucosum Cotula coronopifolia Association (8112204)
  - 3. Spergularia marina Provisional Herbaceous Alliance (8112300)
    - a. Spergularia marina Cotula coronopifolia Mapping Unit (8112301)
- 2. Western North American Interior Alkali-Saline Wetland Division (8200000)
  - a. Warm Semi-Desert/Mediterranean Alkali-Saline Wetland Macrogroup (8210000)
    - i. Southwestern North American Alkali Marsh/Seep Vegetation Group (8211000)
      - 1. Schoenoplectus americanus Herbaceous Alliance (8211100)
        - a. Schoenoplectus americanus Association (8211101)
        - b. Schoenoplectus americanus Potentilla anserina Association (8211102)
        - c. Schoenoplectus americanus Schoenoplectus californicus Schoenoplectus acutus Association (8211103)
        - d. Schoenoplectus americanus Lepidium latifolium Association (8211104)

- ii. Southwestern North American Salt Basin and High Marsh Group (8212000)
  - 1. Atriplex lentiformis Shrubland Alliance (8212100)
  - 2. Frankenia salina Herbaceous Alliance (8212200)
    - a. Frankenia salina Annual grasses Mapping Unit (8212201)
    - b. Frankenia salina Distichlis spicata Association (8212202)
- 4. Hydromorphic Vegetation (Aquatic Vegetation) Class (9000000)
  - a. Saltwater Aquatic Vegetation Subclass
    - i. Marine and Estuarine Saltwater Aquatic Vegetation Formation (9100000)
      - 1. Temperate Pacific Saltwater Aquatic Vegetation Division (9110000)
        - a. Temperate Pacific Intertidal Shore Macrogroup (9111000)
          - i. Temperate Pacific Intertidal Flat Group (9111100)
            - 1. Stuckenia (pectinata) Potamogeton spp. Herbaceous Alliance (9111200)
              - a. Stuckenia pectinata Association (9111201)
            - 2. Ruppia (cirrhosa, maritima) Herbaceous Alliance (9111300)
  - b. Freshwater Aquatic Vegetation Subclass
    - i. Freshwater Aquatic Vegetation Formation
      - 1. North American Freshwater Aquatic Vegetation Division (9200000)
        - a. Western North American Freshwater Aquatic Vegetation Macrogroup (9210000)
          - i. Naturalized Temperate Pacific Freshwater Vegetation Group (9211000)
            - 1. Ludwigia (hexapetala, peploides) Provisional Herbaceous Semi-Natural Alliance (9211100)
- 5. Agriculture & Developed Vegetation Class
  - a. Herbaceous Agricultural Vegetation Subclass (9310000)
    - i. Row & Close Grain Crop Formation<sup>8</sup> (9311000)
    - ii. Fallow Field and Weed Vegetation Formation (9312000)
      - 1. Cropland Fallow Field Division (9312100)
        - a. Fallow Field Macrogroup (9312110)
  - b. Herbaceous & Woody Developed Vegetation Subclass (9410000)
    - i. Other Developed Vegetation Formation (9411000)
      - 1. Other Developed Vegetation Division (9411100)
        - a. Tree Developed Vegetation Macrogroup (9411110)
          - i. Temperate Tree Developed Vegetation Group<sup>9</sup> (9411111)

#### **Non-Vegetation Mapping Units**

Bare Ground Mapping Unit (1)

Agriculture (2)

Road / Trails Mapping Unit (4)

Slough Mapping Unit (6)

Tidal Mudflat Mapping Unit (7)

Railroad Track Mapping Unit (8)

Ditch Mapping Unit (9)

\_

<sup>&</sup>lt;sup>8</sup> Formerly named Cultivated Annual Graminoid Mapping Unit

<sup>&</sup>lt;sup>9</sup> Formerly named Landscape Trees Mapping Unit

Open Water Mapping Unit (11) Developed Mapping Unit (15)

#### **Legacy Mapping Units**

#### Californian Broadleaf Forest and Woodland Group (1111000)

Oaks Mapping Unit (1111001)

#### Southwestern North American Riparian Evergreen and Deciduous Woodland Group (2121000)

Willow Trees Mapping Unit (2121001)

#### Southwestern North American Riparian/Wash Scrub Group (2122000)

Tall Wetland Shrubs Mapping Unit (2122001)

Medium Wetland Shrubs Mapping Unit (2122002)

#### California Annual and Perennial Grassland Macrogroup (4110000)

Annual Grasses Mapping Unit (4110001)

#### Mediterranean California Naturalized Annual and Perennial Grassland Group (4111000)

Tall Upland Graminoids Mapping Unit (4111001)

Medium Upland Graminoids Mapping Unit (4111002)

Perennial Grass Mapping Unit (4111003)

Short Upland Graminoids Mapping Unit (4111004)

Tall Upland Herbs Mapping Unit (4111005)

Medium Upland Herbs Mapping Unit (4111006)

Short Upland Herbs Mapping Unit (4111007)

Annual Grasses/Weeds Mapping Unit (4111008)

#### California Coastal Evergreen Bluff and Dune Scrub Group (6111000)

Medium Upland Shrubs Mapping Unit (6111001)

#### **Arid West Freshwater Emergent Marsh Group (7111000)**

Tall Wetland Graminoids Mapping Unit (7111001)

Calystegia sepium – Euthamia occidentalis Mapping Unit (7111002)

#### Western North America Wet Meadow and Low Shrub Carr Macrogroup (7130000)

Medium Wetland Graminoids Mapping Unit (7130001)

#### **Temperate and Boreal Salt Marsh Formation (8000000)**

Wetland Herbs Mapping Unit

(8000001)

Tall Wetland Herbs Mapping Unit (8000002)

Medium Wetland Herbs Mapping Unit (8000003)

#### North American Pacific Coastal Salt Marsh Macrogroup (8110000)

Short Wetland Graminoids Mapping Unit (8110001)

Short Wetland Herbs Mapping Unit (8110002)

#### Hydromorphic Vegetation (Aquatic Vegetation) Class (9000000)

Floating-leaved Wetland Herbs Mapping Unit (9000001)

#### **Row & Close Grain Crop Formation (9311000)**

Cultivated Annual Graminoid Mapping Unit (9311001)

#### **Temperate Tree Developed Vegetation Group (9411111)**

Landscape Trees Mapping Unit (9411112)

#### Developed (15)

Parking Lot Mapping Unit (3)

Structure Mapping Unit (5)

Water Treatment Pond Mapping Unit (13)

## 2021 Suisun Marsh Vegetation Map Update for

Urban Area Mapping Unit (14)

Road / Trails Mapping Unit (4)

Trail Mapping Unit (10)

## **Appendix B**

### **Suisun Marsh Vegetation Type Descriptions**

These descriptions were created for vegetation types mapped in Suisun Marsh in 2015.

These descriptions are intended for use as a guide to the identification of field-based and image interpretation-based vegetation assessments. An example of the type as it is represented in imagery is included with each description. Terms used in the descriptions are defined as follows:

*Alliance*: Plant communities based on dominant/diagnostic species of the uppermost or dominant stratum. Accepted alliances are part of the USNVC hierarchy.

Association: The most botanically detailed or finest-scale plant community designation based on dominant species and multiple co- or sub-dominant indicator species from any strata. Associations are part of the USNVC hierarchy.

Plant community nomenclature: Species separated by "—" are within the same stratum; species separated by "/" are in different strata. The number that follows some plant community names is the Mapping Code used for labeling plant community polygons for the associated GIS-based plant community map.

Cover: The primary metric used to quantify the importance/abundance of a particular species or a particular vegetation layer within a stand. It is measured by estimating the aerial extent of the living plants, or the bird's-eye view looking from above, for each category. Cover in this mapping project uses the concept of "porosity" or foliar cover rather than "opacity" or crown cover. Thus, field crews are trained to estimate the amount of light versus shade produced by the canopy of a plant or a stratum by considering the amount of shade it casts excluding the openings it may have in the interstitial spaces (e.g., between leaves or branches). This is assumed to provide a more realistic estimate of the actual amount of shade cast by the individual or stratum which, in turn, relates to the actual amount of light available to individual species or strata beneath it. However, as a result, cover estimates can vary substantially between leaf-on versus leaf-off conditions.

Absolute cover: The actual percentage of the surface area of the survey that is covered by a species or physiognomic group (trees, shrubs, herbaceous), as in "Salicornia pacifica covers 10% of the area being surveyed." Absolute cover of all species or physiognomic groups, when added together, may total greater than 100%, because this is not a proportional number, and plants can overlap each other. For example, a stand could have 25% tree cover in the upper layer, 40% shrub cover in the middle layer, and 50% herbaceous cover on the ground. However, when aerial interpretation is being used, the maximum absolute value is 100% since lower levels of vegetation cannot be seen through the overstory in aerial photographs.

Relative cover: The percentage of surface area within a survey area that is covered either by one species relative to other species within the same physiognomic stratum (tree, shrub, herbaceous) or one stratum relative to the total vegetation cover in a polygon. Thus, 50% relative cover of Distichlis spicata in the herb layer means that D. spicata comprises half the cover of all herbaceous species within a stand, while 50% relative shrub cover means that shrubs make up half the cover of all vegetation within a stand. Relative cover values are proportional numbers that, when added together, total 100% for all the species within a stratum or each stratum within a stand of vegetation.

Dominance: Dominance refers to the preponderance of vegetation cover in a stand of uniform composition and site history. It may refer to the cover of an individual species as in "dominated by Salicornia pacifica," or it may refer to dominance by a physiognomic group, as in "dominated by herbs." When we use the term in the key, a species is dominant if it is in relatively high cover in each stand, however, see "dominance by layer," below.

Strongly dominant: A species in the dominant life form stratum has 60% or greater relative cover.

Co-dominant: Co-dominance refers to two or more species in a stand with similar cover. Specifically, each species has between 30% to 60% relative cover. For example, in a coastal scrub stand with 5% Baccharis pilularis, 4% Frangula californica, and 3% Rubus ursinus (total 13% shrub cover), technically only the Baccharis (5/13 = 39% relative cover) and the Frangula (4/13 = 31% relative cover) would be codominant because Rubus would only have 23% relative cover (3/13 = 23%).

Consistent/Characteristic/Diagnostic species: Should be present in at least 80% of the stands of the type, with no restriction on cover. Relatively even spacing throughout the stand is important particularly in vegetation with low total cover since an even distribution of the diagnostic species is a much better indicator than overall cover. Characteristic species that are evenly distributed are better indicators of a type than species with higher cover and patchy distribution.

Dominance by layer: Tree, shrub, and herbaceous layers are considered physiognomically distinct. A vegetation type is considered to belong to a certain physiognomic group if it is dominated by one layer. Layers are prioritized in order of height. If the tallest layer is dominant and characteristic (see definitions above) across multiple stands of one type, the alliance is usually named by the dominant and/or characteristic species of the tallest layer. Average covers within the dominant layer reflect the "modal" concept of the health/age/environment of a particular vegetation type. For example, a higher average cover of woody plants within a stand not recently affected by disturbance reflects a mode of general availability of water, nutrition, and equitable climate, while lower average cover under similar conditions would reflect lower availability of these things.

Woody plant: A vascular plant species that has a noticeably woody stem (e.g., shrubs and trees). It does not include herbaceous species with woody underground portions such as tubers, roots, or rhizomes.

Tree: A one-stemmed woody plant that normally grows to be greater than 5 meters tall. In some cases, trees may be multi-stemmed (ramified due to fire or other disturbance) but the height of mature plants typically exceeds 5 meters. If less than 5 meters tall, undisturbed individuals of these species are usually single-stemmed. Certain species that can resemble either shrubs or trees (e.g., Aesculus californica) are, out of statewide tradition or by the USNVC, called trees. It behooves one to memorize which species are "traditionally" placed in one life form or another. We use the accepted lifeforms in the USNVC or the PLANTS Database (USDA NRCS 2015) to do this.

Shrub: A multi-stemmed woody plant that is usually 0.2–5 meters tall. Definitions are blurred at the low and high ends of the height scales. At the tall end, shrubs may approach tree-size based on disturbance frequencies (e.g., old-growth re-sprouting chaparral species such as *Cercocarpus montanus*, *Fremontodendron californicum*, *Prunus ilicifolia*, and so forth, may frequently attain "tree size," but are still typically multi-stemmed and are considered shrubs in this key). At the short end, woody perennial herbs or sub-shrubs of various species are often difficult to categorize into a consistent life form (e.g., *Eriogonum latifolium*, *Lupinus chamissonis*); in such instances, we refer to the PLANTS Database or "pick a lane" based on best available definitions.

*Subshrub*: A multi-stemmed plant with noticeably woody stems less than 0.5 meters tall. May be easily confused with a perennial herb or small shrub. We lump them into the "shrub" category in stand tables and descriptions of vegetation types.

Shrub-characterized vegetation: Shrubs (including sub-shrubs) are evenly distributed throughout the stand, providing a consistent (even if sparse) structural component; the stand cannot be characterized as a tree stand; and one or both of the following criteria are met: (1) shrubs influence the distribution or population dynamics of other plant species; (2) shrubs play an important role in ecological processes within the stand. For this project, shrub alliances have at least 10% absolute shrub cover.

Herbaceous plant: Any species of plant that has no main woody stem development; including grasses, forbs, and perennial species that die back each year.

Herb-characterized vegetation: Herbs are evenly distributed throughout the stand, providing a consistent (even if sparse) structural component and playing an important role in ecological processes within the stand. The stand cannot be characterized as a tree or shrub stand.

Botanical nomenclature: We use the PLANTS Database in vegetation mapping as our standard for botanical names. In certain cases, if a plant is recognized by *The Jepson Manual, second edition* (Baldwin et al. 2012), but not PLANTS Database, we default to the Jepson name.

#### **Bare Ground Mapping Unit**



Ground generally has <10% cover of vegetation. Does not include unvegetated tidal flats but does include unvegetated leveed ground such as scraped areas or formerly inundated areas with no vegetation.

Page 3

## Road / Trails Mapping Unit



Includes roads and trails that are wider than the minimum mapping width of 10 feet. May have mown vegetation.

## **Slough Mapping Unit**



Wide, fully tidal waterways.

## **Tidal Mudflat Mapping Unit**




Tidally exposed mud deposits, generally unvegetated or with a low cover of herbs or algae.

## **Ditch Mapping Unit**



Non-tidal, smaller waterways and graded or maintained permanent or temporary ditches that may or may not contain water at the time of the imagery.

#### **Open Water Mapping Unit**



Unchanneled tidal or non-tidal areas of standing water, including Suisun Bay.

#### **Developed Mapping Unit**



Includes parking lots, structures, water treatment ponds, and urban areas.

#### Quercus agrifolia Woodland Alliance



Quercus agrifolia (coast live oak) is dominant or co-dominant in the tree canopy. Typically bordering freshwater creeks at upper reaches of marsh only, making this an uncommon vegetation type in Suisun Marsh.

#### Eucalyptus (globulus, camaldulensis) Woodland Semi-Natural Alliance



Eucalyptus camaldulensis, Eucalyptus globulus, or other gum trees are dominant in the tree canopy. Planted as trees, groves, and windbreaks; naturalized on uplands and stream courses.

Understories are usually depauperate, though sometimes other non-natives, such as *Hedera helix*, clamber extensively in stands. Seeds of *Eucalyptus* germinate when tree crowns and built-up debris are removed by fire or in other ways.

#### Salix laevigata / Salix lasiolepis Association



Salix laevigata (red willow) is dominant or codominant in the tree or shrub canopy with S. lasiolepis (Arroyo willow). Generally found at the edges of the marsh along freshwater creeks.

#### Salix exigua Association



*Salix exigua* (narrow-leaf willow) is dominant or co-dominant in the shrub canopy with >20% absolute cover.

#### Rosa californica Association



Rosa californica (California rose) is dominant and conspicuous, often forming narrow briar patches along levees and roads, occasionally in lowerlying portions of marsh.

#### Rosa californica – Baccharis pilularis Association



Rosa californica (California rose) and Baccharis pilularis (coyote brush) co-occur in stand; either species may be dominant, but each has over 5% absolute cover. Often occurs along levees and roads.

#### Baccharis salicifolia Shrubland Alliance




One stand strongly dominated by *Baccharis* salicifolia (mule-fat) occurs in the marsh; it was planted at the Blacklock restoration site along the southeastern levee.

#### Arundo donax Semi-Natural Association



Clonal dense stands of *Arundo donax* (giant reed), generally small and locally distributed near settlements and roads in the marsh. The signature on the true-color imagery is slightly grayer than *Phragmites australis*, with which it might be confused. *Arundo* is also found in linear stands along roads or ditches more often than *Phragmites*, and the stand edges appear more ragged.

Tamarix spp. Shrubland Semi-Natural Alliance



Stands are dominated by tamarisk, a large, nonnative shrub with diffuse habit.

#### Mediterranean Californian Naturalized Annual and Perennial Grassland Group



Upland grasslands generally are not associated with saturated soil or tidal influence throughout the growing season. Shrubs are generally less than 10% cover or, if more, sub-shrubs are overtopped by the dominant grass or herb species. Dominant species include the grasses Hordeum murinum, Bromus spp., Festuca perennis, Elytrigia pontica, and Avena spp. Also included in this group are stands dominated by weeds such as Conium maculatum (poison hemlock), Foeniculum vulgare (wild fennel), Raphanus sativus (wild radish), and Brassica nigra (black mustard).

#### **California Vernal Pool and Grassland Matrix Group**



Vernal pools are temporary wetlands that fill with water during the rainy season and dry out in the spring.

#### Cortaderia (jubata, selloana) Semi-Natural Herbaceous Alliance



Stands dominated by the large, non-native, mound-like *Cortaderia selloana* (pampas grass). Stands are generally small but conspicuous and occur in moist areas in the ecotone between wetlands and uplands. Some stands occur on the outboard sides of levees; however, all stands appear to be near buildings.

#### Phalaris aquatica Semi-Natural Association



Stands are dominated by the tall bunch grass *Phalaris aquatica* (canary grass). These are usually small stands along levees but may occur in larger upland stands adjacent to the marsh.

#### Rubus armeniacus Shrubland Semi-Natural Alliance



Vegetation is dominated by the introduced *Rubus armeniacus* (Himalayan berry), often in narrow briar patches along levees and roads in the Marsh. When co-dominant with *Rosa californica* or *Baccharis pilularis*, assign to those alliances.

#### **Baccharis pilularis Shrubland Alliance**



Baccharis pilularis (coyote brush) is dominant to co-dominant with other shrubs such as Atriplex lentiformis (big saltbrush). Rosa californica (California rose) is typically absent or <<5% absolute cover.

#### Baccharis pilularis / Annual Grass - Herb Association



Baccharis pilularis (coyote brush) dominates, with an understory that is typically dominated by annual grasses (Hordeum spp., Festuca perennis, Bromus spp.) and/or annual herbs.

#### Carpobrotus edulis or Other Ice Plants Herbaceous Semi-Natural Alliance



Vegetation is dominated (>50% relative cover) by perennial non-native *Carpobrotus edulis* (iceplant), generally on levees and areas adjacent to buildings. Most stands are uniform and dense and have a distinct signature, particularly in the CIR imagery, where they are bright pink.

Typha (angustifolia, latifolia, domingensis) Herbaceous Alliance



Stands are dominated by cattail species including *Typha angustifolia, T. latifolia,* and *T. domingensis* (Cattail (narrowleaf, broadleaf, and southern). The distinguishing features of these three species are often blurred in the marsh and there is frequent evidence of hybridization. Different *Typha* species are often found in the same stand and are considered ecologically equivalent. Throughout most of the marsh, narrow-leaved forms (*T. angustifolia/domingensis*) predominate. Often, stands appear to be mostly dead-standing cattails from the previous season, but CIR imagery reveals that they are regenerating.

#### Schoenoplectus (acutus, californicus) Mapping Unit



Vegetation dominated by *Schoenoplectus* californicus (California bulrush) and/or the ecologically and morphologically similar *Schoenoplectus acutus* (hardstem bulrush). Occasionally *Typha* spp. may occur in equal or higher cover than the *Schoenoplectus* spp., but *Schoenoplectus californicus* or *Schoenoplectus acutus* has at least 10% relative cover.

#### Schoenoplectus (acutus, californicus) / Rosa californica Association



Rosa californica (California rose) is present with Schoenoplectus californicus (California bulrush), and/or Schoenoplectus acutus (hardstem bulrush). Usually found along levees bordering sloughs and channels, including the intertidal zone.

#### Schoenoplectus (acutus, californicus) - Wetland Herbs Mapping Unit




Stands dominated by Schoenoplectus californicus (California bulrush) and/or S. acutus (hardstem bulrush) with an understory of >12% cover that is a varying mixture of mostly native perennial herbs, such as Euthamia occidentalis, Aster lentus, A. subulatus, Artemisia douglasiana, Baccharis glutinosa, Achillea millefolium, and Stachys ajugoides. May also include Lepidium latifolium.

#### Schoenoplectus (acutus, californicus) – Typha (angustifolia, latifolia, domingensis) Mapping Unit



Stands dominated in the overstory by *Schoenoplectus californicus* (California bulrush) and/or *Schoenoplectus acutus* (hardstem bulrush) with a lower to somewhat higher cover of *Typha angustifolia*, *T. latifolia*, and/or *T. domingensis*. May have up to 50% relative cover of wetland herbs (*Polygonum*, *Epilobium*, *Euthamia*, etc.).

#### Phragmites australis Herbaceous Alliance



Most of the *Phragmites australis* (common reed) in the marsh is the very densely growing, invasive, non-native form. When *Phragmites* dominates, even when it is mixed with other plants such as *Schoenoplectus*, it is mapped as this type. The signature is very distinct, especially in the CIR imagery, in which it appears hot pink. There is no minimum mapping area for this type.

#### Alisma triviale Mapping Unit



Vegetation is dominated by *Alisma triviale* (water plantain). Mapping is limited to a pond that receives freshwater drainage along Highway 680.

#### Grindelia (stricta) Provisional Herbaceous Alliance




Stands dominated by the diffuse perennial herb *Grindelia* spp. (*Grindelia* × *paludosa* may be more common in the marsh than previously thought and *Grindelia stricta* less so). May contain a variety of subordinate species, some weedy and some native. Typically found on the edges of wetlands on slightly elevated or drier ground than adjacent vegetation, such as natural or constructed levees, road margins, etc.

#### Juncus arcticus (var. balticus, mexicanus) Herbaceous Alliance



Vegetation dominated or co-dominated (>30% relative cover) by the stoloniferous (clonal) rush *Juncus arcticus* var. *balticus* (Baltic rush) or *Juncus arcticus* var. *mexicanus* (Mexican rush), often associated with other taller or shorter herbaceous species. Usually in temporarily saturated wetlands not inundated for extensive periods. The signature on true color imagery is often very dark brown or black and its clonal habit is usually obvious.

Leymus triticoides Herbaceous Alliance



Stands dominated (>50% relative cover) by the native *Leymus triticoides* (creeping wild rye). Stands are generally narrow bands of wetland-upland borders including natural ecotones between the *Distichlis spicata* (salt grass) Alliance and naturalized annual grass stands. Also occurs along levee tops and margins of marsh adjacent to vegetation of intermittent flooding zone. Nonnatives, such as *Lepidium latifolium* and *Lotus corniculatus*, often invade these stands. Some very large stands, such as on Grizzly Island, may have been planted. The signature is bluer green in comparison to

#### Lepidium latifolium Herbaceous Semi-Natural Alliance



Stands dominated by the invasive *Lepidium latifolium* (perennial pepperweed); may occur in temporarily flooded, intermittently flooded, and saturated wetlands, typically in at least slightly saline soils. Appears to be expanding in the marsh and is particularly threatening to native tidal marsh vegetation such as *Schoenoplectus americanus* (three-square), *Juncus arcticus* var. *balticus* (Baltic rush), and *Distichlis spicata* (saltgrass) Alliance stands (as at Rush Ranch). Often stands are at peak flower at the time of the imagery acquisition and so appear mounded and white. CIR imagery shows a very light pink signature.

#### Persicaria lapathifolia – Xanthium strumarium Herbaceous Alliance




Vegetation of regularly disturbed, winter and vernally wet ponds and fields, usually on fine-grained clay-rich soils. *Xanthium strumarium* (cocklebur), *Persicaria lapathifolia* (common knotweed or willow weed), or other knotweed species are dominant or co-dominant in the herbaceous layer.

Crypsis schoenoides Mapping Unit



Stands dominated by the low annual *Crypsis* schoenoides (swamp timothy). Found in winter and vernally flooded flats and pools. Vegetation is generally scattered, with intervening small to large openings of dry, cracked mud during summer.

#### Salsola soda Mapping Unit



Stands dominated or co-dominated by *Salsola soda* (opposite-leaf Russian thistle). Large stands originated on the Hill Slough Unit.

#### **Temperate and Boreal Salt Marsh Formation**



This type includes the former wetland herbs mapping unit and is applied when the vegetation is dominated by herbs in a wetland setting that does not have a recognizable signature or is too mixed in species composition to fit into a more specific vegetation type.

#### **Bolboschoenus maritimus Herbaceous Alliance**



Vegetation of seasonally wet flats and pond bottoms dominated or co-dominated (>30% relative cover) by *Bolboschoenus maritimus* (alkali bulrush) in the taller herb/graminoid layer. Co-dominant species may include *Distichlis spicata*, *Salicornia pacifica*, *Sesuvium verrucosum*, *Spergularia salina*, *Typha latifolia*, and/or short herbs or grasses. Some stands also include the similar species *Bolboschoenus robustus* (sturdy bulrush) or hybrids between the two.

#### Distichlis spicata Herbaceous Alliance



Stands are usually dominated (>50% relative cover) by *Distichlis spicata* (salt grass), or if not dominant, salt grass has higher cover than any other single species. *Distichlis spicata* has a greygreen or yellow-green signature in comparison to *Frankenia salina*, which is more blue-green and occurs in similar settings.

Distichlis spicata Association



Stands strongly dominated by salt grass, *Distichlis spicata*, with no other species greater than 5% cover.

Distichlis spicata - Annual Grasses Association



Stands are composed of a mixture of *Distichlis spicata* (salt grass) and non-native annual grasses. *Distichlis* may be dominant or share dominance (as low as 30% relative cover) with annual grass species, primarily *Polypogon monspeliensis* (rabbit's foot grass), *Festuca perennis* (perennial ryegrass), and/or *Hordeum* spp. (barley). Annuals generally cover at least 10%. Found at the higher marsh margins.

#### Distichlis spicata – Juncus arcticus var. balticus (J. arcticus var. mexicanus) Association



Stands of *Distichlis spicata* (salt grass), with *Juncus arcticus* var. *balticus or Juncus arcticus* var. *mexicanus* as principal subordinate species (>5% relative cover). *Juncus* should be consistently present throughout the stand but does not need to be the most abundant subordinate species.

#### Distichlis spicata - Salicornia pacifica Association



Stands are co-dominated by *Distichlis spicata* (salt grass) and *Salicornia pacifica* (pickleweed), both with 30% to 60% relative cover.

#### Distichlis spicata – Schoenoplectus americanus Provisional Association




Distichlis spicata (salt grass) is the characteristic grass species with emergent Schoenoplectus americanus (three square bulrush) conspicuous, but less than 40% cover. Found in tidal and muted tidal settings with little disturbance.

#### Distichlis spicata - Cotula coronopifolia Association



Stands of *Distichlis spicata* (salt grass) with the annual *Cotula coronopifolia* (brass buttons) as a subordinate species.

#### Distichlis spicata - Juncus balticus - Triglochin spp. - Glaux maritima Mapping Unit



Distichlis spicata (salt grass) is the major ground cover, associated with a variety of native tidal marsh species including Juncus balticus, Triglochin maritima, Glaux maritima, Jaumea carnosa, and/or Limonium californicum. This type characterizes the most pristine native short tidal marsh habitats.

#### Salicornia pacifica (Salicornia depressa) Herbaceous Alliance



Vegetation dominated (at least 10% cover over a sometimes higher cover of short annual or perennial grasses) by the native perennial salt marsh sub-shrubby or herbaceous *Salicornia pacifica* (pickleweed).

#### Salicornia pacifica Association



Vegetation is dominated solely by *Salicornia* pacifica (pickleweed), with more than twice as much cover of *Salicornia* than of any other combination of species in the stand.

#### Salicornia pacifica – Annual Grasses Association




Stand is dominated by *Salicornia pacifica* (pickleweed) with a sparse to dense mixture of annual grasses (*Polypogon, Hordeum, Festuca perennis, Bromus* spp.).

#### Salicornia pacifica - Crypsis schoenoides Association



Vegetation dominated by *Salicornia pacifica* (pickleweed) mixed with a short intermittent layer of *Crypsis schoenoides* (swamp timothy).

#### Salicornia pacifica – Sesuvium verrucosum Association



Vegetation dominated or co-dominated by *Salicornia pacifica* (pickleweed) with *Sesuvium verrucosum* (sea purslane) as a main subordinate species (at least 20% relative cover); may also include relatively high cover of *Cotula coronopifolia* (brass buttons).

#### Salicornia pacifica – Cotula coronopifolia Association



Vegetation dominated by *Salicornia pacifica* with an ephemeral annual component of *Cotula coronopifolia* (brass buttons), which may cover enough ground to co-dominate in the early growing season.

#### Spartina foliosa Herbaceous Alliance




Spartina foliosa was mapped along partially inundated open water along the bay.

#### Atriplex prostrata - Cotula coronopifolia Herbaceous Semi-Natural Alliance




Stands dominated or characterized by *Atriplex prostrata* (fat hen) and/or *Cotula coronopifolia* (brass buttons). Both species are indicative of disturbed conditions in alkaline or saline wetlands. Both are early seral plants; they may be abundant to sparse from year to year depending on disturbance regime and salinity.

#### Cotula coronopifolia Semi-Natural Association



Stands are strongly dominated by *Cotula coronopifolia* (brass buttons) with little or no significant cover from other species. Found on recently inundated, exposed mudflats. When still growing, the CIR imagery signature is a salmon color.

#### Sesuvium verrucosum Herbaceous Alliance



Sesuvium verrucosum (sea purslane) > 50% relative cover in the herbaceous layer, dominant or co-dominant with Chenopodium chenopodioides, Cotula coronopifolia, Distichlis spicata, Lolium perenne, Rumex crispus, Rumex pulcher, Salicornia pacifica and/or Spergularia marina.


Page 22

#### Sesuvium verrucosum Association



Sesuvium verrucosum (sea purslane) is strongly dominant.

#### Spergularia marina Provisional Herbaceous Alliance



Stands dominated by *Spergularia marina* (sand spurrey). Found in moist or seasonally flooded alkaline/saline areas, and newly scraped areas exposing mudflats of high salinity.

#### Schoenoplectus americanus Herbaceous Alliance



Schoenoplectus americanus (three-square bulrush) dominates (>50% relative cover) stand. Co-dominants may include Distichlis spicata, Juncus arcticus, Schoenoplectus acutus, and Schoenoplectus californicus. S. americanus stands generally occupy portions of the marsh that are saturated, but not permanently flooded, often along the upper reaches of tidally influenced sloughs, creeks, and ditches.

#### Schoenoplectus americanus – Lepidium latifolium Association




Schoenoplectus americanus (three-square bulrush) is dominant to co-dominant with Lepidium latifolium (perennial pepperweed), which may approach S. americanus in total cover. Tends to replace native associations of S. americanus along small tidal creeks and channels.

#### Atriplex lentiformis Shrubland Alliance



Scrub dominated by the medium-to-large-sized shrub (up to 4 m in height) *Atriplex lentiformis* (big saltbrush). Generally, occurs in small, linear stands at borders of managed fields and intermittently flooded wetlands, usually associated with annual grasses and non-native herbs. In true color imagery, its signature is very gray in comparison to other shrubs of the same size.

Frankenia salina Herbaceous Alliance



Frankenia salina (alkali heath) is dominant or codominant and may have equal or somewhat higher cover of *Distichlis spicata* (salt grass) or annual grasses. Generally found in seasonally moist or intermittently flooded clayey saline soils. Frankenia generally has a bluer green color relative to *Distichlis spicata*, which is more yellow-green but often has the same texture in appearance and occurs in similar settings.

#### Frankenia salina – Distichlis spicata Association




Frankenia salina (alkali heath) and Distichlis spicata (saltgrass) co-dominate.

#### **Temperate Pacific Intertidal Flat Group**



This group-level mapping unit is used for floating aquatic vegetation that was not identifiable to species on the imagery and which had no field samples to verify its identification.

#### Stuckenia pectinata Association



Floating masses strongly dominated by *Stuckenia* pectinata (narrow-leaved pondweed) occurring in diked brackish ponds, tidally influenced ditches or sloughs, and at the edges of the open bay.

#### **Row & Close Grain Crop Formation**



Upland stands dominated by annual grasses and distinguished by heavily managed site history. Species are various but are planted, mowed, and/or cultivated regularly.

#### **Temperate Tree Developed Vegetation Group**



Stands dominated by non-native or planted trees, except *Eucalyptus*, which are mapped as *Eucalyptus* (globulus, camaldulensis) Woodland Semi-Natural Alliance.

# **Appendix C**

## Map classes used to map Suisun Marsh

Vegetated map classes are ordered by their Group placement in the Manual of California Vegetation. 2021 map codes are given for each map class.

Group	Map Class (alliance/association)		
Southwestern North A	Southwestern North American Introduced Riparian Scrub Group		
	Arundo donax Herbaceous Semi-Natural Association		
	Tamarix spp. Shrubland Semi-Natural Alliance		
Southwestern North A	merican Salt Basin and High Marsh Group		
	Atriplex lentiformis Shrubland Alliance		
Western North American Disturbed Alkaline Marsh and Meadow Group			
	Atriplex prostrata - Cotula coronopifolia Herbaceous Semi-Natural Alliance		
	Cotula coronopifolia Semi-Natural Association		
	Sesuvium verrucosum Herbaceous Alliance		
	Sesuvium verrucosum Provisional Association		
	Spergularia marina Provisional Herbaceous Alliance		
California Coastal Evergreen Bluff and Dune Scrub Group			
	Baccharis pilularis / Annual Grass-Herb Association		
	Baccharis pilularis Shrubland Alliance		
Southwestern North A	merican Riparian/Wash Scrub Group		
	Baccharis salicifolia Shrubland Alliance		
Temperate Pacific Tidal Salt and Brackish Meadow Group			
	Bolboschoenus maritimus Herbaceous Alliance		
	Distichlis spicata - Annual grasses Association		
	Distichlis spicata - Cotula coronopifolia Association		
	Distichlis spicata - Juncus arcticus var. balticus (J. arcticus var. mexicanus) Association		
	Distichlis spicata - Juncus balticus - Triglochin spp Glaux maritima Mapping Unit		
	Distichlis spicata - Salicornia pacifica Association		
	Distichlis spicata - Schoenoplectus americanus Provisional Association		
	Distichlis spicata Association		
	Distichlis spicata Herbaceous Alliance		
	Salicornia pacifica - Annual Grasses Association		
	Salicornia pacifica - Cotula coronopifolia Association		
	Salicornia pacifica - Crypsis schoenoides Association		
	Salicornia pacifica - Sesuvium verrucosum Association		
	Salicornia pacifica (Salicornia depressa) Herbaceous Alliance		
	Salicornia pacifica Association		
	Spartina foliosa Herbaceous Alliance		
California-Vancouverian Semi-Natural Littoral Scrub and Herb Vegetation Group			
	Carpobrotus edulis or Other Ice Plants Herbaceous Semi-Natural Alliance		
Mediterranean California Naturalized Annual and Perennial Grassland Group			
	Mediterranean California Naturalized Annual and Perennial Grassland Group		
	Cortaderia (jubata, selloana) Semi-Natural Herbaceous Alliance		

Introduced North American Mediterranean Woodland and Forest Macrogroup (no subdivision	on at group level)	
Eucalyptus (globulus, camaldulensis) Woodland Semi-Natural Allianc	e	
Southwestern North American Salt Basin and High Marsh Group		
Frankenia salina - Distichlis spicata Association		
Frankenia salina Herbaceous Alliance		
Californian Mixed Annual/Perennial Freshwater Vernal Pool/Swale Bottomland Group		
Grindelia (stricta) Provisional Herbaceous Alliance		
California Vernal Pool and Grassland Matrix Group		
California Vernal Pool and Grassland Matrix Group		
Californian Warm Temperate Marsh/Seep Group		
Juncus arcticus (var. balticus, mexicanus) Herbaceous Alliance		
Leymus triticoides Alliance		
Naturalized Warm-Temperate Riparian and Wetland Group		
Crypsis schoenoides Mapping Unit		
Lepidium latifolium Herbaceous Semi-Natural Alliance		
Persicaria lapathifolia - Xanthium strumarium Herbaceous Alliance		
Salsola soda Mapping Unit		
Vancouverian and Rocky Mountain Naturalized Perennial Grassland Group		
Phalaris aquatica Herbaceous Semi-Natural Association		
California Broadleaf Forest and Woodland		
Quercus agrifolia Woodland Alliance		
Row & Close Grain		
Crop Formation		
Row and Close Grain Crop Formation		
Naturalized Non-Native Deciduous Scrub Group		
Rubus armeniacus Shrubland Semi-Natural Alliance		
Southwestern North American Riparian/Wash Scrub Group		
Salix exigua Association		
Rosa californica Association		
Rosa californica - Baccharis pilularis Association		
Southwestern North American Riparian Evergreen and Deciduous Woodland Group		
Salix laevigata / Salix lasiolepis Association		
Southwestern North American Alkali Marsh/Seep Vegetation Group		
Schoenoplectus americanus - Lepidium latifolium Association		
Schoenoplectus americanus Herbaceous Alliance		
Temperate and Boreal Salt Marsh Formation		
Temperate and Boreal Salt Marsh Formation		
Temperate Pacific Intertidal Flat Group		
Stuckenia pectinata Association		
Temperate Pacific Intertidal Flat Group		
Temperate Tree Developed Vegetation Group		
Temperate Tree Developed Vegetation Group		
Arid West Freshwater Emergent Marsh Group		
Typha (angustifolia, latifolia, domingensis) Herbaceous Alliance		
Schoenoplectus (acutus, californicus) - Rosa californica Association		

## 2021 Vegetation Map Update for Suisun Marsh

	Schoenoplectus (acutus, californicus) - Wetland Herbs Mapping Unit
	Schoenoplectus (acutus, californicus) - Typha (angustifolia, latifolia, domingensis) Mapping Unit
	Schoenoplectus (acutus, californicus) Mapping Unit
	Phragmites australis Herbaceous Alliance
	Alisma triviale Mapping Unit
Non-Vegetation	
	Bare Ground Mapping Unit
	Developed Mapping Unit
	Ditch Mapping Unit
	Open Water Mapping Unit
	Railroad Track Mapping Unit
	Road / Trails Mapping Unit
	Slough Mapping Unit
	Tidal Mudflat Mapping Unit

## **Appendix D**

## **2018 Vegetation Mapping Attributes and Descriptions**

OJECTID\_1: Internal feature number

**MapClass**: The finest level of vegetation type mapped (alliance, association, group, macrogroup, or mapping unit); or land use for polygons that are not natural vegetation.

MapCode: Numeric code corresponding to the MapClass.

**PER\_HARDWOOD**: The total cover of hardwood tree species present in the stand. "0.2" represents hardwood presence at less than 1%.

**PER\_CONIFER**: The total cover of conifer tree species present in the stand. "0.2" represents conifer presence at less than 1%.

**PER\_TREE**: The sum of % hardwood cover and % conifer cover.

**PER\_SHRUB**: The total cover of all shrub species present.

**HERB\_CODE**: The cover of herbaceous species present in a stand, broken into the following classes: <2%, 2-9%, 10-39%, >40% Woody (used when PER\_TREE+PER\_SHRUB is >40%).

**PER\_TOTAL**: The total combined cover of % tree + % shrub + average of the herbaceous cover by class

**HT\_CODE**: Average height of the dominant vegetation within the polygon, in meters, broken into the following classes: <1 m, 1-5 m, 5-20 m, 20-50 m

**SIZE\_CATEGORY:** Used only for tree mapping types, the average diameter at breast height of the trees present within the stand, broken into the following classes: Saplings (1-6"), Pole (6-11"), Small (11-24"), Medium-Large (>24").

**ISOLATED TREE:** A "Y" indicates a total tree cover of >0% and <5%.

**RESTORATION:** A "Y" indicates obvious signs of restoration present in the polygon.

**CLEARING\_DISTURBANCE**: The percent of the polygon that has been affected by human disturbance (including disking, plowing, and mowing), broken into the following classes:

No Disturbance = <5%, Minimal Disturbance = 5-25%, Moderate Disturbance = 25-50%, High Disturbance = >50%

**INVASIVE\_PLANT**: The percent of the polygon that is covered by invasive species, broken into the following classes: No Invasive = <5%, Low Invasive = 5-25%, Moderate Invasive = 25-50%, High Invasive = >50%

**Comments\_Final**: Comments from the photo interpreter about an individual polygon

#### Habitat:

Tidal (1): Tidal wetlands (including muted tidal) are those areas naturally affected regularly by tidal fluctuation. The area may or may not be vegetated with vascular or non-vascular plants and may or

may not have any evidence of human modification such as ditches, excavations, interrupted levees, berms, etc.

Leveed (2): leveed wetlands are those areas that are completely enclosed and are restricted from natural tidal influence.

Slough (3): Generally applied to the wide, naturally occurring (at least not linear) waterways affected by tides.

Unique\_ID: Unique identifier for each polygon.

**MCVName:** Names will be the same as the ones used in the Manual of California Vegetation and California Natural Community List. These standardized names correspond as much as possible to the National Vegetation Classification System. Classes for human land use or otherwise unvegetated land were drawn from the California Wildlife Habitat Relationship.

**MCVLevel:** The standardized level of the vegetation description in the Manual of California Vegetation corresponding with levels of the National Vegetation Classification System.

**CalVegType**: A crosswalk to the CalVeg vegetation system. Note that there may be a one-to-many relationship between CalVeg and NVCS.

**CalVegCode**: The two-letter code for the crosswalked CalVeg vegetation system. Note that there may be a one-to-many relationship between CalVeg and NVCS.

**CWHRType**: A crosswalk to the California Wildlife Habitat Relationships (CWHR) system. Note that there is usually a one-to-many relationship between CWHR and NVCS.

**CWHRCode**: The three-letter code for the crosswalked CWHR habitat type. Note that there is usually a one-to-many relationship between CWHR and NVCS.

**GlobalRank**: The global rarity rank of the plant community (only for polygons mapped to the alliance level).

- G1: Fewer than 6 viable occurrences and/or 2000 acres worldwide;
- G2: 6-20 viable occurrences and/or 2000-10,000 acres worldwide;
- G3: 21-100 viable occurrences and/or 10,000-50,000 acres worldwide;
- G4: Greater than 100 viable occurrences and/or greater than 50,000 acres worldwide;
- G5: Community demonstrably secure due to secure worldwide abundance.

**StateRank**: The state rarity rank of the plant community (only for polygons mapped to the alliance level).

- S1: Fewer than 6 viable occurrences and/or 2000 acres statewide;
- S2: 6-20 viable occurrences and/or 2000-10,000 acres statewide;
- S3: 21-100 viable occurrences and/or 10,000-50,000 acres statewide;
- S4: Greater than 100 viable occurrences and/or greater than 50,000 acres statewide;
- S5: Community demonstrably secure due to secure statewide abundance.

**Sensitive**: Rarity of the vegetation type. Alliances and associations with state ranks of S1-S3 and global ranks of G1-G3 are considered sensitive.

- Y Sensitive
- N Not Sensitive

CaCode: California Natural Community Codes - unique code assigned to alliances and associations.

**MCVAlliance**: The Manual of California Vegetation (MCV)-compliant alliance (if applicable) which contains this vegetation type.

### 2021 Vegetation Map Update for Suisun Marsh

**MCVGroup**: The MCV-compliant group (if applicable) which contains this vegetation type.

**MCVMacrogroup**: The MCV-compliant macrogroup (if applicable) which contains this vegetation type.

**Community\_Link:** The link to the alliance in the Manual of California Vegetation Online.

**Ortho\_NAIP\_Year:** All imagery for this mapping effort was flown in 2018.

**Shape\_Length**: Length of the polygon, in meters.

**Shape\_Area:** Area of the polygon, in meters squared.

Acres: The area of a polygon in acres

**Hectares:** The area of a polygon in hectares

# **Appendix E**

## Salt Marsh Harvest Mouse habitat by vegetation mapping type

Note: some mapping types at group level and higher could not be rated as potential habitat.

Mapping Code	Mapping type	Potential Habitat
1	Bare Ground Mapping Unit	No
2	Agriculture	No
4	Road / Trails Mapping Unit	No
6	Slough Mapping Unit	No
7	Tidal Mudflat Mapping Unit	No
8	Railroad Track Mapping Unit	No
9	Ditch Mapping Unit	No
11	Open Water Mapping Unit	No
15	Developed Mapping Unit	No
1000000	Warm Temperate Forest Formation	No
1100000	Madrean Forest and Woodland Division	No
1110000	California Forest and Woodland Macrogroup	No
1111000	Californian Broadleaf Forest and Woodland Group	No
1111100	Quercus agrifolia Alliance	No
1111101	Quercus agrifolia Association	No
1111102	Quercus agrifolia / Salix lasiolepis Association	No
1111200	Quercus lobata Alliance	No
2000000	Cool Temperate Forest Formation	No
2100000	North American Introduced Evergreen Broadleaf and Conifer Forest Division	No
2110000	Introduced North American Mediterranean Woodland and Forest Macrogroup	No
2110100	Eucalyptus (globulus, camaldulensis) Semi-Natural Alliance	No
2110101	Eucalyptus globulus Semi-Natural Association	No
2110200	Ailanthus altissima Semi-Natural Alliance	No
2120000	Southwestern North American Riparian, Flooded and Swamp Forest Macrogroup	No
2121000	Southwestern North American Riparian Evergreen and Deciduous Woodland Group	No
2121100	Salix laevigata Alliance	No
2121101	Salix laevigata / Salix lasiolepis Association	No
2122000	Southwestern North American Riparian/Wash Scrub Group	Not rated
2122100	Salix exigua Alliance	No
2122101	Salix exigua Association	No
2122200	Rosa californica Alliance	Yes
2122210	Rosa californica Association	Yes
2122212	Rosa californica – Baccharis pilularis Association	Yes
2122300	Baccharis salicifolia Shrubland Alliance	Yes

Mapping	Manuing tune	Potential
Code	Mapping type	Habitat
2123000	Southwestern North American Introduced Riparian Scrub Group	No
2123100	Arundo donax Semi-Natural Alliance	No
2123101	Arundo donax Semi-Natural Association	No
2123200	Tamarix spp. Shrubland Semi-Natural Alliance	No
3000000	Western North America Flooded and Swamp Forest Division	No
3100000	Western Cordilleran montane-boreal riparian scrub Macrogroup	No
3111000	Vancouverian Riparian Deciduous Forest Group	No
3111100	Fraxinus latifolia Alliance	No
3111101	Fraxinus latifolia Planted Stands Mapping Unit	No
4000000	Mediterranean Grassland and Forb Meadow Formation	Not rated
4100000	California Grassland and Meadow Division	Not rated
4110000	California Annual and Perennial Grassland Macrogroup	Not rated
4111000	Mediterranean California Naturalized Annual and Perennial Grassland Group	Yes
4111100	Brassica nigra and Other Mustards Semi-Natural Alliance	No
4111101	Brassica nigra Semi-Natural Association	No
4111102	Raphanus sativus Semi-Natural Association	No
4111200	Bromus (diandrus, hordeaceus) – Brachypodium distachyon Semi-Natural Alliance	Yes
4111300	Centaurea (solstitialis, melitensis) Semi-Natural Alliance	No
4111400	Conium maculatum – Foeniculum vulgare Semi-Natural Alliance	No
4111401	Conium maculatum Semi-Natural Association	No
4111402	Foeniculum vulgare Semi-Natural Association	No
4111500	Cortaderia (jubata, selloana) Semi-Natural Herbaceous Alliance	No
4111600	Festuca perennis Semi-Natural Alliance	Yes
4111601	Festuca perennis – Lepidium latifolium Semi-Natural Association	Yes
4111602	Festuca perennis – Lotus corniculatus Semi-Natural Association	Yes
4111603	Festuca perennis – Rumex spp. Mapping Unit	Yes
4111604	Hordeum marinum – Festuca perennis Mapping Unit	Yes
4111700	Elytrigia pontica Mapping Unit	Yes
4111800	Agrostis avenacea Mapping Unit	Yes
4111900	Vulpia spp. – Euthamia occidentalis Mapping Unit	Yes
E000000	Townseate Creedend Mendow and Sharehard Formation	Not
5000000	Temperate Grassland, Meadow, and Shrubland Formation	rated
5100000	Vancouverian and Rocky Mountain Grassland and Shrubland Division	Not rated
F446005	Western New Manual Control of the Co	Not
5110000	Western North American Temperate Grassland and Meadow Macrogroup	rated
5111000	Vancouverian and Pocky Mountain Naturalized Perennial Crassland Cross	Not
2111000	Vancouverian and Rocky Mountain Naturalized Perennial Grassland Group	rated
5111100	Phalaris aquatica Herbaceous Semi-Natural Alliance	Yes

Mapping Code	Mapping type	Potential Habitat					
5111101	Phalaris aquatica Herbaceous Semi-Natural Association	Yes					
F420000		Not					
5120000	Vancouverian Lowland Grassland and Shrubland Macrogroup	rated					
5121000	Naturalized Non-Native Deciduous Scrub Group	Not					
	·	rated					
5121100	Rubus armeniacus Shrubland Semi-Natural Alliance	Yes					
6000000	Temperate and Boreal Scrub and Herb Coastal Vegetation Formation	Not					
		rated Not					
6100000	Pacific Coast Scrub and Herb Littoral Vegetation Division	rated					
		Not					
6110000	Vancouverian Coastal Dune and Bluff Macrogroup	rated					
C111000	Colifornia Constal Eventuary Rluff and Duna Conub Craus	Not					
6111000	California Coastal Evergreen Bluff and Dune Scrub Group	rated					
6111100	Baccharis pilularis Shrubland Alliance	Yes					
6111101	Baccharis pilularis / Annual Grass-Herb Association	Yes					
6112000	California–Vancouverian Semi-Natural Littoral Scrub and Herb Vegetation Group	No					
6112100	Carpobrotus edulis or Other Ice Plants Herbaceous Semi-Natural Alliance						
7000000	Temperate and Boreal Freshwater Marsh Formation	Not					
		rated					
7100000	Western North American Freshwater Marsh Division	Not					
		rated Not					
7110000	Western North American Freshwater Marsh Macrogroup	rated					
		Not					
7111000	Arid West Freshwater Emergent Marsh Group	rated					
7111100	Typha (angustifolia, domingensis, latifolia) Herbaceous Alliance	No					
7111101	Typha (angustifolia, latifolia, domingensis) Association	No					
7111102	Typha (angustifolia, latifolia, domingensis) (dead stalks) Mapping Unit	No					
7111103	Typha (angustifolia, latifolia, domingensis) – Echinochloa crus-galli Association	No					
7111104	Typha (angustifolia, latifolia, domingensis) – Distichlis spicata Association	No					
7111105	Typha (angustifolia, latifolia, domingensis) – Phragmites australis Association	Yes					
7111106	Typha (angustifolia, latifolia, domingensis) – Schoenoplectus americanus Association	Yes					
7111200	Schoenoplectus (acutus, californicus) Alliance	Yes					
7111201	Schoenoplectus californicus – Schoenoplectus acutus Association	Yes					
7111202	Schoenoplectus (acutus, californicus) Mapping Unit	Yes					
7111203	Schoenoplectus (acutus, californicus) / Rosa californica Provisional Association	Yes					
7111300	Schoenoplectus (acutus, californicus) – Typha (angustifolia, latifolia, domingensis) Mapping Unit	Yes					
7111400	Schoenoplectus (acutus, californicus) – Wetland Herbs Mapping Unit	Yes					
7111401	Calystegia sepium – Euthamia occidentalis Mapping Unit	No					
7111500	Phragmites australis Herbaceous Alliance	Yes					
7111501	Phragmites australis Association	Yes					

Mapping	Mapping type	Potential Habitat
<b>Code</b> 7111502	Phragmites australis – Schoenoplectus spp. Association	Yes
7111502	Phragmites australis – Schoenopiectus spp. Association  Phragmites australis – Xanthium strumarium Mapping Unit	No
7111303	Alisma triviale Mapping Unit	No
7111000	Alishia triviale Mapping Offic	Not
7112000	Vancouverian Coastal/Tidal Marsh and Meadow Group	rated
7112100	Potentilla anserina Alliance	Yes
7120000	Western North America Vernal Pool Macrogroup	Not rated
7121000	Californian Mixed Annual/Perennial Freshwater Vernal Pool/Swale Bottomland Group	Not rated
7121000	California Vernal Pool and Grassland Matrix Group	Yes
7121100	Grindelia (camporum, stricta) Provisional Herbaceous Alliance	Yes
7130000	Western North America Wet Meadow and Low Shrub Carr Macrogroup	Not rated
7131000	Californian Warm Temperate Marsh/Seep Group	Not rated
7131100	Juncus arcticus (var. balticus, mexicanus) Herbaceous Alliance	Yes
7131101	Juncus arcticus var. balticus Association	Yes
7131102	Juncus arcticus var. balticus – Conium maculatum Association	Yes
7131103	Juncus arcticus var. balticus – Lepidium latifolium Association	Yes
7131104	Juncus arcticus var. balticus – Potentilla anserina Association	Yes
7131200	Leymus triticoides Alliance	Yes
7132000	Naturalized Warm-Temperate Riparian And Wetland Group	Yes
7132100	Lepidium latifolium Herbaceous Semi-Natural Alliance	Yes
7132200	Persicaria lapathifolia — Xanthium strumarium Provisional Herbaceous Alliance	Yes
7132201	Polygonum spp. – Xanthium strumarium – Echinochloa crus-galli Mapping Unit	Yes
7132300	Cynodon dactylon – Crypsis spp. – Paspalum spp. Moist Semi-Natural Alliance	Yes
7132301	Crypsis schoenoides Mapping Unit	Yes
7132302	Cynodon dactylon Mapping Unit	No
7132400	Polypogon monspeliensis Mapping Unit	Yes
7132500	Rumex spp. Mapping Unit	Yes
7132600	Salsola soda Mapping Unit	No
8000000	Temperate and Boreal Salt Marsh Formation	Not
	<u> </u>	rated
8100000	Temperate and Boreal Pacific Coastal Salt Marsh Division	Not rated
8110000	North American Pacific Coastal Salt Marsh Macrogroup	Not rated
		Not
8111000	Temperate Pacific Tidal Salt and Brackish Meadow Group	rated
8111100	Bolboschoenus maritimus Herbaceous Alliance	Yes
8111101	Bolboschoenus maritimus Association	Yes
8111102	Bolboschoenus maritimus – Salicornia pacifica Association	Yes

Mapping Code	Mapping type	Potential Habitat
8111103	Bolboschoenus maritimus – Sesuvium verrucosum Association	Yes
8111200	Distichlis spicata Herbaceous Alliance	Yes
8111201	Distichlis spicata Association	Yes
8111202	Distichlis spicata – Annual Grasses Association	Yes
8111203	Distichlis spicata – Juncus arcticus var. balticus (J. arcticus var. mexicanus) Association	Yes
8111204	Distichlis spicata – Lotus corniculatus Mapping Unit	No
8111205	Distichlis spicata – Salicornia pacifica Association	Yes
8111206	Distichlis spicata – Schoenoplectus americanus Provisional Association	Yes
8111207	Distichlis spicata – Cotula coronopifolia Association	Yes
8111208	Distichlis spicata – Bolboschoenus maritimus Mapping Unit	Yes
8111209	Distichlis spicata – Juncus balticus – Triglochin spp. – Glaux maritima Mapping Unit	Yes
8111210	Lepidium latifolium – Distichlis spicata Semi-Natural Association	Yes
8111300	Salicornia pacifica (Salicornia depressa) Herbaceous Alliance	Yes
8111301	Salicornia pacifica Tidal Association	Yes
8111302	Salicornia pacifica – Annual Grasses Association	Yes
8111303	Salicornia pacifica – Atriplex prostrata Association	Yes
8111304	Salicornia pacifica – Crypsis schoenoides Association	Yes
8111305	Salicornia pacifica – Sesuvium verrucosum Association	Yes
8111306	Salicornia pacifica — Echinochloa crus-galli — Polygonum — Xanthium strumarium Association	Yes
8111307	Salicornia pacifica – Cotula coronopifolia Association	Yes
8111400	Spartina foliosa Herbaceous Alliance	Yes
8112000	Western North American Disturbed Alkaline Marsh and Meadow Group	Not rated
8112100	Atriplex prostrata – Cotula coronopifolia Herbaceous Semi-Natural Alliance	Yes
8112101	Cotula coronopifolia Semi-Natural Association	Yes
8112102	Atriplex prostrata Semi-Natural Association	Yes
8112103	Atriplex prostrata – Distichlis spicata Semi-Natural Association	Yes
8112104	Atriplex prostrata – Bolboschoenus maritimus Semi-Natural Association	Yes
8112105	Atriplex prostrata – Sesuvium verrucosum Semi-Natural Association	Yes
8112106	Atriplex prostrata – Annual Grasses Semi-Natural Association	Yes
8112200	Sesuvium verrucosum Herbaceous Alliance	Yes
8112201	Sesuvium verrucosum Association	Yes
8112202	Sesuvium verrucosum – Distichlis spicata Association	Yes
8112203	Sesuvium verrucosum – Festuca perennis Association	Yes
8112204	Sesuvium verrucosum – Cotula coronopifolia Association	Yes
8112300	Spergularia marina Provisional Herbaceous Alliance	No
8112301	Spergularia marina – Cotula coronopifolia Mapping Unit	No
8200000	Western North American Interior Alkali–Saline Wetland Division	Not
520000	Trestern North American interior Airtail Sainte Wethalia Division	rated
8210000	Warm Semi-Desert/Mediterranean Alkali-Saline Wetland Macrogroup	Not
		rated

Mapping Code	Mapping type	Potential Habitat
8211000	Southwestern North American Alkali Marsh/Seep Vegetation Group	Not
		rated
8211100	Schoenoplectus americanus Herbaceous Alliance	Yes
8211101	Schoenoplectus americanus Association	Yes
8211102	Schoenoplectus americanus – Potentilla anserina Association	Yes
8211103	Schoenoplectus americanus – Schoenoplectus californicus – Schoenoplectus acutus Association	Yes
8211104	Schoenoplectus americanus – Lepidium latifolium Association	Yes
8212000	Southwestern North American Salt Basin and High Marsh Group	Not rated
8212100	Atriplex lentiformis Shrubland Alliance	Yes
8212200	Frankenia salina Herbaceous Alliance	Yes
8212201	Frankenia salina – Annual grasses Mapping Unit	Yes
8212202	Frankenia salina – Distichlis spicata Association	Yes
9000000	Hydromorphic Vegetation (Aquatic Vegetation) Class	No
9100000	Marine and Estuarine Saltwater Aquatic Vegetation Formation	No
9110000	Temperate Pacific Saltwater Aquatic Vegetation Division	No
9111000	Temperate Pacific Intertidal Shore Macrogroup	No
9111100	Temperate Pacific Intertidal Flat Group	No
9111200	Stuckenia (pectinata) – Potamogeton spp. Alliance	No
9111201	Stuckenia pectinata Association	No
9111300	Ruppia (cirrhosa, maritima) Herbaceous Alliance	No
9200000	North American Freshwater Aquatic Vegetation Division	No
9210000	Western North American Freshwater Aquatic Vegetation Macrogroup	No
9211000	Naturalized Temperate Pacific Freshwater Vegetation Group	No
9211100	Ludwigia (hexapetala, peploides) Provisional Herbaceous Semi-Natural Alliance	No
9310000	Herbaceous Agricultural Vegetation Subclass	No
9311000	Row & Close Grain Crop Formation	No
9312000	Fallow Field and Weed Vegetation Formation	No
9312100	Cropland Fallow Field Division	No
9312110	Fallow Field Macrogroup	No
9410000	Herbaceous & Woody Developed Vegetation Subclass	No
9411000	Other Developed Vegetation Formation	No
9411100	Other Developed Vegetation Division	No
9411111	Temperate Tree Developed Vegetation Group	No

## **Appendix F**

Acreage and acreage change of Salt Marsh Harvest Mouse habitat in Suisun Marsh within the tidal, leveed, and whole region, within the four management regions and marsh-wide in 1999, 2015, 2018, and 2021.

	Tidal												
Potential SMHM Habitat		A	cres			Change in Acres		Percent Change					
	1999	2015	2018	2021	1999-2021	2015-2018	2018-2021	1999-2021	2015-2018	2018-2021			
Management Region 0	N/A	N/A	79.08	169.65	N/A	N/A	90.57	N/A	N/A	114.53%			
Management Region 1	1529.3	2329.6	2683.9	2,682.17	1,152.87	354.3	-1.73	75.39%	15.21%	-0.06%			
Management Region 2	1360.8	2088.6	2137.1	2,160.90	800.10	48.5	23.8	58.80%	2.32%	1.11%			
Management Region 3	448.9	597.3	652	757.2	308.30	54.7	105.2	68.68%	9.16%	16.13%			
Management Region 4	2316.5	2643.9	3258.3	3,236.60	920.10	614.4	-21.7	39.72%	23.24%	-0.67%			
Marsh-wide	5655.5	7659.4	8810.3	9,006.52	3,351.02	1150.9	196.22	59.25%	15.03%	2.23%			

	Leveed											
Potential SMHM Habitat		Ac	res			Change in Acres		Percent Change				
	1999	2015	2018	2021	1999-2021	2015-2018	2018-2021	1999-2021	2015-2018	2018-2021		
Management Region 0	N/A	N/A	2.99	3.7	N/A	N/A	0.71	N/A	N/A	23.75%		
Management Region 1	11758.5	8545	10033.7	9,388.90	-2,369.60	1488.7	-644.8	-20.15%	17.42%	-6.43%		
Management Region 2	5558.4	5321.9	5975.4	5,474.20	-84.20	653.5	-501.2	-1.51%	12.28%	-8.39%		
Management Region 3	3114.1	2375.6	2654.9	2,456.40	-657.70	279.3	-198.5	-21.12%	11.76%	-7.48%		
Management Region 4	21018.8	19780.7	21628.7	20,307.30	-711.50	1848	-1321.4	-3.39%	9.34%	-6.11%		
Marsh-wide	41449.8	36023.1	40295.7	37,655.50	-3,794.30	4272.6	-2640.2	-9.15%	11.86%	-6.55%		

	Total											
Potential SMHM Habitat		Ac	res			Change in Acres		Percent Change				
	1999	2015	2018	2021	1999-2021	2015-2018	2018-2021	1999-2021	2015-2018	2018-2021		
Management Region 0	N/A	N/A	82.07	173.4	N/A	N/A	91.33	N/A	N/A	111.28%		
Management Region 1	13287.8	10874.6	12707.6	12,071.10	-1,216.70	1833	-636.5	-9.16%	16.86%	-5.01%		
Management Region 2	6919.3	7410.5	8112.5	7,635.10	715.80	702	-477.4	10.34%	9.47%	-5.88%		
Management Region 3	3562.9	2972.9	3306.8	3,213.60	-349.30	333.9	-93.2	-9.80%	11.23%	-2.82%		
Management Region 4	23335.4	22424.5	24887	23,543.90	208.50	2462.5	-1343.1	0.89%	10.98%	-5.40%		
Marsh-wide	47105.3	43682.5	49106	46,662	-443.30	5423.5	-2444	-0.94%	12.42%	-4.98%		

# **Appendix G**

Acreage and acreage change of the non-native species of concern in Suisun Marsh within the tidal, leveed, and whole region, within the four management regions and marsh-wide in 1999, 2015, 2018, and 2021.

### **Management Region 0**

	Tidal											
Species		Acre	es			Change in Acres		Percent Change				
	1999	2015	2018	2021	1999-2018	2015-2018	2018-2021	1999-2018	2015-2018	2018-2021		
Management Region 0												
Arundo donax Association	N/A	N/A	0.3	0.31	N/A	N/A	0.01	N/A	N/A	3.33%		
Carpobrotus edulis Association	N/A	N/A	0	0.04	N/A	N/A	0.04	N/A	N/A	N/A		
Cortaderia selloana Association	N/A	N/A	0.02	0.01	N/A	N/A	-0.01	N/A	N/A	-62.87%		
Eucalyptus spp.	N/A	N/A	0.21	0.42	N/A	N/A	0.22	N/A	N/A	105.36%		
Lepidium latifolium*	N/A	N/A	0.08	0.01	N/A	N/A	-0.07	N/A	N/A	-87.50%		
Phragmites australis	N/A	N/A	9.01	13.61	N/A	N/A	4.60	N/A	N/A	51.00%		
Salsola soda Provisional Alliance	N/A	N/A	0	0	N/A	N/A	0	N/A	N/A	N/A		

	Leveed											
Species	Acres					Change in Acres		Percent Change				
	1999	2015	2018	2021	1999-2018	2015-2018	2018-2021	1999-2018	2015-2018	2018-2021		
Management Region 0												
Arundo donax Association	N/A	N/A	0.05	0.06	N/A	N/A	0.01	N/A	N/A	20.55%		
Carpobrotus edulis Association	N/A	N/A	0	0	N/A	N/A	0	N/A	N/A	N/A		
Cortaderia selloana Association	N/A	N/A	0	0	N/A	N/A	0	N/A	N/A	N/A		
Eucalyptus spp.	N/A	N/A	3.21	3.53	N/A	N/A	0.32	N/A	N/A	9.89%		
Lepidium latifolium*	N/A	N/A	0.01	0.05	N/A	N/A	0.04	N/A	N/A	363.68%		
Phragmites australis	N/A	N/A	0.34	0.53	N/A	N/A	0.19	N/A	N/A	55.30%		
Salsola soda Provisional Alliance	0	29.9	0	0	N/A	N/A	0	N/A	N/A	N/A		

		Total											
Species		Acres				Change in Acres		Percent Change					
	1999	2015	2018	2021	1999-2018	2015-2018	2018-2021	1999-2018	2015-2018	2018-2021			
Management Region 0													
Arundo donax Association	N/A	N/A	0.35	0.37	N/A	N/A	0.02	N/A	N/A	5.93%			
Carpobrotus edulis Association	N/A	N/A	0	0.04	N/A	N/A	0.04	N/A	N/A	N/A			
Cortaderia selloana Association	N/A	N/A	0.02	0.01	N/A	N/A	-0.01	N/A	N/A	-50.00%			
Eucalyptus spp.	N/A	N/A	3.42	3.95	N/A	N/A	0.53	N/A	N/A	15.62%			
Lepidium latifolium*	N/A	N/A	0.09	0.06	N/A	N/A	-0.03	N/A	N/A	-30.15%			
Phragmites australis	N/A	N/A	9.35	14.14	N/A	N/A	4.79	N/A	N/A	51.16%			
Salsola soda Provisional Alliance	0	29.9	0	0	N/A	N/A	0	N/A	N/A	N./A			

						Tidal				
Species		А	cres			Change in Acres			Percent Change	
	1999	2015	2018	2021	1999-2018	2015-2018	2018-2021	1999-2018	2015-2018	2018-2021
				M	anagement Regi	on 1				
Arundo donax Association	0	2.2	1	2.34	2.34	-1.2	1.34	N/A	-54.55%	57.26%
Carpobrotus edulis Association	0	1.9	0	0	0.00	-1.9	0	N/A	-100.00%	N/A
Cortaderia selloana Association	0	0.3	1	0.48	0.48	0.7	-0.52	N/A	233.33%	-106.94%
Eucalyptus spp.	0	0.9	0.3	0.79	0.79	-0.6	0.49	N/A	-66.67%	61.84%
Lepidium latifolium*	31.6	7	14.35	7.32	-24.28	7.35	-7.03	-76.82%	105.00%	-95.93%
Phragmites australis	102.8	454.6	587.2	589.55	486.75	132.6	2.35	473.50%	29.17%	0.40%
Salsola soda Provisional Alliance	0	0	0	0	0.00	0	0	N/A	N/A	N/A

		-	-	-		Leveed	-			
Species		А	cres			Change in Acres			Percent Change	
	1999	2015	2018	2021	1999-2018	2015-2018	2018-2021	1999-2018	2015-2018	2018-2021
				M	anagement Regi	on 1				
Arundo donax Association	0.7	0	1.8	2.09	1.39	1.8	0.29	198.57%	N/A	16.11%
Carpobrotus edulis Association	0	0	2.5	2.16	2.16	2.5	-0.34	N/A	N/A	-13.46%
Cortaderia selloana Association	7.6	3.6	5.2	3.84	-3.76	1.6	-1.36	-49.44%	44.44%	-26.11%
Eucalyptus spp.	52.6	91	102.6	101.31	48.71	11.6	-1.29	92.61%	12.75%	-1.26%
Lepidium latifolium*	159	20.2	34.6	35.81	-123.19	14.4	1.21	-77.48%	71.29%	3.51%
Phragmites australis	82.4	162.4	307.8	389.53	307.13	145.4	81.73	372.73%	89.53%	26.55%
Salsola soda Provisional Alliance	0	29.9	13.9	26.32	26.32	-16	12.42	N/A	-53.51%	89.32%

		-	-	-	-	Total				
Species		A	cres			Change in Acres			Percent Change	
	1999	2015	2018	2021	1999-2018	2015-2018	2018-2021	1999-2018	2015-2018	2018-2021
				М	anagement Regi	on 1				
Arundo donax Association	0.7	2.2	2.8	4.43	3.73	0.6	1.63	532.86%	27.27%	58.21%
Carpobrotus edulis Association	0	1.9	2.5	2.16	2.16	0.6	-0.34	N/A	31.58%	-13.46%
Cortaderia selloana Association	7.6	3.9	6.2	4.33	-3.27	2.3	-1.87	-43.08%	58.97%	-30.23%
Eucalyptus spp.	52.6	91.8	103	102.10	49.50	11.2	-0.90	94.10%	12.20%	-0.88%
Lepidium latifolium*	190.6	27.2	49	43.14	-147.46	21.8	-5.86	-77.37%	80.15%	-11.96%
Phragmites australis	185.2	617.1	895	979.09	793.89	277.9	84.09	428.67%	45.03%	9.40%
Salsola soda Provisional Alliance	0	29.9	13.9	26.32	26.32	-16	12.42	N/A	-53.51%	89.32%

						Tidal				
Species		Ad	res			Change in Acres			Percent Change	
	1999	2015	2018	2021	1999-2018	2015-2018	2018-2021	1999-2018	2015-2018	2018-2021
				Ма	nagement Regio	on 2				
Arundo donax Association	0.2	0	0	0	-0.2	0	0	-100.00%	N/A	N/A
Carpobrotus edulis Association	0	0	0	0	0	0	0	N/A	N/A	N/A
Cortaderia selloana Association	0.8	0	0.02	0.03	-0.77	0.02	0.01	-96.25%	N/A	50.00%
Eucalyptus spp.	3.2	2.2	2	6.16	2.96	-0.2	4.16	92.50%	-9.09%	208.00%
Lepidium latifolium*	52.9	9.5	14.9	11.99	-40.91	5.4	-2.91	-77.33%	-9.09%	-19.53%
Phragmites australis	17.2	125.8	183.2	235.03	217.83	57.4	51.83	1266.45%	44.12%	28.29%
Salsola soda Provisional Alliance	0	0	0	0	0	0	0	N/A	N/A	N/A

		-				Leveed				
Species		A	cres			Change in Acres			Percent Change	
	1999	2015	2018	2021	1999-2018	2015-2018	2018-2021	1999-2018	2015-2018	2018-2021
				Ma	nagement Regio	on 2				
Arundo donax Association	0	0	0.5	0.38	0.38	0.5	-0.12	N/A	N/A	-23.78%
Carpobrotus edulis Association	0	0.4	1.4	1.24	1.24	1	-0.16	N/A	250%	-11.53%
Cortaderia selloana Association	0	0	0	0	0.00	0	0.00	N/A	N/A	N/A
Eucalyptus spp.	29.7	27	26.8	21.14	-8.56	-0.2	-5.66	-28.82%	-0.74%	-21.11%
Lepidium latifolium*	120.3	4.6	30.1	31.30	-89.00	25.5	1.20	-73.99%	554.35%	3.97%
Phragmites australis	53.6	226.1	311.9	316.44	262.84	85.8	4.54	490.38%	37.95%	1.46%
Salsola soda Provisional Alliance	0	8.2	0	0	0.00	-8.2	0.00	N/A	-100%	N/A

		-		-	•	Total	•	-		-
Species		A	cres			Change in Acres			Percent Change	
	1999	2015	2018	2021	1999-2018	2015-2018	2018-2021	1999-2018	2015-2018	2018-2021
				Ma	nagement Regio	on 2				
Arundo donax Association	0.2	0	0.5	0.38	0.18	0.5	-0.12	91%	N/A	-23.78%
Carpobrotus edulis Association	0	0.4	1.4	1.24	1.24	1	-0.16	N/A	250%	-11.53%
Cortaderia selloana Association	8.0	0	0.02	0.03	-0.77	0.02	0.01	-96%	N/A	50.00%
Eucalyptus spp.	32.8	29.2	28.9	27.30	-5.50	-0.3	-1.60	-17%	-0.34%	-5.53%
Lepidium latifolium*	173.3	14.1	45	43.29	-130.01	30.9	-1.71	-75%	205.40%	-3.81%
Phragmites australis	70.8	351.9	495.1	551.47	480.67	143.2	56.37	679%	39.90%	11.39%
Salsola soda Provisional Alliance	0	8.2	0	0.00	0.00	-8.2	0.00	N/A	-100%	N/A

						Tidal				
Species		A	Acres			Change in Acres			Percent Change	
	1999	2015	2018	2021	1999-2018	2015-2018	2018-2021	1999-2018	2015-2018	2018-2021
				Ma	nagement Regio	on 3				
Arundo donax Association	0.6	0	0	0	-0.6	0	0	-100%	N/A	N/A
Carpobrotus edulis Association	0	0	0	0	0	0	0	N/A	N/A	N/A
Cortaderia selloana Association	0	0	0	0	0	0	0	N/A	N/A	N/A
Eucalyptus spp.	0	0.2	0.36	0.41	0.41	0.16	0.05	N/A	80.00%	13.89%
Lepidium latifolium*	0	0	0	0.03	0.03	0	0.03	N/A	N/A	N/A
Phragmites australis	1.2	31.6	100.6	131.35	130.15	69	30.75	10845.83%	218.35%	30.57%
Salsola soda Provisional Alliance	0	0	0	0	0	0	0	N/A	N/A	N/A

						Leveed				
Species		A	Acres			Change in Acres			Percent Change	
	1999	2015	2018	2021	1999-2018	2015-2018	2018-2021	1999-2018	2015-2018	2018-2021
				Ma	nagement Regio	n 3				
Arundo donax Association	0	0	0	0	0	0	0	N/A	N/A	N/A
Carpobrotus edulis Association	0	0	0	0	0	0	0	N/A	N/A	N/A
Cortaderia selloana Association	0	0	0	0	0	0	0	N/A	N/A	N/A
Eucalyptus spp.	1.6	7.1	7.2	7.11	5.51	0.1	-0.09	344.38%	1.41%	-1.25%
Lepidium latifolium*	0	0	5.8	5.9	5.9	5.8	0.1	N/A	N/A	1.72%
Phragmites australis	25.1	137	135.5	94.05	68.95	-1.5	-41.45	274.70%	50.33%	-30.59%
Salsola soda Provisional Alliance	0	0	0	0	0	0	0	N/A	N/A	N/A

		-		-	-	Total			-	-
Species		A	Acres			Change in Acres			Percent Change	
	1999	2015	2018	2021	1999-2018	2015-2018	2018-2021	1999-2018	2015-2018	2018-2021
				Ma	nagement Regio	n 3				
Arundo donax Association	0.6	0	0	0	-0.6	0	0	-100%	N/A	N/A
Carpobrotus edulis Association	0	0	0	0	0	0	0	N/A	N/A	N/A
Cortaderia selloana Association	0	0	0	0	0	0	0	N/A	N/A	N/A
Eucalyptus spp.	1.6	7.3	7.5	7.52	5.92	0.2	0.02	370.00%	2.74%	0.27%
Lepidium latifolium*	0	0	5.8	5.93	5.93	5.8	0.13	N/A	N/A	2.24%
Phragmites australis	26.3	168.5	236.1	225.4	199.1	67.6	-10.7	757.03%	40.12%	-4.53%
Salsola soda Provisional Alliance	0	0	0	0	0	0	0	N/A	N/A	N/A

						Tidal				
Species		А	cres			Change in Acres			Percent Change	
	1999	2015	2018	2021	1999-2018	2015-2018	2018-2021	1999-2018	2015-2018	2018-2021
				Manage	ement Region 4					
Arundo donax Association	1.1	0.1	2.2	1.66	1.1	2.1	-0.54	100.00%	2200%	-24.55%
Carpobrotus edulis Association	1.6	0.1	0	0.23	-1.6	-0.1	0.23	-100.00%	-100.00%	N/A
Cortaderia selloana Association	1.2	2.2	2.8	0.09	1.6	0.6	-2.71	133.33%	27.27%	-96.79%
Eucalyptus spp.	9.5	4.5	4.2	6.11	-5.3	-0.3	1.91	-55.79%	-6.67%	45.48%
Lepidium latifolium*	18.7	0	3.3	3.05	-15.4	3.3	-0.25	-82.35%	N/A	-7.58%
Phragmites australis	240.4	570.8	984.8	941.23	744.4	414	-43.57	309.65%	72.53%	-4.42%
Salsola soda Provisional Alliance	0	0	0	0	0	0	0	N/A	N/A	N/A

		-	-	•		Leveed						
Species		А	cres			Change in Acres			Percent Change			
	1999	2015	2018	2021	1999-2018	2015-2018	2018-2021	1999-2018	2015-2018	2018-2021		
				Manage	ement Region 4							
Arundo donax Association	2.1	3.7	4.3	2.49	0.39	0.6	-1.81	18.57%	16.22%	-42.09%		
Carpobrotus edulis Association	5.5	30.7	36.2	36.56	31.06	5.5	0.36	564.73%	17.92%	0.99%		
Cortaderia selloana Association	0.2	0.2	0.7	0	-0.2	0.5	-0.7	-100.00%	250.00%	-100.00%		
Eucalyptus spp.	111.6	156	173	173.17	61.57	17	0.17	55.17%	10.90%	0.10%		
Lepidium latifolium*	263.8	66.7	102.5	149.6	-114.2	35.8	47.1	-43.29%	53.67%	45.95%		
Phragmites australis	170.4	1238.6	1675.4	1,729.66	1559.26	436.8	54.26	915.06%	35.27%	3.24%		
Salsola soda Provisional Alliance	0	28.9	25.2	42.05	42.05	-3.7	16.85	N/A	-12.80%	66.87%		

		-	-	-		Total		-		
Species		А	cres			Change in Acres			Percent Change	
	1999	2015	2018	2021	1999-2018	2015-2018	2018-2021	1999-2018	2015-2018	2018-2021
				Manage	ement Region 4					
Arundo donax Association	3.3	3.8	6.4	4.15	0.85	2.6	-2.25	25.76%	68.42%	-35.16%
Carpobrotus edulis Association	7	30.8	36.2	36.79	29.79	5.4	0.59	425.57%	17.53%	1.63%
Cortaderia selloana Association	1.4	2.4	3.5	0.09	-1.31	1.1	-3.41	-93.57%	45.83%	-97.43%
Eucalyptus spp.	121.1	160.5	177.2	179.28	58.18	16.7	2.08	48.04%	10.40%	1.17%
Lepidium latifolium*	282.5	66.7	105.8	152.65	-129.85	39.1	46.85	-45.96%	58.62%	44.28%
Phragmites australis	410.8	1809.4	2660.2	2670.89	2260.09	850.8	10.69	550.17%	47.02%	0.40%
Salsola soda Provisional Alliance	0	28.9	25.2	42.05	42.05	-3.7	16.85	N/A	-12.80%	66.87%

### Marsh-wide

	Tidal											
Species	Acres					Change in Acres	3	Percent Change				
	1999	2015	2018	2021	1999-2018	2015-2018	2018-2021	1999-2018	2015-2018	2018-2021		
Marsh-wide												
Arundo donax Association	1.9	2.3	3.5	4.32	2.42	1.2	0.82	127%	52.17%	23.43%		
Carpobrotus edulis Association	1.6	2	0	0.27	-1.33	-2	0.27	-83%	-100.00%	N/A		
Cortaderia selloana Association	2	2.5	3.85	0.61	-1.39	1.35	-3.24	-70%	54.00%	-84.16%		
Eucalyptus spp.	12.7	7.7	7.1	13.89	1.19	-0.6	6.79	9%	-7.79%	95.63%		
Lepidium latifolium*	103.3	16.5	32.6	22.4	-80.9	16.1	-10.2	-78%	97.58%	-31.29%		
Phragmites australis	361.6	1182.8	1864.7	1910.77	1549.17	681.9	46.07	428%	57.65%	2.47%		
Salsola soda Provisional Alliance	0	0	0	0	0	0	0	N/A	N/A	N/A		

	Leveed										
Species		Acr	es			Change in Acres	;	Percent Change			
	1999	2015	2018	2021	1999-2018	2015-2018	2018-2021	1999-2018	2015-2018	2018-2021	
Marsh-wide											
Arundo donax Association	2.8	3.7	6.6	5.03	2.23	2.9	-1.57	79.64%	78.38%	-23.79%	
Carpobrotus edulis Association	5.5	31	40.2	39.96	34.46	9.2	-0.24	626.55%	29.68%	-0.60%	
Cortaderia selloana Association	7.8	3.8	5.85	3.84	-3.96	2.05	-2.01	-50.77%	53.95%	-34.36%	
Eucalyptus spp.	195.4	281.1	312.9	306.27	110.87	31.8	-6.63	56.74%	11.31%	-2.12%	
Lepidium latifolium*	543.1	91.5	173.1	222.66	-320.44	81.6	49.56	-59.00%	89.18%	28.63%	
Phragmites australis	331.6	1764.2	2431.1	2530.22	2198.62	666.9	99.12	663.03%	37.80%	4.08%	
Salsola soda Provisional Alliance	0	67	39.1	68.36	68.36	-27.9	29.26	N/A	-41.64%	74.83%	

	Total											
Species		Acres				Change in Acres	3	Percent Change				
	1999	2015	2018	2021	1999-2018	2015-2018	2018-2021	1999-2018	2015-2018	2018-2021		
Marsh-wide												
Arundo donax Association	4.7	6.1	10.1	9.35	4.65	4	-0.75	114.89%	65.57%	-7.43%		
Carpobrotus edulis Association	7	33.1	40.2	40.23	33.23	7.1	0.03	474.29%	21.45%	0.07%		
Cortaderia selloana Association	9.8	6.3	9.7	4.45	-5.35	3.4	-5.25	-1.02%	53.97%	-54.12%		
Eucalyptus spp.	208.1	288.8	320	320.16	112.06	31.2	0.16	53.77%	10.80%	0.05%		
Lepidium latifolium*	646.4	108	205.7	245.06	-401.34	97.7	39.36	-68.18%	90.46%	19.13%		
Phragmites australis	693.1	2947	4295.8	4440.99	3747.89	1348.8	145.19	519.80%	45.77%	3.38%		
Salsola soda Provisional Alliance	0	67	39.1	68.36	68.36	-27.9	29.26	N/A	-41.64%	74.83%		

# **Appendix H**

### **Reconnaissance Field Form and Protocol**

RECON FIELD FORM - SUISUN MARSH (May 27, 2015)

Recor	rder:	Other Su	urveyors:			Date	e:	Return?	
Way	point ID:	Locatio	on Name:						
				Project Bearing (°):					
UID:		If Yes c	- or Digitized	d, enter: Base Way	point ID:	·			
		Base UTN	/Is / <b>Projected</b>	UTMs (circle one)					
		UTME_		UTMN			_ PDOP: +/-		
	d Size (acres): 5 0.25-0.5 0.5-1 2 2-5 >5	Camera:	: Pho	otos:					
Field	Alliance/Association name:								
Comm	ments:								
% Cove	er: Tree Shrub F	Herb	Total Veg	Veg Ht (m): <0.5 0.5-1	l 1-2 2-5	5-10 >10 <b>D</b>	isturb: N/A l	 _ow Med Hig	h
Strata	Species	% cover	Strata	Species	% cover	Strata	Species		% cover
		1		1	++		ļ		
	†	+ +	_						
Recor	rder:	Other Su	urveyors:			Date	2:	Return?	
	rder: /point ID:	_	urveyors: on Name:			Date	e:	Return?	
		GPS Na If Yes, o	on Name:  ame enter: E  or Digitized	Project Bearing (°):  d, enter: Base Way UTMs (circle one)	Distance	es / No / E e (m):	Base / Digi	tized	

## 2021 Vegetation Map Update for Suisun Marsh

1-2	2-5	>5								
Field	Alliance/Ass	ociation	name:							
Com	nents:									
% Cove	er: Tree	_ Shrub	Herb % cover	Total Veg	Veg Ht (m) Species	): <0.5 0.5-1	1-2 2-5 <b>% cover</b>		isturb: N/A L Species	gh % cover
	Species	3		Strata				Strata		

# CALIFORNIA DEPARTMENT OF FISH AND WILDLIFE PROTOCOL FOR RECONNAISSANCE FIELD FORM

#### Definitions of fields in the form

#### I. LOCATIONAL/ENVIRONMENTAL DESCRIPTION

**Recorder:** The full name of the recorder should be provided for the first field form for the day. On successive forms, initials can be recorded.

**Other Surveyors:** The full name of each person assisting should be provided for the first field form for the day. On successive forms, initials of each person assisting can be recorded.

Date: Date of the sampling.

**Return?:** Check this box if team members should return to this spot at a later date to take a recon or RA/relevé. This can be used if the phenology is not conducive to identification of the major species, or if there is not enough time to take the survey.

**Waypoint ID:** The waypoint number assigned by a Global Positioning System (GPS) unit when marking and storing a waypoint for the sample location.

**UID:** The ID number of a reference point or polygon that this reconnaissance describes.

**Location Name:** The name of the property, park, or location within large holdings (like USFS or BLM properties).

**GPS name:** The name/number assigned to the GPS unit.

**Projected? Yes / No / Base / Digitized:** Circle the appropriate option:

**Yes** - The point is a projected, or offset point. The surveyor used a bearing and distance to project the point to match what they are describing with the survey.

**No** - The surveyors are in the vegetation they are describing and the point is where the observer was standing for photographs. This location can also be used as a base location for an offset survey.

**Base** - Base point only. This is where a surveyor was standing when taking an offset survey to describe vegetation not at that point. No plant data or vegetation descriptions are associated with this location. However, cardinal photos taken at this point will be stored in a directory of this name.

**Digitized** – An offset point was created on the GPS unit without taking bearing and distance readings. This option should only be used when the imagery on the GPS unit is unique and unmistakable.

**Bearing (°):** The compass bearing from the Base point to the Projected point.

**Distance (m):** The distance in meters from the Base point to the Projected point, determined by use of a range finder.

**Inclination (°):** The vertical offset from the Base point to the Projected point.

**Base Waypoint ID:** For a projected or digitized point, this is the location where the surveyor was standing when the information was collected. Cardinal photographs will be taken at this point and will

be stored on the computer under this ID. Photographs of the stand vegetation will be taken from this point and will be stored on the computer under the Projected point's ID.

**Base / Projected UTMs:** If the point is projected or digitized, circle whether the coordinates of the base point or the offset point have been recorded. These will generally be for the offset point.

**PDOP:** The accuracy of the GPS location. Record the error reading from the GPS unit.

GPS coordinates: Record easting (UTME) and northing (UTMN) from a GPS unit.

**Stand Size:** Estimate the size of the entire stand in which the sample is taken and circle the appropriate range. As a measure, one acre is similar in size to a football field.

**Camera/Photos:** Write the name camera, JPG numbers, and direction of the photos. Take four photos in the main cardinal directions (N, E, S, W) clockwise from the north, from the GPS location. This symbol can be used to indicate the cardinal photos: \(\text{N}\). If additional photos are taken in other directions, please note the JPG numbers and a description of each photo.

#### II. HABITAT AND VEGETATION DESCRIPTION

**Field Alliance/Association name:** Name of alliance or association following the most recent Suisun Marsh classification, using scientific nomenclature, *e.g.*, *Quercus agrifolia*. An alliance is based on the dominant or diagnostic species of the stand and usually reflects the uppermost and/or dominant height stratum. A dominant species covers the greatest area. A diagnostic species is consistently found in some vegetation types but not others.

Please note: The field-assessed alliance name may not exist in the present classification, in which case you can provide a new alliance name in this field.

**Comments**: Briefly describe the stand age/seral stage, disturbance history, nature and extent of land use, and other site environmental and vegetation factors that will aid in the mapping effort.

#### % Cover:

**Tree:** The total cover of all the trees taking into consideration the porosity, or the holes, in the vegetation. This is an estimate of the absolute tree cover, disregarding the overlap1 of individual trees.

**Shrub:** The total cover of all the shrubs taking into consideration the porosity, or the holes, in the vegetation. This is an estimate of the absolute shrub cover, disregarding the overlap of individual shrubs.

**Herb:** The total cover of all the herbs taking into consideration the porosity, or the holes, in the vegetation. This is an estimate of the absolute herbaceous cover, disregarding the overlap1 of individual herbs.

**Total Veg:** The total cover of all vascular vegetation taking into consideration the porosity, or the holes, in the vegetation. This is an estimate of the absolute vegetation cover, disregarding the overlap1 of the various tree, shrub, and/or herbaceous layers and species.

**Veg Ht (m):** Modal height for all vegetation. Estimate the mean height and circle the appropriate height range.

**Disturb.:** Estimate the amount of disturbance in the stand from human activity, such as roads, trails, disking, tilling, clearing, etc.

**N/A** = not applicable for this polygon type

**Low =** 0-33% of polygon affected by disturbance

**Med =** 34-66% of polygon affected by disturbance **High =** >67% of polygon affected by disturbance

### **Species List and Coverage**

List the species that are dominant or that are characteristically consistent throughout the stand. This list is used if there is some uncertainty in the field-assessed alliance name, so the most common species should be listed. In the interests of time and efficiency, this species list should not be exhaustive.

#### Strata:

**T = Tree.** A woody perennial plant that has a single trunk.

A = SApling. 1" - <6" dbh and young in age, OR small trees that are <1" dbh, are clearly of appreciable age and are kept short by repeated browsing, burning, or other disturbance. Includes trees that are re-sprouting from roots or stumps following fire, logging, or other disturbance. These re-sprouts may exhibit a shrubby form, with multiple small trunks, but are species that are generally considered trees. If a majority of the trunks are >6" dbh, then the resprouts would be recorded under the "Tree" stratum.

E = SEedling. A tree species clearly of a very young age that is < 1" dbh or has not reached breast height. This applies only to trees propagating from seed; re-sprouts are not recorded here even if they meet the size requirements.

**S = Shrub.** A perennial, woody plant, that is multi-branched and doesn't die back to the ground every year.

**H = Herb.** An annual or perennial that dies down to ground level every year.

**N = Non-vascular**. Includes moss, lichen, liverworts, hornworts, cryptogammic crust, and algae.

When one or more tree species are regenerating, the Tree, Seedling, and/or Sapling strata may be noted on the same line, e.g.:

Strat	3	Species	%Cover	С
T/A/I		Quercus douglasii	40/<1/<1	C

**Species:** Use Jepson Manual nomenclature. When uncertain of an identification (which you intend to confirm later) use parentheses to indicate what part of the determination needs to be confirmed. For example, you could write out *Brassica* (*nigra*) if you are sure it is a *Brassica* but you need further clarification on the specific epithet.

**% cover:** provide the % absolute aerial cover for each species listed. All species percent covers may total over 100% because of overlap.

**Collections:** If a species collection is made, it should be indicated in the blank column next to "% cover" with a "C" (for collected). If the species is later keyed out, cross out the species name or description and write the keyed species name in pen on the datasheet. Do not erase what was written in the field, because this information can be used if specimens get mixed up later. If the specimen is then thrown out, add a "T" to the "C" in that column (CT = thrown out after confirmation) or cross out the "C". If the specimen is kept but is still not confidently identified, add a "U" to the "C" (CU = collected and unconfirmed). In this case, the unconfirmed species epithet should be put in parentheses [e.g. Hordeum (murinum)]. If the specimen is kept and is confidently identified, add a "C" to the existing "C" (CC =

collected and confirmed). If the specimen is later deposited in an herbarium, add a "D" to the existing "C" (CD = collected and deposited) and note the receiving herbarium.