

Chula Vista Central City
Preserve Area Specific
Management Directives
(ASMDs) for Preserve
Management Area 2 (PMA 2),
City of Chula Vista

Prepared for

Prepared by

1927 Fifth Avenue

City of Chula Vista
Planning & Building Department
276 Fourth Avenue
Chula Vista, CA 91910

 276 Fourth Avenue
 San Diego, CA 92101-2358

 Chula Vista, CA 91910
 P 619.308.9333 F 619.308.9334

 Contact: Marisa Lundstedt
 RECON Number 3693E

RECON Environmental, Inc.

April 26, 2004

TABLE OF CONTENTS

1.0	Introduction	1
	1.1 Purpose of the Area Specific Management Directives Plan	1
	1.2 Multiple Species Conservation Program	1
	1.3 Goals of the Area Specific Management Directives Plan	2
	1.4 Description of the Central City Preserve Management Area	3
	1.5 PMA Ownership and Requirements	8
2.0	Description of PMA 2	8
	2.1 Vicinity Map and Location Description of the PMA	8
	2.2 History of Land Use within PMA 2	8
	2.3 Physical Setting of the PMA	8
	2.4 Current Land Use	9
3.0	Baseline Biological Information	9
	3.1 Sensitive Species	9
	3.2 Botanical Resources	14
	3.3 Zoological Resources	17
4.0	Central City PMA Management	18
	4.1 Current Management in the Central City PMA	19
	4.2 City Planning Component Framework Management Plan	19
5.0	PMA 2 Management Directives	20
	5.1 Priority 1 Management Directives	20
	5.2 Priority 2 Management Directives	21
6.0	Subunit-Specific Directives	23
	6.1 Subunit Priority	23
	6.2 Subunit-Specific Management Directives	24



TABLE OF CONTENTS (cont.)

7.0	Species-Specific Directives	37
	7.1 Management Issues and Monitoring of MSCP-Covered Species	37
	7.2 Management and Monitoring of Other Sensitive Biological Resources	54
8.0	Brush Management	5
	8.1 Introduction	55
	8.2 PMA 2 Brush Management Analysis	56
	8.3 Guidelines for Sensitive Species Avoidance	57
	8.4 Guidelines for Maintenance in Brush Management Areas	58
9.0	Trails and Access	59
	9.1 Existing Trails	60
	9.2 Trail Monitoring	60
	9.3 Trail Maintenance, Rerouting, and Decommissioning	60
10.0	Compatible Uses	62
	10.1 Public Access and Recreation	62
	10.2 Preserve Management, Scientific, and Biological Activities	63
	10.3 Emergency, Safety, and Police Services	63
11.0	Administration and Management Structure	64
	11.1 Adaptive Management	64
	11.2 Habitat Manager	65
	11.3 Maintenance, Usage, and Development Guidelines	6

TABLE OF CONTENTS (cont.)

12.0	Annual Costs for Management Directives Implementation	66
	12.1 Annual Cost Estimate for Management Directives	66
	12.2 Funding Mechanism and Recommendations	67
13.0	References Cited	71
TAI	BLES	
1: 2: 3: 4: 5: 6: 7: 8: 9: 10: 11: 12: 13:	Vegetation Communities and Land Cover Types on PMA 2 Priority 2 Management Directives Subunits Ranked by Priority Vegetation Communities and Land Cover Types, Subunit 2-1a Vegetation Communities and Land Cover Types, Subunit 2-1b Vegetation Communities and Land Cover Types, Subunit 2-1c Vegetation Communities and Land Cover Types, Subunit 2-2aN Vegetation Communities and Land Cover Types, Subunit 2-2aS Vegetation Communities and Land Cover Types, Subunit 2-2b Vegetation Communities and Land Cover Types, Subunit 2-2c Vegetation Communities and Land Cover Types, Subunit 2-2dE Vegetation Communities and Land Cover Types, Subunit 2-2dW Species-Specific Directives Preserve Management Funding for Central City PMA 2	15 22 24 25 27 29 30 32 33 34 36 37 38 68
FIG	URES	
1: 2: 3: 4: 5:	Regional Location of the Central City Preserve Central City Preserve on USGS Map Aerial Photograph of the Central City Preserve Preserve Management Area 2 (PMA 2) Preserve Management Area 2 Trails (PMA 2)	4 5 6 7 61

ATTACHMENTS

- A: Literature Reviewed
- B: Covered Plant Species PhotographsC: Management Directive Descriptions
- D: PMA 2 Ranking Worksheet

1.0 INTRODUCTION

1.1 Purpose of the Area Specific Management Directives Plan

Using the baseline biological information obtained through the California Natural Community Conservation Plan (NCCP) grant-funded special study, this Area-Specific Management Directives (ASMD) plan has been prepared to provide guidelines for the protection, maintenance, and management of preserved natural open space on Preserve Management Area 2 (PMA 2) of the City of Chula Vista's Central City Preserve (Preserve). The Central City Preserve was created in response to the City of Chula Vista Multiple Species Conservation Program (MSCP) Subarea Plan as a means to protect sensitive biological resources within the jurisdiction. The natural open space of PMA 2 supports sensitive and depleted plant communities and species unique to the region. MSCP covered flora and fauna species and sensitive habitats are the primary resources identified for protection in this PMA. The PMA also acts to protect the quality of life for residents of Chula Vista.

1.2 Multiple Species Conservation Program

The MSCP is a comprehensive, long-term habitat conservation plan that addresses the needs of multiple species and the preservation of natural vegetation communities of San Diego County. The City of San Diego along with the County of San Diego and other adjacent jurisdictions developed a subregional plan under the California Natural Community Conservation Planning Act of 1991 that encompasses 582,243 acres across a total of 12 jurisdictions (City of San Diego 1998). The MSCP provides a framework for preserving and protecting natural resources and federal and state endangered, threatened, or sensitive species. It addresses the potential impacts of urban growth, loss of natural habitat and species endangerment, and creates a plan to mitigate for the potential loss of covered species and their habitats due to direct, indirect, and cumulative impacts of future development of both public and private lands within the MSCP area. This MSCP Subregional Plan is implemented through local Subarea Plans prepared by the participating jurisdictions. These Subarea Plans are prepared in coordination with federal and state resource agencies and result in the issuance of permits that allow for a certain level of impact to state and federally listed species.

The City of Chula Vista has prepared and adopted an MSCP Subarea Plan to guide implementation of the MSCP within its corporate boundaries (City of Chula Vista 2003). The MSCP Subarea Plan is a plan and a process for the local issuance of permits under the federal and state Endangered Species Acts for impacts to threatened and endangered species. Also included in the MSCP Subarea Plan are implementation strategies, preserve design, and management guidelines.

The MSCP Subarea Plan designates a natural habitat preserve system and provides a regulatory framework for determining impacts and designating mitigation associated with

proposed projects. The MSCP Subarea Plan identifies a series of focused planning areas within which some lands will be dedicated for preservation of native habitats.

Implementation of this Subarea Plan will ensure conservation and management of approximately 9,243 acres (City of Chula Vista 2003). An estimated 4,993 acres will be located within the Subarea Plan boundary and will result in a Preserve that is managed by the City and/or other designated managing entities (City of Chula Vista 2003). An additional approximately 4,250 acres will be conserved outside of the Subarea as a result of mitigation for development within the City and implementation of this Subarea Plan (City of Chula Vista 2003). Each area of the Chula Vista Preserve is unique in terms of existing conditions, Preserve configuration, ownership of land, the existence and location of sensitive species, and management needs.

Eighty-six sensitive plant and wildlife species are MSCP Subarea Plan as covered species. These species are considered to be adequately protected within the MSCP Subarea Plan Preserve lands.

There are eight plants that are identified in the MSCP Subarea Plan as "narrow endemic species" based on their limited distributions in the region and their potential to occur in Chula Vista. Two species, identified as narrow endemic species, Otay tarplant (*Deinandra conjugens*) and snake cholla (*Cylindropuntia californica* var. *californica* [=Opuntia parryi var. serpentina]), are known to occur within PMA 2. These narrow endemics are sensitive biological resources.

1.3 Goals of the Area Specific Management Directives Plan

The goals of this ASMD plan are to develop measures for managing and maintaining the biological resources within the PMA 2, and to ensure that the MSCP covered species are adequately protected. As described in the MSCP Subarea Plan (City of Chula Vista 2003), these measures are categorized into two levels of management activities for the Preserve: Priority 1 and Priority 2.

Priority 1 measures include management tasks that are necessary to ensure that the covered species are adequately protected. These management directives will be funded through financing mechanisms created by the City or through project financing pursuant to Section 8.0 of the MSCP Subarea Plan (City of Chula Vista 2003) and carried out by the City or appropriate managing entity.

Priority 2 measures are not required for covered species status; rather, they are recommendations for enhancing the quality and function of the Preserve, including public education and provision of barriers to direct public access (e.g., vegetation, rocks/boulders, and/or fencing). While Priority 2 directives will be incorporated to the extent feasible, it is recognized that many of these directives cannot be implemented immediately, but may occur over time as funding sources become available.

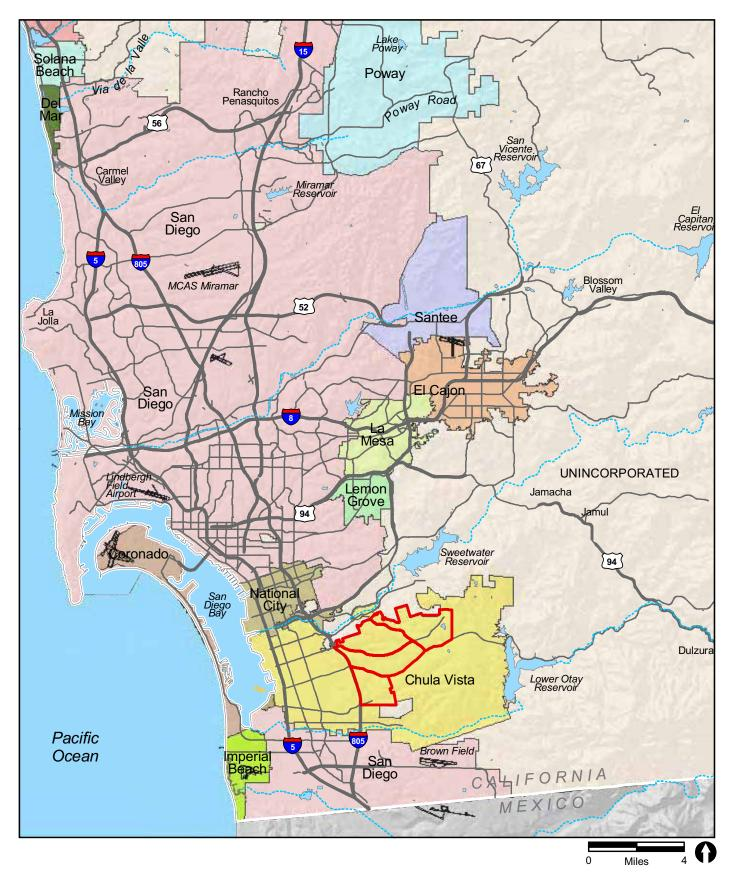
Funding for these management activities is described in Section 12.0 of this document.

1.4 Description of the Central City Preserve Management Area

The City of Chula Vista Preserve is divided into three main Preserve Management Areas: Central City, North City, and Otay Ranch. The Framework Management Plan for the Central City and North City PMAs is the City Planning Component Framework Management Plan. The Preserve in the City Planning Component includes the existing open space encompassed by the communities of Bonita Long Canyon, Rancho del Rey, Terra Nova, Sunbow, and EastLake I, and open space that will be dedicated as development occurs in the future communities of Rolling Hills Ranch and Bella Lago (City of Chula Vista 2003). Lands conserved on the southern parcel of San Miguel Ranch within the City are also included in the Preserve. However, these conservation areas have been dedicated to the U.S. Fish and Wildlife Service (USFWS) San Diego National Wildlife Refuge (SDNWR) and will be maintained and managed by USFWS. The Preserve areas in the City Planning Component consist primarily of coastal sage and maritime succulent scrub and include known populations of narrow endemics including Otay tarplant, San Diego thornmint, variegated dudleya, snake cholla, and other covered species such as San Diego barrel cactus (Ferocactus viridescens) and coastal California gnatcatcher (Polioptila californica californica), as well as many other sensitive plants and animals.

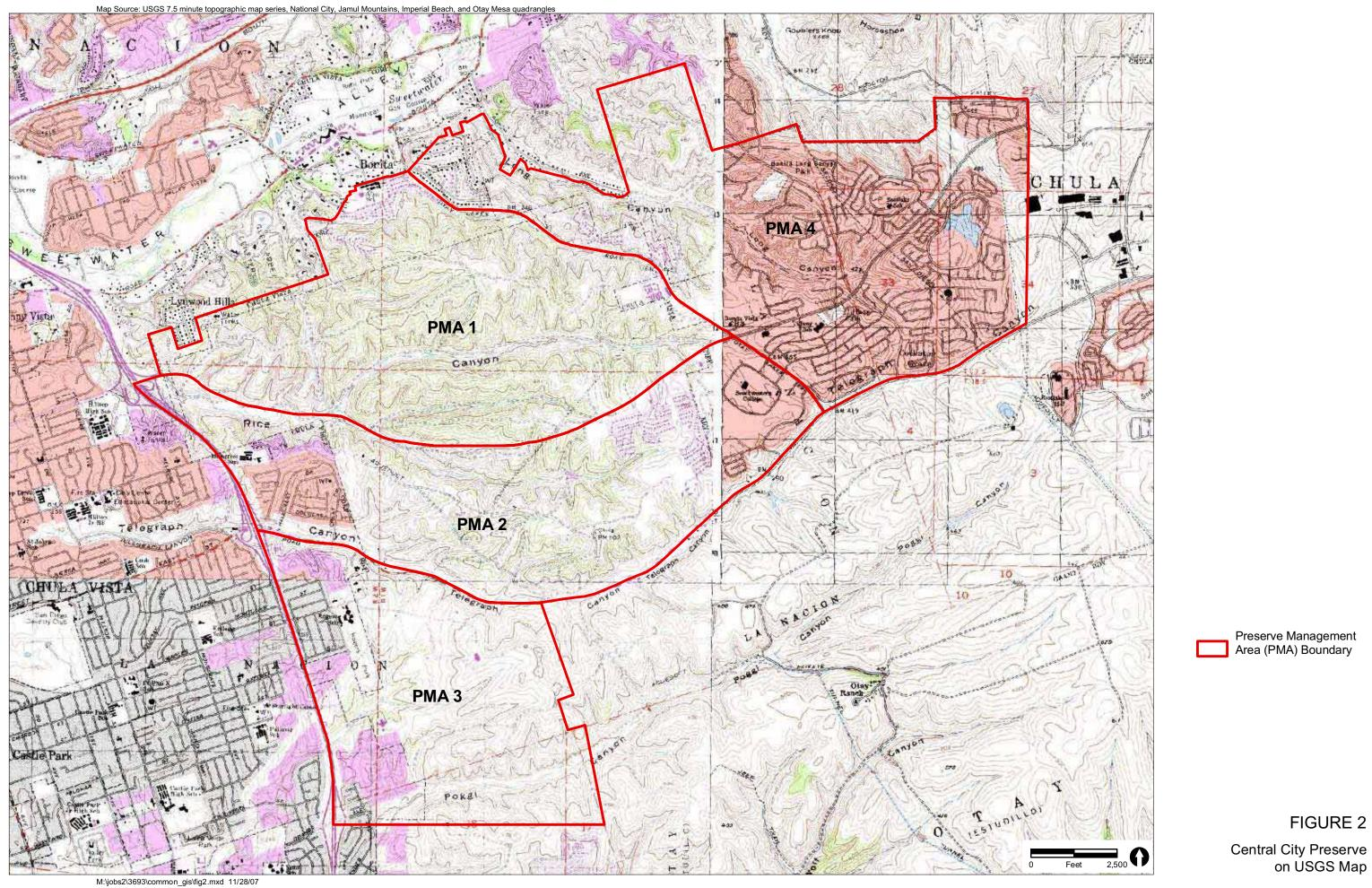
The Central City PMA is in the central portion of the City of Chula Vista (Figure 1) east of Interstate 805 (I-805), south of State Route 54 (SR-54) and Bonita Road, and north of Otay Lakes Road (Figure 2). The Central City PMA covers approximately 1,350 acres and is subdivided further into four Preserve Management Areas for data management purposes and for the development of the ASMDs. PMA 1, PMA 2, PMA 3, and PMA 4 are shown in Figure 3. Each PMA consists of a number of isolated open space areas, referred to as subunits, surrounded by residential development. Each of these subunits was assigned a number to organize and distinguish each distinct survey area (Figure 4). The City of Chula Vista is responsible for the management of the open space, which is included as Preserve land in the MSCP Subarea Plan.

In an effort to compile all available historical data on the flora and fauna in this open space, environmental documents prepared for the construction of residential developments around the canyons within the Preserve area and the Natural Diversity Data Base (NDDB; State of California 2003e) were reviewed. Data were compiled from various resources, including surveys that were conducted by RECON in 2002 and 2003, baseline biological resources reports, environmental impact reports, and revegetation plans. Literature reviewed for this document is presented in Attachment A.



Preserve Boundary

FIGURE 1
Regional Location of the
Central City Preserve



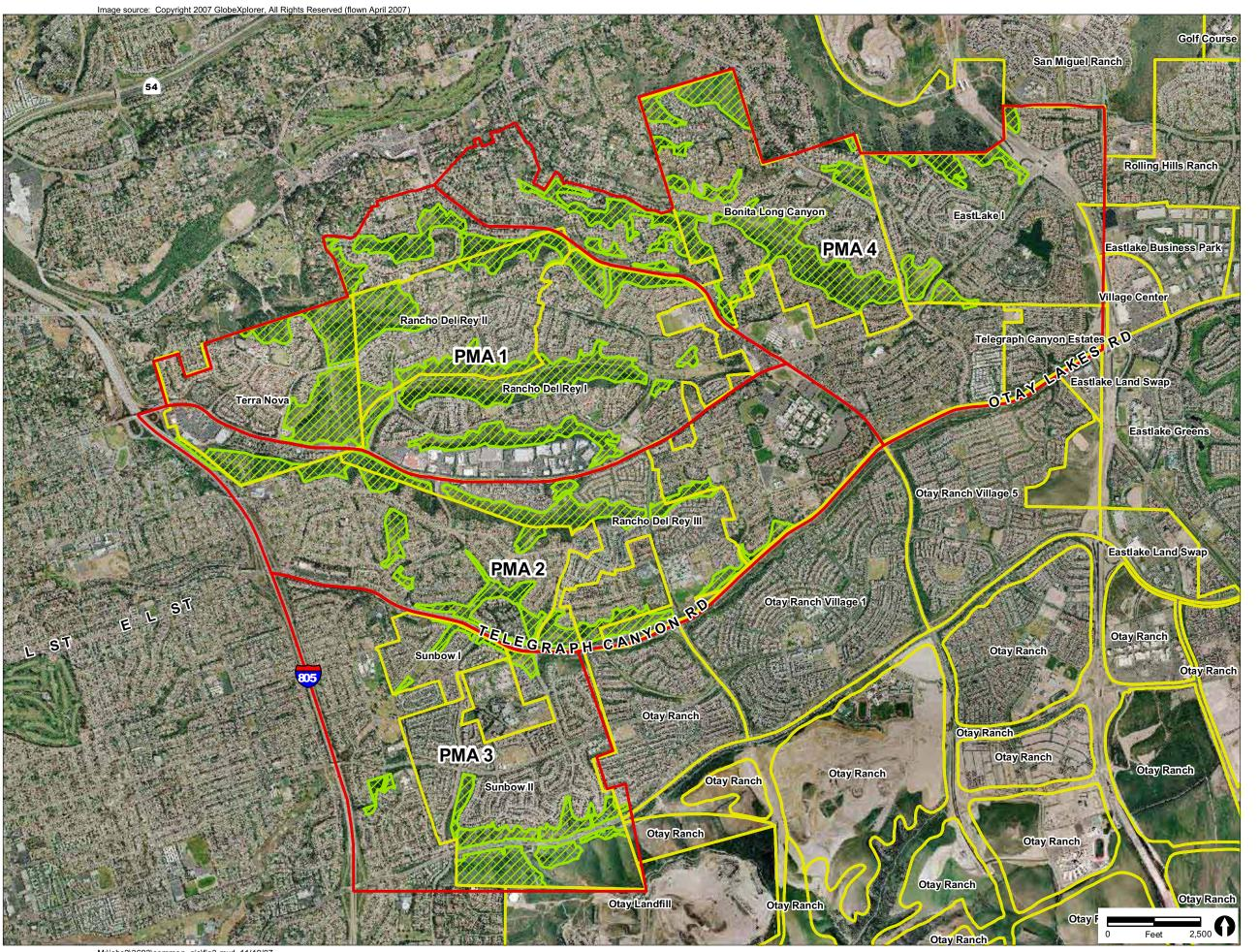


FIGURE 3

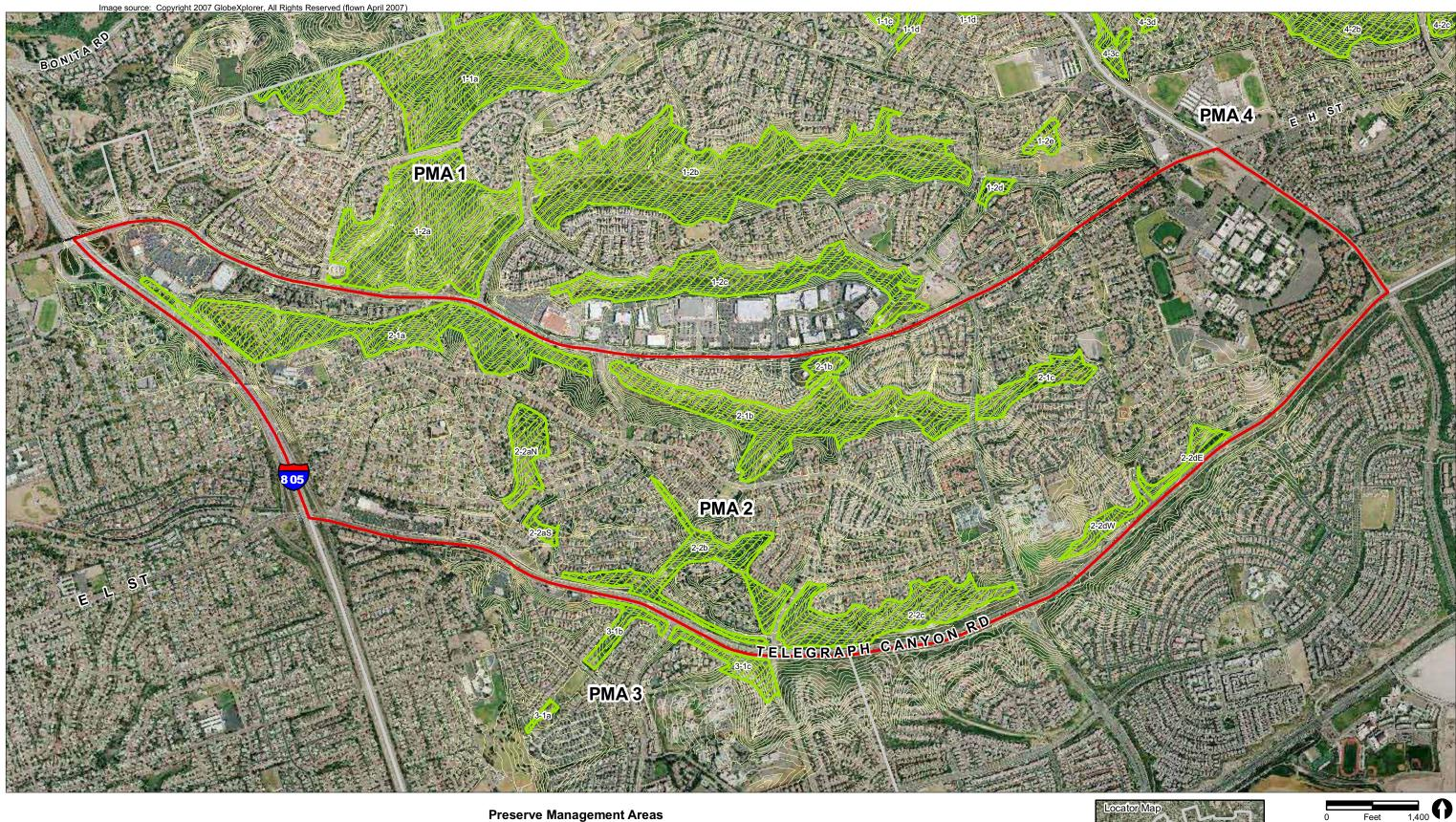
Aerial Photograph of the
Central City Preserve

Preserve Management

Areas

Major Projects
PMA Subunits

M:\jobs2\3693\common_gis\fig3.mxd 11/19/07



PMA 2





FIGURE 4 Preserve Management Area 2 (PMA 2)

1.5 PMA Ownership and Requirements

The open space of PMA 2 is owned and managed by the City of Chula Vista. Management responsibilities are outlined in Section 7.0 of the MSCP Subarea Plan (City of Chula Vista 2003). Preparation of the ASMDs required for specific management actions is described below.

The City will designate a Habitat Manager to accomplish the long-term Preserve management activities identified in the ASMDs. The Habitat Manager will be tasked to accomplish the day-to-day operations associated with managing the Preserve and will be authorized to make decisions related to allocation of Preserve management program funding. Although the management structure for each of the PMAs may differ, the Habitat Manager will be responsible for coordinating Preserve management activities within each PMA. The Habitat Manager will determine Preserve management program priorities, and will be responsible for the allocation of the Biological Enhancement Program funds discussed in Section 8.0 of the MSCP Subarea Plan (City of Chula Vista 2003). The Habitat Manager will coordinate Planned Responses to Changed Circumstances in the Preserve as defined in Section 5.8 of the MSCP Subarea Plan, should they occur.

2.0 DESCRIPTION OF PMA 2

2.1 Vicinity Map and Location Description of the PMA

PMA 2 includes nine subunits, 2-1a through 2-1c, 2-2aN, 2-2aS, 2-2b, 2-2c, 2-2dE, and 2-2dW, totaling 253.2 acres. This PMA is located east of I-805, south of East H Street, and north of Telegraph Canyon Road. PMA 2 is shown in Figure 4.

2.2 History of Land Use within PMA 2

Historically, the natural lands within PMA 2 were likely used for cattle ranching; over time, lands within the PMA were converted to residential and commercial development. Development includes Rancho del Rey Sectional Planning Area (SPA) III.

2.3 Physical Setting of the PMA

2.3.1 Site Description

2.3.1.1 Topography

The nine subunits contain mesas and canyons cut by arroyos that feed into Rice Canyon in the northeast and Telegraph Canyon along the south (see Figure 2). A central mesa extends from the western end of the area through the center of the area, with another finger extending along the northern part of the area. Elevation increases from 100 feet above mean sea level (AMSL) at the northwestern corner of the PMA to 500 feet in the

western mesa. All streams in the area are intermittent or ephemeral (U.S. Geological Survey 1955, 1967).

2.3.1.2 Soils

PMA 2 contains the following soil types: Linne clay loam, Olivenhain cobbly loam, Diablo clay, Diablo-urban complex, and Salinas clay loam. Linne clay loam soils are moderately deep, well-drained soils found on the north- and south-facing hillsides throughout the area. Olivenhain cobbly loams have brown and red-brown topsoil and are found on the hilltops and mesas in the center and northern part of the area. Diablo and Diablo-urban soils occupy the broad mesa on the western end of the site. Salinas clay loam soils are well-drained and moderately well-drained soils formed in sediments washed down from the surrounding hills. Salinas soils are found along Telegraph and Rice Canyons at the southern and northeastern perimeter of the area (U.S. Department of Agriculture [USDA] 1973).

These soils support a great variety of plant life, including narrow endemic species in scattered populations. This includes Otay tarplant on Linne and Diablo clays, and snake cholla and San Diego barrel cactus populations on Olivenhain cobbly loam soils.

2.4 Current Land Use

Surrounding land uses include residential development interspersed with open space canyons, commercial development, schools, etc. In PMA 2, the mesa tops are generally developed for urban uses, while the canyon areas make up the majority of the Preserve.

3.0 BASELINE BIOLOGICAL INFORMATION

The City of Chula Vista was awarded a grant from the State of California Natural Community Conservation Planning (NCCP) grant program to fund the Central City Preserve baseline biological study, as well as preparation of this ASMD. As described in Section 7.3.1 of the Subarea Plan, baseline biological studies were conducted to better define the locations and biological values of resources found in the Central City PMAs. The primary goal of these studies was to identify specific biological resources appropriate for management focus and to define functional biological management units for the PMA. As described in Section 7.3.1 of the Subarea Plan (City of Chula Vista 2003), this baseline survey was anticipated to pay particular attention to potential locations of narrow endemic species and, specifically Otay tarplant.

3.1 Sensitive Species

For purposes of the baseline study, a species was considered sensitive if it is: (1) listed by state or federal agencies as threatened or endangered or are candidates or proposed for such listing; (2) considered rare, endangered, or threatened by the State of California

and listed in the NDDB (State of California 2003a, 2003b, 2003c, 2003d, 2003e); (3) a narrow endemic or covered species in the City of Chula Vista MSCP Subarea Plan (City of Chula Vista 2003); (4) on Lists 1B or 2 of the CNPS *Inventory of Rare and Endangered Vascular Plants of California* (2001); or (5) considered rare, sensitive, or noteworthy by local conservation organizations or specialists. Noteworthy plant species are considered to be those that are on Lists 3 and 4 of the CNPS *Inventory*. Sensitive habitat types are those identified by the NDDB (State of California 2003a) and Holland (1986). Assessments for the potential occurrence of sensitive or noteworthy species are based upon known ranges and habitat preferences for the species and species occurrence records from the NDDB.

Sensitive plant and wildlife species information is presented in detail in the Baseline Biological Resources Report, including the following attachments and figures (RECON 2004). Attachments 4 through 9, 12, and 13 of the Baseline Biological Resources Report provide lists and descriptions of the plant and wildlife species, including sensitive species, known to occur or with potential to occur in the PMA. Descriptions include sensitivity status, life history, and range. Figures 7a through 7k of the Baseline Biological Resources Report (RECON 2004) map the locations of sensitive wildlife and plants detected during the current surveys.

3.1.1 Sensitive Plant Species

Eleven listed, sensitive, and rare plant species are present in PMA 2. These species are discussed below. Photographs of the MSCP covered species known to occur in PMA 2 are provided in Attachment B. Several sensitive plant species are historically known from the PMA or are known to occur in the vicinity of the site, but were not observed during surveys. These species and their potential to occur are discussed in the Baseline Biological Resources Report (RECON 2004). ASMD management priorities and directives for these sensitive species are discussed in Sections 5.0 and 7.0.

3.1.1.1 MSCP Covered Species

Otay tarplant (*Deinandra conjugens* [=*Hemizonia conjugens*]). Otay tarplant is a federally listed threatened, state listed endangered, CNPS List 1B, and narrow endemic species covered under the MSCP. A population of 2,500 individuals is present in subunit 2-2c.

Critical habitat for Otay tarplant has been designated by the USFWS (2002). Three Critical Habitat Units (CHU) have been designated by USFWS including Unit 1, the Sweetwater/Proctor Valley CHU; Unit 2, the Chula Vista CHU (CHU 2); and Unit 3, the Otay Valley/Big Murphy's CHU. The Chula Vista CHU contains approximately 520 acres, including the Telegraph Canyon population in PMA 2. CHU 2 contains populations in the western extent of the species distribution, which although isolated from each other, may

contain significant amounts of genetic diversity and, are therefore, considered essential to the conservation of the species (USFWS 2002).

The Chula Vista CHU includes one management subunit of PMA 2: 2-2c. This PMA subunit corresponds to Chula Vista CHU Area E as identified in the Federal Register Final Rule on Otay Tarplant Critical Habitat (USFWS 2002).

Management actions for these populations are described in Section 7.0.

Snake cholla (*Cylindropuntia californica* var. *californica* [= *Opuntia parryi*]). This perennial cactus is a CNPS List 1B, and narrow endemic species covered under the MSCP. A few individuals are scattered throughout the Diegan coastal sage scrub in subunits 2-1a, 2-1b, 2-2aN, 2-2b, 2-2c, and 2-2dW.

San Diego barrel cactus (*Ferocactus viridescens*). This succulent perennial is an MSCP covered species and a CNPS List 2 species. San Diego barrel cactus was detected within PMA subunit 2-1b. The population grows on the south-facing slopes of the canyon adjacent to mitigation sites by the public access roads.

3.1.1.2 Other Sensitive Species

South coast saltbush (*Atriplex pacifica***).** This prostrate perennial is a CNPS List 1B species. This species is present in subunits 2-1b and 2-2c.

Long-spined spineflower (*Chorizanthe polygonoides* var. *longispina*). This annual is a CNPS List 1B species. Five individuals of this species are present in subunit 2-2c growing among fringed spineflower (*Chorizanthe fimbriata*) and south coast salt-scale.

San Diego sand aster (Lessingia filaginifolia var. filaginifolia [= Corethrogyne filaginifolia var. incana]). This perennial herb is a CNPS List 1B species. Small, scattered populations of San Diego sand aster are present in subunits 2-1a and 2-1b, typically in Diegan coastal sage scrub.

Palmer sagewort (*Artemesia palmeri*). This perennial shrub is a CNPS List 2 species. This species is present in subunit 2-1b.

Golden-spined cereus (*Bergerocactus emoryi*). This perennial cactus is a CNPS List 2 species. A small population was observed in subunit 2-1b, in Diegan coastal sage scrub habitat.

Cliff spurge (*Euphorbia misera*). This succulent perennial shrub is a CNPS List 2 species. A small population of 15 individuals is present in the Diegan coastal sage scrub of subunit 2-1a.

Palmer's grappling hook (*Harpagonella palmeri* var. *palmeri*). This annual herb is a CNPS List 2 species. A few individuals are present in subunit 2-2c, in Diegan coastal sage scrub.

San Diego County viguiera (*Viguiera laciniata*). This perennial shrub is a CNPS List 4 species. This species is present in most PMA 2 subunits with the exception of subunits 2-2b and 2-2dE.

3.1.2 Sensitive Wildlife

3.1.2.1 Reptiles

Two sensitive species were observed in PMA 2. These species are discussed below. A number of other sensitive species have a potential to occur; these species are discussed in the Baseline Biological Resources Report (RECON 2004).

MSCP Covered Species

Belding's orange-throated whiptail (*Cnemidophorus hyperythrus beldingi*). The Belding's orange-throated whiptail is a California Department of Fish and Game (CDFG) species of special concern and MSCP covered species. Belding's orange-throated whiptail was observed in subunit 2-2aN during surveys. Suitable scrub and streamside habitat is present in several subunits where this species is also expected to occur.

San Diego horned lizard (*Phrynosoma coronatum blainvillii*). The San Diego horned lizard is a CDFG species of special concern and MSCP covered species. San Diego horned lizard was detected by scat in subunit 2-2aN during the current surveys. This species has a low potential to occur in the coastal sage scrub habitat throughout PMA 2. Prior to urban development, this species would have been common on the mesa tops of PMA 2.

3.1.2.2 Birds

Eleven sensitive bird species were detected on PMA 2. These species are discussed below and are shown on Figures 7a through 7k in the Baseline Biological Resources Report (RECON 2004). Several other sensitive bird species have the potential to occur; these species are discussed in the Baseline Biological Resources Report.

MSCP Covered Species

Coastal California gnatcatcher (*Polioptila californica californica*). The coastal California gnatcatcher is a federally listed threatened species, a CDFG species of special concern, and an MSCP covered species.

For the purposes of this report, a 'gnatcatcher location' may represent either an individual or pair of gnatcatchers. Coastal California gnatcatchers were observed in most PMA 2 subunits. Nesting evidence was observed in subunits 2-1a, 2-1b, and 2-1c, though no nests were directly observed. A total of 29 locations were identified during the current surveys. Three gnatcatcher locations were observed in subunit 2-1a; one of which includes a pair exhibiting nesting behavior (i.e., carrying nesting material). Thirteen gnatcatcher locations were identified in subunit 2-1b; four of which include a pair exhibiting nesting behavior. Two coastal California gnatcatcher locations were observed in subunit 2-1c, one of which includes a pair exhibiting nesting behavior. One gnatcatcher location was identified in subunit 2-2aN. Three gnatcatcher locations were identified in subunit 2-2b. Five gnatcatcher locations were mapped in subunit 2-2c, and two locations were mapped in subunit 2-2dW. Suitable nesting habitat is available in all of the subunits.

Cooper's hawk (*Accipiter cooperii*). The Cooper's hawk is a CDFG species of special concern and an MSCP covered species. A Cooper's hawk was observed in subunits 2-1b, 2-1c, 2-2aN, and 2-2b. Nesting evidence was observed in subunit 2-1b and suitable foraging and nesting habitat is present in the southern willow scrub habitat and dense lemonadeberry stands in PMA 2.

Coastal cactus wren (*Campylorhynchus brunneicapillus couesi*). The coastal cactus wren is a CDFG species of special concern and an MSCP covered species. A coastal cactus wren and nest were observed in the coastal sage scrub in subunit 2-1b. Potential nesting habitat is present in areas containing large patches of cactus species, particularly in the maritime succulent scrub habitat.

Golden eagle (*Aquila chrysaetos***).** The golden eagle is a CDFG species of special concern, a fully protected species in the state of California, an MSCP covered species, and species protected under the Bald Eagle Protection Act. A golden eagle was observed flying and perching in several subunits of PMA 2. It is expected to have been the same individual visiting each subunit. Foraging habitat is present in PMA 2 though the potential for nesting is low. The closest known breeding location is to the northeast at San Miguel Mountain.

Southern California rufous-crowned sparrow (*Aimophila ruficeps canescens*). The southern California rufous-crowned sparrow is a CDFG species of special concern and an MSCP covered species. Southern California rufous-crowned sparrow was observed in subunit 2-2b. Potential breeding and nesting habitat is present throughout the coastal sage scrub habitat in PMA 2.

Northern harrier (*Circus cyaneus hudsonius*). The northern harrier is a CDFG species of special concern and an MSCP covered species. Northern harriers were observed flying over subunit 2-1b. Potential foraging habitat is present throughout

PMA 2; there is a moderate potential for this species to nest along low scrub and concealed areas such as black mustard (*Brassica nigra*) patches.

Other Sensitive Species

Sharp-shinned hawk (*Accipiter striatus*). The sharp-shinned hawk is a CDFG species of special concern. A sharp-shinned hawk was observed in subunit 2-1b. Foraging habitat is present in all of the PMAs. This species is a rare breeder in San Diego County (Unitt 1984), and is not expected to nest within PMA 2.

White-tailed kite (*Elanus leucurus*). The white-tailed kite is a fully protected species in the state of California. This species was observed flying over subunit 2-2b and suitable foraging and nesting habitat is present throughout this PMA.

Yellow warbler (*Dendroica petechia*). The yellow warbler is a CDFG species of special concern. The yellow warbler was observed in subunits 2-1a, 2-1c, 2-2b, 2-2c, and 2-2dE. These individuals are expected to breed in these locations due to the quality of suitable southern willow scrub habitat present.

Yellow-breasted chat (*Icteria virens*). The yellow-breasted chat is a CDFG species of special concern. A yellow-breasted chat was detected by vocalization in subunit 2-1b and 2-2b. This species is expected to breed in the southern willow scrub habitat present in these areas.

3.1.2.3 Mammals

One sensitive mammal species, southern mule deer (Odocoileus hemionus fuliginata), was detected in PMA 2. There is a potential for several other sensitive species to occur, including San Diego black-tailed jackrabbit (Lepus californicus bennettii), northwestern San Diego pocket mouse (Chaetodipus fallax fallax), southern grasshopper mouse (Onychomys torridus ramona), and San Diego desert woodrat (Neotoma lepida intermedia) as discussed in the Baseline Biological Resources Report (RECON 2004).

MSCP Covered Species

Southern mule deer (*Odocoileus hemionus fuliginata***).** The southern mule deer is an MSCP covered species. A southern mule deer was observed in subunit 2-1c. This species is likely to occur in most subunits of PMA 2, especially within the subunits where the open space area is large enough or provides movement from one open area to another.

3.2 Botanical Resources

There are seven vegetation communities and land cover types present in PMA 2: maritime succulent scrub, Diegan coastal sage scrub, mule fat scrub, freshwater marsh,

southern willow scrub, disturbed, and developed. The acreages of these vegetation communities in PMA 2 are shown below in Table 1. Vegetation communities mapped onsite are shown in the Baseline Biological Resources Report on Figures 7a-7k (RECON 2004). The following text provides detailed descriptions of the vegetation communities specific to PMA 2. See Attachment 2 of the Baseline Biological Resources Report (RECON 2004) for complete general vegetation community descriptions.

General plant species information is provided in the Baseline Biological Resources Report (RECON 2004): plant species historically observed in PMA 2 are listed in Attachment 3 and Attachment 12 provides a list of plants identified during the baseline biological surveys in each subunit of PMA 2. A total of 176 plant species were identified in PMA 2. Of this total, 100 (56.8 percent) are species native to San Diego County and 76 (43.2 percent) are non-native species.

TABLE 1
VEGETATION COMMUNITIES AND
LAND COVER TYPES ON PMA 2

Vegetation Type	Acres
Maritime succulent scrub	3.8
Diegan coastal sage scrub	225.5
Southern willow scrub	6.0
Mule fat scrub	0.2
Freshwater marsh	1.0
Disturbed	14.1
Developed	2.6
Total for PMA 2	253.2

3.2.1 Maritime Succulent Scrub (3.8 acres) (Holland Code 32400)

Maritime succulent scrub is present in subunit 2-1a. In PMA 2, this vegetation community is generally dense and dominated by jojoba (*Simmondsia chinensis*) and succulent species such as shore cactus (*Opuntia littoralis*), cholla (*Cylindropuntia prolifera*), snake cholla, and Mohave yucca (*Yucca schidigera*). Maritime succulent scrub provides quality habitat for sensitive wildlife species such as the coastal cactus wren.

3.2.2 Diegan Coastal Sage Scrub (225.5 acres) (Holland Code 32500)

Diegan coastal sage scrub is present in subunits 2-1a, 2-1b, 2-1c, 2-2aN, 2-2aS, 2-2b, 2-2c, 2-2dE, and 2-2dW. Within PMA 2, this vegetation community is considered to be high-quality habitat for a number of species that reside within each subarea. This vegetation community is dominated by species such as California sagebrush (*Artemisia californica*), California buckwheat (*Eriogonum fasciculatum* var. *fasciculatum*), broom baccharis (*Baccharis sarothroides*), common encelia (*Encelia californica*), coast goldenbush (*Isocoma menziesii*), lemonadeberry (*Rhus integrifolia*), matchweed (*Gutierrezia sarothrae*), jojoba, and San Diego County viguiera (*Viguiera laciniata*).

3.2.3 Southern Willow Scrub (6.0 acres) (Holland Code 63320)

Southern willow scrub is in subunits 2-1b, 2-1c, 2-2aN, 2-2b, and 2-2c. In PMA 2, southern willow scrub is primarily dominated by western sycamore (*Platanus racemosa*), western cottonwood (*Populus fremontii*), Gooding's black willow (*Salix gooddingii*), arroyo willow (*Salix lasiolepis*), and red willow (*Salix laevigata*).

3.2.4 Mule Fat Scrub (0.2 acre) (Holland Code 63310)

A small strip of this vegetation community dominated by mule fat (*Baccharis salicifolia*) is present in the drainage along Paseo Ladera in subunit 2-2c.

3.2.5 Freshwater Marsh (1.0 acre) (Holland Code 52400)

Freshwater marsh vegetation occurs in strips that abut southern willow scrub vegetation in the drainages of subunits 2-1b and 2-1c. This vegetation is dominated by cattails (*Typha* spp.) and provides suitable foraging and nesting habitat for amphibian and some riparian bird species.

3.2.6 Disturbed (14.1 acres) (Holland Code 11300)

Disturbed habitat is present in subunits 2-1a, 2-1b, 2-1c, 2-2aN, 2-2aS, 2-2b, 2-2c, 2-2dE, and 2-2dW. Disturbed habitat found in PMA 2 includes trails and open areas that have been cleared of vegetation. These disturbed areas have a mixture of native and non-native vegetation including California buckwheat, broom baccharis, wild oat (*Avena* spp.), ripgut grass (*Bromus diandrus*), star-thistle (*Centaurea melitensis*), and filaree (*Erodium* spp.).

3.2.7 Developed (2.6 acre) (Holland Code 12000)

Areas in subunits 2-1a, 2-1b, and 2-2c are mapped as developed. These areas encompass parts of residential neighborhoods.

3.2.8 Invasive Exotic Plant Species

The major invasive exotic threats to native plant species in the Central City Preserve Area are non-native grasses, including pampas grass, bromes, wild oats, ryegrass, and herbaceous species, such as sweet fennel and black mustard. These species quickly establish populations in disturbed areas and the interface of disturbed areas and native habitat. Annual grasses, sweet fennel, and black mustard invade native habitats and replace the native herbaceous understory species. At the end of the growing season of these non-natives, they dry out and provide fuel for wildfires.

Pampas grass is a serious threat to native plants throughout PMA 2. Wind disperses this species' seed and it will rapidly outcompete native plants for resources. A large

population of pampas grass has invaded the southern willow scrub in subunit 2-2c. Almost all other subunits have been invaded by pampas grass to some degree. Pampas grass has been used in the plant palette of adjacent non-Preserve open space districts that may be managed by the City and homeowner's associations. These areas provide source populations that are invading the Preserve in PMA 2.

Star-thistle, a ubiquitous weed that occurs throughout PMA 2, is a serious threat to native species, particularly narrow endemic species, such as Otay tarplant, that inhabit open grassland.

Other invasive plant species pose a threat to native plant species, habitat structure, and wildlife species populations. These species include sweet fennel (*Foeniculum vulgare*), ice plant (various species), tamarisk (*Tamarix* sp.), hollow-stem asphodel (*Asphodelus fistulosus*), and filaree.

Figures 7a, 7h, and 7i in the Baseline Biological Resources Report (RECON 2004) illustrate the locations of invasive exotic species identified in PMA 2. Attachment 12 of the Baseline Biological Resources Report (RECON 2004) lists all the plant species observed, both native and non-native within each PMA subunit. This plant list is more comprehensive than the map depiction of invasive plant locations. Since the focus of this biological study was to identify locations of narrow endemic plant species, efforts were directed towards that goal, and not every population of invasive species were mapped; however, non-native species detected were recorded in Attachment 12 of the Baseline Biological Resources Report (RECON 2004).

3.3 Zoological Resources

General zoological resource information is presented in the Baseline Biological Resources Report (RECON 2004). Attachment 13 of the Baseline Biological Resources Report provides a list of species present within each subunit of PMA 2. Wildlife observed includes 17 butterfly species, 4 reptile species, 65 bird species, and 7 mammal species.

3.3.1 Reptiles

The diversity and abundance of reptile species vary with habitat type. Many reptiles are restricted to certain vegetation communities and soil types, although some species may forage in adjacent communities. Other species are ubiquitous and use a variety of vegetation types for foraging and shelter.

Four reptile species have been detected within PMA 2: western fence lizard, San Diego horned lizard, Belding's orange-throated whiptail, and San Diego gophersnake. San Diego horned lizard and Belding's orange-throated whiptail are discussed in the Section 3.1.

3.3.2 Birds

The ability of native habitats to support a diversity of bird species is dependent on quality, habitat size and diversity, and the degree of fragmentation. Diegan coastal sage scrub provides good foraging, nesting, and cover for a variety of birds, including songbirds. Grassland habitats support a number of grassland birds and provides foraging habitat for raptors as well. Riparian habitats typically have a high number of bird species because they provide protection and food even throughout the dry summer months.

Bird species commonly observed in the Diegan coastal sage scrub include wrentit (*Chamaea fasciata henshawi*), California towhee (*Pipilo crissalis*), spotted towhee (*P. maculatus*), western scrub-jay (*Aphelocoma californica*), song sparrow (*Melospiza melodia*), and California thrasher.

Riparian vegetation communities provide habitat for many resident and migratory bird species. Species observed within the southern willow scrub and mule fat scrub include yellow-breasted chat, house wren (*Troglodytes aedon parkmanii*), lesser goldfinch (*Carduelis psaltria*), orange-crowned warbler (*Vermivora celata*), yellow-rumped warbler (*Dendroica coronata*), song sparrow, and Pacific slope flycatcher (*Empidonax difficilis*).

Typical birds seen in disturbed environments include black phoebe (*Sayornis nigricans semiatra*), European starling (*Sturnus vulgaris*), mourning dove (*Zenaida macroura marginella*), northern mockingbird (*Mimus polyglottos*), and house finch (*Carpodacus mexicanus frontalis*). Western burrowing owls were also seen in open areas on several of the PMA 2 subunits.

3.3.3 Mammals

Naturally vegetated areas provide cover and foraging opportunities for a variety of mammal species. Many mammal species are nocturnal and are detected during daytime surveys by sign such as scat, tracks, and burrows.

Common mammal species observed and detected in PMA 2 include desert cottontail (*Sylvilagus audubonii*), California ground squirrel (*Spermophilus beecheyi*), woodrat (*Neotoma* spp.), coyote (*Canis latrans*), common raccoon (*Procyon lotor*), and southern pocket gopher (*Thomomys umbrinus* [=bottae]). These are likely to be present in any of the vegetation communities and habitats found within PMA 2.

4.0 CENTRAL CITY PMA MANAGEMENT

The Central City PMA Preserve lands are already dedicated to the City and are surrounded by existing urban development. The City Planning Component Framework Management Plan (Section 7.5 of the MSCP Subarea Plan) serves at the Framework

Management Plan for the Central City PMA. This ASMD for PMA 2 incorporates the requirements of the City Planning Component Framework Plan, as well as the requirements incorporated into Table 3-5 of the MSCP Subregional Plan (City of Chula Vista 2003).

4.1 Current Management in the Central City PMA

The City Public Works Operations Department is currently managing lands within the Central City PMA (City of Chula Vista 2003). Management tasks currently funded and undertaken include Priority 1 general maintenance tasks, including:

- Removal of trash, debris, and other solid waste
- Maintenance of trails and fences
- Implementation of security programs to enforce "no trespassing" rules and curtail illegal activities and activities that may degrade resources, such as grazing, shooting, illegal plant, dumping, and off-road-vehicle traffic
- Limited weeding along the Preserve/urban boundary interfaces

Subsequent to the adoption of the Subarea Plan and issuance of Take Authorization to the City from the Wildlife Agencies, the Habitat Manager will be assigned to coordinate with the City Public Works Operations Department and to expand Preserve management activities within the Central City PMA. As discussed in Section 8.3.1.1 of the Subarea Plan (City of Chula Vista 2003), a new Central City Preserve Biological Enhancement Program (BEP) will be established, providing funds for enhanced management within the Central City PMA. Working with a qualified biologist selected by the City, the Habitat Manager will determine the priorities for enhanced management and long-term monitoring in the Central City PMA based upon this ASMD and will assume responsibility for allocation of the Biological Enhancement Program funds. These funding mechanisms are described in Section 11.1.

4.2 City Planning Component Framework Management Plan

Framework Management Plans, as described in the MSCP Subarea Plan (City of Chula Vista 2003), establish two levels of management activities for the Preserve (Priority 1 and Priority 2). The following summarizes the principles used to develop the recommendations for Preserve management priority levels. Only the portions of the Priorities discussion pertinent to the Central City Preserve and PMA 2 are included here. For a full discussion of Priority actions, please refer to Section 7.3 of the Subarea Plan.

Priority 1: Measures for managing and maintaining biological resources within the Preserve, including management tasks that are necessary to ensure that the Covered Species are adequately protected. These management directives will be funded through

financing mechanisms created by the City or through project financing pursuant to Section 8.0 (of the Subarea Plan) and carried out by the City or appropriate managing entity. These management directives will be included in each ASMD.

Priority 2: These measures are not required for covered species status, rather they are recommendations for enhancing the quality and function of the Preserve, including public education and provision of barriers (vegetation, rocks/boulders, and/or fencing) to direct public access. Where provisions of barriers is required to meet specific species management goals, detailed in Table 3-5 of the MSCP Subregional Plan, installation of such barriers will become a condition of the ASMDs and will be Priority 1. In instances where new populations of covered species/narrow endemics have been identified within a PMA, barriers may be needed to protect these previously unknown populations. In those cases, the installation of barriers may be determined to be a Priority 1 action. Although Priority 2 directives will be incorporated into these ASMDs to the extent feasible, it is recognized that many of these directives cannot be implemented immediately, but will instead occur over the life of the Subarea Plan as funding sources become available.

The following sections discuss the management issues identified in the Subarea Plan for the Central City PMA. Management issues specific to PMA 2 are also discussed as appropriate including management priorities for narrow endemic plants, covered plant and animal species, focusing on the coastal California gnatcatcher and other sensitive species identified within PMA 2.

5.0 PMA 2 MANAGEMENT DIRECTIVES

5.1 Priority 1 Management Directives

Priority 1 long-term Management Directives apply to all PMA 2 subunits and include the following maintenance and management activities that are explained in additional detail in Sections 7.4.5 and 7.5 of the MSCP Subarea Plan and Attachment C of this document:

- Quarterly Preserve Tour: Tour all subunits to identify areas requiring major refuse removal, security program implementation, maintenance of trails and fences, and invasive exotic (weed) species removal.
- Quarterly Litter Removal and Access Control Maintenance: Remove minor litter and/or dumping. Arrange for the removal of large litter and/or dumping (if necessary).
 Repair and maintain trails, fencing, and signage as needed. Implement any necessary security programs to enforce "no trespassing" rules, curtail illegal activities and activities that may degrade resources, such as illegal planting, dumping, vagrant encampments, and off-road-vehicle traffic.

- Limited weeding along Preserve/urban interfaces: Arrange for weed removal in areas identified as invasive weed concerns to the extent the budget will allow. Notify homeowner's association of any invasive species planting violations or other issues.
- Annual Report: Prepare an annual report that includes activities and accounting of budget expenditures, qualitative reporting of Preserve status and summary of available quantitative biological information, incidental sightings of sensitive plant and animal species, and the adaptive management work program for the coming year.

5.2 Priority 2 Management Directives

The following long-term Priority 2 tasks, listed in order of importance, include the following survey and restoration activities. These tasks will be conducted to the extent that funding is available, and as otherwise directed in the annual adaptive management work program created by the Habitat Manager. A summary of the Priority 2 tasks recommended in each subunit is provided in Table 2. However, due to changing conditions over time, the necessity of performing these tasks should be evaluated and adjusted at the discretion of the Habitat Manager.

- Brush management: Every three years, evaluate the need for brush management measures, as detailed in Section 8.0 of this document, and schedule as needed.
- Narrow endemic quantitative surveys: As funding allows, approximately once every five years conduct global positioning system (GPS) census surveys of reference locations of narrow endemics. The timing of surveys should take into account the blooming period of the species.
- MSCP covered wildlife species quantitative surveys: As funding allows, approximately once every five years conduct surveys for MSCP covered wildlife species, particularly the coastal California gnatcatcher. Bird surveys should be conducted in January or early February to coincide with pre-nesting behavior. Bird territoriality and mating behavior at the start of the mating season should provide for more thorough survey results.
- Photopoint surveys/spring qualitative surveys: As funding allows, establish
 photopoints in the following areas of each subunit: populations of narrow endemic
 plants, areas with problem weed invasions, and native vegetation areas adjacent to
 weed-infested areas. Conduct baseline photos for all points.

Once every five years, photodocument known locations of narrow endemic species within the Preserve. The timing of surveys should take into account the blooming period of the target species.

TABLE 2
PRIORITY 2 MANAGEMENT DIRECTIVES

Priority 2 Management Directives to be Implemented		Subunit							
as Funding Becomes Available (listed in order of importance)	2-1a	2-1b	2-1c	2-2aN	2-2aS	2-2b	2-2c	2-2dE	2-2dW
1 - Brush Management	•	•	•	•	•	•	•	•	•
2 - Narrow endemic quantitative surveys	•	•	•	•			•		
3 - MSCP covered wildlife species quantitative surveys	•	•	•	•		•	•		•
4 - Photopoint surveys/Spring qualitative surveys	•	•	•	•	•	•	•	•	•
5 - Targeted weed eradication/restoration	•						•		
6 - Drainage, culvert, and desiltation basin maintenance	•	•	•	•		•	•	•	•
7 - Flood control measures	•	•	•	•		•	•	•	•
8 - Evaluate status and maintenance needs of existing trails	•	•	•	•			•		
9 - Habitat connectivity enhancement		•	•	•		•		•	•
10 - Public outreach/education	•	•	•	•	•	•	•	•	•

NOTE: The intent of this table is to graphically depict Priority 2 tasks, in order of importance, to be conducted at the discretion of the Habitat Manager and as funding allows.

Once every 10 years, photodocument areas with problem weed invasions and the adjacent native habitat areas to track the changes in the level of weed invasion, and to ensure that weed populations are not expanding into native habitat.

• Targeted weed eradication/restoration: Management for weed eradication as budget and adaptive management priorities set by the Habitat Manager allow.

The following additional Priority 2 management directives should be pursued as funding becomes available. These management directives are further described in Attachment C of this document and Sections 7.4.5 and 7.5 of the MSCP.

- Drainage, culvert, and desiltation basin maintenance: Perform standard maintenance of culverts and cleaning desiltation basins.
- Flood control measures: Perform standard maintenance, such as clearing and dredging existing flood channels.
- Status and maintenance needs of existing trails: Assess the conditions of existing trails and determine which require maintenance.
- Habitat connectivity enhancement: Improve habitat quality on the edges of adjacent subunits.
- Public outreach/education: Educate the public about the biological resources and benefits of the open space Preserve.

6.0 SUBUNIT-SPECIFIC DIRECTIVES

6.1 Subunit Priority

In order to provide a framework for making decisions about the priorities for conducting management tasks, in consultation with the Wildlife Agencies, the subunits of PMA 2 were ranked according to the types and population numbers of sensitive species and habitats. The high priority subunits are recommended to be given primary consideration for weeding, trail management, and other sensitive species management issues. The high priority subunits are considered the most biologically valuable and the most worthy of funding expenditure. Money spent on these subunits would provide the greatest benefit to covered species.

In order to rank the subunits that require priority attention for management tasks, the following features were considered: sensitive vegetation community acreages, the presence of narrow endemic and MSCP covered plant species, and the presence of MSCP covered animal species. These features were listed by subunit, with amounts of vegetation acreage or number of individuals recorded where applicable, and these features were given a high, medium, or low rank. High ranking biological features

included large acreages of maritime succulent scrub habitat or regionally significant populations of narrow endemic plants and animals, such as Otay tarplant, San Diego thornmint, coastal cactus wren, and coastal California gnatcatcher. Moderate ranking was given to smaller acreages of maritime succulent scrub or large patches of coastal sage scrub, and to smaller populations of narrow endemics and covered animal species. The lowest ranking was given to small areas of maritime succulent and coastal sage scrub and small populations of narrow endemic plants and covered animals with less regional sensitivity. All covered species were given at least a low rank when present within a subunit.

High ranking features scored eight points, medium ranking features scored three points, and low ranking features scored one point. The points were totaled, and the subunits ranked based on total number of points. In cases where two or more subunits had identical totals, those subunits were ordered according to total acreage, with the larger acreage given a higher priority ranking. The spreadsheet used to determine the total points scored is provided in Attachment D. The priority ranking results are presented in Table 3 with a brief description of the important features of the subunit.

TABLE 3
SUBUNITS RANKED BY PRIORITY

Priority	Subunit	Ranking Features	
1	2-1b	High: Southern willow scrub, coastal cactus wren, California gnatcatcher Moderate: Coastal sage scrub, freshwater marsh, snake cholla	
2	2-2c	High: Southern willow scrub, Otay tarplant, California gnatcatcher Moderate: Mule fat scrub, snake cholla	
3	2-2b	High: Southern willow scrub Moderate: Snake cholla, California gnatcatcher	
4	2-1c	Moderate: Southern willow scrub, freshwater marsh, California gnatcatcher	
5	2-1a	Moderate: Coastal sage scrub, California gnatcatcher	
6	2-2aN	Moderate: Southern willow scrub, snake cholla, California gnatcatcher	
7	2-2dW	Moderate: Snake cholla, California gnatcatcher	
8	2-2dE	Low: Golden eagle	
9	2-2aS	Low: Golden eagle	

6.2 Subunit-Specific Management Directives

This section focuses on the individual subunits and provides a summary of the MSCP covered species and vegetation communities present. Management issues and tasks unique to each subunit are discussed as well.

6.2.1 Subunit 2-1a

Figures 7a and 7b in the Baseline Biological Resources Report show the locations of biological resources in this subunit (RECON 2004).

6.2.1.1 Summary Description

Table 4 summarizes the area of each habitat type in subunit 2-1a. The following covered species are known to occur in this subunit:

Plants

Snake cholla (MSCP covered species; narrow endemic)

Animals

Coastal California gnatcatcher (MSCP covered species; 3 locations)

TABLE 4
VEGETATION COMMUNITIES AND LAND COVER TYPES
SUBUNIT 2-1a

Vegetation Community or Land Cover Type	Acreage
Maritime succulent scrub	3.9
Diegan coastal sage scrub	61.6
Disturbed	0.9
TOTAL	66.4

Subunit 2-1a is the second largest PMA 2 subunit. Within PMA 2, this subunit ranks fifth in priority for implementing management actions. This subunit is dominated by Diegan coastal sage and maritime succulent scrub. These two scrub communities support snake cholla, and the federally threatened coastal California gnatcatcher.

6.2.1.2 Management Issues

Management issues for biological resources in subunit 2-1a include weeding to reduce edge effects for narrow endemics and monitoring of trail use to determine if recreational activities are impacting covered species. Over the long-term, snake cholla can be covered by the canopy of adjacent native species and this may cause the slow decline of populations due to competition. Long-term management of snake cholla populations may require that surrounding native brush be thinned to reduce competition and the threat of catastrophic fires.

Long-term management of Coastal California gnatcatcher habitat may include weeding to reduce the risk of catastrophic fire. Management actions may also require that surrounding native brush, i.e., lemonadeberry, may need to be thinned periodically to ensure that successional changes in the absence of fire do not slowly eliminate gnatcatcher habitat.

Priority management task recommendations in order of importance to be performed as funding becomes available:

- Annually monitor trail use adjacent to snake cholla populations to determine if recreational activities are impacting this species. If snake cholla populations are being impacted, the Habitat Manager should evaluate whether trail closures or realignment of trails is appropriate. Any proposed trail closures must be reviewed and coordinated with trail planning efforts within the City.
- Every three to five years the Habitat Manager should assess the need for shrub thinning adjacent to snake cholla populations to ensure that the cactus are not outcompeted by native shrubs over the long-term.
- Control weeds as funding allows, primarily mustard and annual grasses, in Diegan coastal sage and maritime succulent scrub habitats to maintain habitat quality for coastal California gnatcatcher.
- Every five years, the Habitat Manager should assess the need for selected thinning
 of lemonadeberry shrubs in coastal California gnatcatcher habitat to ensure that
 successional changes, in the absence of fire, do not slowly eliminate habitat for this
 covered bird species.

6.2.2 Subunit 2-1b

Figures 7c, 7d, and 7h in the Baseline Biological Resources Report show the locations of biological resources in this subunit (RECON 2004).

6.2.2.1 Summary Description

Table 5 summarizes the area of each habitat type in subunit 2-1b. The following covered species are known to occur in this subunit:

Plants

- Snake cholla (MSCP covered species; narrow endemic)
- San Diego barrel cactus (MSCP covered species)

Animals

- Coastal California gnatcatcher (MSCP covered species; 13 locations)
- Coastal cactus wren (MSCP covered species)
- Northern harrier (MSCP covered species)

TABLE 5
VEGETATION COMMUNITIES AND LAND COVER TYPES
SUBUNIT 2-1b

Vegetation Community or Land Cover Type	Acreage
Diegan coastal sage scrub	64.5
Southern willow scrub	2.3
Freshwater marsh	0.3
Disturbed	0.4
Developed	0.7
TOTAL	68.2

Subunit 2-1b is the largest PMA 2 subunit. Within PMA 2, this subunit ranks first in priority for implementing management actions. This subunit is dominated by Diegan coastal sage scrub, and also supports snake cholla, San Diego barrel cactus, and the federally threatened coastal California gnatcatcher. In addition, southern willow scrub is present in a small area of freshwater marsh. No covered species were observed in the southern willow scrub or freshwater marsh habitat.

6.2.2.2 Management Issues

Management issues for biological resources in subunit 2-1b include weeding to reduce edge effects for narrow endemics and monitoring of trail use to determine if recreational activities are impacting covered species. Over the long term, snake cholla and San Diego barrel cactus can be covered by the canopy of adjacent native species and this may cause the slow decline of populations due to competition. Long-term management of snake cholla and San Diego barrel cactus populations may require that surrounding native brush be thinned to reduce competition and the threat of catastrophic fires.

Long-term management of coastal California gnatcatcher habitat may include weeding to reduce the risk of catastrophic fire. Management actions may also require that surrounding native brush, i.e., lemonadeberry, may need to be thinned periodically to ensure that successional changes in the absence of fire do not slowly eliminate gnatcatcher habitat.

Long-term management of cactus wren habitat may include weeding to reduce the risk of catastrophic fire, management of maritime succulent scrub habitat, including selected thinning of adjacent shrubs, i.e., lemonadeberry, to ensure that successional changes, in the absence of fire, do not slowly eliminate cactus wren habitat. Also propagation coast cholla and enhancement of cholla patches may be needed to ensure long-term persistence of cactus wren populations.

Recommended management for other covered species will be sufficient to maintain habitat for northern harrier.

Priority management task recommendations in order of importance to be performed as funding becomes available:

- Annually monitor trail use adjacent to snake cholla populations to determine if recreational activities are impacting this species. If snake cholla populations are being impacted, the Habitat Manager should evaluate whether trail closures or realignment of trails is appropriate. Any proposed trail closures must be reviewed and coordinated with trail planning efforts within the City.
- Every three to five years the Habitat Manager should assess the need for shrub thinning adjacent to snake cholla and San Diego barrel cactus populations to ensure that the cactus are not outcompeted by native shrubs over the long term.
- Control weeds as funding allows, primarily mustard and annual grasses, in Diegan coastal sage and maritime succulent scrub habitats to maintain habitat quality for coastal California gnatcatcher and coastal cactus wrens.
- Every five years, the Habitat Manager should assess the need for selected thinning
 of lemonadeberry shrubs in coastal California gnatcatcher and coastal cactus wren
 habitat to ensure that successional changes, in the absence of fire, do not slowly
 eliminate habitat for these covered bird species. These management efforts will also
 benefit Belding's orange-throated whiptail by maintaining open habitat for this
 species.
- Woodpiles, sticks, and leaf litter should be left undisturbed or disturbance should be minimized during other management actions, such as weed-control efforts, to maintain habitat quality for Belding's orange-throated whiptail.

6.2.3 Subunit 2-1c

Figure 7e in the Baseline Biological Resources Report shows the locations of biological resources in this subunit (RECON 2004).

6.2.3.1 Summary Description

Table 6 summarizes the area of each habitat type in subunit 2-1c. The following covered species are known to occur in this subunit:

Animals

- Coastal California gnatcatcher (MSCP covered species; 2 locations)
- Southern mule deer (MSCP covered species)

TABLE 6
VEGETATION COMMUNITIES AND LAND COVER TYPES
SUBUNIT 2-1c

Vegetation Community or Land Cover Type	Acreage
Diegan coastal sage scrub	11.6
Southern willow scrub	0.7
Freshwater marsh	0.6
Disturbed	1.2
TOTAL	14.1

Subunit 2-1c is the fifth largest PMA 2 subunit. Within PMA 2, this subunit ranks fourth in priority for implementing management actions. This subunit is dominated by Diegan coastal sage scrub. This scrub community supports the federally threatened coastal California gnatcatcher. In addition, southern willow scrub is present in a small area of freshwater marsh. No covered species were observed in the southern willow scrub or freshwater marsh habitat. Southern mule deer sign was detected in this subunit.

6.2.3.2 Management Issues

Long-term management of coastal California gnatcatcher habitat may include weeding to reduce the risk of catastrophic fire. Management actions may also require that surrounding native brush, i.e., lemonadeberry, may need to be thinned periodically to ensure that successional changes in the absence of fire do not slowly eliminate gnatcatcher habitat.

General habitat maintenance activities should be adequate to maintain southern mule deer habitat.

Priority management task recommendations in order of importance to be performed as funding becomes available:

- Annually monitor trail use adjacent to San Diego barrel cactus populations to
 determine if recreational activities are impacting this species. If San Diego barrel
 cactus populations are being impacted, the Habitat Manager should evaluate
 whether trail closures or realignment of trails is appropriate. Any proposed trail
 closures must be reviewed and coordinated with trail planning efforts within the City.
- Every three to five years the Habitat Manager should assess the need for shrub thinning adjacent to San Diego barrel cactus populations to ensure that the cactus are not outcompeted by native shrubs over the long term.
- Control weeds as funding allows, primarily mustard and annual grasses, in Diegan coastal sage and maritime succulent scrub habitats to maintain habitat quality for coastal California gnatcatcher.

Every five years, the Habitat Manager should assess the need for selected thinning
of lemonadeberry shrubs in coastal California gnatcatcher habitat to ensure that
successional changes, in the absence of fire, do not slowly eliminate habitat for this
covered bird species.

6.2.4 Subunit 2-2aN

Figure 7f in the Baseline Biological Resources Report shows the locations of biological resources in this subunit (RECON 2004).

6.2.4.1 Summary Description

Table 7 summarizes the area of each habitat type in subunit 2-2aN. The following covered species are known to occur in this subunit:

Plants

• Snake cholla (MSCP covered species; narrow endemic)

Animals

- Belding's orange-throated whiptail (MSCP covered species)
- San Diego horned lizard (MSCP covered species)
- Coastal California gnatcatcher (MSCP covered species; 1 location)

TABLE 7
VEGETATION COMMUNITIES AND LAND COVER TYPES
SUBUNIT 2-2aN

Vegetation Community or Land Cover Type	Acreage
Coastal sage scrub	11.3
Southern willow scrub	0.1
Disturbed	2.3
TOTAL	13.7

Subunit 2-2aN is the sixth largest PMA 2 subunit. Within PMA 2, this subunit ranks sixth in priority for implementing management actions. This subunit is dominated by Diegan coastal sage scrub. This scrub community supports snake cholla, Belding's orange-throated whiptail, San Diego horned lizard, and the federally threatened coastal California gnatcatcher. A very small area of southern willow scrub is also present. No covered species were found in the southern willow scrub habitat.

6.2.4.2 Management Issues

Management issues for biological resources in subunit 2-2aN include weeding to reduce edge effects for narrow endemics and monitoring of trail use to determine if recreational activities are impacting covered species. Over the long term, snake cholla can be covered by associated native species and this may cause the slow decline of

populations due to competition. Long-term management of snake cholla populations may require that surrounding native brush be thinned to reduce competition and the threat of catastrophic fires.

Management for the orange-throated whiptail in the PMA will consist of maintaining existing open habitat and encouraging habitat inhabited by prey species. Belding's orange-throated whiptail's preferred prey species is termites, and areas where this prey would be present, such as in woodpiles and sticks and leaf litter, should be left undisturbed or disturbance should be minimized during other management actions such as weed control efforts.

Management for San Diego horned lizard includes minimizing irrigation adjacent the Preserve and removal of trash to discourage Argentine ants from becoming established. In addition, educational signage should be placed at appropriate locations in the Preserve indicating the sensitivity of the animal, discouraging its removal as a pet, and discouraging pet owners from allowing their pets to roam free in the open space.

Long-term management of coastal California gnatcatcher habitat may include weeding to reduce the risk of catastrophic fire. Management actions may also require that surrounding native brush, i.e., lemonadeberry, may need to be thinned periodically to ensure that successional changes in the absence of fire do not slowly eliminate gnatcatcher habitat.

Priority management task recommendations in order of importance to be performed as funding becomes available:

- Annually monitor trail use adjacent to snake cholla populations to determine if
 recreational activities are impacting this species. If snake cholla populations are
 being impacted, the Habitat Manager should evaluate whether trail closures or
 realignment of trails is appropriate. Any proposed trail closures must be reviewed
 and coordinated with trail planning efforts within the City.
- Every three to five years the Habitat Manager should assess the need for shrub thinning adjacent to snake cholla populations to ensure that the cactus are not outcompeted by native shrubs over the long term.
- Control weeds as funding allows, primarily mustard and annual grasses, in Diegan coastal sage habitat to maintain habitat quality for coastal California gnatcatcher.
- Every five years, the Habitat Manager should assess the need for selected thinning
 of lemonadeberry shrubs in coastal California gnatcatcher habitat to ensure that
 successional changes, in the absence of fire, do not slowly eliminate habitat for this
 covered bird species. These management efforts will also benefit San Diego horned

lizard and Belding's orange-throated whiptail by maintaining open habitat for these species.

- Woodpiles, sticks, and leaf litter should be left undisturbed or disturbance should be minimized during other management actions, such as weed-control efforts, to maintain habitat quality for Belding's orange-throated whiptail.
- To maintain adequate food sources for San Diego horned lizard, minimize irrigation adjacent the Preserve and remove trash to discourage Argentine ants from becoming established.
- Placed educational signage at appropriate locations in the Preserve indicating the sensitivity of the San Diego horned lizard, discouraging its removal as a pet, and discouraging pet owners from allowing their pets to roam free in the open space.

6.2.5 Subunit 2-2aS

Figure 7f in the Baseline Biological Resources Report shows the locations of biological resources in this subunit (RECON 2004).

6.2.5.1 Summary Description

Table 8 summarizes the area of each habitat type in subunit 2-2aS.

TABLE 8
VEGETATION COMMUNITIES AND LAND COVER TYPES
SUBUNIT 2-2aS

Vegetation Community or Land Cover Type	Acreage
Coastal sage scrub	2.2
Disturbed	0.6
TOTAL	2.8

Subunit 2-2aS is the smallest PMA 2 subunit. Within PMA 2, this subunit ranks ninth in priority for implementing management actions. This subunit is dominated by Diegan coastal sage. A golden eagle, and MSCP covered species, was observed flying over subunit 2-2aS.

6.2.5.2 Management Issues

Figures 5a, 5b, and 5c in the Baseline Biological Resources Report show the locations of biological resources in this subunit.

Management issues for biological resources in subunit 2-2aS include weeding to reduce edge effects.

Priority management task recommendations in order of importance to be performed as funding becomes available:

 Control weeds as funding allows, primarily mustard and annual grasses, in Diegan coastal sage scrub and disturbed areas to maintain habitat quality over the long term.

6.2.6 Subunit 2-2b

Figures 7g and 7h in the Baseline Biological Resources Report show the locations of biological resources in this subunit.

6.2.6.1 Summary Description

Table 9 summarizes the area of each habitat type in subunit 2-2b. The following covered species is known to occur in this subunit:

Animals

Coastal California gnatcatcher (MSCP covered species; 3 locations)

TABLE 9
VEGETATION COMMUNITIES AND LAND COVER TYPES
SUBUNIT 2-2b

Vegetation Community or Land Cover Type	Acreage
Coastal sage scrub	28.2
Southern willow scrub	1.2
Disturbed	2.9
TOTAL	32.3

Subunit 2-2b is the fourth largest PMA 2 subunit. Within PMA 2, this subunit ranks third in priority for implementing management actions. This subunit is dominated by Diegan coastal sage. This scrub community supports the federally threatened coastal California gnatcatcher. An area of southern willow scrub is also present in this subunit. No covered species were found in the southern willow scrub habitat.

6.2.6.2 Management Issues

Long-term management of coastal California gnatcatcher habitat in subunit 2-2b may include weeding to reduce the risk of catastrophic fire. Management actions may also require that surrounding native brush, i.e., lemonadeberry, may need to be thinned periodically to ensure that successional changes in the absence of fire do not slowly eliminate gnatcatcher habitat.

Priority management task recommendations in order of importance to be performed as funding becomes available:

- Control weeds as funding allows, primarily mustard and annual grasses, in Diegan coastal sage scrub habitats to maintain habitat quality for coastal California gnatcatcher.
- Every five years, the Habitat Manager should assess the need for selected thinning
 of lemonadeberry shrubs in coastal California gnatcatcher habitat to ensure that
 successional changes, in the absence of fire, do not slowly eliminate habitat for
 these covered bird species.

6.2.7 Subunit 2-2c

Figures 7h and 7i in the Baseline Biological Resources Report show the locations of biological resources in this subunit (RECON 2004).

6.2.7.1 Summary Description

Table 10 summarizes the area of each habitat type in subunit 2-2c. The following covered species are known to occur in this subunit.

Plants

- Otay tarplant (MSCP covered species; narrow endemic)
- Snake cholla (MSCP covered species; narrow endemic)

Animals

Coastal California gnatcatcher (MSCP covered species; three locations)

TABLE 10
VEGETATION COMMUNITIES AND LAND COVER TYPES
SUBUNIT 2-2c

Vegetation Community or Land Cover Type	Acreage
Coastal sage scrub	39.6
Southern willow scrub	1.9
Mule fat scrub	0.2
Disturbed	0.2
TOTAL	41.9

Subunit 2-2c is the third largest PMA 2 subunit. Within PMA 2, this subunit ranks second in priority for implementing management actions. This subunit is dominated by Diegan coastal sage. This scrub community supports Otay tarplant, snake cholla, and the federally threatened coastal California gnatcatcher. An area of southern willow scrub is also present. No covered species were found in the southern willow scrub habitat.

6.2.7.2 Management Issues

Management issues for biological resources in subunit 2-2c include weeding to reduce edge effects for narrow endemics and monitoring of trail use to determine if recreational activities are impacting covered species. Periodic thatch removal in the Otay tarplant habitat area is also recommended to ensure the long-term persistence of this population of approximately 2,500 plants.

Over the long term, snake cholla can be covered by the canopy of adjacent native species and this may cause the slow decline of populations due to competition. Long-term management of snake cholla populations may require that surrounding native brush be thinned to reduce competition and the threat of catastrophic fires.

Long-term management of coastal California gnatcatcher habitat may include weeding to reduce the risk of catastrophic fire. Management actions may also require that surrounding native brush, i.e., lemonadeberry, may need to be thinned periodically to ensure that successional changes in the absence of fire do not slowly eliminate gnatcatcher habitat.

Priority management task recommendations in order of importance to be performed as funding becomes available:

- Periodically dethatch dry annual weeds from Otay tarplant populations approximately once every five years as determined by the Habitat Manager and as funding allows.
- Annually monitor trail use adjacent to snake cholla populations to determine if recreational activities are impacting this species. If snake cholla populations are being impacted, the Habitat Manager should evaluate whether trail closures or realignment of trails is appropriate. Any proposed trail closures must be reviewed and coordinated with trail planning efforts within the City.
- Every three to five years the Habitat Manager should assess the need for shrub thinning adjacent to snake cholla populations to ensure that the cactus are not outcompeted by native shrubs over the long term.
- Control weeds as funding allows, primarily mustard and annual grasses, in Diegan coastal sage habitats to maintain habitat quality for coastal California gnatcatcher.
- Every five years, the Habitat Manager should assess the need for selected thinning
 of lemonadeberry shrubs in coastal California gnatcatcher habitat to ensure that
 successional changes, in the absence of fire, do not slowly eliminate habitat for
 these covered bird species.

6.2.8 Subunit 2-2dE

Figure 7k in the Baseline Biological Resources Report shows the locations of biological resources in this subunit (RECON 2004).

6.2.8.1 Summary Description

Table 11 summarizes the area of each habitat type in subunit 2-2dE. No covered species were observed in this subunit.

TABLE 11
VEGETATION COMMUNITIES AND LAND COVER TYPES
SUBUNIT 2-2dE

Vegetation Community or Land Cover Type	Acreage
Coastal sage scrub	2.1
Disturbed	4.7
TOTAL	6.8

Subunit 2-2dE is the eighth largest PMA 2 subunit. This subunit is dominated by Diegan coastal sage scrub and disturbed habitat. No covered species were found in the Diegan coastal sage scrub habitat.

6.2.8.2 Management Issues

Management issues for biological resources in subunit 2-2dE include weeding to reduce edge effects.

Management task to be performed as funding becomes available:

 Control weeds as funding allows, primarily mustard and annual grasses, in Diegan coastal sage scrub and disturbed areas to maintain habitat quality over the long term.

6.2.9 Subunit 2-2dW

Figure 7j in the Baseline Biological Resources Report shows the locations of biological resources in this subunit (RECON 2004).

6.2.9.1 Summary Description

Table 12 summarizes the area of each habitat type in subunit 2-2dW. The following covered species is known to occur in this subunit.

Animals

Coastal California gnatcatcher (MSCP covered species; two locations)

TABLE 12
VEGETATION COMMUNITIES AND LAND COVER TYPES
SUBUNIT 2-2dW

Vegetation Community or Land Cover Type	Acreage
Coastal sage scrub	6.3
Disturbed	0.8
TOTAL	7.1

Subunit 2-2dW is the seventh largest PMA 2 subunit. Within PMA 2, this subunit ranks seventh in priority for implementing management actions. This subunit is dominated by Diegan coastal sage and disturbed habitat. No covered species were found in the Diegan coastal sage scrub habitat.

6.2.9.2 Management Issues

Long-term management of coastal California gnatcatcher habitat in subunit 2-2dW may include weeding to reduce the risk of catastrophic fire. Management actions may also require that surrounding native brush, i.e., lemonadeberry, may need to be thinned periodically to ensure that successional changes in the absence of fire do not slowly eliminate gnatcatcher habitat.

Management tasks in order of importance to be performed as funding becomes available:

- Control weeds as funding allows, primarily mustard and annual grasses, in Diegan coastal sage scrub habitats to maintain habitat quality for coastal California gnatcatcher.
- Every five years, the Habitat Manager should assess the need for selected thinning
 of lemonadeberry shrubs in coastal California gnatcatcher habitat to ensure that
 successional changes, in the absence of fire, do not slowly eliminate habitat for
 these covered bird species.

7.0 SPECIES-SPECIFIC DIRECTIVES

7.1 Management Issues and Monitoring of MSCP-Covered Species

Each covered species has specific management directives within the MSCP Preserve system. Table 13 provides an overview of management and monitoring activities for covered species. These activities are recommended to be implemented as funding is available. This summary is based on Table 3-5 of the MSCP Subregional Plan contained in Appendix A of the City of Chula Vista Subarea Plan (City of Chula Vista 2003). As described in Section 7.3.1 of the Subarea Plan, the baseline biological surveys in the Central City PMA were intended to pay particular attention to potential locations of

TABLE 13 SPECIES-SPECIFIC DIRECTIVES

Otay tarplant (Deinandra conjugens)

Otay tarplant is a federally listed threatened and state listed endangered species. This species is on the list of narrow endemics, which requires jurisdictions to specify and implement measures in their Subarea plans to avoid or minimize impacts to all populations.

MSCP Conditions of Coverage

Area-specific management directives must include specific measures for monitoring of populations and adaptive management of preserves, taking into consideration the extreme population fluctuations from year to year, and specific measures to protect against detrimental edge effects to this species.

Baseline Biological Survey Summary

During rare plant surveys in 2003, RECON recorded 2,500 Otay tarplants occurring in the grassland and open coastal sage scrub habitats on subunit 2-2c.

Management

Otay tarplant is threatened by invasion of non-native annual grasses and herbs. Otay tarplant is somewhat tolerant of weed competition, but over time the populations are likely to decline without implementation of weed control measures. Control of non-native weeds is recommended for the populations of Otay tarplant. It is recommended that a weeding program be conducted on a three-to five-year rotation, at the discretion of the Habitat Manager and as funding is available. Currently, the competitive effects of these weedy species are impacting Otay tarplant. These effects likely include direct competition for light and water, particularly in the seedling and early rosette stage, when the plants have a short stature and can easily be covered by weedy species (Dodero pers. obs.). Competition for water can be intensified in dry rainfall years when moisture supplies are limited. In weedy sites, Otay tarplant population numbers may be depressed even further in dry years, than would be the case than in a less weedy environment. In addition to direct competitive effects, in many instances, the weedy thatch material can completely cover the ground in tarplant habitat that naturally would be more open. The weedy thatch reduces or eliminates open ground that is essential for pollinators to nest in.

An effective method of weed management in the Otay tarplant habitat area can include periodic thatch removal to decrease competition from weed species. Another method that can be used, at the discretion of the Habitat Manager, is to increase the number of individuals in a declining population through the implementation of a seed-bulking program. Seed bulking entails growing plants in cultivation to increase the amount of seed available for restoration or enhancement purposes. In the case of Otay tarplant, the implementation of weed control efforts, such as thatch removal, will likely be sufficient to allow declining populations to rebound from existing seedbanks.

Monitoring

The distribution and abundance of Otay tarplant should be measured both qualitatively and quantitatively within the Preserve. A qualified biologist with experience identifying Otay tarplant and native grassland habitat restoration should conduct the long-term biological monitoring.

Otay tarplant (Deinandra conjugens)

Qualitative: Permanent reference points should be established within the Preserve at three to five of the representative sites with high-density Otay tarplant populations identified in the baseline biological resources report and at the discretion of the Habitat Manager. The reference sites should be field-surveyed using GPS equipment and a permanent marker, such as stake or a sign, should identify each reference site. Photographs of the reference Otay tarplant populations should be taken annually, at approximately the same time of year and from the same aspect.

Qualitative monitoring of the Otay tarplant will include a photodocumentation survey conducted every five years in late spring/early summer and will be timed to coincide with the peak flowering period of the Otay tarplant (May to June). The focus of these surveys is to identify weed invasion and competition and ascertain, at the discretion of the Habitat Manager, if dethatching and weed management actions are appropriate. The results of this qualitative survey should be contained in that year's annual report.

Quantitative: The distribution and abundance of Otay tarplant should be measured quantitatively at least once every five years. A quantitative survey should be conducted in the first rainfall year that is at least 70 percent of the historic average. If none of five years meet the rainfall criterion, then the survey should be conducted in year five. An initial quantitative survey should be conducted in the first year that meets the rainfall criterion. The official baseline population abundance and coverage data, collected for the baseline biological survey, will be used to compare future years and determine when and what adaptive management measures should be taken.

The quantitative survey should use field GPS equipment to map the aerial coverage of Otay tarplant in each subunit. The survey will also include an estimate of the relative cover of other native and weed plant species present. The results of this quantitative survey should be reported in that year's annual report and compare the relative cover of the survey year to the official baseline coverage.

Snake cholla (Cylindropuntia californica var. californica)

Snake cholla is on the list of narrow endemics, which requires jurisdictions to specify and implement measures in their Subarea plans to avoid or minimize impacts to all populations.

MSCP Conditions of Coverage

Area-specific management directives must include specific measures to protect against detrimental edge effects to this species, and promote translocation opportunity where appropriate.

Baseline Biological Survey Summary

During rare plant surveys in 2003, RECON recorded a few individuals scattered throughout the Diegan coastal sage scrub in subunits 2-1a, 2-1b (eight individuals), 2-2aN (two individuals), 2-2b, 2-2c, and 2-2dW.

Management

The populations of snake cholla in PMA 2 frequently occur adjacent to unauthorized bike and walking trails in open maritime succulent scrub and Diegan coastal sage scrub. When located next to unauthorized trails, the use of brush piles may be effective at redirecting bicycles and foot traffic. Planting of additional native plant species to redirect recreational activities should only be done where the plantings of shrubs will not cause competition with the snake cholla. Over the long term, snake cholla can be covered by associated native species and this may cause the slow decline of populations due to competition. Long-term management of snake cholla populations may require that surrounding native brush be thinned to reduce competition and the threat of catastrophic fires that may eliminate snake cholla populations if the fires are of sufficient intensity to kill both stems and roots. Previous snake cholla translocation and propagation efforts in PMA 2 in Rancho Del Rey SPA III (RECON 2002) have been effective in minimizing development impacts and similar propagation efforts can be used to increase population densities in areas where the species is in decline as determined by the Habitat Manager.

Monitoring

The distribution and abundance of snake cholla should be measured both qualitatively and quantitatively within the Preserve. A qualified biologist with experience identifying snake cholla should conduct the long-term biological monitoring.

Qualitative: Permanent reference points should be established within the Preserve at representative sites identified in the baseline biological resources report. Choosing sites where snake cholla occurs adjacent to trails would be particularly useful in tracking the status of the population, as well as trail widening.

Snake cholla (Cylindropuntia californica var. californica)

Qualitative monitoring of the snake cholla will include one photodocumentation survey conducted any time of the year, once every five years. The focus of these surveys is to identify whether the shrub cover is covering the snake cholla (i.e., restricting the snake cholla's access to sunlight) and if trails are widening adjacent to snake cholla populations. This will aid in determining if shrub thinning and/or trail maintenance management actions are needed. The results of this qualitative survey should be contained in that year's annual report.

Quantitative: The distribution and abundance of snake cholla should be measured quantitatively at least once every five years. The official baseline population abundance and coverage data, collected for the baseline biological survey, will be used to compare future years and determine when and what adaptive management measures should be taken.

The quantitative survey should use field GPS equipment to map the aerial coverage of snake cholla. The survey will also include an estimate of the relative cover of other native and weed plant species present. The results of this quantitative survey should be reported in that year's annual report and compared to population numbers with the baseline data.

San Diego barrel cactus (Ferocactus viridescens var. viridescens)

San Diego barrel cactus is an MSCP covered species. In PMA 2, San Diego barrel cactus is typically found on dry hills within open coastal sage scrub or maritime succulent scrub communities.

MSCP Conditions of Coverage

Area-specific management directives must include specific measures to protect against detrimental edge effects, unauthorized collection, and include appropriate fire management/control practices to protect against a too-frequent fire cycle.

Baseline Biological Survey Summary

During rare plant surveys in 2003, RECON recorded a total of 35 San Diego barrel cactus individuals present in the maritime succulent scrub and coastal sage scrub on subunit 2-1b.

Management

Area-specific management directives must include measures to protect this species from edge effects, unauthorized collection, and include appropriate fire management and control. Primary management for this species is periodic monitoring to determine whether weed control measures are required to enhance habitat quality. Over the long term, San Diego barrel cactus can be covered by associated native species and this may cause the slow decline of populations due to competition. Long-term management of San Diego barrel cactus populations may require that surrounding native brush be thinned to reduce competition and the threat of catastrophic fires.

Monitoring

The distribution and abundance of coast barrel cactus should be measured both qualitatively and quantitatively within the Preserve.

Qualitative: Permanent reference points should be established within the Preserve at three to five of the representative sites identified in the baseline biological resources report at the discretion of the Habitat Manager. Choosing sites where coast barrel cactus occurs adjacent to trails would be particularly useful in tracking the status of the population as well as trail widening.

Qualitative monitoring of the coast barrel cactus will include one survey conducted any time of the year, once very five years. The focus of these surveys is to identify whether the shrub cover is covering the San Diego barrel cactus (i.e., restricting the cactus' access to sunlight) and if trails are widening adjacent to San Diego barrel cactus populations. This will aid in determining if shrub thinning and/or trail maintenance management actions are needed. The results of this qualitative survey should be contained in that year's annual report.

San Diego barrel cactus (Ferocactus viridescens var. viridescens)

Quantitative: The distribution and abundance of coast barrel cactus should be measured quantitatively at least once every five years. The official baseline population abundance and coverage data, collected for the baseline biological survey, will be used to compare future years and determine when and what adaptive management measures should be taken.

The quantitative survey should use field GPS equipment to map the aerial coverage of coast barrel cactus. The survey will also include an estimate of the relative cover of other native and weed plant species present. The results of this quantitative survey should be reported in that year's annual report and compared to population numbers with the baseline data.

Belding's orange-throated whiptail (Cnemidophorus hyperythrus beldingi)

Belding's orange-throated whiptail is a CDFG species of concern and is covered under the MSCP. Suitable habitat to support the species is present throughout PMA 2.

MSCP Conditions of Coverage

Area-specific management directives must address edge effects.

Baseline Biological Survey Summary

During RECON surveys in 2003, one Belding's orange-throated whiptail was observed in subunit 2-2aN.

Management

Management for Belding's orange-throated whiptail on the PMA will consist of monitoring efforts, maintaining existing potential habitat, encouraging habitat inhabited by prey species, and maintaining linkages to off-site habitat. Belding's orange-throated whiptail's preferred prey species is termites, and areas where this prey would be present, such as in woodpiles and sticks and leaf litter should be left undisturbed or disturbance should be minimized by other management actions such as weed control efforts. When budgets allow, populations near development should be monitored for trends that might change due to edge effects such as domestic pets, exotic plants, and invasive ants (USGS and San Diego State University [SDSU] 2001).

Monitoring

Whenever qualified biologists are working within the Preserve, they should record incidental sightings of Belding's orange-throated whiptail and hand-map the location of that sighting. Those sightings should be reported in the annual report as a list of observed sensitive species.

San Diego horned lizard (Phyrnosoma coronatum blainvillii)

San Diego horned lizard is a CDFG species of concern and is covered under the MSCP. The San Diego horned lizard occurs primarily in coastal sage scrub habitat.

MSCP Conditions of Coverage

Area-specific management directives must include specific measures to maintain native ant species, discourage the Argentine ant, and protect against detrimental edge effects to this species.

Baseline Biological Survey Summary

During RECON surveys in 2003, San Diego horned lizard sign was detected in subunit 2-2aN.

Management

Management for this species will include maintaining the existing suitable habitat. Based on the small number of observations it is likely that this species is in decline in the Central City Preserve, including PMA 2. The widespread introduction of non-native Argentine ants that displace the native ants has caused the decline of this species throughout the urbanized portions of coastal San Diego County. In addition, predation by domestic pets (i.e., cats), collection for pets, and losses caused by recreational activities such as mountain biking have also contributed to population declines. Within the Preserve, irrigation should be minimized and trash removed in order to discourage Argentine ants.

The Center for the Reproduction of Endangered Species (CRES) has been monitoring the San Diego horned lizard for the past six years and has identified biological differences in horned lizards that inhabit disturbed habitat types. Horned lizards that inhabit disturbed habitats have a smaller body size and larger home range with lower plant diversity than those lizards found in pristine coastal sage scrub habitats (Zoological Society of San Diego 2001). This species tends to occur along roadsides, near thick vegetation. It is recommended that new trails should not be created where the species is known to occur (USGS and SDSU 2001). In addition, educational signage should be placed at appropriate locations in the preserve indicating the sensitivity of the animal, discouraging its removal as a pet, and discouraging pet owners from allowing their pets to roam free in the open space.

Monitoring

Whenever qualified biologists are working within the Preserve, they should record incidental sightings of San Diego horned lizard and hand-map the location of that sighting. Those sightings should be reported in the annual report as a list of observed sensitive species.

Coastal California gnatcatcher (Polioptila californica californica)

The coastal California gnatcatcher is federally listed as threatened, a CDFG species of special concern, and an MSCP covered species. The coastal California gnatcatcher typically occurs in or near sage scrub and prefers habitat dominated by California sagebrush. The bird also uses chaparral, grassland, and riparian woodland habitats where they occur adjacent to sage scrub.

MSCP Conditions of Coverage

Area-specific management directives must include specific measures to reduce edge effects and minimize disturbance during the nesting period, fire protection measures to reduce the potential for habitat degradation due to unplanned fire, and management measures to maintain or improve habitat quality including vegetation structure.

Baseline Biological Survey Summary

A total of 29 locations were identified during the current surveys. Three gnatcatcher locations were observed in subunit 2-1a; one of which includes a pair exhibiting nesting behavior (i.e., carrying nesting material). Thirteen gnatcatcher locations were identified in subunit 2-1b; four of which include a pair exhibiting nesting behavior. Two coastal California gnatcatcher locations were observed in subunit 2-1c, one of which includes a pair exhibiting nesting behavior. One gnatcatcher location was identified in subunit 2-2aN. Three gnatcatcher locations were identified in subunit 2-2b. Five gnatcatcher locations were mapped in subunit 2-2dW.

Management

MSCP management directives for this species include; measures to reduce and minimize disturbance to habitat during the nesting period between February 15 to August 15, and fire protection measures to reduce the potential of habitat degradation and conversion due to unplanned fires. Areas containing high value gnatcatcher habitat, i.e., maritime succulent scrub and California sagebrush-dominated Diegan coastal sage scrub, are priority conservation areas. Management measures to maintain or improve habitat quality of high value conserved habitat are also required by the management directives for this species.

It is recommended that suitable habitat in PMA 2 be monitored for coastal California gnatcatcher to determine the long-term status of the species, and the appropriate areas of habitat to be maintained or enhanced through weed control, if necessary. Occupied gnatcatcher areas should be monitored for the presence of brown-headed cowbirds (*Molothrus ater*), to prevent broodparasitism.

Threats to coastal California gnatcatcher habitat are primarily from weed invasion, particularly by black mustard. Mustard is invading to varying extent Diegan coastal sage and maritime succulent habitat in PMA 2. This weed invasion makes these communities more susceptible to repeated fires that can change their structure and diversity. High priority should be given to controlling mustard invasions in gnatcatcher habitat.

Coastal California gnatcatcher (Polioptila californica californica)

Another management issue is the successional changes that occur in these habitats in the absence of fire. Over time, large shrubs, primarily lemonadeberry (*Rhus integrfolia*), tend to cover slopes completely to the exclusion of other shrub species. This is especially evident on north facing slopes. This domination by a single plant species reduces the suitability of habitat for the gnatcatcher by decreasing the plant and insect diversity that the birds need to survive. Every five years, the Habitat Manager should survey large shrub cover (i.e., lemonadeberry) in the PMA to determine if weeding is necessary to improve habitat quality and diversity for the gnatcatcher. Since prescribed fire is not likely to be used in canyon adjacent to houses, at the discretion of the Habitat Manager, a shrub-thinning program may be implemented. Trimming large shrubs by hand would minimize disturbance of adjacent habitat. This shrub material can be removed from the site or used in adjacent Preserve areas as wildlife habitat.

Monitoring

The distribution and abundance of coastal California gnatcatcher should be measured quantitatively within the Preserve. A qualified biologist holding a valid U.S. Fish and Wildlife Service 10(a)(1)(A) recovery permit should conduct the long-term biological monitoring. The results of the 2003 focused surveys conducted by RECON and reported in the baseline biological resources report will constitute the baseline abundance of coastal California gnatcatchers in the Preserve.

Quantitative: Quantitative sampling for coastal California gnatcatcher will focus on suitable coastal sage scrub habitat in the Preserve. Every five years, a single survey will be conducted during the month of February to maximize the potential for detection. The survey should be conducted only during optimal weather conditions. The results of this quantitative survey should be reported in the annual report and compare the results with the official baseline data.

Cooper's hawk (Accipiter cooperii)

The Cooper's hawk is a CDFG species of special concern and an MSCP covered species. This hawk mainly breeds in oak riparian woodlands and on rare occasions may also use eucalyptus trees (Unitt 1984).

MSCP Conditions of Coverage

Area-specific management directives must include 300-foot impact avoidance areas around active nests.

Baseline Biological Survey Summary

During RECON surveys in 2003, Cooper's hawks were observed in subunits 2-2b, 2-2c, 2-2aN, and 2-2b, including evidence of nesting in subunits 2-1b and 2-2aN.

Management

Management for Cooper's hawk includes general Preserve maintenance in riparian areas, such as weed removal, to maintain habitat quality for this species.

Monitoring

Whenever qualified biologists are working within the Preserve, they should record incidental sightings of Cooper's hawk and hand-map the location of that sighting. Those sightings should be reported in the annual report as a list of observed sensitive species.

Coastal cactus wren (Campylorhynchus brunneicapillus couesi)

The coastal cactus wren is a state species of special concern and an MSCP covered species. This species uses habitat containing coast cholla patches.

MSCP Conditions of Coverage

Area-specific management directives must include restoration of maritime succulent scrub habitat, including propagation of cactus patches, active/adaptive management of cactus wren habitat, monitoring of populations within preserves, and specific measures to reduce or eliminate detrimental edge effects. No clearing of occupied habitat may occur from the period February 15 through August 15.

Baseline Biological Survey Summary

A coastal cactus wren and nest were observed in the coastal sage scrub in subunit 2-1b.

Management

Management of cactus wren habitat may include weeding to reduce the risk of catastrophic fire, management of maritime succulent scrub habitat, including propagation of and enlargement of cholla patches, and monitoring of populations within the Preserve and specific measures to reduce or eliminate detrimental edge effects. It is recommended that a weeding program be implemented on a three- to five-year rotation, at the discretion of the Habitat Manager and as funding becomes available.

Monitoring

Whenever qualified biologists are working within the Preserve, they should record incidental sightings of coastal cactus wren and hand-map the location of that sighting. Those sightings should be reported in the annual report as a list of observed sensitive species.

Golden eagle (Aquila chrysaetos)

The golden eagle is a CDFG species of special concern, a fully protected species in the state of California, an MSCP covered species, and a species protected under the Bald Eagle Protection Act.

MSCP Conditions of Coverage

Area-specific management directives for areas with nest sites must include measures to avoid human disturbance while the nest is active, including establishing a 4,000-foot disturbance avoidance area within preserve lands. Area-specific management directives also must include monitoring of nest sites to determine use/success.

Baseline Biological Survey Summary

A golden eagle was observed flying and perching in several subunits of PMA 2. It is expected to have been the same individual visiting each subunit.

Management

As this species has a low potential to nest in PMA 2, no specific management directives are recommended. General preserve maintenance, such as weeding and trash removal, will benefit the foraging area for this species.

Monitoring

Whenever qualified biologists are working within the Preserve, they should record incidental sightings of golden eagles and hand-map the location of that sighting. Those sightings should be reported in the annual report as a list of observed sensitive species.

Southern California rufous-crowned sparrow (Aimophila ruficeps canescens)

The southern California rufous-crowned sparrow is a CDFG species of special concern and an MSCP covered species. Southern California rufous-crowned sparrows are year-round residents that can be found in coastal sage scrub that is generally steep and rocky and in grassy areas of coastal sage scrub (Unitt 1984). Southern California rufous-crowned sparrows are also known to inhabit grassland areas that have been created by fire and human disturbance when the grasslands are adjacent to coastal sage scrub (Unitt 1984).

MSCP Conditions of Coverage

Area-specific management directives must include maintenance of dynamic processes, such as fire, to perpetuate some open phases of coastal sage scrub with herbaceous components.

Baseline Biological Survey Summary

During RECON surveys in 2003, a southern California rufous-crowned sparrow was observed in subunit 2-2b.

Management

Under the MSCP approximately 61 percent of potential southern California rufous-crowned sparrow habitat, in addition to 71 percent of mapped localities for the species is conserved. MSCP specific management directives for this species include maintenance of fire processes to perpetuate herbaceous components in open phases of coastal sage scrub.

The southern California rufous-crowned sparrow is tolerant of edge effects, small habitat patches, low shrub volume, and short-term habitat disturbance (City of San Diego 1998b). Management for the southern California rufous-crowned sparrow should be directed at maintaining the native herbaceous component within the sparrow's habitat, either by prescribed burns or manual methods such as dethatching of grasslands or shrub thinning along the grassland costal sage scrub interface. It is recommended that a weeding program be implemented on a three- to five-year rotation, at the discretion of the Habitat Manager and as funding becomes available.

Monitoring

Whenever qualified biologists are working within the Preserve, they should record incidental sightings of San Diego rufous-crowned sparrow and hand-map the location of that sighting. Those sightings should be reported in the annual report as a list of observed sensitive species.

Northern harrier (Circus cyaneus hudsonius)

The northern harrier is a CDFG species of special concern and an MSCP covered species. This species forages over grassland and coastal sage scrub vegetation.

MSCP Conditions of Coverage

Area-specific management directives must manage agricultural and disturbed lands that become part of the preserve within four miles of nesting habitat to provide foraging habitat; include an impact avoidance area (900-foot or maximum possible within preserve) around active nests; and include measures for maintaining winter foraging habitat in preserve areas.

Baseline Biological Survey Summary

Northern harriers were observed flying over subunit 2-1b.

Management

General preserve maintenance, such as weeding and trash removal, will benefit this species. No specific management directives are recommended.

Monitoring

Whenever qualified biologists are working within the Preserve, they should record incidental sightings of San Diego rufous-crowned sparrow and hand-map the location of that sighting. Those sightings should be reported in the annual report as a list of observed sensitive species.

Southern mule deer (Odocoileus hemionus fuliginata)

The southern mule deer is not a sensitive species, but is covered under the MSCP for its aesthetic and intrinsic value, as the largest native herbivore in the plan area. Mule deer use and modify several different vegetation communities: coastal sage scrub, chaparral and oak woodlands.

MSCP Conditions of Coverage

No conditions for coverage are required for this species. Table 3-5 of the MSCP includes the following notes: Although not considered sensitive, this broadly distributed species has aesthetic and intrinsic values, and is the only large native herbivore in the plan area thereby making it an important species to protect. The criteria used to define core and linkage areas consist of maintaining ecosystem function and processes, including large mammal movement.

Baseline Biological Survey Summary

During RECON surveys in 2003, a southern mule deer was observed in subunit 2-1c.

Management

Approximately 105,000 acres of mule deer habitat is conserved with the MSCP Preserve system (City of San Diego 1997). Under the plan, core and linkage areas were designed to maintain ecosystem function including large animal movement throughout different areas of the preserve system. Wildlife agencies are required to monitor the MSCP Preserve area for changes in ecosystem function and develop adaptive management strategies should the need arise. General management directives for maintaining habitat quality and function, such as weeding and trash removal, will benefit this species.

Monitoring

Whenever qualified biologists are working within the Preserve, they should record incidental sightings of southern mule deer and hand-map the location of that sighting. Those sightings should be reported in the annual report as a list of observed sensitive species.

Narrow Endemic species, and specifically, Otay tarplant. The ASMDs for the Central City Preserve focus on management goals and activities to ensure survival of these important species.

7.2 Management and Monitoring of Other Sensitive Biological Resources

There are several plant and animal species within the Preserve that are considered sensitive, but are not covered by the MSCP. Specific management directives are provided for below. Future surveying and monitoring of all plant and wildlife species discussed below is recommended only as funds become available. Monitoring for these species should include recording incidental sightings by qualified biologists or the Habitat Manager. These sighting locations should be hand-mapped and reported in the annual report as a list of observed sensitive species.

7.2.1 Plants

For most of the sensitive plants present on the Preserve, invasive weeds are the primary threat to the existing populations. These weeds may increase the risk of fire and have detrimental effects to the plants. Vehicular and recreational activity is also a major cause of disturbance to the sensitive resources on the Preserve. Trampling, and destroying the vegetation allows for the exotic weeds to become opportunistic. Redirecting activity to less sensitive areas when possible is recommended, and implementing an aggressive weeding management program to reduce the possibility of destructive fire. These guidelines should be considered when managing the following Priority 2 sensitive resources on the Preserves:

- South coast saltbush This species is tolerant of disturbance including low levels of foot and bicycle traffic. Management for the species should include periodic monitoring every five years to determine the status of populations.
- Long-spined spineflower This annual species would benefit from weed removal efforts to reduce competition with non-native weeds.
- San Diego sand aster This species grows primarily in openings in coastal sage scrub, as well as in disturbed areas. It is likely that this open habitat will be maintained by periodic fires or through vegetation management activities conducted to maintain openings occupied by this species.
- Palmer's grappling hook This annual species grows in clay soils and would benefit from weed removal efforts to reduce competition with non-native weeds
- Golden-spined cereus Over the long term, golden-spined cereus can be covered
 by associated native species and this may cause the slow decline of populations due
 to competition. Long-term management of golden-spined cereus populations may

require that surrounding native brush be thinned to reduce competition and the threat of catastrophic fires.

- Cliff spurge This population is located adjacent to a network of trails. The use of brush piles may be effective at redirecting bicycles and foot traffic. Management for the species should include periodic monitoring every five years to determine the status of populations.
- San Diego County viguiera General Preserve maintenance, such as weeding, will benefit this species.

7.2.2 Wildlife

7.2.2.1 Birds

The following sensitive bird species are found in the Preserve. General maintenance activities such as weeding programs for other species are anticipated to be adequate to maintain habitat quality for these species.

- Sharp-shinned hawk
- White-tailed kite
- Yellow warbler
- Yellow-breasted chat

8.0 BRUSH MANAGEMENT

8.1 Introduction

Brush management is required to be undertaken in areas where urban development interfaces with open space, in order to reduce fire fuel loads and reduce potential fire hazard. In accordance with the City's MSCP Subarea Plan, the City of Chula Vista will develop a brush abatement program that will focus particularly on edges between urban areas and open space Preserve lands.

As stated in Section 7.4.5.1 of the City of Chula Vista MSCP Subarea Plan, brush management for the communities of Bonita Long Canyon, Rancho del Rey, and Terra Nova is funded by Open Space Districts or Landscape Lighting and Maintenance Districts, and the work is contracted by the City. In these communities, Zone 1 brush management extends 30 feet beyond any structure, as required by the Fire Marshal. In addition, if a property line is located more than 30 feet from the structure, 5 to 10 feet of Zone 1 brush management is undertaken outside the property line to ensure fire department access to the open space.

The Preserve boundary adjacent to existing communities begins 10 feet beyond property lines. Therefore, in most cases Zone 1 brush management activity will be accomplished

outside Preserve boundaries. Zone 2 activities are limited to the maximum extent practicable, as determined by the Fire Marshal, in order to reduce encroachment into the Preserve. Zone 3 does not apply to existing communities.

Zone 2 brush management activities are recommended within 30 feet from the Zone 1 limit. Vegetation removal and thinning should reduce the vegetation density to approximately 50 percent total cover. These recommendations should be evaluated on a case-by-case basis by the Fire Marshal.

8.2 PMA 2 Brush Management Analysis

Brush management issues will vary by slope aspect. On south-facing slopes vegetation within PMA 2 tends to be dominated by Diegan coastal sage scrub and maritime succulent scrub. On south-facing slopes these communities will tend to be more open than vegetation communities on north-facing slopes. The fuel loads will, in general, be lower on these south-facing slopes and present less of a fire hazard. Species that dominate on south-facing aspects will include California sagebrush, jojoba, San Diego County viguiera along with various cactus species and other succulents. South-facing slopes are more likely to support sensitive or covered species than dense north-facing slopes. Covered species such as snake cholla and San Diego barrel cactus are commonly found on south-facing slopes within PMA 2.

On north-facing slopes within PMA 2, the vegetation tends to be far more dense than on south-facing slopes In general, north-facing slopes will have higher fuel loads and present a greater fire hazard. Species that dominate on north-facing slopes tend to be larger shrubs and small trees, particularly lemonadeberry and toyon. These species will likely need to be thinned to achieve the desired fuel loads, under the brush management guidelines for Zones 1 and 2. Because north-facing slopes naturally have better moisture conditions than south-facing slopes, vegetation growth is going to be faster on north slopes and therefore, more frequent brush management is likely to be needed there.

To reduce the long-term costs of brush management within the Preserve, the Habitat Manager should evaluate the Zone 1 and 2 areas to determine if replacement planting with non-flammable or low flammability native species is appropriate. These replacement plantings are intended to replace high fire risk shrubs that have been removed by brush management activities with low flammability species and to maintain functional wildlife habitat. If feasible, all replacement native plantings should be from seed stock or cuttings that are collected within approximately 15 miles of the area, to ensure that the local native species genetic pool is maintained.

On north-facing slopes in particular, after larger trees and shrubs are thinned or cleared, dormant native species may begin growing during the first and subsequent rainy seasons. Grasses and native bulb species may become active after competition from large shrubs is reduced. In addition, weedy species, such as mustard, may start to infill

areas that have been thinned. The Habitat Manager should evaluate the need for followup weed control after thinning, as funding allows, and to the extent feasible, should encourage the growth of low statured native grasses, herbs, and succulents.

On north-facing slopes native bunchgrasses are excellent for replacement of higher flammability shrubs. Selected species that are appropriate for south-facing slopes may also be used on north-facing slopes, at the discretion of the Habitat Manager. The following species can be used for replacement plantings:

- Purple needlegrass (Nasella pulchra)
- Melic grass (Melica imperfecta)
- Foothill needlegrass (Nasella lepida)
- Blue-eyed grass (Sisyrinchium bellum)
- Bladderpod (*Isomeris arborea*)
- Coast cholla (Cylindropuntia prolifera)
- Chalk lettuce (*Dudleya pulverulenta*)
- Lady fingers (*Dudleya edulis*)
- Jojoba (Simmondsia chinensis)

On south-facing slopes, cacti and succulents are excellent for replacement of higher flammability shrubs. In addition, selected shrub species that are either low or slow growing can also be used at the discretion of the Habitat Manager. The following species can be used for replacement plantings:

- Coast cholla (*Cylindopuntia prolifera*)
- Shore cactus (*Cylindopuntia littoralis*)
- Snake cholla (Cylindopuntia californica var. californica)
- Mojave yucca (Yucca schidigera)
- San Diego barrel cactus (Ferocactus viridescens)
- Chalk lettuce (*Dudleya pulverulenta*)
- Lady fingers (*Dudleya edulis*)
- Fish-hook cactus (Mamillaria dioica)
- Golden-spined cereus (Bergerocactus emoryi)
- Cliff spurge (*Euphorbia misera*)
- San Diego bursage (Ambrosia chenopodifolia)
- San Diego County viguiera (Viguiera laciniata)
- Jojoba (Simmondsia chinensis)

8.3 Guidelines for Sensitive Species Avoidance

The Habitat Manager should follow the guidelines listed below for sensitive species when conducting brush management activities within the Preserve:

The Habitat Manager should assess the potential for covered and sensitive species
to be impacted by brush management activities. The Baseline Biological Resources
Report, and subsequent monitoring survey reports, should be reviewed to determine
if sensitive species are known in the vicinity of the brush management area.

- 2. The Habitat Manager should field check the site prior to any clearing and thinning of vegetation to verify that covered and sensitive species have not moved into the area since the baseline surveys were completed.
- 3. If the Habitat Manager determines that covered or sensitive species are located in or adjacent to the proposed brush management area and may be impacted, then the Habitat Manager will develop site-specific minimization measures, such as focusing clearing and/or thinning efforts on the non-covered species. When implementing brush management actions, the goal within the Preserve is to maintain functional habitat while reducing fuel loads to levels recommended by the Fire Marshal.

8.4 Guidelines for Maintenance in Brush Management Areas

The following are management criteria and habitat maintenance and monitoring standards for the brush management areas of PMA 2. These criteria have been incorporated into these ASMDs in order to assure that long-term habitat values are maintained within the Preserve adjacent to development where concerns for wildfire safety require management of fuel loadings.

- All brush management activities within the Preserve should be conducted in accordance with the provisions of the City's MSCP Subarea Pan in order to avoid impacts to listed species while maintaining the City's fire safety brush management criteria (see Section 7.4.4 of the Subarea Plan).
- Minimize disturbance of native herbaceous and succulent vegetation within the brush management areas.
- No disturbance of surface soils, rocks, lichens, mosses, or other cryptogams should occur within the brush management areas.
- Brush management activities should be scheduled for the summer and fall, outside
 the rainy season and growing season when soils and herbaceous growth are more
 easily impacted and wildlife breeding activity is under way.
- The Habitat Manager should clearly flag shrubs for removal or thinning prior to the fuel reduction activity, and only marked shrubs should be removed or thinned.
- The Habitat Manager should mark shrubs for removal and thinning in such a way as to maintain the maximum allowable shrub cover under City of Chula Vista MSCP Subarea Plan guidelines in Section 7.4.4.
- The Habitat Manager should mark shrubs for removal and thinning in such a way as to maintain the maximum possible shrub species diversity.

- The Habitat Manager should mark shrubs for removal and thinning in such a way as to maintain known nesting sites for the coastal California gnatcatcher and other sensitive species.
- The Habitat Manager should minimize the frequency of future removal requirements by eliminating large, fast-growing individual plants near structures and encouraging a natural vegetation change from coastal sage scrub to maritime succulent scrub, wherever appropriate.

9.0 TRAILS AND ACCESS

The following Priority 1 management directives from Section 7.5.3 of the MSCP Subarea Plan provide guidance in monitoring and managing trails and subunit access.

- Develop all new recreation facilities in or adjacent to the Preserve consistent with the adjacency guidelines found in Section 7.5.2 of the MSCP Subarea Plan.
- Locate trails, view overlooks, and staging areas in the least sensitive areas of the
 Preserve, particularly away from known locations of narrow endemic species. Locate
 trails along the edges of urban land uses adjacent to the Preserve, or the seam
 between land uses (e.g., agriculture/habitat) and follow existing dirt roads as much
 as possible rather than entering habitat or wildlife movement areas. Avoid locating
 trails between two different habitat types due to the typically heightened resource
 sensitivity in those locations.
- In general, avoid paving trails unless management and monitoring evidence shows that paving is warranted, and will not significantly impact any sensitive species or habitat covered under the City's MSCP Subarea Plan. Clearly demarcate and monitor trails for degradation and off-trail access and use. Provide trail repair/maintenance as needed. Undertake measures to counter the effects of trail erosion including the use of stone or wood crossjoints, edge plantings of native grasses, and mulching of the trail.
- Minimize trail widths to reduce impacts to critical resources. To the maximum extent
 practicable, do not locate new trails wider than four feet in core Preserve areas or
 wildlife corridors. Where trails are planned in concert with sewer or water utility
 easements, the trail width should consider the easement requirements for the utility.
 Trails should not be encouraged within SDG&E easements. Provide trail fences or
 other barriers at strategic locations when protection of sensitive resources is
 required.
- Limit the extent and location of equestrian trails to the less sensitive areas of the Preserve. Locate staging areas for equestrian uses at a sufficient distance (e.g., 300

to 500 feet) from areas with riparian and scrub habitats to ensure that the biological values of the Preserve are not impaired.

- Limit the access to the Preserves through signage, fencing, or other appropriate barriers. The number of access points should also be limited as a means to increase Preserve management efficiency. The access points may be coordinated with cul-desacs or parking areas.
- Provide sufficient signage to clearly identify public access to the Preserve. Barriers such as vegetation, rocks/boulders, or fencing may be necessary to protect highly sensitive areas. Use an appropriate type of barrier based on location, setting, and use. For example, use chain link or cattle wire to direct wildlife movement, and natural rocks/boulders or split-rail fencing to direct public access away from sensitive areas. Lands acquired through mitigation may preclude public access in order to satisfy mitigation requirements.
- Off-road-vehicle activity is an incompatible use in the Preserve and should be prohibited.
- Restore areas disturbed by off-road vehicles to native habitat where possible or critical, or allow vegetation to regenerate.

9.1 Existing Trails

Existing trails throughout the PMA 2 open space are made up of narrow footpaths; wide trails used by bicycle and horseback riders; SDG&E easement access roads; and water, sewer, storm drain, and desiltation basin access roads (Figure 5). Public use of the trails on PMA 2 consist of primarily passive activities, such as jogging, hiking, bicycling, horseback riding, nature appreciation, and wildlife watching. City departments, San Diego Water Department, and SDG&E use some of the trails as access roads for utility maintenance.

9.2 Trail Monitoring

Trail monitoring is extremely important in evaluating environmental impacts resulting from a variety of uses on the trails. Some activities will impact the integrity of the trails more so than others, and will need to be actively monitored. Impacts from foot and bicycle traffic along trails should be monitored in areas adjacent to narrow endemic plant populations including Otay tarplant and snake cholla.

9.3 Trail Maintenance, Rerouting, and Decommissioning

There are a number of variables that contribute to trail construction and maintenance. The location of the trail, soil type, adjacent biological resources, and trail usage all contribute to its unique needs. There are general guidelines that, when adhered to, can



Existing Trail Recommended for Evaluation of Possible

Closure

PMA Subunits



FIGURE 5 Preserve Management Area 2 Trails greatly reduce or prevent trail degradation and impacts to resources, and minimize maintenance expenses.

The existing trails recommended for evaluation for rerouting or decommissioning are shown on Figure 5. The factors considered for this recommendation include trail redundancy or adjacency to a population of MSCP covered species. If decommissioning a particular trail adjacent to sensitive resources is impracticable, the Habitat Manager should pursue barrier options, such as installing fencing around the sensitive resource. Access roads for utility maintenance must remain open.

As an adaptive management strategy, the Habitat Manager should periodically (i.e., every three to five years, as funding is available) evaluate trails for possible rerouting or decommissioning. Any proposed trail closures must be reviewed and coordinated with trail planning efforts in the City.

10.0 COMPATIBLE USES

The three following land uses and activities are considered compatible with the biological objectives of the Chula Vista MSCP Subarea Plan (City of Chula Vista 2003) and will be allowed within the PMA. These compatible uses are based on Section 6.2 of the MSCP Subarea Plan (City of Chula Vista 2003) and are modified to be site-specific to PMA 2.

10.1 Public Access and Recreation

Recreational activities consistent with the goals of the MSCP Subregional Plan and Section 6.2 of the Chula Vista MSCP Subarea Plan and permitted within the PMA are as follows.

- 1. Limited public access and passive recreation are permitted uses within the PMA. Trails are permitted pursuant to and consistent with the provisions of Section 6.3.2 of the Chula Vista MSCP Subarea Plan. Access points, new trails and facilities, and control of public access will be consistent with the City Planning Component Framework Management Plan (Section 7.5 of the Subarea Plan; City of Chula Vista 2003) and the area-specific management directives. The Appropriate Managing Entity, as defined by the Subarea Plan (i.e., the City or the Habitat Manager, is authorized to close selected areas of the Preserve to public use, temporarily or permanently, if public access has resulted in or is expected to result in significant negative impact to sensitive species. Closures to public access may also occur during breeding seasons, if deemed necessary by the Appropriate Managing Entity.
- 2. Litter and trash removal, maintenance, repair, refurbishment, and replacement of structures in existing locations, trails, and roads are allowed as needed. These activities will be provided through PMA management programs identified in the Subarea Plan.

- 3. In order to allow passive recreational opportunities for the public, and ensure continued habitat values, riding and hiking trails will be allowed within the PMA only when consistent with Section 7.5.3 of the MSCP Subarea Plan. Passive recreation includes hiking, bird watching, and, under specified locations identified in approved projects and/or area-specific management plans, mountain biking and horseback riding. Equestrian use, hiking, and bicycles may be allowed when in accordance with the Subarea Plan as determined by the Appropriate Managing Entity.
- 4. Some areas of the PMA may remain in private ownership. The owners of these areas may fence these areas of the PMA to deter trespassing with appropriate City permits, if applicable. Any new fencing on private or public PMA lands must not significantly adversely affect the full functioning of the PMA and must not significantly impede wildlife movement.
- 5. The public access to finger canyons will be limited through fencing or other appropriate barriers and signage.

10.2 Preserve Management, Scientific, and Biological Activities

All scientific research related to habitat conservation, monitoring, and habitat restoration and enhancement activities are permitted within the PMA, subject to approval by the City and/or Appropriate Managing Entity, as applicable, including obtaining any necessary permits. All such activities must be consistent with the MSCP Subarea Plan. This includes any conditions associated with 401 certifications, U.S. Army Corps of Engineers 404 permits, State of California 1600 permits, or other resource conservation permits. In addition, reasonable access will be provided to the Wildlife Agencies for the purposes of monitoring species and habitat and evaluating compliance with the permit.

Any take resulting from management and/or scientific activities undertaken pursuant to Section 7.0 of the MSCP Subarea Plan, including Section 7.5—City Planning Component Framework Management Plan—and the Otay Ranch RMP (Appendices D, E, and/or F), and/or pursuant to area-specific management directives prepared pursuant to this Subarea Plan, will be authorized by the Take Authorizations. All of the above activities should be carried out under a regional program implemented by the Wildlife Agencies, City of Chula Vista, or Habitat Manager.

10.3 Emergency, Safety, and Police Services

The interface between current and future urban development and the PMA requires increased coordination between the PMA managers and agencies responsible for public safety and enforcement of immigration laws. The PMA must accommodate access for emergency response, fire control and management, and enforcement of immigration laws.

All law enforcement agencies will be allowed access to the PMA as necessary, to enforce the law. All medical, rescue, and other emergency agencies are allowed access to the PMA to carry out operations necessary to the health, safety, and welfare of the public. In PMA areas managed by the City or the City's authorized representative, the City should allow emergency repairs to infrastructure to be made by the involved agency, consistent with normal practices and with federal and state take authorization in conformance with existing federal and state laws.

If permanent damage is caused to PMA habitat, due directly to the action(s) of City emergency crews, the City will revegetate disturbed and/or destroyed habitat or will mitigate pursuant to the MSCP Subarea Plan. Impacts will be quantified by the Habitat Manager. Law enforcement and fire control agencies, the National Guard, the Immigration and Naturalization Service (INS), the Border Patrol, and organizations and agencies operating within the PMA are subject to all applicable requirements of federal and state law. The MSCP Subregional Plan and the Subarea Plan will create no additional permit requirements beyond those of existing federal and state law for the activities of these agencies.

11.0 ADMINISTRATION AND MANAGEMENT STRUCTURE

11.1 Adaptive Management

Adaptive management strategies need to be developed by the Habitat Manager and used to deal with inevitable successional changes in the absence of fire, climate change, and for unforeseen circumstances. Adaptive management can include management/control of selected native species, particularly lemonadeberry, so that this large shrub species does not become overly dominant.

Because the PMA is within urban Chula Vista, the biological resources will need to be actively managed to ensure the long-term persistence of covered species. Research has shown species diversity in fragmented habitat patches decreases with time (Soule et al. 1988 and 1992). Observation of canyon systems in the San Diego area, over a 30- to 40-year period shows that, in the absence of active management, that formerly common species that are not tolerant of human-related disturbance will disappear over time (Dodero pers. obs.).

The long-term habitat management challenge will be to adaptively manage the biological resource in a way that maximizes the chances that they will persist. Preserve monitoring efforts are designed to provide the Habitat Manager with the necessary data to detect changes in habitat quality and function over the long-term. Repeat photography, as funding allows, at selected locations within each PMA subunit will be the most cost effective tool for detecting the inevitable changes that will occur as vegetation communities.

Broad goals of adaptive management are:

- Monitor for changes in native vegetation community composition, in particular changes that negatively affect covered species including narrow endemic plants.
- If significant changes in habitat quality are detected and these changes are affecting covered species in a negative manner (i.e., population numbers are declining) review potential management actions that can reverse trends of population decline.
- Respond to changes through implementation of adaptive management strategies such as native shrub control, rare plant propagation and reintroduction; and focused weed control programs that increase the likelihood of long-term persistence of covered species.

11.2 Habitat Manager

The City will designate an individual to implement the Chula Vista MSCP Subarea Plan Preserve management programs. The habitat Manager should have the following experience and capabilities:

- Demonstrated experience managing biological resources, including endangered species.
- Demonstrated ability to interact effectively with local and regional conservation agencies, recreational agencies, and the local community.
- Demonstrated ability to coordinate continued monitoring efforts of the Preserve's flora and fauna.
- Demonstrated ability to efficiently manage personnel and finances.
- The ability and willingness to cooperate with local and regional agencies and direct experience in working with governing boards and/or advisory committees representing such agencies.

The Habitat Manager would be expected to implement management directives, seek additional funding for Preserve management, monitor population trends of covered species and invasive exotic species, use adaptive management strategies as conditions on the Preserve evolve, and coordinate public outreach activities.

11.3 Maintenance, Usage, and Development Guidelines

The open space in PMA 2 will be open to the public. In addition, utility easements and facilities need regular maintenance and improvement. The following guidelines are provided for public safety and for protection of native habitat and wildlife while preserving

the natural park experience for everyone. If any maintenance activity adversely impacts natural or cultural resources, mitigation will be required in accordance with the City of Chula guidelines and any other applicable regulations.

11.3.1 Utilities Operation and Maintenance

11.3.1.1 San Diego Gas & Electric

SDG&E has developed a Subregional Natural Community Conservation Plan (SDG&E 1995) designed to provide long-term conservation of habitats and species while allowing SDG&E to develop, install, maintain, operate, repair, and replace facilities on public and private land within the subregional plan area, including land set aside for the protection of plants and animals.

Implementation of SDG&E's Subregional NCCP is independent of the MSCP Subregional Plan and other plans such as the Subarea Plan. Therefore, SDG&E may conduct necessary operations, maintenance, repair, and replacement activities for all facilities that are or may be located within the PMA, provided the activities are conducted in accordance with the Subregional NCCP. However, many projects will require California Environmental Quality Act (CEQA) and National Environmental Policy Act (NEPA) review, such as projects that are subject to permits from the California Public Utilities Commission, Coastal Commission, Energy Commission, State Lands Commission, and several other state and federal agencies.

11.3.1.2 City of Chula Vista

Existing City utilities and associated infrastructure in the Preserve should be managed and maintained according to the provisions and guidelines of Section 6.3.3 of the MSCP Subarea Plan.

12.0 ANNUAL COSTS FOR MANAGEMENT DIRECTIVES IMPLEMENTATION

12.1 Annual Cost Estimate for Management Directives

The budget and funding generated within the Central City Community Facilities Districts (CFDs) and Open Space Districts (OSDs) are set aside for the following tasks. Any additional Preserve maintenance and monitoring activities required within the Central City Preserve would be implemented as funding is available.

OSD/CFD Management Tasks:

- Landscape maintenance
- Trash collection and disposal
- Limited fire clearance and encroachment (shrub thinning)

- Regulation of off-road-vehicle use within the Preserve
- Maintain Preserve signage and fencing maintenance

Table 14 presents the annual estimated Preserve management funding cost including the labor breakdown.

12.2 Funding Mechanism and Recommendations

12.2.1 Current Funding

City funding for primary Preserve management is to be adjusted annually consistent with the Consumer Price Index (CPI). The City estimates that the average expenditure for management in the Central City Preserve is approximately \$54.00 per acre for fiscal year 2002.

General management and maintenance activities of the Central City Preserve are funded by various financing mechanisms including Open Space Districts (OSDs), Landscape Lighting and Maintenance Districts (LLMDs), Community Facilities Districts (CFDs), collectively referred to as the Central City districts, and the Biological Enhancement Program (BEP).

The Central City districts currently fund the following Priority 1 general maintenance tasks:

- Trash, debris, and other solid waste removal;
- Trail and fence maintenance;
- Security program implementation to enforce access issues and curtail illegal activities;
- Limited weeding along Preserve/urban interfaces; and
- Brush management along urban canyon edges.

Funding available from the Central City districts does not provide for restoration activities. In order to enhance the current levels of Preserve management throughout the Central City Preserve, the City will institute the BEP. For as long as the City has Take Authority, the BEP will increase the average per-acre budget in the Central City Preserve by approximately \$10.00 per acre, to a total average of \$64.00 per acre, exclusive of administrative costs. These monies will fund additional management activities identified and prioritized to fulfill the conditions of coverage as set in the MSCP Subarea Plan.

TABLE 14 PRESERVE MANAGEMENT FUNDING FOR CENTRAL CITY PMA 2

Priority 1—General Management Directives

Total funds available: 53 acres @ \$54/acre 13,662

Preserve Tour (Quarterly and as needed)

- Tour Preserve to ensure access controls are in place, identify areas requiring major refuse removal and trail and fence maintenance
- Tour edge areas and other priority areas identified as concerns for invasives

Habitat Manager 16 hours \$50.00/hour 4 x /year \$3,200 Miscellaneous Expenses \$162

\$3,362

Litter Removal and Trail and Fence Maintenance (Quarterly and as needed)

- Remove litter and/or dumping
- Repair and maintain trails, fencing, and signage as needed
- Implement any necessary security programs to enforce "no trespassing" rules, curtail illegal activities and activities that may degrade resources

Labor 40 hours \$25.00/hour 4 x /year \$4,000

Habitat Manager 4 hours \$50.00/hour 4 x /year \$800 Miscellaneous Expenses \$400

\$5,200

Limited Weeding along Preserve/Urban interfaces (Annual)

- Arrange and conduct weed removal in areas identified as invasive weed concerns
- Notify homeowners' association(s) of any invasive species planting violations or other issues

Labor80 hours\$25.00/hour1 x /year\$2,000Habitat Manager12 hours\$50.00/hour1 x /year\$600Miscellaneous Expenses\$300

\$2,900

TABLE 14 PRESERVE MANAGEMENT FUNDING FOR CENTRAL CITY PMA 2 (continued)

Annual Report

- Annual report of activities
- Annual accounting of budget expenditures
- · Qualitative reporting of Preserve status and summary of photo surveys, if available
- Summary of available quantitative biological information, incidental sightings of covered plant and animal species
- Adaptive management program summary for upcoming year

Report production	16 hours	\$25.00/hour	1 x /year	\$400
Habitat Manager	32 hours	\$50.00/hour	1 x /year	\$1,600
Miscellaneous Expenses				\$200

\$2,200

Total Priority 1 \$13,662

Priority 2—Biological Surveys and Restoration

Total funds available: 253 acres @ \$10/acre \$2,530

Brush Management (Once every three years)

Evaluate the need for and conduct brush management measures

Labor	80 hours	\$25.00/hour	0.3 x /year	\$600
Habitat Manager	20 hours	\$50.00/hour	0.3 x /year	\$300
Miscellaneous Expenses				\$260

\$1,160

Narrow Endemic Quantitative Surveys (Once every five years)

Conduct GPS census surveys of reference locations of narrow endemics

Habitat Manager/	20 hours	\$50.00/hour	0.2 x /year	\$200

Biologist

\$200

TABLE 14 PRESERVE MANAGEMENT FUNDING FOR CENTRAL CITY PMA 2 (continued)

MSCP Covered Wildlife Species Quantitative Surveys (Once every five years)

 Conduct focused surveys for MSCP covered wildlife species, particularly coastal California gnatcatcher

Habitat Manager/ 20 hours \$50.00/hour 0.2 x /year \$200

Biologist

\$200

Photo point Surveys/Spring Qualitative Surveys (Once every five/ten years)

- Establish permanent photo points in targeted areas (narrow endemic species locations, problem weed areas, and native vegetation areas adjacent to problem weed areas) and take baseline photos
- Every five years, photodocument narrow endemic species photo point locations
- Every ten years, photodocument problem weed areas and native vegetation areas adjacent to problem weed areas

Habitat Manager	16 hours	\$50.00/hour	0.2 x /year	\$160
			0.1 x /year	\$80
Miscellaneous Expenses				\$150

\$390

Targeted Weed Eradication (Once every three years)

Evaluate the need for and conduct targeted weed eradication measures

Labor	40 hours	\$25.00/hour	0.3 x /year	\$340
Habitat Manager	6 hours	\$50.00/hour	0.3 x /year	\$90
Miscellaneous Expenses				\$150

\$580

Total Priority 2 \$2,530

NOTE: Additional Priority 2 management directives identified in Section 5.0, such as drainage, culvert, and desiltation basin maintenance; flood control measures; habitat connectivity; and public outreach/education, will be pursued as funding becomes available.

12.2.2 Recommendations

12.2.2.1 Volunteer Services

In order to minimize the monetary costs of routine, simple maintenance tasks such as litter removal, the Habitat Manager is encouraged to participate in local, subregional, or regional programs that promote and feasibly use volunteer services. Continual volunteer programs may be established, such as "Friends of the Canyon"-type groups common throughout urban San Diego County. These groups would allow students, residents, and organizations the opportunity to volunteer and aid the Habitat Manager in the maintenance of the open space, and allow maintenance and management funds to be used for other Priority activities. Volunteers could assist with tasks such as weeding, native species planting, and trash removal. Pesticide application is not an appropriate volunteer task, as an application license is required.

Volunteering can be encouraged through public outreach, as discussed in Section 9.0 of Attachment C. Literature may be distributed to residents, schools, and other organizations within or adjacent to the PMA. Additionally, potential volunteer opportunities may be offered to conservation organizations such as the Chula Vista Nature Center, San Diego Canyon Coalition, the San Diego Field Ornithologists, and the San Diego chapters of the National Audubon Society and Sierra Club.

12.2.2.2 Grants and Other Funding Sources

The Habitat Manager is encouraged to actively pursue funding sources in excess of the mandated BEP funds. Additional funding sources may include federal, state, regional, local, and private programs and grants.

13.0 REFERENCES CITED

California Native Plant Society (CNPS)

2001 Inventory of Rare and Endangered Plants of California (sixth edition). Rare Plant Scientific Advisory Committee, D. P. Tibor, Convening Editor. California Native Plant Society. Sacramento, CA.

California, State of

- 2003a State and Federally Listed Endangered, Threatened, and Rare Plants of California. Natural Diversity Data Base. Department of Fish and Game. July.
- 2003b Special Vascular Plants, Bryophytes, and Lichens List. January.
- 2003c State and Federally Listed Endangered and Threatened Animals of California.

 Natural Diversity Data Base. Department of Fish and Game. July.

- 2003d Special Animals. July.
- 2003e Natural Diversity Data Base. Nongame-Heritage Program, Department of Fish and Game, Sacramento.
- 2007 Natural Diversity Data Base. Rarefind Version 3.1.0. Department of Fish and Game, Sacramento. November

Chula Vista, City of

2003 City of Chula Vista MSCP Subarea Plan. February.

Holland, R. F.

1986 Preliminary Descriptions of the Terrestrial Natural Communities of California.

Nongame-Heritage Program, California Department of Fish and Game.

October.

RECON

- 2002 Year 5 (November 1999-October 2000) Monitoring Report for the Rancho del Rey SPA III Native Revegetation Project, Chula Vista, CA.
- 2004 Draft Biological Resources Survey Report for the Chula Vista Baseline Biological Survey, City of Chula Vista. January 20.

San Diego, City of

1998 Final Multiple Species Conservation Program. MSCP Plan. August.

San Diego Gas & Electric

1995 Subregional Natural Community Conservation Plan.

U.S. Department of Agriculture

1973 *Soil Survey, San Diego Area, California.* Soil Conservation Service and Forest Service. Roy H. Bowman, ed. San Diego. December.

U.S. Fish and Wildlife

2002 Federal Register 50 CFR Part 17 Endangered and Threatened Wildlife and Plants, Designation of Critical Habitat for *Deinandra conjugens* (Otay tarplant); Final Rule Department of the Interior, Fish and Wildlife Service 76030-76053. December 10.

U.S Geological Survey (USGS)

1955 Jamul Mountains, California. 7.5-minute series topographic quadrangle map. Photorevised 1971 and 1975.

1967 National City, California. 7.5-minute series topographic quadrangle map. Photorevised 1975.

Unitt, P. A.

1984 Birds of San Diego County. Memoir No. 13. San Diego Society of Natural History.

2004 San Diego County Bird Atlas. Ibis Publishing Company.



ATTACHMENT A Literature Reviewed

Attachment A Literature Review

A review of existing literature relevant to the Central City Preserve Management Areas was conducted. Literature reviewed included, but was not limited to the documents listed below.

Allen, M. F.

1988 Below Ground Structure: A Key to Reconstructing a Productive Arid Ecosystem. In *The Reconstruction of Disturbed Lands: An Ecological Approach.* E. B. Allen ed. Westview Press, Boulder, CO.

Beauchamp, R. M.

1986 A Flora of San Diego County, California. Sweetwater River Press, National City, California.

Bond, S. I.

1977 An Annotated List of the Mammals of San Diego County, California. San Diego Society of Natural History Transactions 18(14):229-248.

Brossard, C. C., J. M. Randall, and M. C. Hoshovsky, eds. 2000 *Invasive Plants of California's Wildlands*. University of California, Berkeley.

Buchmann, S. L., and G. P. Nabhan

1996 *The Forgotten Pollinators.* Island Press/Shearwater Books, Washington D.C. and Covelo, California.

Chula Vista, City of

1999 Mitigated Negative Declaration Olympic Parkway Extension.

Collins, P. W.

1999 Rufous-crowned sparrow (*Aimophila ruficeps*). *In* The Birds of North America, No. 472. (A. Poole and F. Gill, eds.). The Birds of North America, Inc. Philadelphia, PA.

Crooks, K. R. and M. E. Soule

1999 Mesopredator release and avifaunal extinctions in a fragmented system. Nature 400: 563-566.

Dodero, M. W.

1995 Phylogenic Analysis of Dudleya Subgenus *Hasseanthus* Using Morphological and Allozyme Data. Unpublished master's thesis, San Diego State University.

Ehrlich, P. R., D. S. Dobkin, and D. Wheye

1988 The Birder's Handbook: A Field Guide to the History of North American Birds. Simon & Schuster, New York.

ERC Environmental and Energy Services Co.

1989a EIR 88-1 Sunbow General Development Plan Pre-Zone.

1989b Eastlake III/Olympic Training Center EIR.

Feeney, L.

1992 Site Fidelity in Burrowing Owls. Unpublished paper presented to Raptor Research Annual Meeting, November, Seattle, Washington.

Fisher, R.

2001 The Use of Herpetofauna Monitoring in Reserve Management. Seminar presented in cooperation with California Department of Fish and Game, San Diego. November 7.

Franzreb, K. B.

1989 Ecology and Conservation of the Endangered Least Bell's Vireo. U.S. Department of the Interior, Fish and Wildlife Service. Washington D.C. *Biological Report* 89(1).

Garrett, K., and J. Dunn

1981 Birds of Southern California. Artisan Press, Los Angeles.

Griffith Wildlife Biology (GWB)

2001 http://www.griffithwildlife.com/contact.html Accessed September 20, 2002.

Grinnell, J., and A. Miller

1944 The Distribution of the Birds of California. *Pacific Coast Avifauna* 26: 608.

Hall, E. R.

1981 *The Mammals of North America.* 2nd ed., vol. 2. John Wiley & Sons, New York.

Jennings, M. R., and M. P. Hayes

1994 Amphibian and Reptile Species of Special Concern in California. Final report submitted to the California Department of Fish and Game, Inland Fisheries Division, Rancho Cordova, CA. Contract number 8023.

Jones, C. A., and R. S. Ramirez

1995 A 1995 Sighting of the California Gnatcatcher in Ventura County. Poster presentation. CalGnat '95. University of California, Riverside, September 15-16, 1995.

Klauber, L. M.

1939 Studies of Reptile Life in the Arid Southwest. Bulletin of the Zoological Society of San Diego 14: 1-100.

Knapp, E., E., and K. J. Rice

1998 Comparison of Isozymes and Quantitative Traits for Evaluating Patterns of Genetic Variation in Purple Needlegrass. *Conservation Biology* 12:1031-1041.

Martin, J. W., and B. A. Carlson

1998 Sage Sparrow (*Amphispiza belli*). *In* the Birds of North America, No. 326 (A. Poole and F. Gill, eds.). The Birds of North America, Inc. Philadelphia, PA.

Mills, M.

1991 San Diego Horned Lizard (*Phrynosoma coronatum blainvillii*). San Diego Herpetological Society 13:9.

Munz, P. A.

1974 A Flora of Southern California. University of California Press, Berkeley.

National Audubon Society

1991 *The Audubon Society Field Guide to North American Mammals*. Chanticleer Press. Seventh Printing.

National Geographic Society

1983 Field Guide to the Birds of North America. 2nd ed. National Geographic Society, Washington, D.C.

1999 Field Guide to the Birds of North America. 3rd ed. National Geographic Society, Washington, D.C.

P&D Technologies, Inc.

1989 EIR City of Chula Vista General Plan Update.

Peterson, R. T.

1990 A Field Guide to Western Birds. 3rd ed. Houghton Mifflin.

RECON

- 1991 Native Revegetation Plan for the SPA III Development Unit of the Rancho Del Rey Specific Plan.
- 1994a Spring 1994 Progress Report for the Coastal California Gnatcatcher On-site Monitoring Study for the Rancho Del Rey SPA III Development in Chula Vista, CA.
- 1994b Fall 1994 Progress Report for the Coastal California Gnatcatcher On-site Monitoring Study for the Rancho Del Rey SPA III Development in Chula Vista, CA.
- 1994c Cactus Salvage Plan For Rancho Del Rey SPA III.
- 1995 Sping/Summer 1995 Progress Report for the Coastal California Gnatcatcher On-site Monitoring Study for the Rancho Del Rey SPA III Development in Chula Vista, CA.
- 1998a Eastlake Trails/Greens Replanning Program.
- 1998b Eastlake Trails/Greens Replanning Program EIR.
- 1998c Construction Year (December 1994-October 1995) and Year 1 (November 1995-November 1996) Monitoring Report for the Rancho Del Rey SPA III Native Revegetation Project Chula Vista, CA.
- 1999a Year 2 (November 1996-October 1997) Monitoring Report for the Rancho Del Rey SPA III Native Revegetation Project Chula Vista, CA.
- 1999b Year 3 (November 1997-Ocotber 1998) Monitoring Report for the Rancho Del Rey SPA III Native Revegetation Project Chula Vista, CA.
- 1999c Year 4 (November 1998-October 1999) Monitoring Report for the Rancho Del Rey SPA III Native Revegetation Project Chula Vista, CA.
- 2002 Year 5 (November 1999-October 2000) Monitoring Report for the Rancho Del Rey SPA III Native Revegetation Project Chula Vista, CA.

Reiser, C.H.

2001 Rare Plants of San Diego County. Aquafir Press. July.

Rich, T.

1984 Monitoring Burrowing Owl Populations: Implications of Burrow Re-use. *Wildlife Society Bulletin* 12:178-180.

Roberts, F. M.

1995 Illustrated Guide to The Oaks of the Southern Californian Floristic Province. F. M. Roberts, Encinitas, California.

Rotenberry J. T., and Kelly, P. A.

1993 Buffer Zones for Ecological Reserves in Southern California: Replacing Guesswork with Science. In J.E. Keeley (ed.). *Interface Between Ecology and Land Development in California*. Southern California Academy of Sciences, Los Angeles, CA.

Stebbins, R.

1985 A Field Guide to Western Reptiles and Amphibians. 2nd ed., rev. Houghton Mifflin, Boston.

Shindler, B., K. A. Cheek, and G. H. Stankey

1999 Monitoring and Evaluating Citizen-Agency Interactions: A Framework Developed for Adaptive Management. U.S. Department of Agriculture General Technical Report PNW-GTR-452. April.

Stokes, D., and L. Stokes

1996 Stokes Field Guide to Birds - Western Region. Little, Brown & Co., New York.

Sunset Book and Magazine Editors

1995 Sunset Western Garden Book. Sunset Publishing Corporation, Menlo Park, California.

Sweetwater Environmental Biologists, Inc.

1994 Habitat Management Plan for Rancho Del Rey SPA III.

U.S. Fish and Wildlife Service (USFWS)

- 1993 Final Rule: Endangered and Threatened Wildlife and Plants; Determination of Endangered Status for Three Vernal Pool Plants and the Riverside Fairy Shrimp Federal Register Vol. 58 (147) 41384 41392. August 3.
- 1995 Endangered and Threatened Wildlife and Plants; Final Rule Determining Endangered Status for the Southwestern Willow Flycatcher. *Federal Register*: Vol. 60 (38): 10694 10715. February 27.

U.S. Geological Survey and the Department of Biology, San Diego State University2001 Herpetofaunal Monitoring in MSCP Region of San Diego. Prepared for the City of San Diego. March.

WESTEC Services Inc.

1985 El Rancho Del Ray Specific Plan Environmental Impact Report.

White, I. M., K. Groppe, and R. Sobhian

1990 Tephritids of Knapweeds, Starthistles and Safflower: Results of a Host Choice Experiment and the Taxonomy of *Terellia luteola* (Wiedemann) (Diptera:Tephritidae). Bull., *Entomological Research* 80:107-111.

Wolf. L. L.

1977 Species relationships in the avian genus *Aimophila*. Ornithological Monographs Vol. 23 and supplement.

Zeiner, D. C., W. F. Laudenslayer, Jr., and K. E. Mayer, eds.


- 1988 Amphibians and Reptiles. California's Wildlife, vol. 1. State of California, The Resources Agency, Department of Fish and Game, Sacramento.
- 1990 *Birds.* California's Wildlife, vol. 2. State of California, The Resources Agency, Department of Fish and Game, Sacramento.
- 1990 *Mammals*. California's Wildlife, vol. 3. State of California, The Resources Agency, Department of Fish and Game, Sacramento.

Zweifel, R. G.

1952 Notes on lizards of the Coronado Islands, Baja California. Herpetologica 8(2): 9-11.


ATTACHMENT B Covered Plant Species Photographs






Otay tarplant (Deinandra conjugens)





Snake cholla (Cylindropuntia californica var. californica)





San Diego barrel cactus (Ferocactus viridescens)

ATTACHMENT C Management Directive Descriptions

Attachment C Management Directive Descriptions

1.0 ADJACENCY MANAGEMENT ISSUES AND EDGE EFFECTS

"Edge effects" is a general term for a variety of impacts to natural communities across a boundary with a modified landscape, such as agricultural fields or urban development. In scrub communities in an urbanizing matrix, edge effects result primarily from the impacts of human activities and influences, rather than changes in physical environmental processes. Edge effects reduce the effective size of preserves by reducing the area in which ecological processes continue without substantial modification. Further details are provided below.

1.1 Measures to Reduce Adjacency Issues and Edge Effects

1.1.1 Priority 1

- Enforce, prevent, and remove illegal and unauthorized intrusions into the Preserve on an annual basis, as well as on a complaint basis.
- Install barriers (fencing, rocks/boulders, appropriate vegetation) and/or signage where necessary to direct public access to appropriate locations.

1.1.2 **Priority 2**

Disseminate educational information to residents and landowners adjacent to the Preserve to heighten awareness of the Preserve's goals and purpose, and inform residents of access, appropriate plantings, construction, or disturbance within the Preserve boundaries, pet and livestock control, fire management, and other adjacency issues.

2.0 LITTER, MATERIALS STORAGE, AND ILLEGAL ACTIVITIES

Five Priority 1 management items have been identified in the MSCP Subarea Plan:

- Remove litter and trash on a regular basis, post signage to prevent and report littering in trail and road access areas, and provide and maintain trash cans and bins at trail access points.
- Impose penalties as applicable for littering, dumping, and violations of leash laws.
 Fines should be sufficient to prevent recurrence, cover reimbursement of costs to remove and dispose of debris, restore the area if needed, and pay for enforcement staff time.

- Prohibit permanent storage of materials (e.g., equipment and hazardous/toxic chemicals) within the Preserve and ensure appropriate storage per applicable regulations in any areas that may impact the Preserve due to potential leakage.
- Keep wildlife corridor crossings within the Preserve free of debris, trash, vagrant encampments, and all other obstructions to wildlife movement.
- Monitor Preserve areas to prevent illegal or unauthorized activities, such as vagrant encampments, off-road-vehicle use, illegal plant harvesting, and so on.

3.0 BIOLOGICAL MONITORING

The purpose of biological monitoring in the Preserve is to provide data that will allow the detection of significant changes in the status of the covered species. If, over the course of a number of years, the Preserve populations show a significant decline, adaptive management will be used to devise and implement remedial measures to reverse the decline.

A significant decline in any of the listed species that are the subject of the biological monitoring should be defined as greater than 50 percent reduction in the number of individuals or the relative percent cover over a period that includes at least two criterion years. To qualify as a criterion year, the rainfall that year must equal 70 percent of the historic average yearly rainfall.

Biological monitoring costs will vary each year as a result of the type and frequency of monitoring required. In years when extensive monitoring and reporting occurs, less money may be spent on routine maintenance and vice versa. Intensive monitoring has been temporally spaced to allow the bulk of the budget in most years to be spent on maintenance and management activities that directly benefit the species. Reserves accumulated from years in which less activity occurs carry forward to future years and provide opportunity for Priority 2 tasks such as intensive monitoring and census of species.

4.0 EXOTIC AND INVASIVE PLANTS SPECIES CONTROL AND REMOVAL

The purpose of this section is to describe an adaptive management strategy for removing and controlling existing populations of exotic plant species and measures to prevent the establishment of new exotics throughout the preserved open space. Controlling exotic weed populations contributes to meeting the Conditions of Coverage for MSCP Covered Species by maintaining or improving habitat quality and reducing edge effects.

4.1 Priority 1

- Do not introduce invasive non-native species into the Preserve. Encourage adjacent residents to voluntarily remove invasive exotics from their landscape.
- Direct priority funding to the monitoring and removal of invasive non-native plant species within the Preserve consistent with recommendations in this ASMD and pursuant to specific species requirements outlined in Table 3-5 of the MSCP Subregional Plan.
- Adopt and implement a SUSMP, pursuant to requirements as a co-permittee of the RWQCB NPDES permit, to minimize impacts to existing year-round runoff flow within the Preserve to the extent feasible in order to minimize potential invasion from nonnative ant species.

4.2 Priority 2

- Provide information on invasive plants and animals harmful to the Preserve and prevention methods to Preserve visitors and adjacent residents.
- Use trained volunteers to monitor and remove exotic species as part of the Preserve, neighborhood, community, school, or other organizational programs. If done on a volunteer basis, prepare and provide information on methods and timing of removal to staff and to the public if requested.
- If eucalyptus trees or other non-native trees die or are removed from the Preserve area and are replaced, use appropriate native species. Ensure that eucalyptus trees do not spread into new areas nor increase substantially in numbers over the years. Eventual replacement by native species is preferred if locations are not being used as raptor nesting sites.
- Work with the California Department of Agriculture and/or University research specialists to develop an affirmative approach to limit the potential for invasion of non-native ant species into the Preserve.

5.0 DRAINAGES, CULVERTS, AND DESILTATION BASIN MAINTENANCE

Major drainages and channels are defined here as either natural or artificial channels that provide a course for the flow of water, whether that flow is continuous or intermittent. These drainages occur in the canyon bottoms and are often associated with riparian vegetation.

Culverts are structures that allow the flow of water along the ground level or a drainage structure that extends across or beneath roadways, canals, or embankments. Culverts are used for both roadway drainage and for channel crossings. Culverts are made of a

variety of materials, including corrugated metal pipe, concrete, and plastic. They also come in a variety of shapes, including round, box, and arch. End sections are often placed on culverts to control and enhance the entrance and exit hydraulic conditions. Often times, larger culverts contribute to wildlife movement. The locations of culverts and potential wildlife movement areas are shown on Figures 7a through 7j in the Baseline Biological Resources Report.

Desiltation basins, for the purposes of this document, are man-made structures that are able to reduce the velocity of moving water with a resulting deposition of silt particles onto the bottom of the basin or behind the structure. The locations of desiltation basins are shown on Figures 5a through 5m in the Baseline Biological Resources Report.

Sewer alignments traverse various subunits. Access roads and areas for maintenance are situated on or adjacent to the sewer alignments. These maintenance roads and areas are depicted on Figures 5a through 5m in the Baseline Biological Resources Report.

The Public Works Operations Department uses existing trails and SDG&E easements for maintenance access of drainages, culverts, sewer alignments, storm drain systems, and desiltation basins. The maintenance of these features should be under the direction of the Public Works Operations Department according to the provisions set in the existing permits. When renewing or applying for permits, the Public Works Operations Department should coordinate with the Habitat Manager to ensure that the needs of both parties are met.

6.0 FLOOD CONTROL

Flood control within the PMA is a conditionally compatible use according to the Subarea Plan (City of Chula Vista 2003). The following guidelines are from Section 6.3.2 of the Subarea Plan, with site-specific modifications.

Except as provided for in Section 6.3.3—Roads and Infrastructure—of the Subarea Plan, flood control within the PMA should be limited to existing agreements with the wildlife agencies unless demonstrated to be needed pursuant to a habitat restoration plan or any other City plan for controlling U.S. waters. Floodplains within the PMA should remain in a natural condition and configuration in order to allow for the ecological, geological, hydrological, and other natural processes to proliferate or be restored.

Except as provided for in the Subarea Plan, no berming, channelization, or man-made constraints or barriers to creek, tributary, or river flows should be allowed in any floodplain within the PMA unless approved by all appropriate agencies and adequately mitigated. Review must include impacts to upstream and downstream habitats, floodflow volumes, velocities and configurations, water availability, and changes to the water table level.

In addition, except as provided for in the Subarea Plan, no riprap, concrete, or other man-made material should be used to stabilize river, creek, tributary, and channel banks within the PMA unless approved through a U.S. Army Corps of Engineers Section 404 permit and/or State of California 1600 agreement. All river, stream, and channel banks should be constructed with natural materials and bank stabilization should be constructed using natural, native plantings.

In the Subarea Plan, Priority 1 management guidelines for flood control are as follows:

- Perform standard maintenance, such as clearing and dredging of existing flood channels and cleaning desiltation basins outside the nesting or breeding seasons (approximately March 15 through June 31) of sensitive bird or wildlife species utilizing the riparian habitat. Standard maintenance should be performed to minimize any impacts to habitat and limited to tasks required to maintain the channel in a state that can adequately carry anticipated water quantities. Standard maintenance activities include repairing erosion damage, removing excess silt and debris, and repairing damaged fences or channel structures. New drainage channels should be designed to replicate, to the maximum extent possible, natural flows, and require as little ongoing maintenance as possible. All activities in drainages will be evaluated for conformance with federal and state wetland permitting regulations. If required by law, federal Clean Water Act, Section 404 and/or state Fish and Game Code Section 1600 et seq. permits will be obtained.
- Implement the Regional Water Quality Control Board (RWQCB) National Pollutant Discharge Elimination System (NPDES) Permit.

7.0 PUBLIC ACCESS, TRAILS, AND RECREATION

The following Priority 1 management directives from Section 7.5.3 of the MSCP Subarea Plan provide guidance in monitoring and managing public access, trails, and recreation.

- Incorporate into the City's Greenbelt Master Plan the following: location of all trails within the Preserve; guidelines for trail construction; and guidelines for design of hiking and equestrian staging areas.
- Develop all new recreation facilities in or adjacent to the Preserve consistent with the adjacency guidelines found in Section 7.5.2 of the MSCP Subarea Plan.
- Locate trails, view overlooks, and staging areas in the least sensitive areas of the Preserve, particularly away from known locations of Narrow Endemic species.
 Locate trails along the edges of urban land uses adjacent to the Preserve, or the seam between land uses (e.g., agriculture/habitat) and follow existing dirt roads as much as possible rather than entering habitat or wildlife movement areas. Avoid

locating trails between two different habitat types due to the typically heightened resource sensitivity in those locations.

- In general, avoid paving trails unless management and monitoring evidence shows otherwise. Clearly demarcate and monitor trails for degradation and off-trail access and use. Provide trail repair/maintenance as needed. Undertake measures to counter the effects of trail erosion including the use of stone or wood crossjoints, edge plantings of native grasses, and mulching of the trail.
- Minimize trail widths to reduce impacts to critical resources. To the maximum extent
 practicable, do not locate new trails wider than four feet in core Preserve areas or
 wildlife corridors. Where trails are planned in concert with sewer or water utility
 easements, the trail width should consider the easement requirements for the utility.
 Trails should not be encouraged within SDG&E easements. Provide trail fences or
 other barriers at strategic locations when protection of sensitive resources is
 required.
- Limit the extent and location of equestrian trials to the less sensitive areas of the Preserve. Locate staging areas for equestrian uses at a sufficient distance (e.g., 300 to 500 feet) from areas with riparian and scrub habitats to ensure that the biological values of the Preserve are not impaired.
- Limit the access to finger canyons through signage, fencing, or other appropriate barriers.
- Provide sufficient signage to clearly identify public access to the Preserve. Barriers such as vegetation, rocks/boulders, or fencing may be necessary to protect highly sensitive areas. Use an appropriate type of barrier based on location, setting, and use. For example, use chain link or cattle wire to direct wildlife movement, and natural rocks/boulders or split-rail fencing to direct public access away from sensitive areas. Lands acquired through mitigation may preclude public access in order to satisfy mitigation requirements.
- Off-road-vehicle activity is an incompatible use in the Preserve and should be prohibited.
- Restore areas disturbed by off-road vehicles to native habitat where possible or critical, or allow vegetation to regenerate.

7.1 Existing Trails

Existing trails throughout the PMA 2 open space are made up of narrow footpaths; wide trails used by bicycle and horseback riders; SDG&E easement access roads; and sewer, storm drain, and desiltation basin access roads (Figure C-1).

7.2 Trail Uses

A variety of uses will be allowed throughout the trail systems on the PMA. Recreational activities will include hiking, equestrian, and mountain biking on the multi-use trail system. When trails encounter sensitive resources, fencing will provide protection and prevention of degradation to these areas. Recreation on the PMA consists of primarily passive activities, such as jogging, hiking, bicycling, horseback riding, nature appreciation, and wildlife watching. When domestic animals are brought on the Preserves, they should be constrained (leashed) at all times and cleaned up after by the owner.

7.3 Trail Maintenance, Rerouting, and Decommissioning

This information is intended to serve trail maintenance crews. There are a number of variables that contribute to trail construction and maintenance, making this an inexact science. The location of the trail, soil type, climate, and applied usage to the trails all contribute to its unique needs. There are general guidelines, however, when adhered to that can greatly reduce or prevent trail degradation and minimize maintenance expenses.

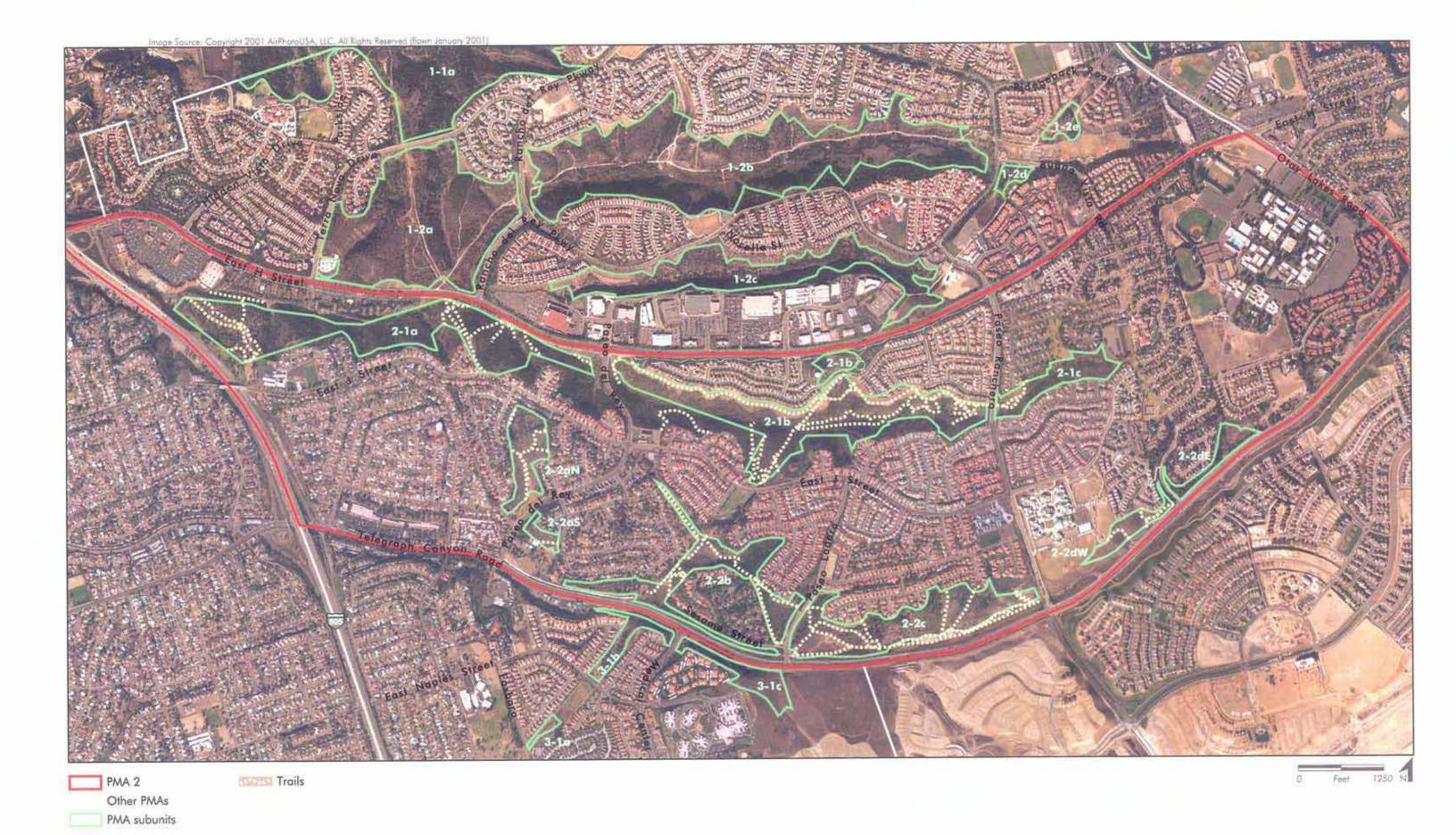
7.3.1 Trail Rerouting and Decommissioning

Trails located adjacent to sensitive resources identified in the baseline biological report should be evaluated by the Habitat Manager for possible rerouting or decommissioning. Any proposed trail closures must be reviewed and coordinated with trail efforts in the City.

Trail rerouting is beyond the responsibilities of a trail maintenance crew. New trail alignments must be flagged by experienced park staff and then reviewed by resource specialists for compliance with the California Environmental Quality Act (CEQA). Trail maintenance crews can provide valuable assistance by alerting park staff to those trail routes that may need to be rerouted.

7.4 Trail Monitoring and Management

Trail monitoring is extremely important in evaluating environmental impacts resulting from a variety of uses on the trails. Some activities will impact the integrity of the trails more so than others, and will need to be actively monitored more closely. It is therefore



beneficial to track when activities occur more frequently than others (there may be seasonal differences). Impacts from foot and bicycle traffic along trails should be monitored in areas adjacent to narrow endemic plant populations including Otay tarplant, San Diego thornmint, variegated dudleya and snake cholla.

The best application of regulations will come from regular patrolling by the Habitat Manager combined with effective education and an active monitoring program. Trail monitoring provides organizations and individuals a sense of what is occurring in the open space and a method to document degradation and damage to public lands.

8.0 HABITAT CONNECTIVITY

Roads that separate subunits decrease the habitat connectivity in PMA 2, particularly East H Street, Paseo Ranchero, Paseo Del Rey, and Telegraph Canyon Road. Another factor that decreases habitat connectivity is the presence of disturbed or non-native vegetation on the edges of adjacent subunits.

To enhance habitat connectivity, based on the availability of funding, areas of disturbed vegetation in immediate proximity to road edges could be weeded and revegetated with native species. Potential areas for habitat connectivity enhancement are between the following groups of subunits: 2-1b and 2-1c, 2-2aN and 2-2aS, 2-2b and 2-2c, and 2-2dW and 2-2dE.

9.0 PUBLIC OUTREACH AND EDUCATION

Interpretation and education has become a widespread management tool of natural resources as it has the capacity to reduce inappropriate behavior voluntarily through education (Black 2002). The level and type of education and interpretation will depend on the needs, interests, and expectations of the visitor and may include a wide range of interpretive media, including pamphlets or newsletters and signage within the Preserve. As funding becomes available, the following management measures are recommended:

- Distribute literature to residents adjacent to Preserve open space and local schools and organizations that serves to remind the community of the open space, its protected status, reasons for its establishment and ongoing existence, information on regional open space happenings, and any other information deemed pertinent by the Habitat Manager.
- Install signs at Preserve entrances and/or trail heads that are interpretive of the open space, and cover such topics as purpose, ecological descriptions, common species, and importance of the open space in and of itself and as a part of the Subregional system. Signs should also include information such as herbicide use dates, rattlesnake warnings, scheduled trail repair or maintenance, and other items of concern. Signs informing the public about restrictions to protect the Preserves should

be posted at trailheads. Restrictions include activities such as littering, allowing off-leash pets, harassing or killing endangered or other animals, fires, poaching, removing reptiles as pets, and removal of plant material. Other advisory signs could encourage visitors to pick up trash and to notify the Habitat Manager of violation.

10.0 FENCING RECOMMENDATIONS

If funding is available, permanent fencing preventing human foot and bicycle traffic may be placed at appropriate locations, such as populations of narrow endemic plant species (see Figures 7a through 7j in the baseline biological resources report), on the Preserves to limit the amount of human disturbance to the habitat, and control access as needed. The Preserve Habitat Manager should assess the need for fencing where trails are adjacent to or bisect narrow endemic plant habitat. The Habitat Manager should monitor for signs of trespass or fence damage during the quarterly Preserve tour.

At major hiking and equestrian trailheads, where necessary and as funding permits, barrier posts should be placed in the trail to prevent motorized vehicles from entering the trail while allowing hikers and horses to pass through.

ATTACHMENT D PMA 2 Ranking Worksheet

PMA 2						Subunits				
F WA Z	Ranking Criteria	2-1a	2-1b	2-1c	2-2aN	2-2aS	2-2b	2-2c	2-2dE	2-2dW
	Ranking Official									
Total Subunit Acreage	1:1.00.50	66.4	68.2	14.1	13.7	2.8	32.3	41.9	6.8	7.1
Manitima Cuasulant Canub	> 50 acres = high; 20-50 acres =	2.0								
Maritime Succulent Scrub	mod > 50 acres = mod; 20-50 acres =	3.9								
Coastal Sage Scrub	low	61.6	64.5	11.6	11.3	2.2	28.2	39.6	2.1	6.3
Southern Willow Scrub		01.0			1	2.2			2.1	0.3
	< 1 acre = mod; > 1 acre = high		2.3	0.7	0.1		1.2	1.9		
Freshwater Marsh	< 1 acre = mod; > 1 acre = high		0.3	0.6				0.0		
Mule Fat Scrub	< 1 acre = mod; > 1 acre = high	0.0	0.4	4.0	0.0	0.0	0.0	0.2	4.7	0.0
Disturbed		0.9	0.4	1.2	2.3	0.6	2.9	0.2	4.7	0.8
Cliff Spurge		15								
South Coast Saltbush		10	Р					Р		
Long-spined Spineflower			Г					5		
Snake Cholla	≥ 30 = high ; < 30 = mod	Р	Р		Р		Р	P		Р
Otay Tarplant	high priority species				<u>.</u>		'	2500		•
San Diego Barrel Cactus	MSCP covered species = low		35					2300		
Palmer's Grapplinghook	none							Р		
San Diego Sand Aster	none	Р	Р					•		
Golden-spined Cereus	none	•	P							
San Diego County Viguiera	none	Р	P	Р	Р	Р		Р		Р
Palmer's Sagewort	none		P		-	-		-		
3										
Orange-throated Whiptail	none				Р					
SD Horned Lizard	none				Р					
White-tailed Kite	none						Р			
Northern Harrier	MSCP covered species = low		Р							
Sharp-shinned Hawk	none		Р							
	MSCP covered species = low;									
Cooper's Hawk	moderate priority for nesting		P/N	Р	Р		Р			
Golden Eagle	MSCP covered species = low			Р	Р	Р	Р	P	P	P
Coastal Cactus Wren	very high priority species		Р							
California Gnatcatcher	≥ 5 individuals = high; < 5 = mod	3	13	2	1		3	5		2
Yellow Warbler	none	P	_	Р			P	Р	Р	
Yellow-breasted Chat	none		Р				Р			
Southern California rufous-	MOOD						_			
crowned sparrow	MSCP covered species = low MSCP covered species = low;						Р			
Mule Deer	recognition for only location			Р						
Mule Deer	recognition for only location			P						
Ranking using 8,3,1 System		10	38	12	11	1	18	33	1	7
Priority order		5	1	4	6	9	3	2	8	7
in nonly order		<u> </u>	1	_	0	3	<u> </u>		0	<u>'</u>
High Priority (8 points)										
Moderate Priority (3 points)										
Low Priority (1 point)										
P = Present										
N = Nesting										
Boldface = MSCP Covered										
Species										
High Priority Species			 	 				_	+	