



 Hulsman Ranch Conservation Easement lies adjacent to forested hills. Three types of environments are represented on the entire Hulsman Ranch (footland hills, forested area and mountain range). Photo courtesy of Lassen Land Trails and Trust.

*#7. Bass Hill/Lassen Creek Conservation Easement (Hulsman), Lassen County



Waterfowl enjoying the water feature on the Hulsman Conservation Easement.
 Photo courtesy of Lassen Land Trails and Trust.



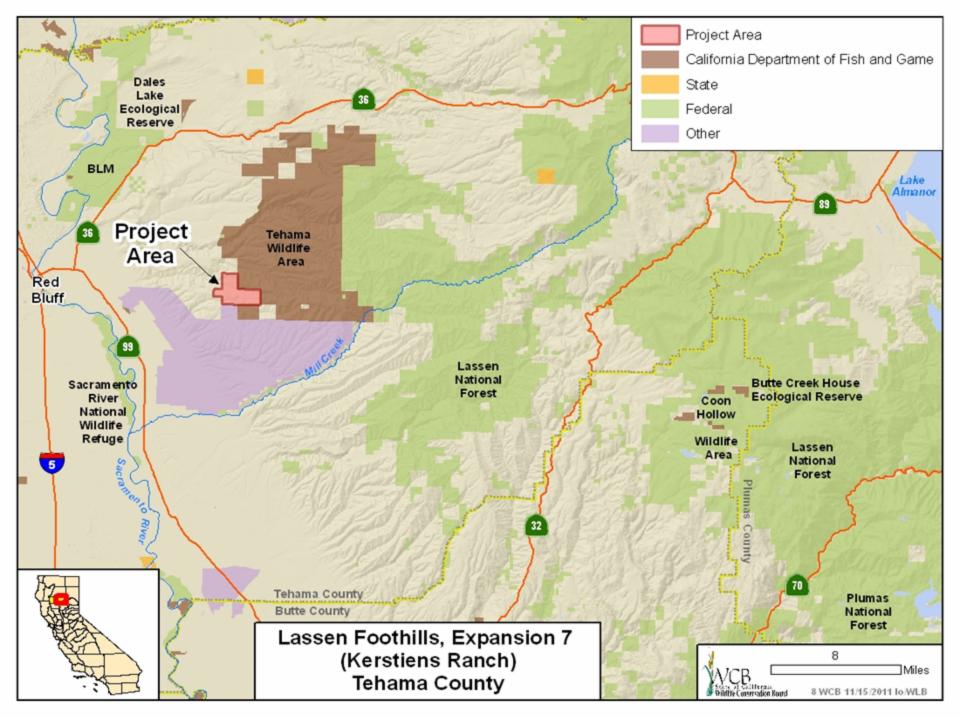
View of water feature on Hulsman Ranch Conservation Easement



View of developments that border the conservation easement property



 Hannah Tangeman, one of the General Partners of the Hulsman Ranch Partnership. Photo courtesy of Lassen Land Trails and Trust.




*#8. Lassen Foothills, Expansion 7 (Kerstiens Ranch), Tehama County



Looking northeast towards Mount Lassen

*#8. Lassen Foothills, Expansion 7 (Kerstiens Ranch), Tehama County



One of the many wooded riparian areas on the property.

*#8. Lassen Foothills, Expansion 7 (Kerstiens Ranch), Tehama County



Looking east over the property

*#8. Lassen Foothills, Expansion 7 (Kerstiens Ranch), Tehama County

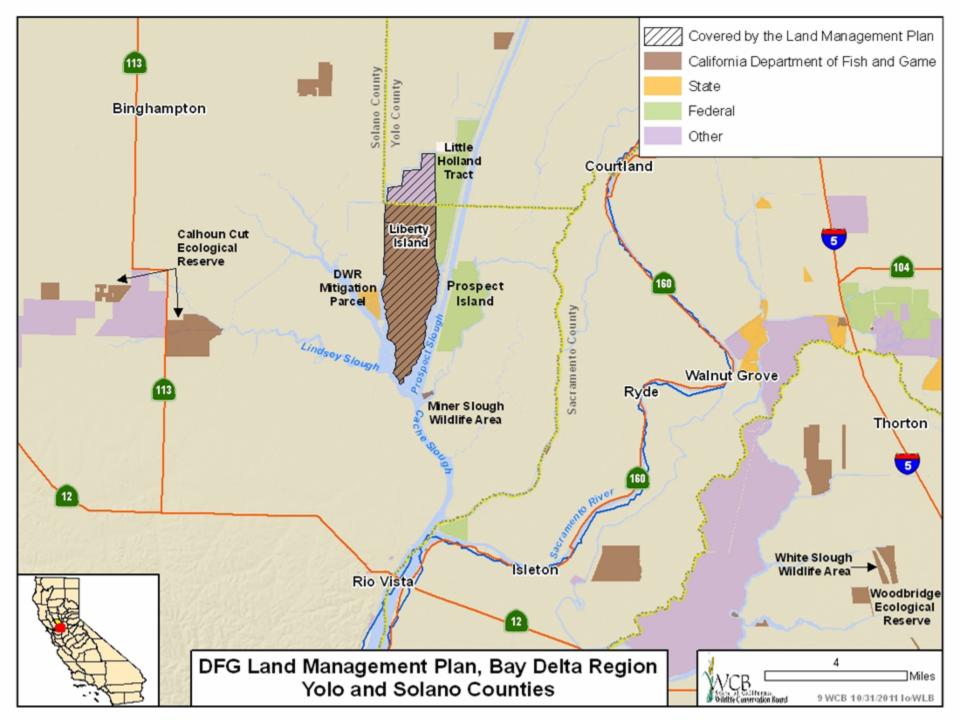


Looking at a rock wall which runs across a majority of the property

*#8. Lassen Foothills, Expansion 7 (Kerstiens Ranch), Tehama County



Deer herd grazing in one of the many meadows



*#9. DFG Land Management Plan, Bay Delta Region, Yolo and Solano Counties



Looking east over the upland portion towards West Sacramento

*#9. DFG Land Management Plan, Bay Delta Region, Yolo and Solano Counties



Tidal marsh area

*#9. DFG Land Management Plan, Bay Delta Region, Yolo and Solano Counties

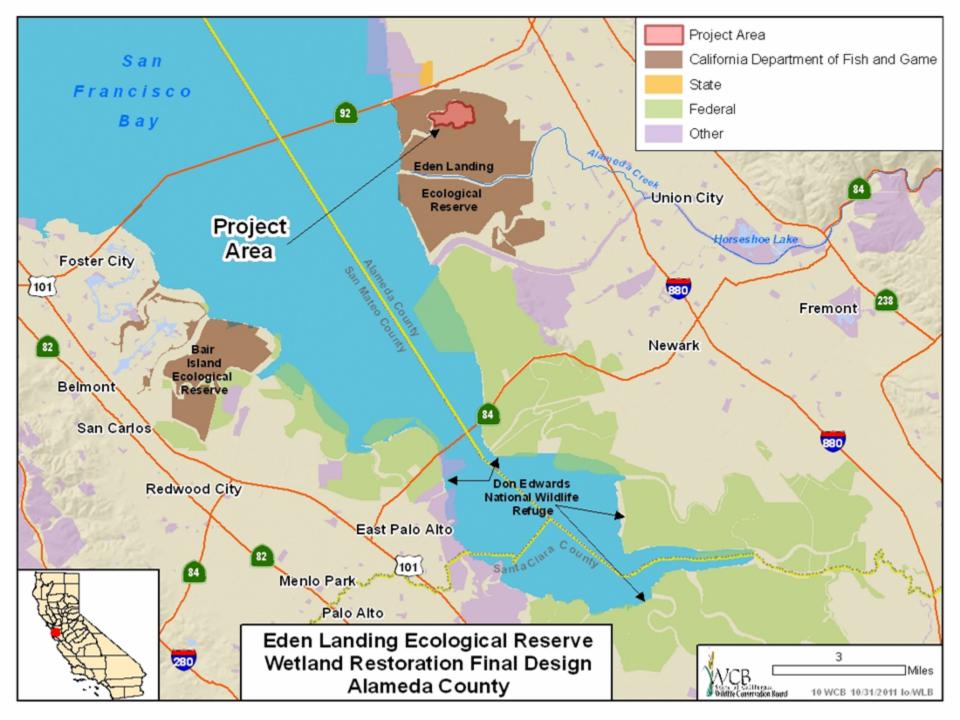


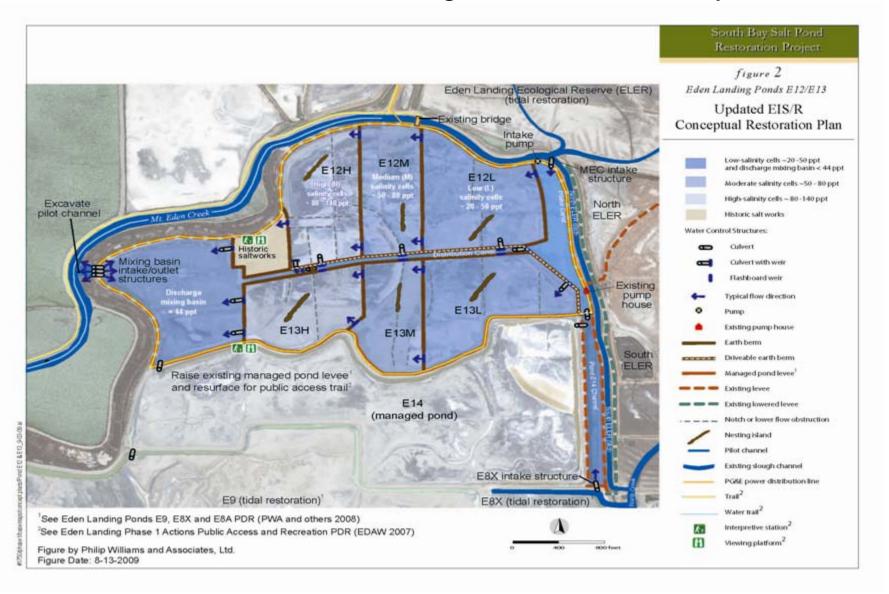
One of the sloughs going through the island

*#9. DFG Land Management Plan, Bay Delta Region, Yolo and Solano Counties



- Looking southeast towards the Deep Water Shipping Canal;
- Islands showing in the photos are floating duck blinds








 Existing levees to be renovated. Photo courtesy Phillip Williams and Associates

*#10. Eden Landing Ecological Reserve, Wetland Restoration Final Design, Alameda County



Historic Archimedes Screws. Photo courtesy Ducks Unlimited, Inc.



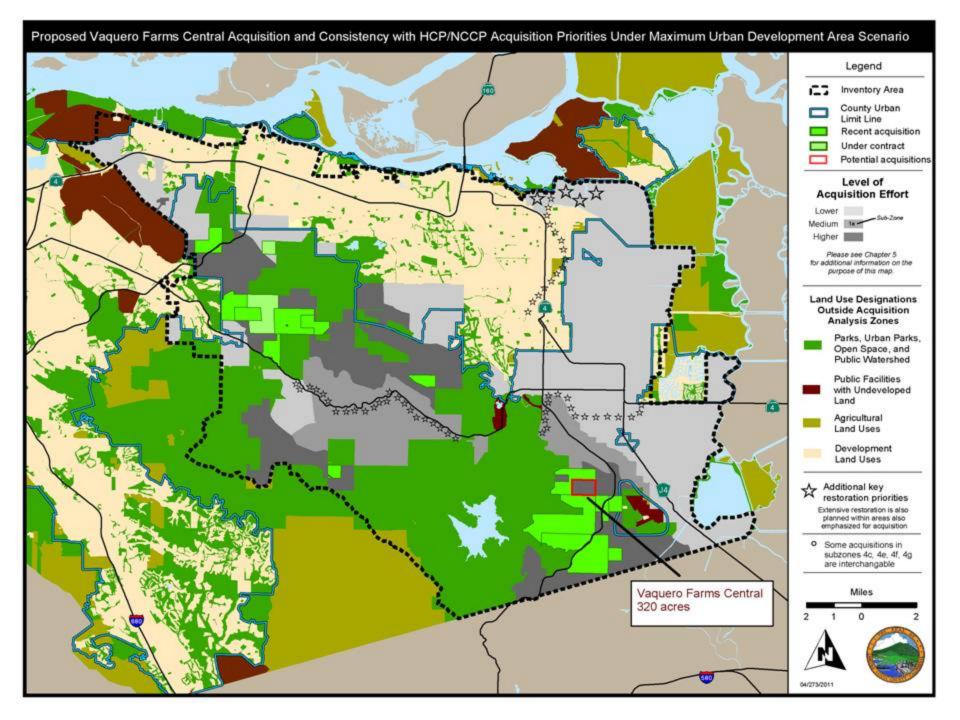
 Archimedes Screw in operation, circa 1900. Photo courtesy Leslie Salt Company and Phillip Williams and Associates.




Historic salt works. WCB file photo.



 Managed former salt evaporation ponds can be remarkably productive, biologically. WCB file photo.



*#11. San Joaquin Multi-Species Conservation Plan 2008, Vaquero Farm Central, Contra Costa County



Looking west over the property

*#11. San Joaquin Multi-Species Conservation Plan 2008, Vaquero Farm Central, Contra Costa County



Looking at some of the salt grasses on the ranch

*#11. San Joaquin Multi-Species Conservation Plan 2008, Vaquero Farm Central, Contra Costa County

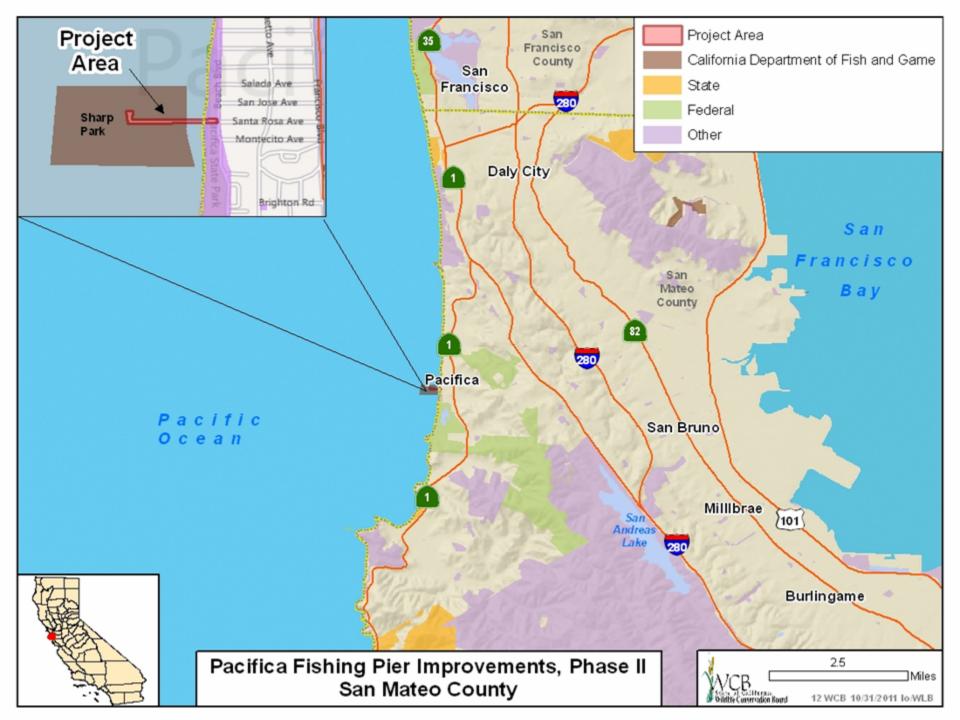


Looking east over the property


*#11. San Joaquin Multi-Species Conservation Plan 2008, Vaquero Farm Central, Contra Costa County



Additional salt grasses over the property



*#12. Pacifica Fishing Pier Improvements, Phase II, San Mateo County



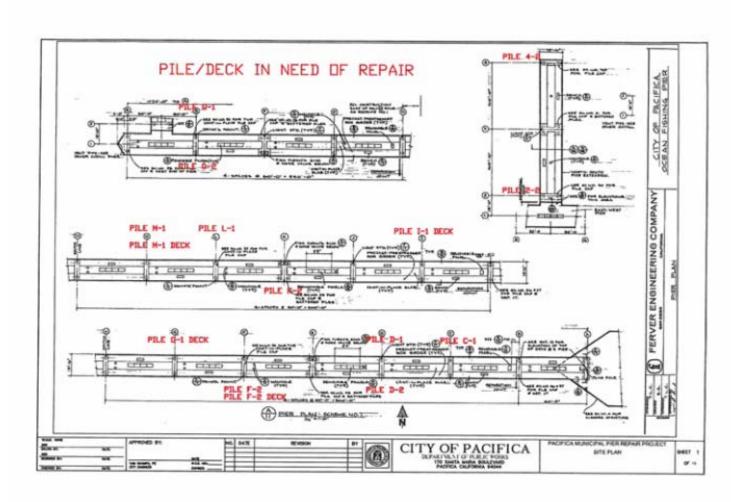
Pacifica Fishing Pier

*#12. Pacifica Fishing Pier Improvements, Phase II, San Mateo County



• Exposed corroding reinforcing steel on pile

*#12. Pacifica Fishing Pier Improvements, Phase II, San Mateo County





*#13. San Francisco Bay Community-based Salt Pond Transition Zone Restoration, San Mateo and Alameda Counties



Levee before restoration -100% non-native species

*#13. San Francisco Bay Community-based Salt Pond Transition Zone Restoration, San Mateo and Alameda Counties



Levee being restored – initial planting

*#13. San Francisco Bay Community-based Salt Pond Transition Zone Restoration, San Mateo and Alameda Counties



• Levee being restored – secondary planting

*#13. San Francisco Bay Community-based Salt Pond Transition Zone Restoration, San Mateo and Alameda Counties



Restored levee

*#13. San Francisco Bay Community-based Salt Pond Transition Zone Restoration, San Mateo and Alameda Counties



Restored levee - close-up

*#13. San Francisco Bay Community-based Salt Pond Transition Zone Restoration, San Mateo and Alameda Counties

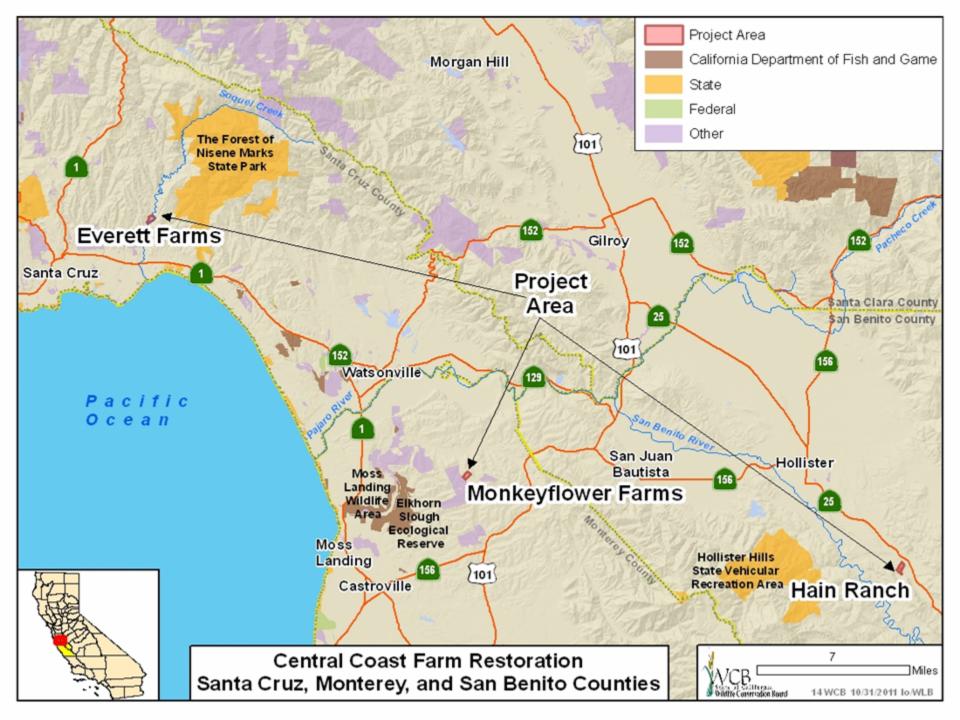


Save The Bay nursery

*#13. San Francisco Bay Community-based Salt Pond Transition Zone Restoration, San Mateo and Alameda Counties



Eden Landing ER entrance road to be seeded with native plants



*#14. Central Coast Farm Restoration
Santa Cruz, Monterey and San Benito Counties




 The project will remove small patches of Arundo and plant native trees and shrubs along Tres Pinos Creek at Hain Ranch Organics.

*#14. Central Coast Farm Restoration Santa Cruz, Monterey and San Benito Counties



 Rows of native trees will be planted across the pasture paddocks for shade and windbreaks for livestock at Monkeyflower Ranch. Raptor perches, bat boxes, and bird boxes will also be installed throughout the tree lines and paddocks.

*#14. Central Coast Farm Restoration
Santa Cruz, Monterey and San Benito Counties

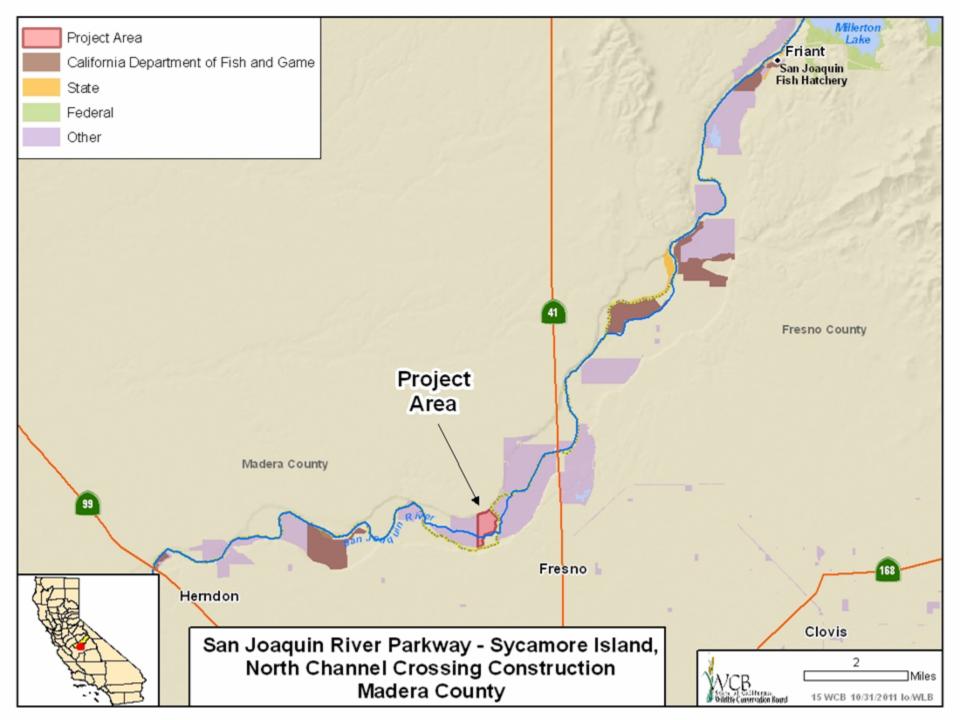


 The project will remove invasive Scotch broom from the project area at Monkeyflower Ranch.

*#14. Central Coast Farm Restoration
Santa Cruz, Monterey and San Benito Counties



 The project will install native trees and shrubs along Soquel Creek at Everett Family Farms



*#15. San Joaquin River Parkway, Sycamore Island
North Channel Crossing Construction, Madera County



Project location

*#15. San Joaquin River Parkway, Sycamore Island
North Channel Crossing Construction, Madera County



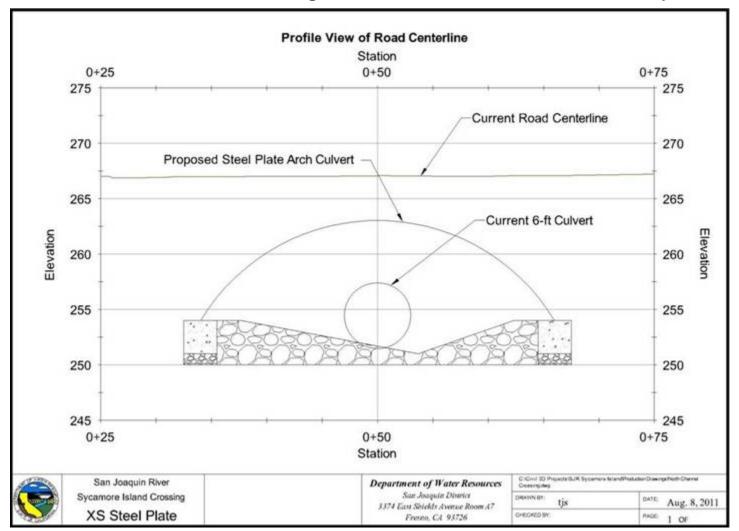
 Upstream end of culvert during 6000 cfs release from Friant Dam, January 6, 2011

*#15. San Joaquin River Parkway, Sycamore Island
North Channel Crossing Construction, Madera County




Upstream end of culvert during after water receded, on February 25, 2011

*#15. San Joaquin River Parkway, Sycamore Island
North Channel Crossing Construction, Madera County

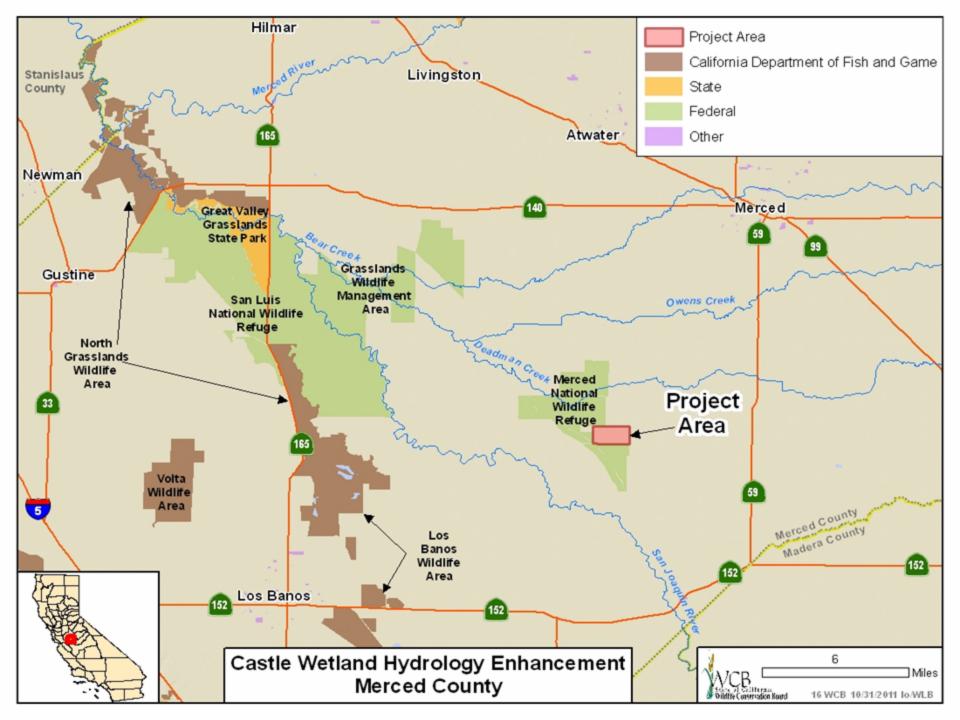


Profile of the current culvert compared to proposed steel arch culvert

*#15. San Joaquin River Parkway, Sycamore Island
North Channel Crossing Construction, Madera County



Example of a steel arch culvert with cobble riprap



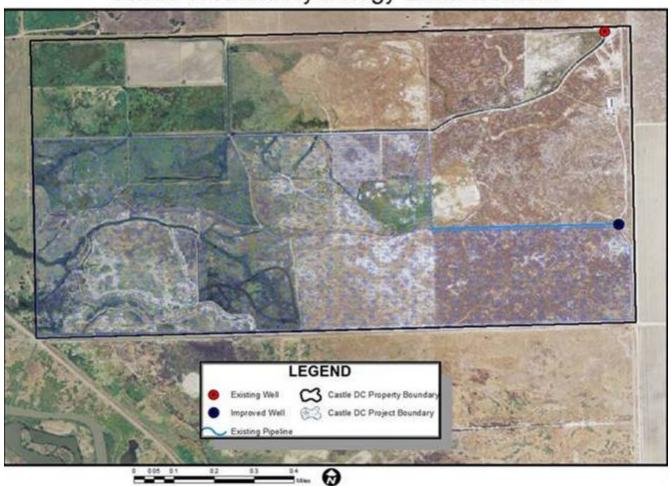
*#16. Castle Wetland Hydrology Enhancement Merced County



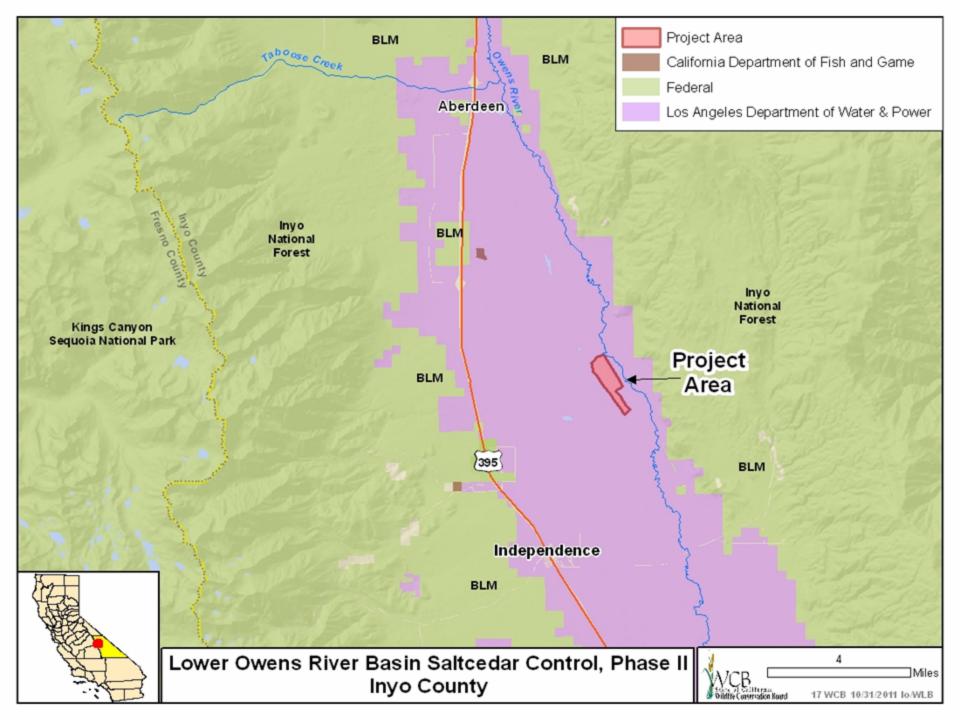
 Castle Duck Club's existing deep well pump will be drilled deeper and replaced with a larger pump to increase output in order to flood up and manage the club's wetlands more efficiently.

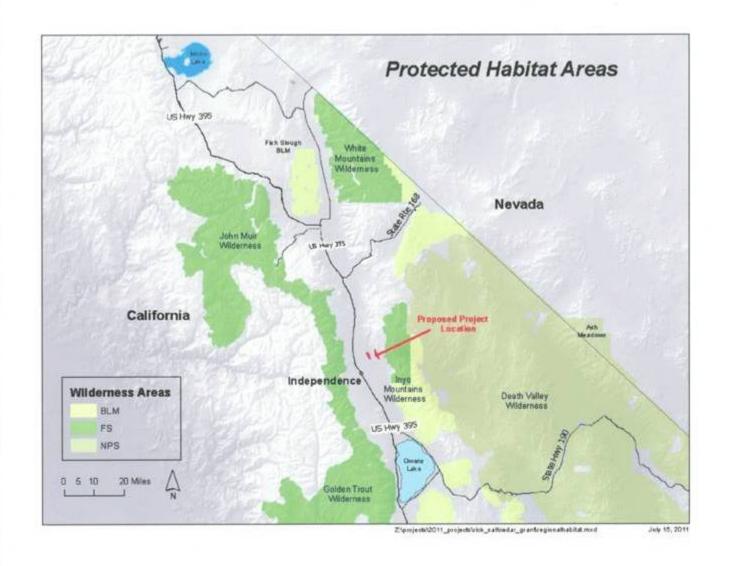
*#16. Castle Wetland Hydrology Enhancement Merced County

Castle Wetland Hydrology Enhancement



 Project will help to supply and maintain water over the shaded area (shown above)







 Left of road has been treated. Right side of road shows mature tamarisk that will be removed.



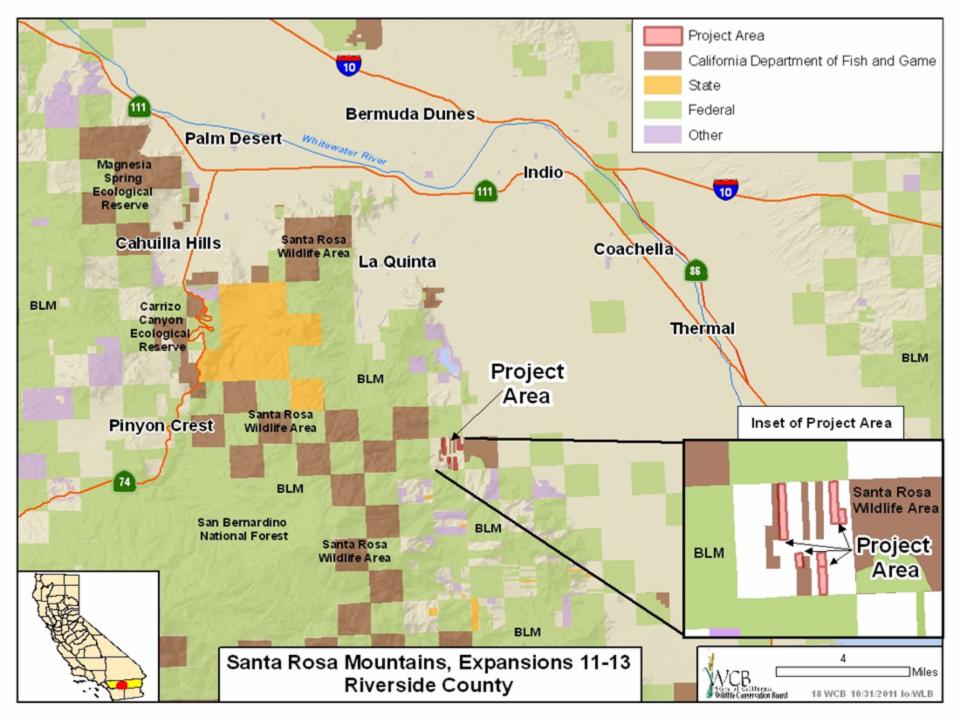
 Cut tamarisk which will be burned and re-sprouts treated with herbicide.



Tamarisk out-competing native willow growth in riparian area.



 Treatment area with monotypic stands of Tamarisk. For geographic perspective, Whitney Hatchery is in far background at base of mountain.



*#18. Santa Rosa Mountains, Expansions 11-13
Riverside County




Looking west over the acquisition area

*#18. Santa Rosa Mountains, Expansions 11-13 Riverside County



Looking north at one of the rock outcroppings

*#18. Santa Rosa Mountains, Expansions 11-13 Riverside County



Looking at one of the washes covering the properties.

*#18. Santa Rosa Mountains, Expansions 11-13 Riverside County

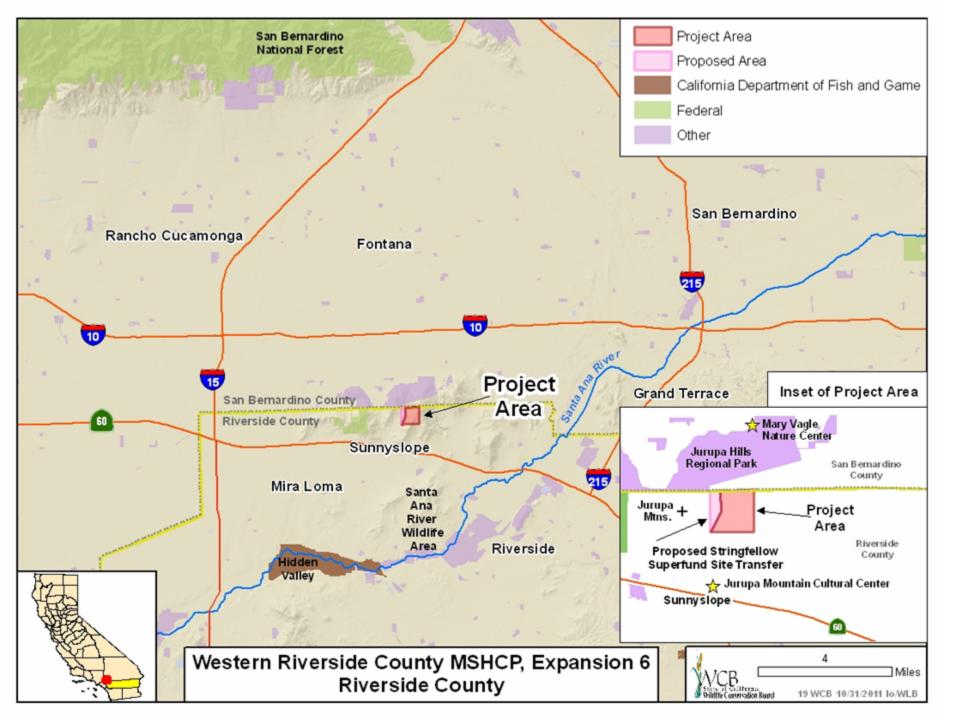


Looking west over the properties

*#18. Santa Rosa Mountains, Expansions 11-13 Riverside County



Additional rock outcroppings covering the properties



*#19. Western Riverside County MSHCP, Expansion 6 Riverside County



View looking east to open space 138± acres

*#19. Western Riverside County MSHCP, Expansion 6 Riverside County

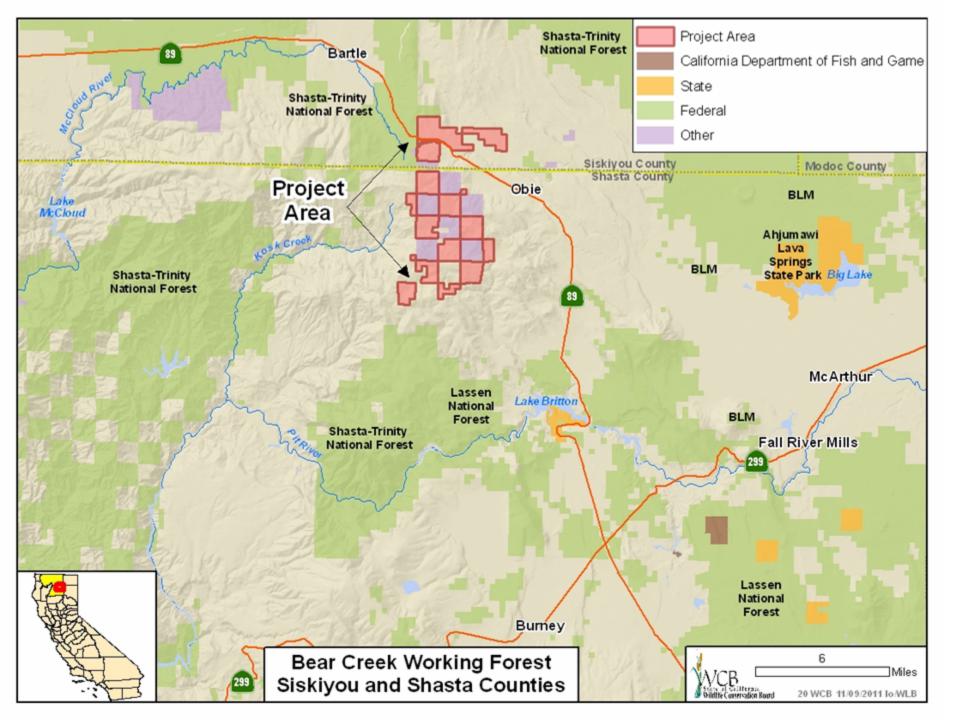


 View looking east toward open space 138± acres and peak of Jurupa Mountain

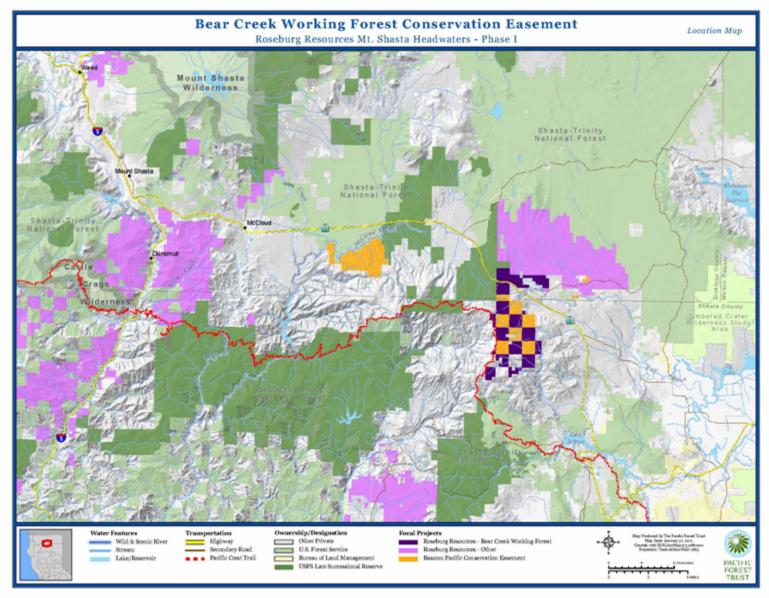
*#19. Western Riverside County MSHCP, Expansion 6 Riverside County



 View looking west/northwest to portion of property impacted by Stringfellow Superfund Site



#20. Bear Creek Working Forest Siskivou and Shasta Counties




#20. Bear Creek Working Forest Siskiyou and Shasta Counties




Looking Northwest at Mt. Shasta (PFT Photo)

#20. Bear Creek Working Forest Siskiyou and Shasta Counties



Pacific fisher (PFT Photo)

#20. Bear Creek Working Forest Siskiyou and Shasta Counties



Mature Forest (PFT Photo)

#20. Bear Creek Working Forest Siskiyou and Shasta Counties




Spotted Owl (Roseburg Resources Company photo)

#20. Bear Creek Working Forest Siskiyou and Shasta Counties

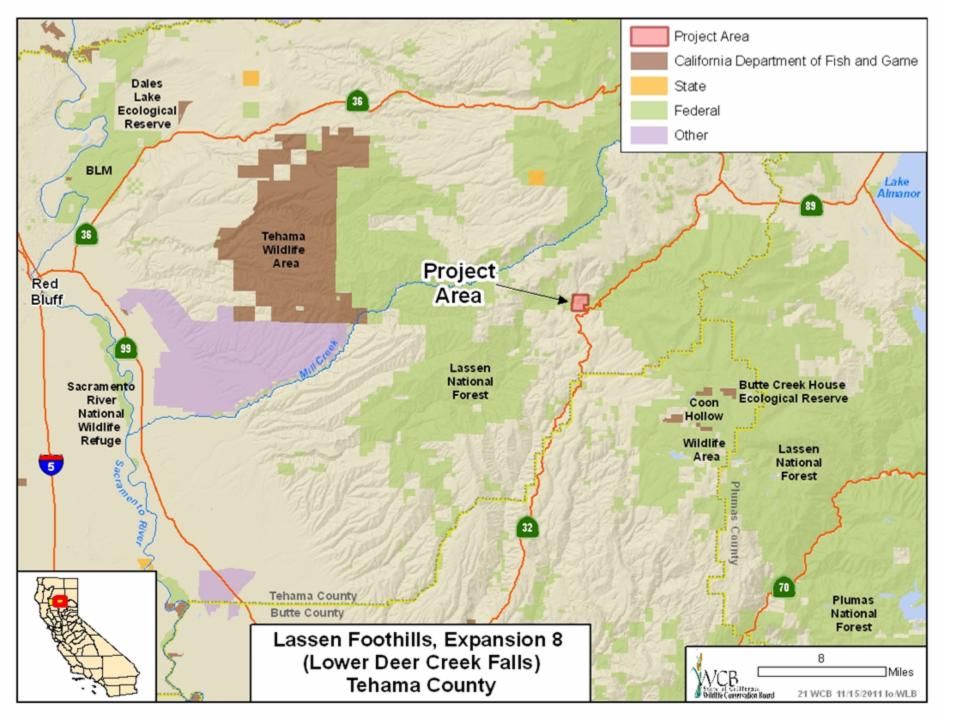


Meadow (PFT Photo)

#20. Bear Creek Working Forest Siskiyou and Shasta Counties



Bear Creek (PFT Photo)



#21. Lassen Foothills, Expansion 8(Lower Deer Creek Falls), Tehama County




View of property looking east

#21. Lassen Foothills, Expansion 8(Lower Deer Creek Falls), Tehama County




View of Lower Deer Creek Falls

#21. Lassen Foothills, Expansion 8(Lower Deer Creek Falls), Tehama County



View of Lower Deer Creek Canyon and falls

#21. Lassen Foothills, Expansion 8(Lower Deer Creek Falls), Tehama County

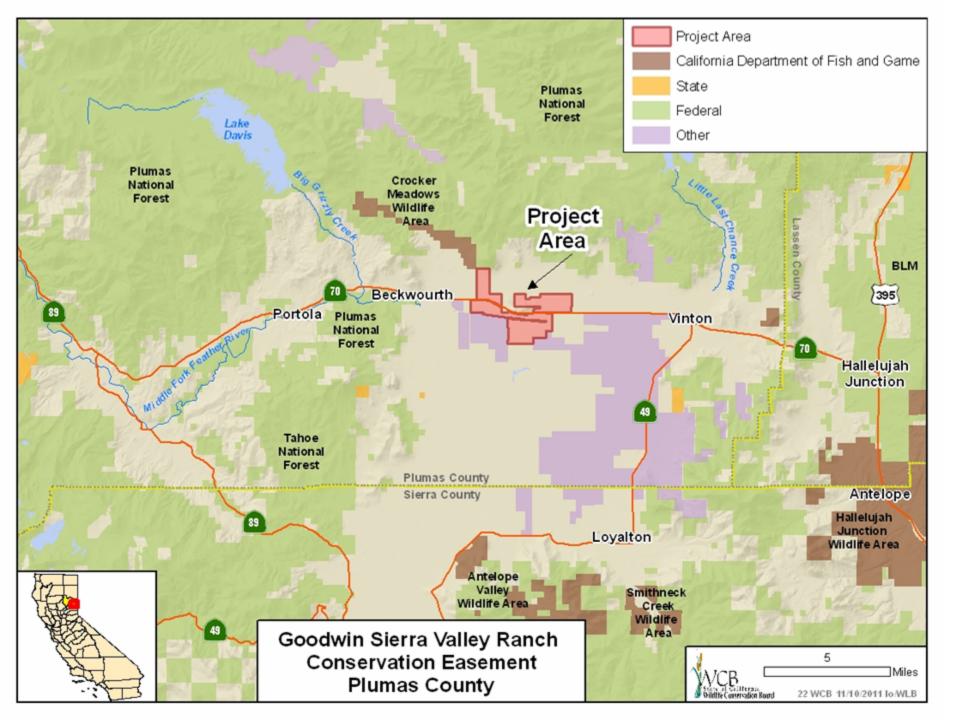


View of Lower Deer Creek

#21. Lassen Foothills, Expansion 8(Lower Deer Creek Falls), Tehama County



 View of fish ladder to be maintained by the Department of Fish and Game



#22. Goodwin Sierra Valley Ranch Conservation Easement, Plumas County



Wet meadow

#22. Goodwin Sierra Valley Ranch Conservation Easement, Plumas County



Looking southwest

#22. Goodwin Sierra Valley Ranch Conservation Easement, Plumas County



Looking north at an alfalfa field

#22. Goodwin Sierra Valley Ranch Conservation Easement, Plumas County

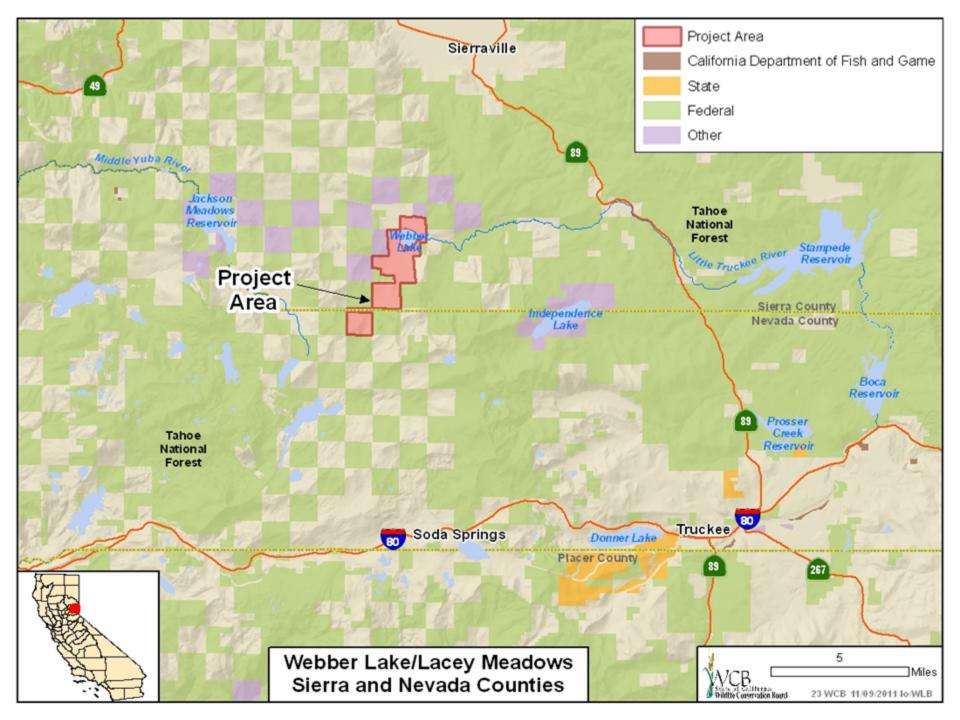


Looking west at a pond/wetland area

#22. Goodwin Sierra Valley Ranch Conservation Easement, Plumas County



Ranch headquarters in the background/cattle grazing



#23. Webber Lake/Lacey Meadows Sierra and Nevada Counties




Bald Eagles resting at Lacey Meadows (TDLT photo)

#23. Webber Lake/Lacey Meadows Sierra and Nevada Counties



Webber Lake (TDLT photo)

#22. Webber Lake/Lacey Meadows Sierra and Nevada Counties



Lacey Meadows (TDLT photo)

#23. Webber Lake/Lacey Meadows Sierra and Nevada Counties

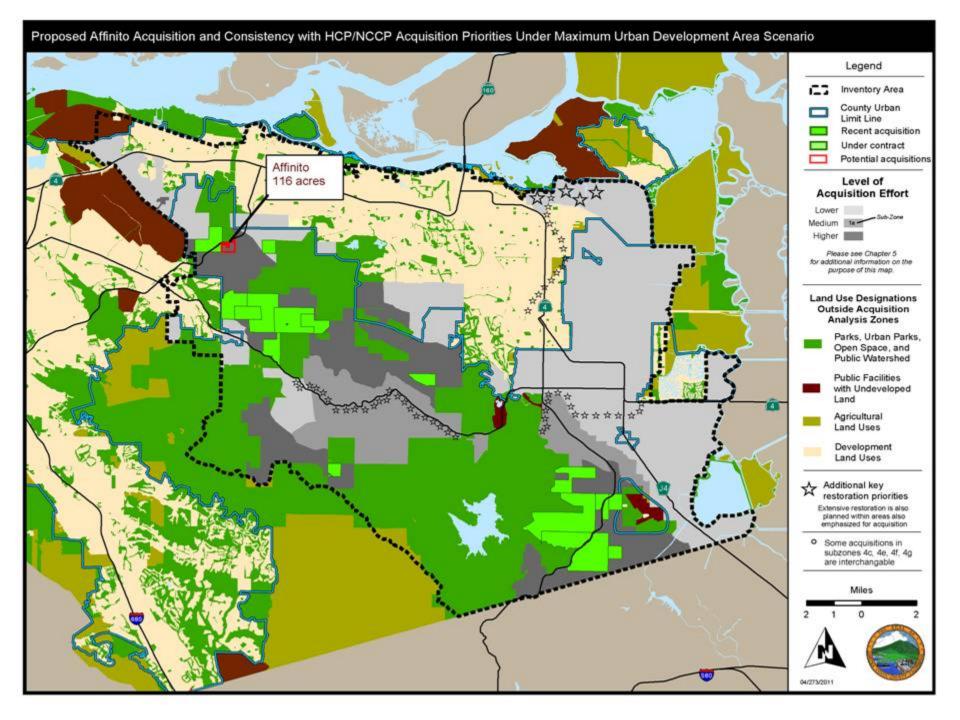


Lighting strike (photo by Dave Kalemba)

#23. Webber Lake/Lacey Meadows Sierra and Nevada Counties



• Lacey Meadows in the winter (TDLT photo)




#24. San Joaquin Multi-Species Conservation Plan 2008 (Affinito), Contra Costa County



Looking west over the property

#24. San Joaquin Multi-Species Conservation Plan 2008 (Affinito), Contra Costa County



Looking at one of the homes on the property

#24. San Joaquin Multi-Species Conservation Plan 2008 (Affinito), Contra Costa County

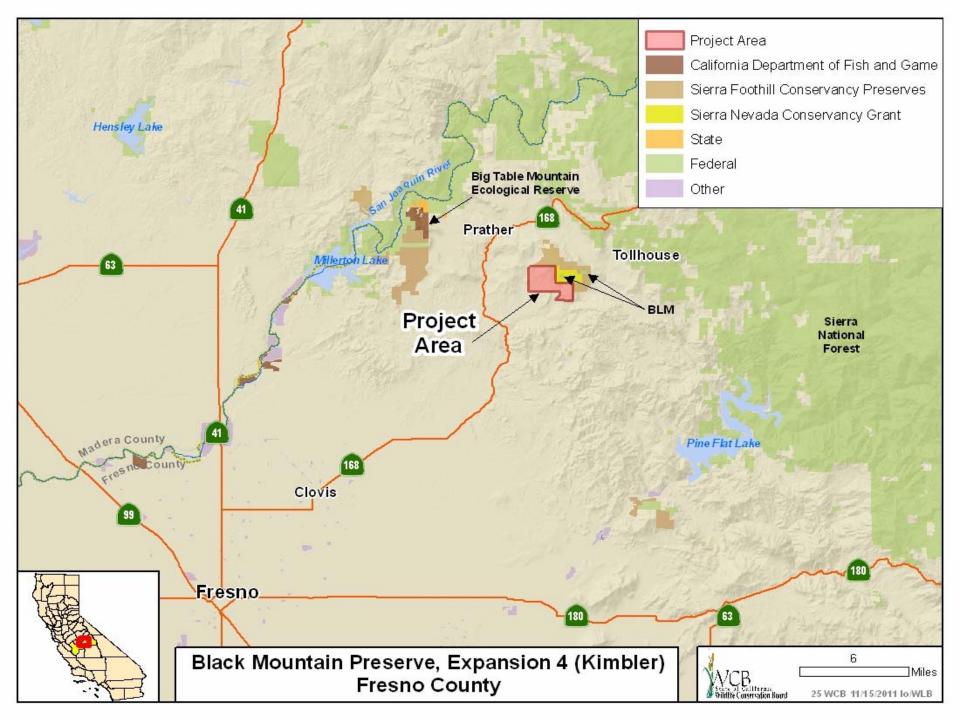


Looking east over the property

#24. San Joaquin Multi-Species Conservation Plan 2008 (Affinito), Contra Costa County



Looking at a manufactured home on the property



#25. Black Mountain Preserve, Expansion 4 (Kimbler), Fresno County



Looking south at ridge line

#25. Black Mountain Preserve, Expansion 4 (Kimbler), Fresno County




View from Granite outcropping of project area and Black Mountain

#25. Black Mountain Preserve, Expansion 4 (Kimbler), Fresno County



Carpenteria bush and flower found in the vicinity of Black Mountain

#25. Black Mountain Preserve, Expansion 4 (Kimbler), Fresno County



Ridge top looking north at Black Mountain