

#6. Lake Earl Wildlife Area Trail Improvements Del Norte County

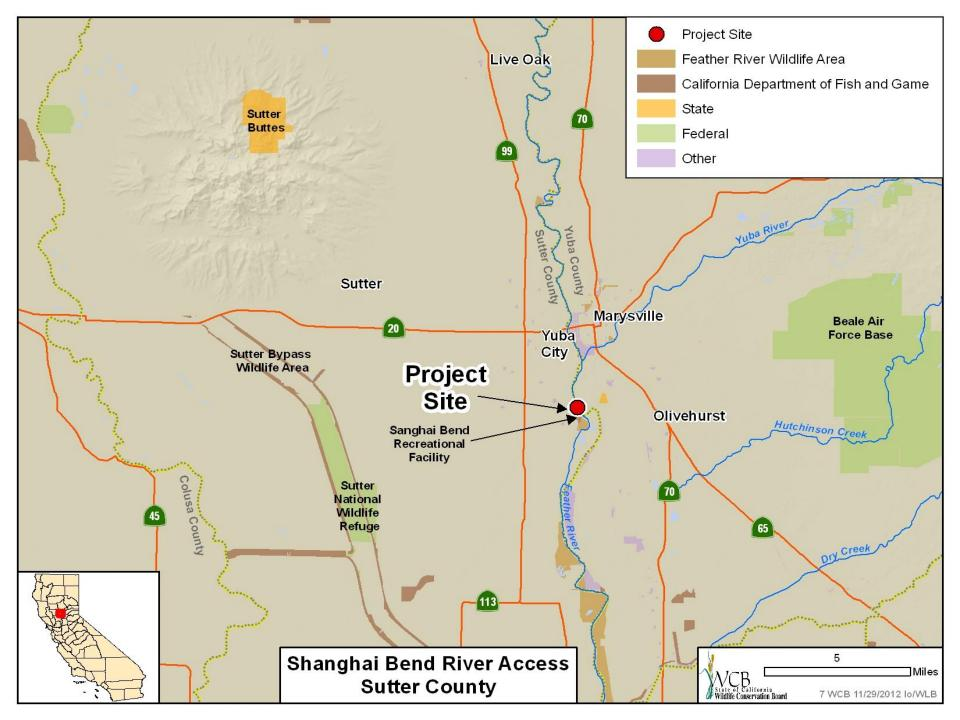


Signs and Kiosks at the wildlife area are in need of replacement

#6. Lake Earl Wildlife Area Trail Improvements
Del Norte County



Signs and Kiosks at the wildlife area are in need of replacement





 View of Property from levee looking east. Dirt trail is approximate border of Shanghai Bend Recreational Facility




Property looking north



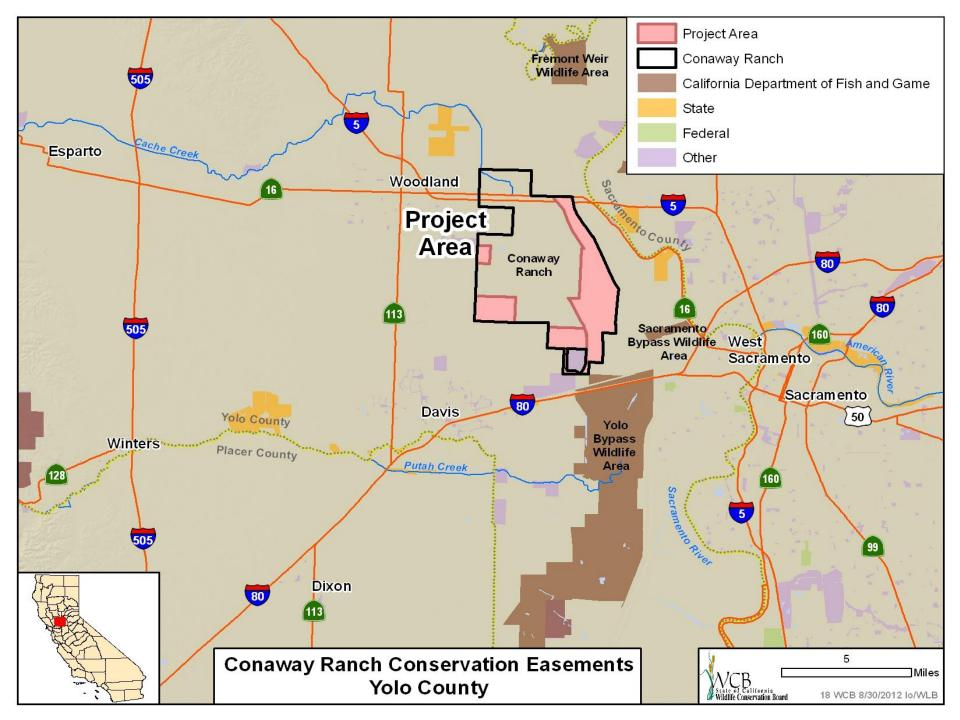
 Riverbank of property looking north from Shanghai Bend Recreational Facility



Riverbank looking south from northern border of property

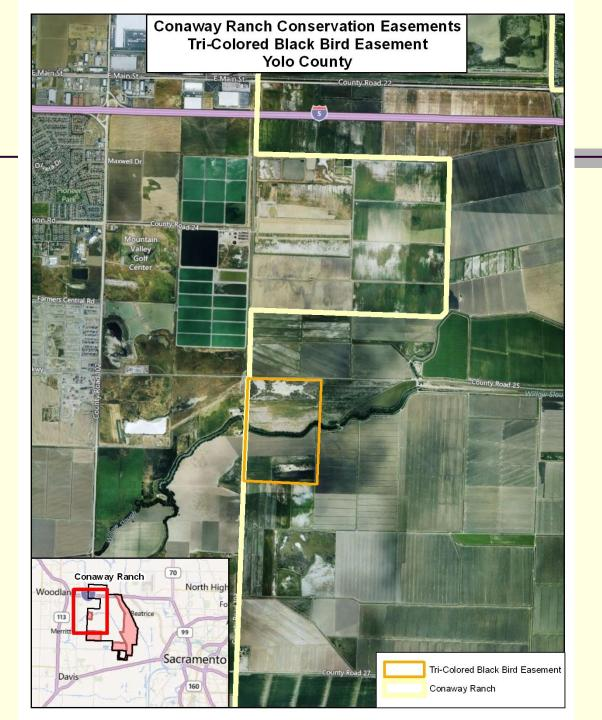


Border of property and Shanghai Bend Recreational Facility













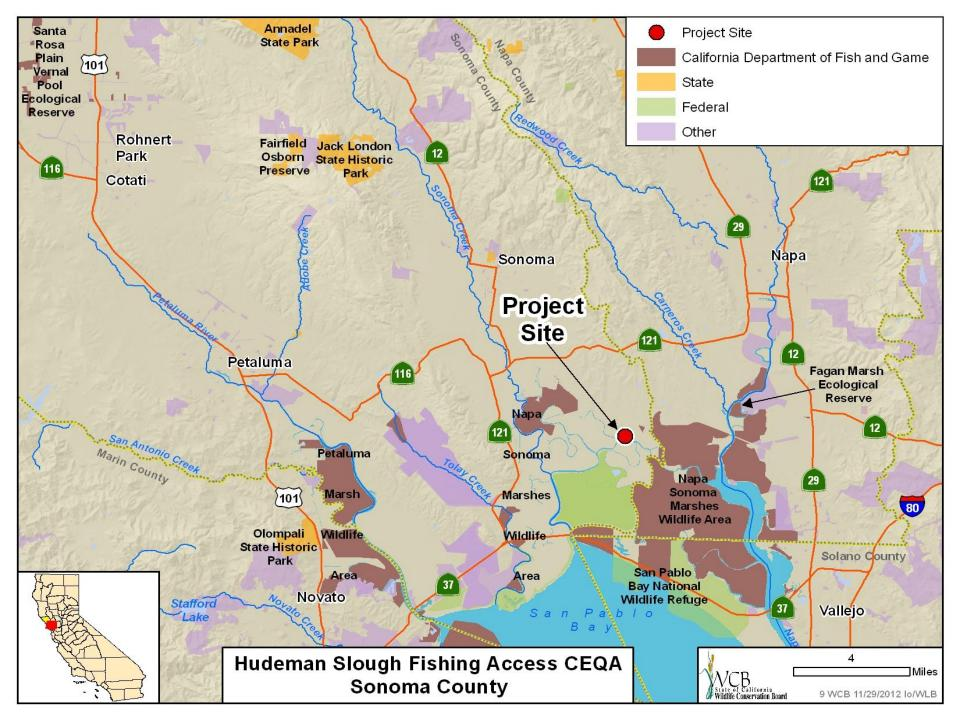
8. Conaway Ranch Conservation Easement Yolo County



8. Conaway Ranch Conservation Easement Yolo County

Valuation

AG Easement Before 4,000 acres @ \$4,750/acre After 4,000 acres @ \$3,500/acre Reduction of Value	\$19,000,000 <u>14,000,000</u> \$ 5,000,000
Swainson's Hawk Easement	
Before 1,000 acres @ \$7,000/acre	\$7,000,000
After 1,000 acres @ \$ 4,000/acre	4,000,000
Reduction of Value	\$ 3,000,000
Giant Garter Snake Easement Before 1,000 acres @ \$7,000/acre After 1,000 acres @ \$4,000/acre Reduction of Value	\$7,000,000 <u>4,000,000</u> \$ 3,000,000
Tri-Colored Black Bird Easement	
Before 224 acres @ \$7,500/acre	\$1,680,000
After 224 acres @ \$ 3,929/acres	880,000
Reduction of Value	\$ 800,000





Ramp with deposited mud



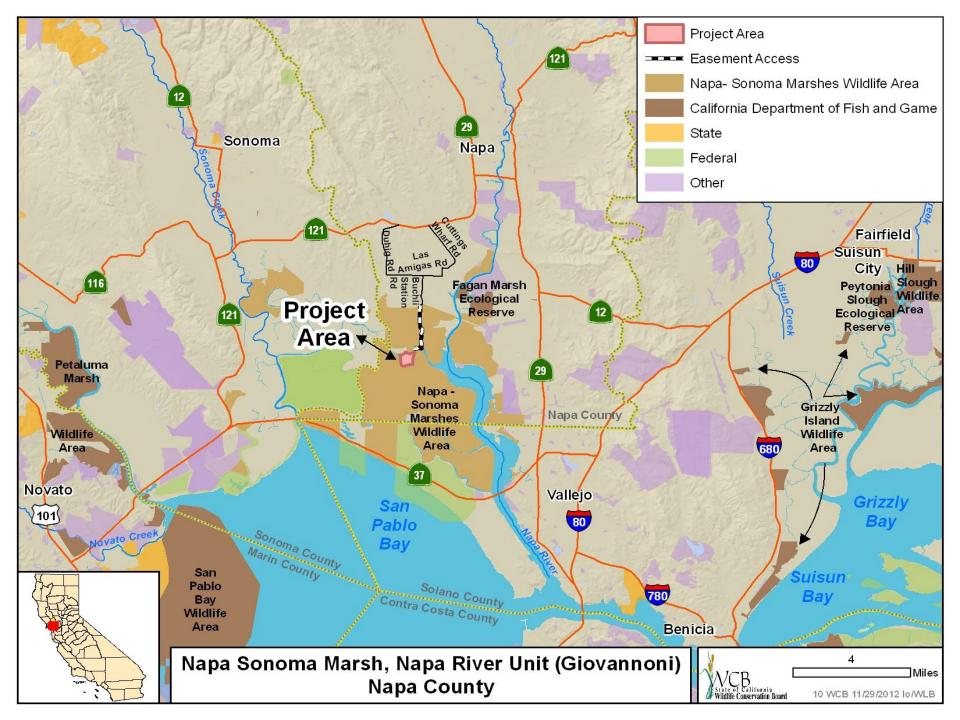
Gangway and dock twisting through tidal action and sediment deposits



Failing decking on dock



Repair in 2011 shown at high tide, temporarily keeping the dock usable




#10. Napa Sonoma Marsh, Napa River Unit (Giovannoni)
Napa County



Looking north at the Giovannoni Property

#10. Napa Sonoma Marsh, Napa River Unit (Giovannoni)
Napa County



Northwest view of the levee and slough

#10. Napa Sonoma Marsh, Napa River Unit (Giovannoni)
Napa County



West toward Little Russ Island

#10. Napa Sonoma Marsh, Napa River Unit (Giovannoni)
Napa County

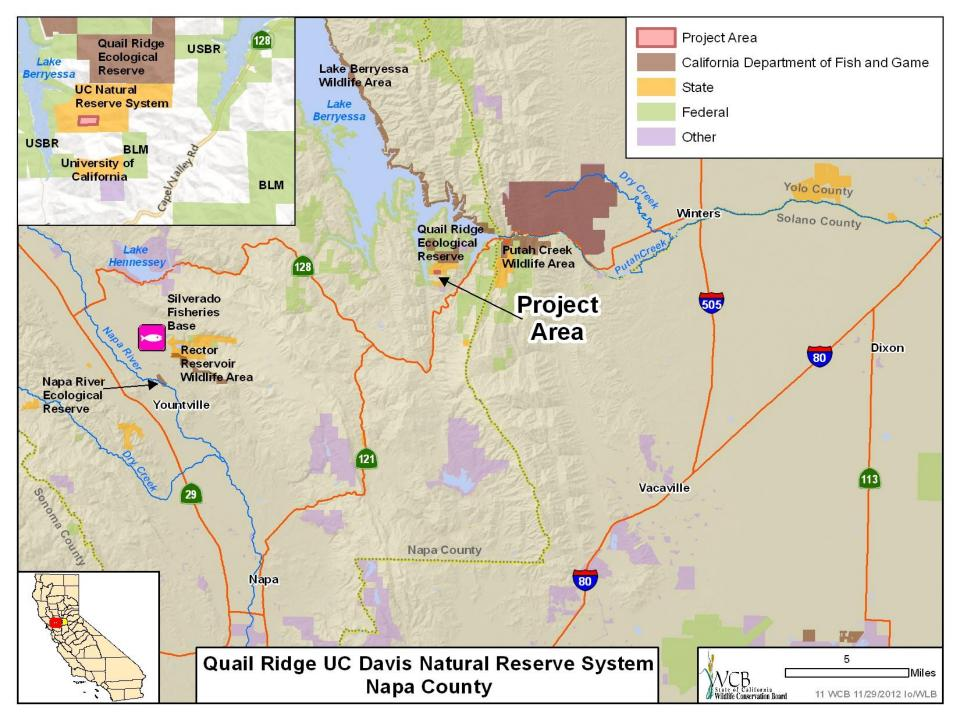


Levee and Devil's Slough

#10. Napa Sonoma Marsh, Napa River Unit (Giovannoni)
Napa County




Levee encroachment on Giovannoni Property




#11. Quail Ridge UC Davis Natural Reserve System Napa County

 Decker Pond, a seasonal stock pond used by university researchers



#11. Quail Ridge UC Davis Natural Reserve System Napa County

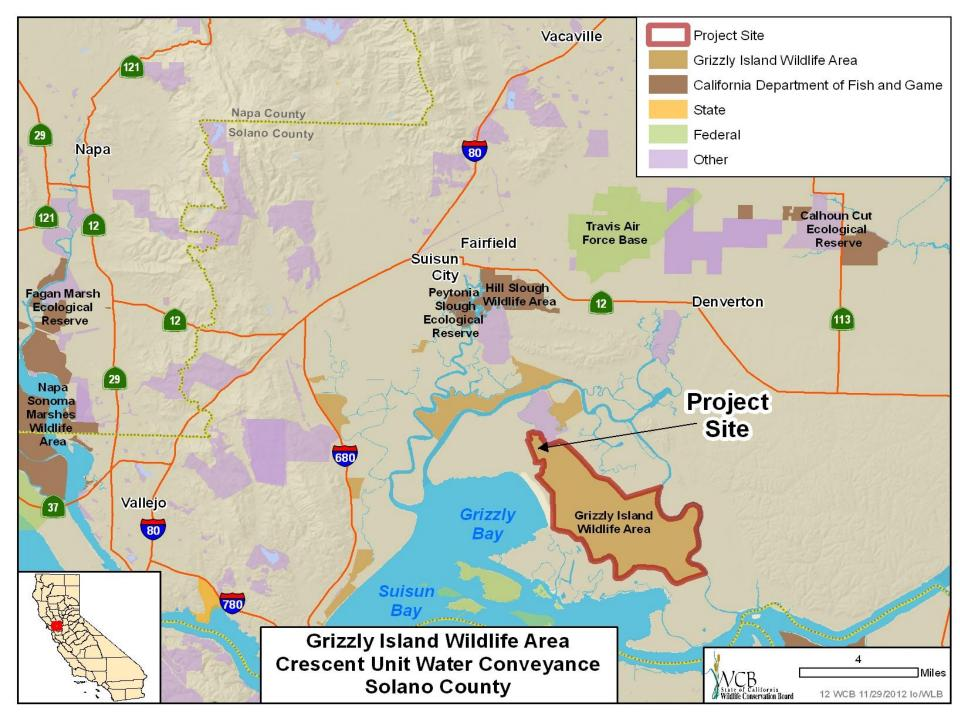


View from the west with deer in the background

#11. Quail Ridge UC Davis Natural Reserve System Napa County



 Easterly view above Decker Pond of university research equipment



#12. Grizzly Island WA, Crescent Unit Water Conveyance Solano County



Existing ditch in Crescent Unit that will be connected to new water supply ditch. Notice the rusted out water control structure pipe.

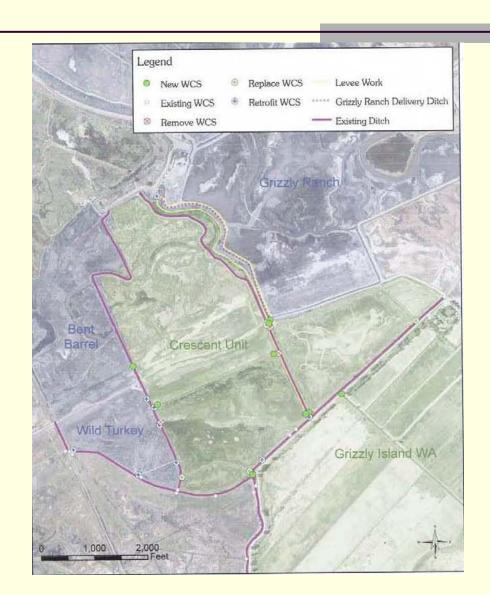
#12. Grizzly Island WA, Crescent Unit Water Conveyance Solano County



Existing junction of where the supply ditch will be connected to the Crescent Unit. The water will be piped under the fence and country road to the Crescent unit.

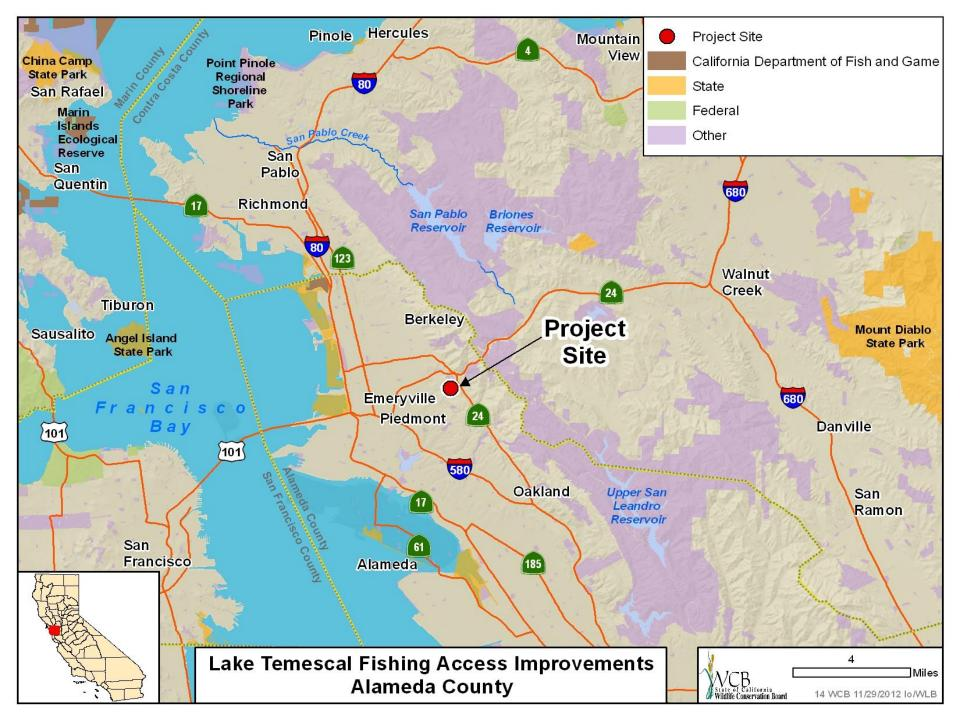
#12. Grizzly Island WA, Crescent Unit Water Conveyance Solano County

Water Delivery Improvement




#13. East Contra Costa NCCP/HCP (Alaimo)
Contra Costa County (pulled)

This proposal was withdrawn from consideration at this time





One of two piers to be replaced



One of two piers to be replaced



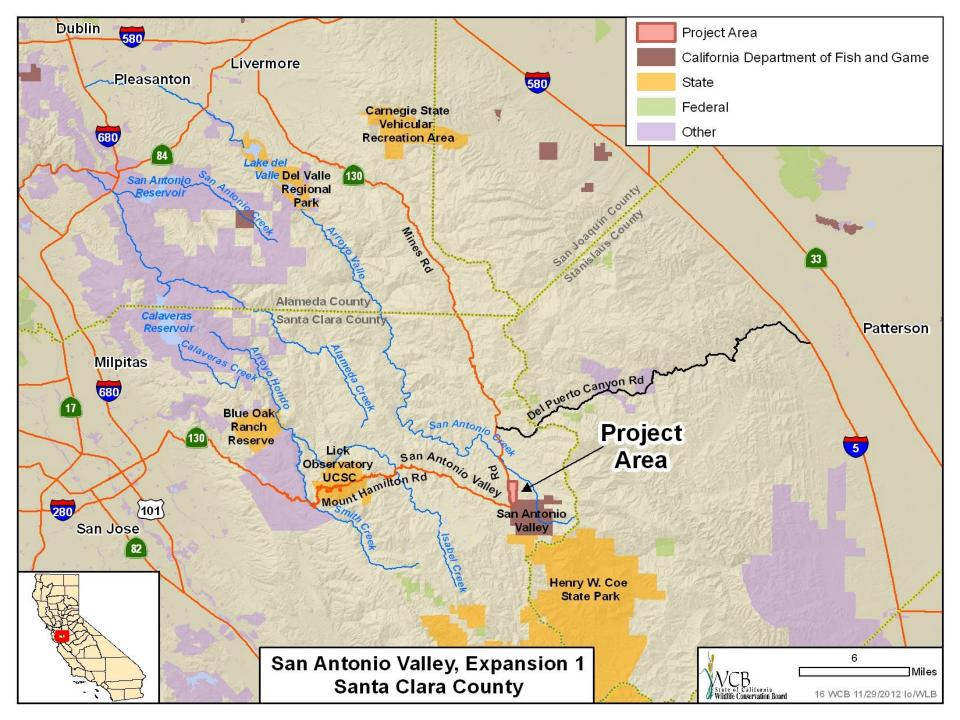
Erosive bank to be stabilized



Restroom doors to be widened

#15. SJRP Riverbottom Park and Schneider Property Habitat Restoration Fresno and Madera Counties (pulled)

This proposal was withdrawn from consideration at this time



#16. San Antonio Valley Ecological Reserve Expansion Santa Clara County

The property is characterized by rolling foothills and grassy meadows dotted with oak trees, manzanita and chaparral




#16. San Antonio Valley Ecological Reserve Expansion Santa Clara County



The property includes a prominent water feature

#16. San Antonio Valley Ecological Reserve Expansion Santa Clara County

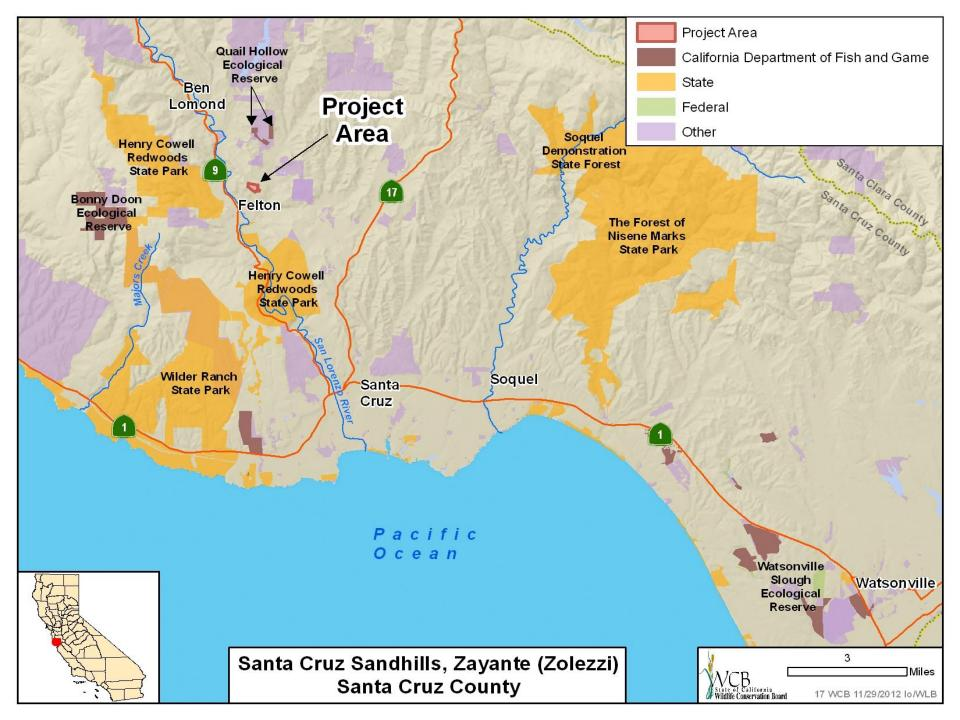


The property serves as habitat for Tule elk. The elk's migration trail traverses the property

#16. San Antonio Valley Ecological Reserve Expansion Santa Clara County



The property will become an addition to DFG's South Valley Ranch Wildlife Area.



#17. Santa Cruz Sandhills, Zayante (Zolezzi) Santa Cruz County

Federally endangered Ben Lomond wallflower



#17. Santa Cruz Sandhills, Zayante (Zolezzi)
Santa Cruz County



Extraordinarily rare sand parkland habitat

#17. Santa Cruz Sandhills, Zayante (Zolezzi)
Santa Cruz County

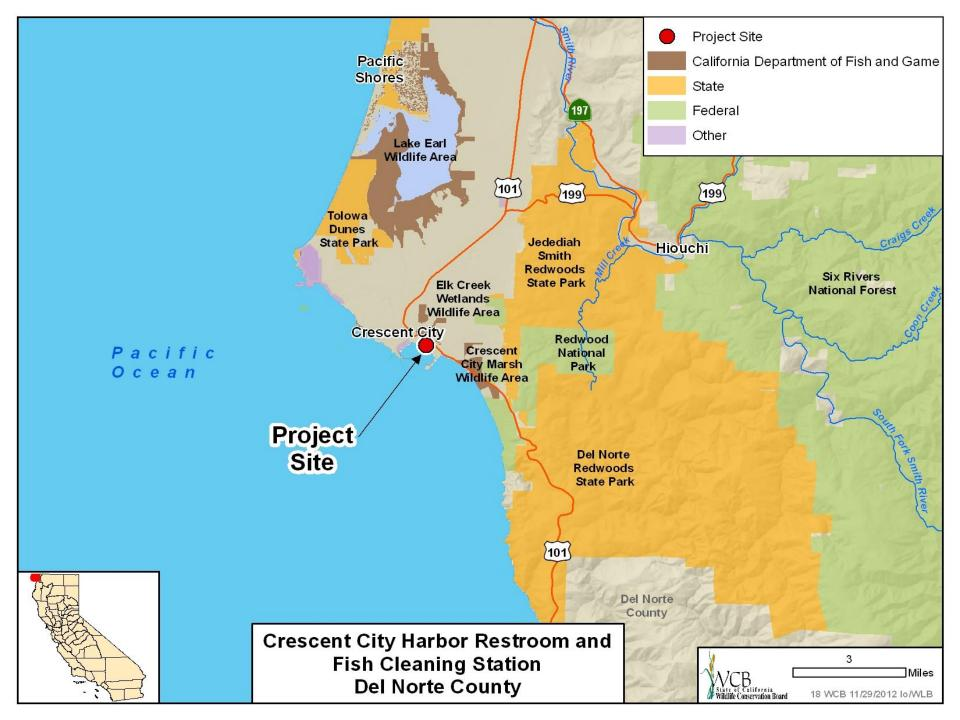


Mount Hermon june beetle on sand

#17. Santa Cruz Sandhills, Zayante (Zolezzi)
Santa Cruz County

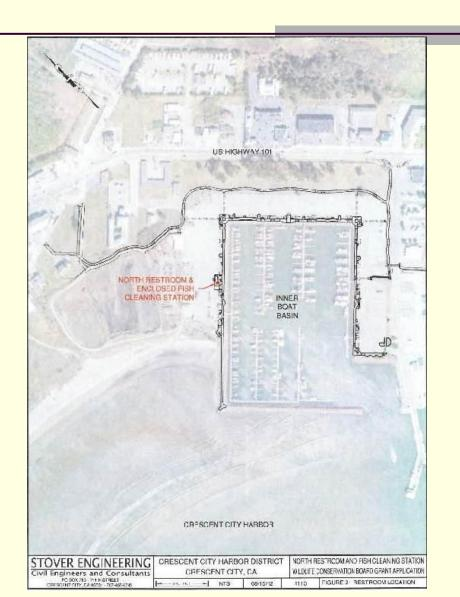


Endemic Ben Lomond buckwheat



#18. Crescent City Harbor Restroom and Fish Cleaning Station Del Norte County

 Location of restroom and fish cleaning station to be constructed at the Crescent City harbor



#18. Crescent City Harbor Restroom and Fish Cleaning Station Del Norte County



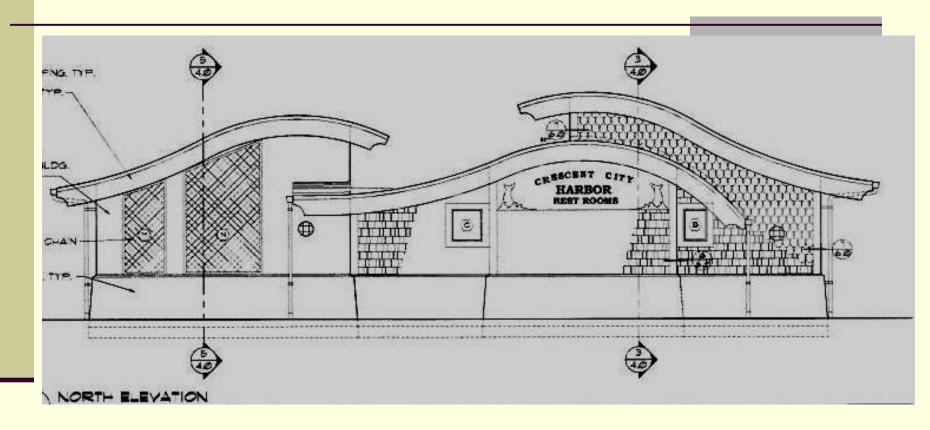
 North Restroom and Fish Cleaning Station site location looking southerly across the Inner Boat Basin

#18. Crescent City Harbor Restroom and Fish Cleaning Station Del Norte County

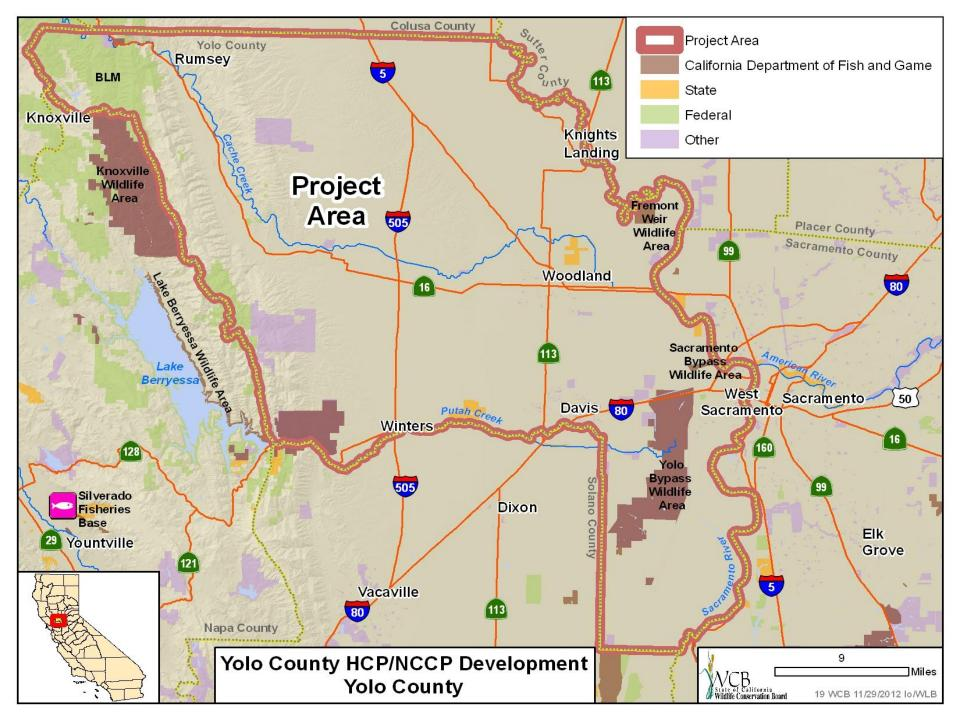


 North Restroom and Fish Cleaning Station site location looking easterly across the Inner Boat Basin

#18. Crescent City Harbor Restroom and Fish Cleaning Station Del Norte County



 Architectural drawings of restroom and fish cleaning station



#19. Yolo County HCP/NCCP Development Yolo County



Vernal Pool

#19. Yolo County HCP/NCCP Development Yolo County



Native Grasslands at Conaway Ranch

#19. Yolo County HCP/NCCP Development Yolo County



Burrowing Owl and burrows in grassland

#19. Yolo County HCP/NCCP Development Yolo County



Irrigated pasture

#19. Yolo County HCP/NCCP Development Yolo County



Alfalfa field

#19. Yolo County HCP/NCCP Development Yolo County

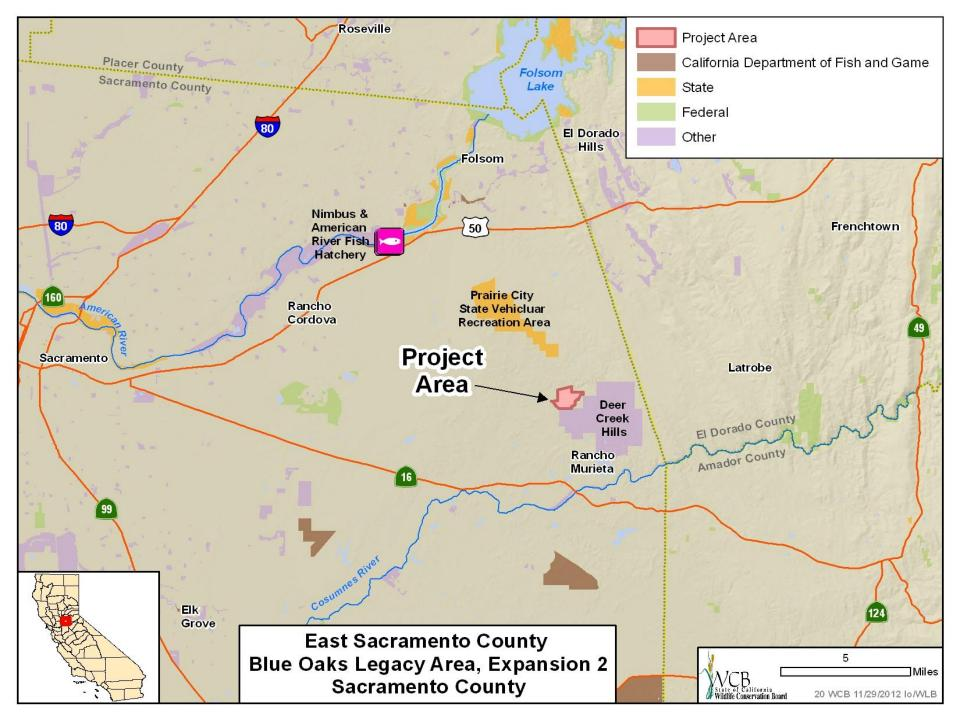


Tri-colored blackbird

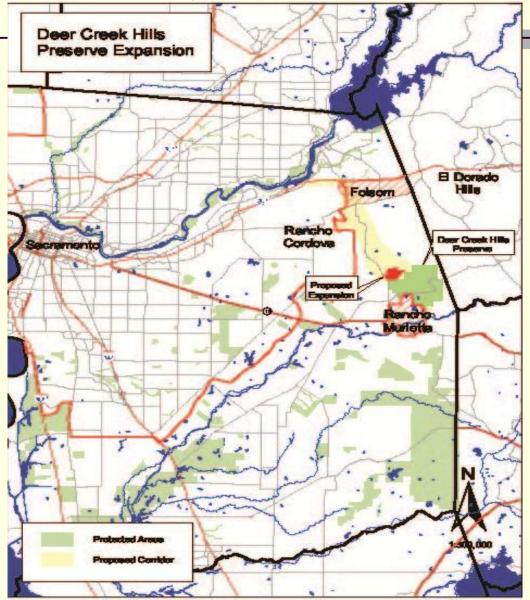
#19. Yolo County HCP/NCCP Development Yolo County



Vernal pool and grassland habitats



#20. East Sacramento County Blue Oaks Legacy Area, Exp. 2 Sacramento County



#20. East Sacramento County Blue Oaks Legacy Area, Exp. 2 Sacramento County




Easterly view of Deer Creek

#20. East Sacramento County Blue Oaks Legacy Area, Exp. 2 Sacramento County



 Southerly view of open space grassland and oak woodland in the background


#20. East Sacramento County Blue Oaks Legacy Area, Exp. 2 Sacramento County

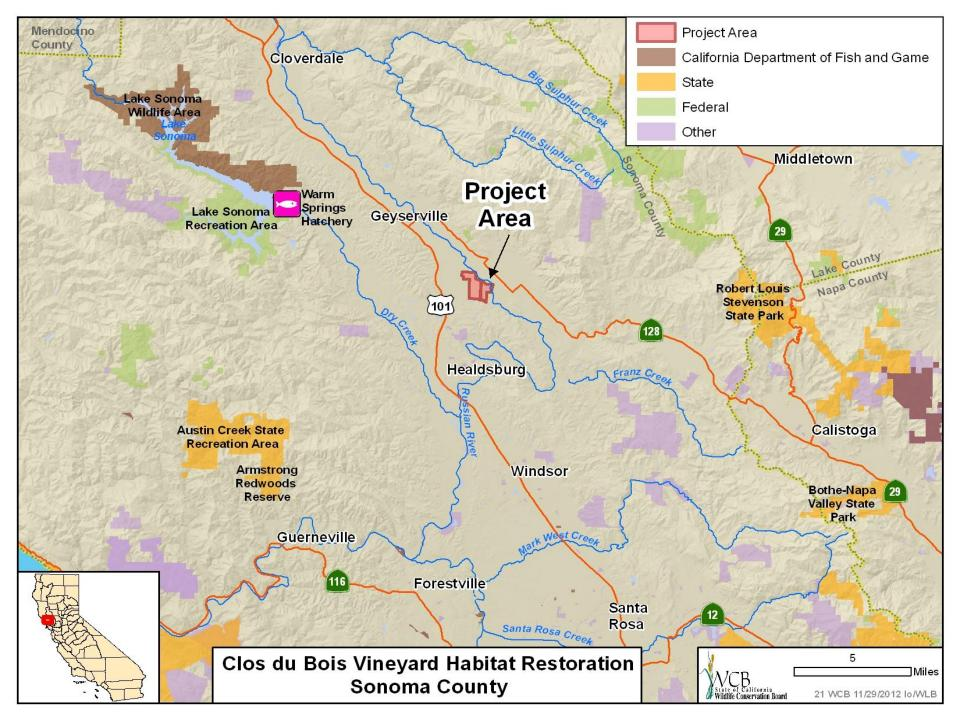


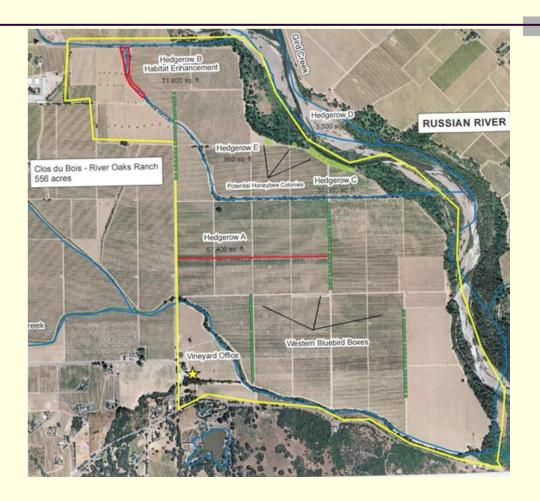
Westerly view of subject property

#20. East Sacramento County Blue Oaks Legacy Area, Exp. 2 Sacramento County

 Youth group participating in the YES (Youth, Education, and Stewardship) program administered on the Deer Creek Hills Preserve







Aerial view of Clos du Bois Vineyard



This road will host blue bird boxes



Hedgerow A will be planted along with existing prune trees



Location of Hedgerow B



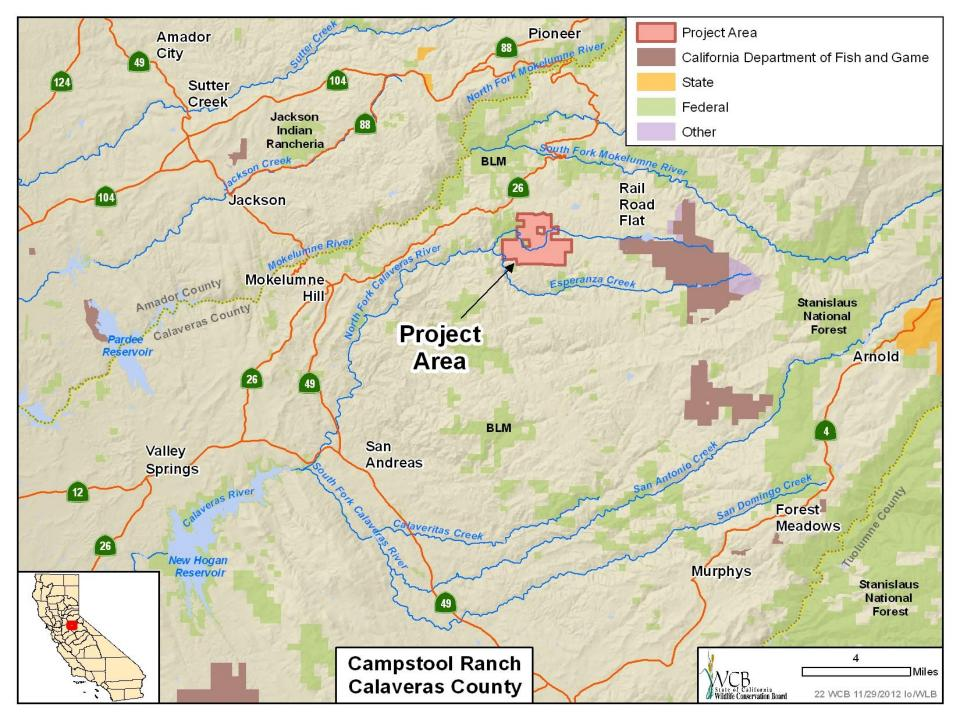
Location of Hedgerow E



Location of Hedgerow C



Example of recent hedgerow plantings located at The Center's office



#22. Campstool Ranch Calaveras County



Timber stands and habitat on the Property

#22. Campstool Ranch Calaveras County



Viewshed through managed forest area

#22. Campstool Ranch Calaveras County




Historic stone flumes on the property

#22. Campstool Ranch Calaveras County

Historic stone flumes on the Property




#22. Campstool Ranch Calaveras County

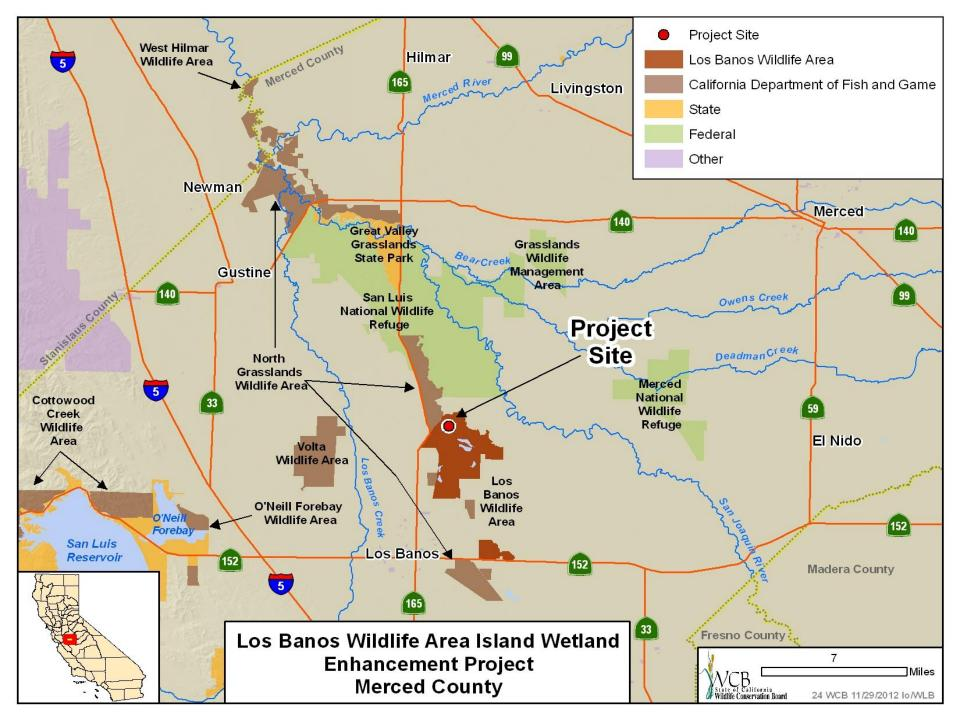


Historic mining tunnel

#22. Campstool Ranch Calaveras County



Markers showing a link to the family history on the property





#23. Los Banos WA, Island Wetland Enhancement Merced County



Two pumps to be rehabilitated and a solar array to be installed

#23. Los Banos WA, Island Wetland Enhancement Merced County



Debris to be removed

#23. Los Banos WA, Island Wetland Enhancement Merced County

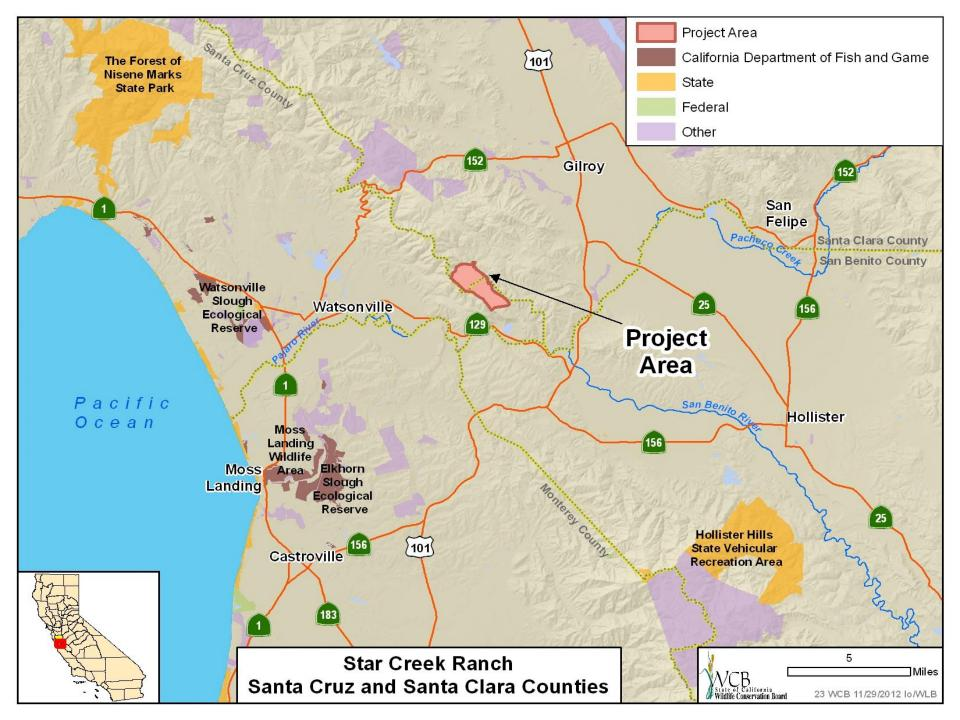



Fence to be removed and replaced

#23. Los Banos WA, Island Wetland Enhancement Merced County



Trail to be resurfaced and interpretive panels added






 Typical view of Star Creek Ranch – Sierra Azul Range of the southern Santa Cruz Mountains



Star Creek Ranch near Atherton Peak




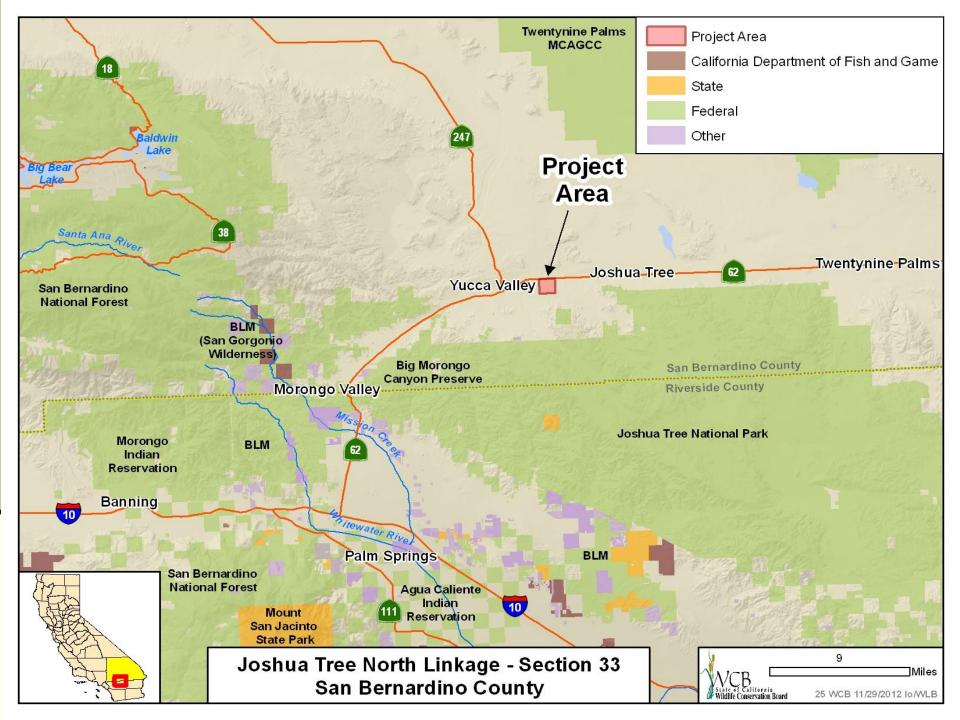
View of the lower slopes and drainages of Star Creek Ranch



Typical view of subject property

View of the forested area of Star Creek Ranch






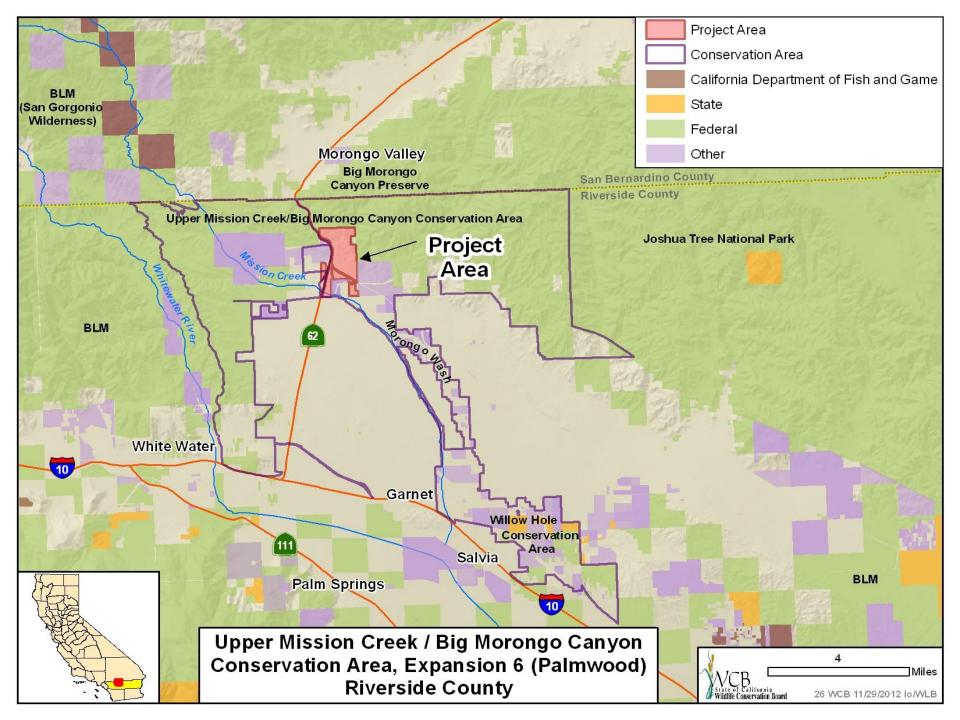
#25. Joshua Tree North Linkage - Section 33 San Bernardino County



#25. Joshua Tree North Linkage - Section 33 San Bernardino County



View of San Gorgonio from Section 33, Joshua Tree




#26. Upper Mission Creek / Big Morongo Canyon Conservation Area, Expansion 6 (Palmwood) Riverside County



Looking North from North Indian Canyon Drive

#26. Upper Mission Creek / Big Morongo Canyon Conservation Area, Expansion 6 (Palmwood) Riverside County

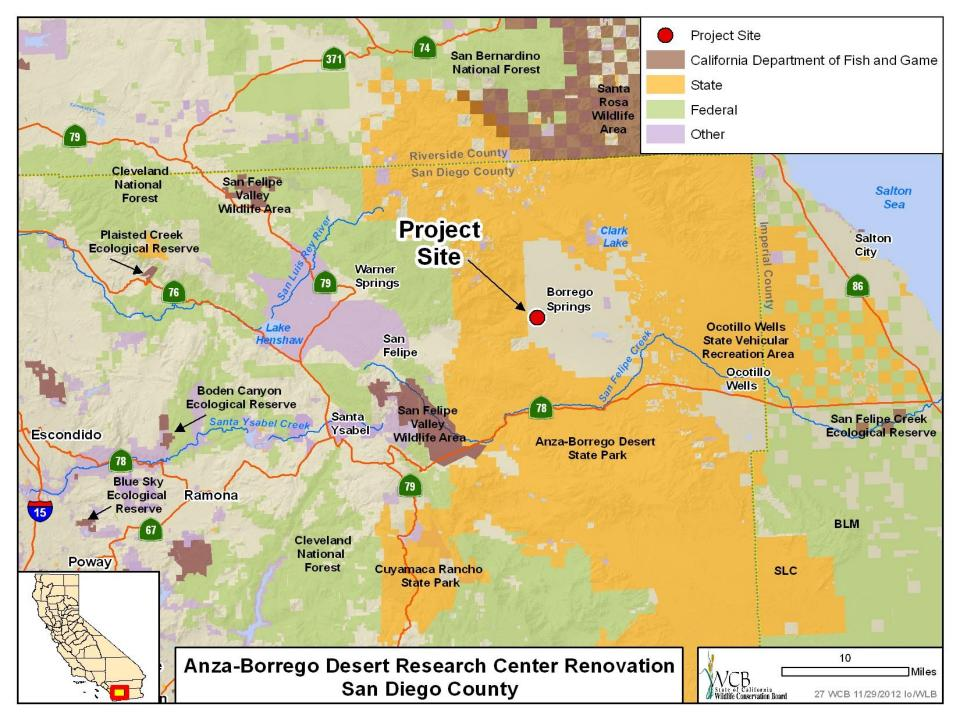


Looking West across State Route 62

#26. Upper Mission Creek / Big Morongo Canyon Conservation Area, Expansion 6 (Palmwood) Riverside County



Looking South/Southwest from North Indian Canyon Drive



#27. Anza-Borrego Desert Research Center Renovation San Diego County



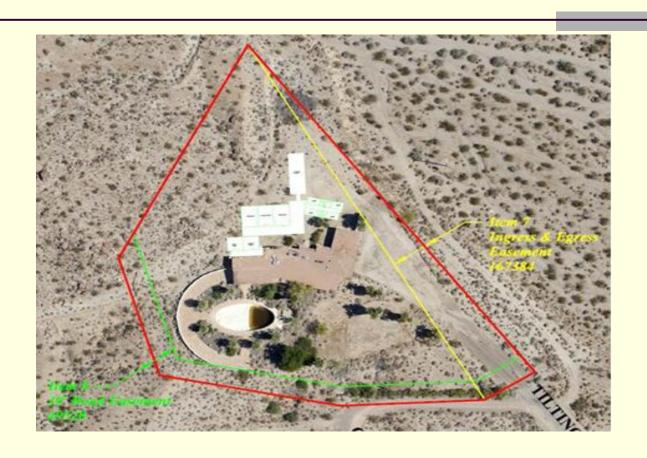
 Borrego Springs Desert Club building will serve as the Steele Burnand Anza Borrego Desert Research Center for research and educational activities

#27. Anza-Borrego Desert Research Center Renovation San Diego County

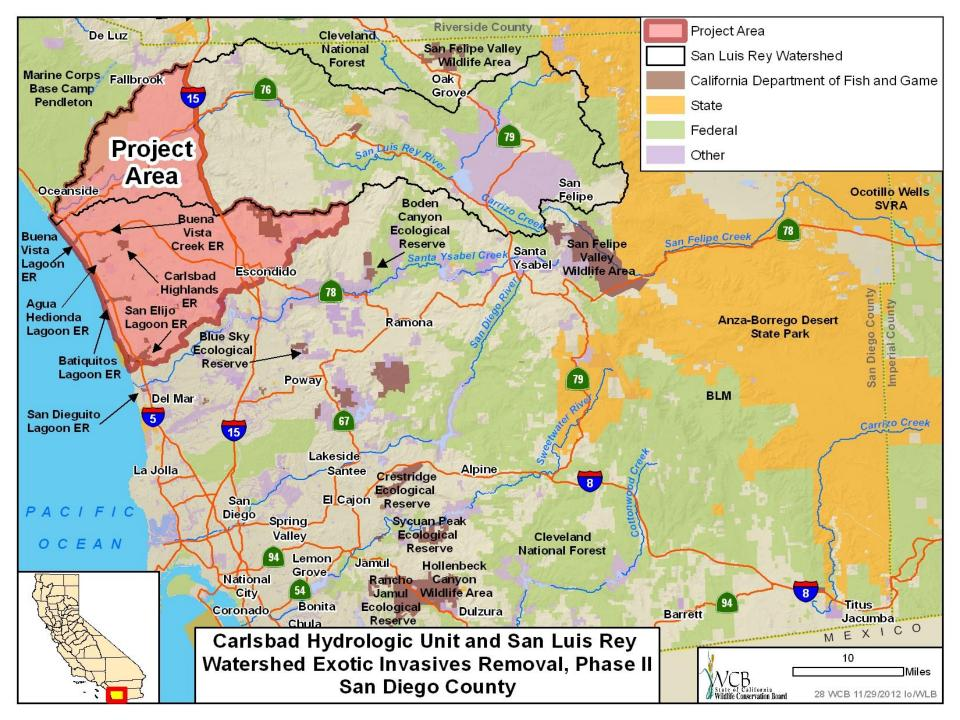


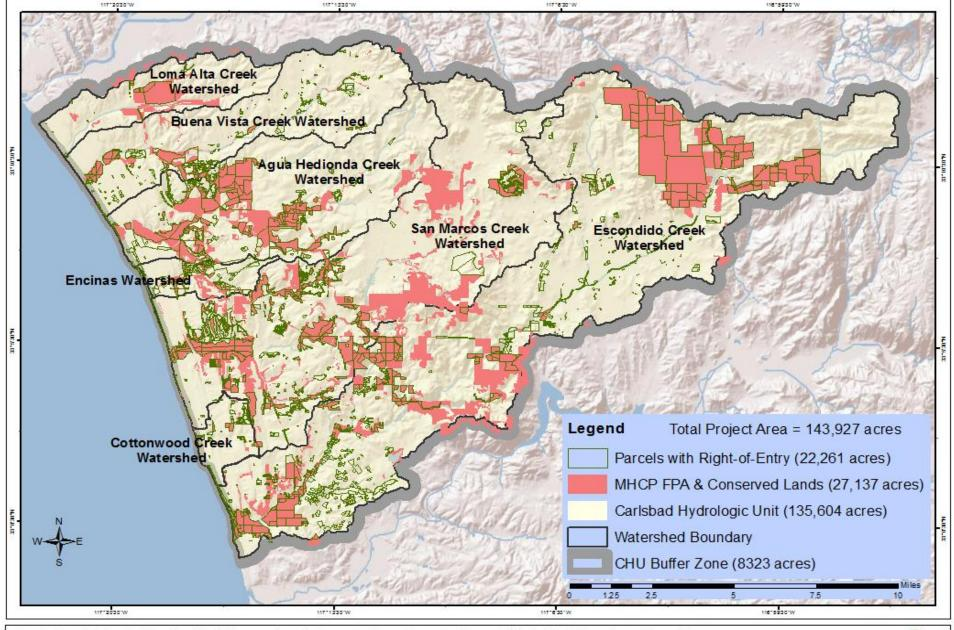
The project will expand the footprint of the facilities

#27. Anza-Borrego Desert Research Center Renovation San Diego County



Artist rendering of what the new footprint will look like adjacent to the existing facility

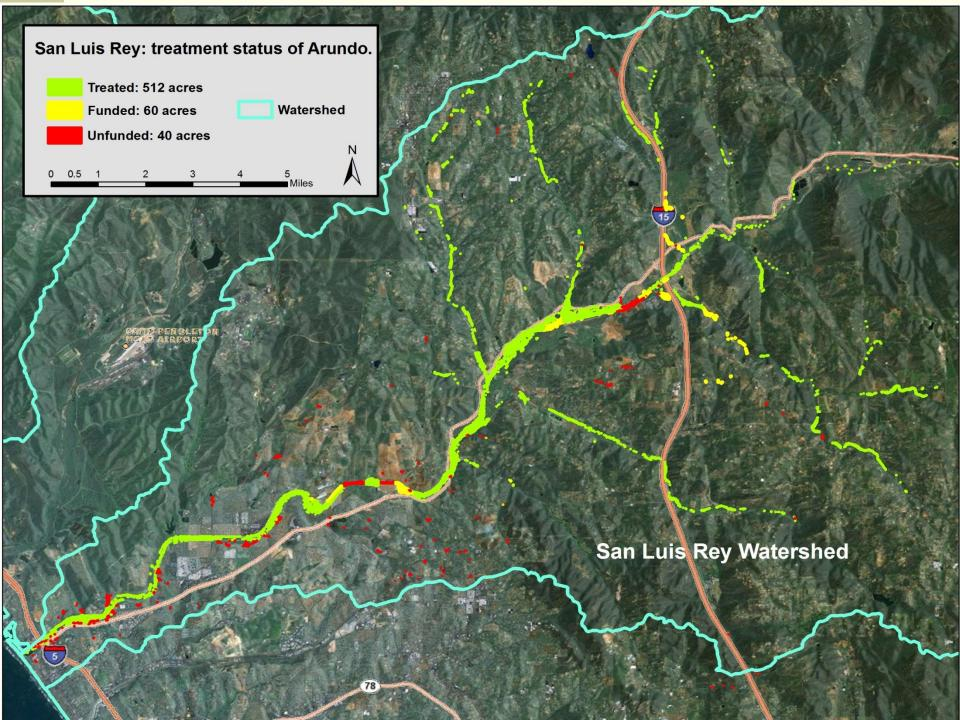




Carlsbad Hydrologic Unit Invasive Vegetation Control and Habitat Restoration Program

Areas outlined in green indicate properties where landowners granted permission to treat invasive species to the Program. Red-shaded areas indicate Focused Planning Area under the Multiple Habitat Conservation Program as well as SANDAG's Conserved Lands database.








Pampas grass, Canary Island date palm, and iceplant infestation in the Encinas Creek floodplain, which contains potential habitat for Least Bell's Vireo.




Riparian zone in Buena Vista Creek infested with giant reed; site is approximately one-half mile upstream of the Buena Creek Ecological Reserve.

#28. Carlsbad Hydrologic Unit and San Luis Rey Watershed Exotic Invasives Removal, Phase II San Diego County



Castor bean and non-native grasses dominate hillsides surrounding this tributary to Agua Hedionda Creek in Carlsbad, CA; site is approximately one mile away from the Agua Hedionda Lagoon Ecological Reserve.



Castor bean, giant reed, and gum tree infestation in the Escondido Creek floodplain; infestation is approximately 1.5 miles upstream of the San Elijo Lagoon Ecological Reserve.



Canary Island date palm and gum tree infestation in Escondido Creek floodplain in the Ford Wildlife Habitat Preserve, adjacent to the San Elijo Lagoon Ecological Reserve.

#28. Carlsbad Hydrologic Unit and San Luis Rey Watershed Exotic Invasives Removal, Phase II San Diego County





 Arundo was reduced and allowed to re-sprout,
 Arundo shows effect of early March 2008 treatment Replanting is two years old