Mobile GIS in Emergency Response: Technology Primer and Case Study

> Andrew Milanes, GISP Environmental Science Services, Inc.

OSPR/Chevron Oil Spill Response Technology Workshop

Chevron Park, San Ramon, California February 26 – 28, 2013



Environmental Science Services, Inc. (Es²)

- Registered engineering firm in the State of Louisiana, Established in 1996.
- Provides a wide range of environmental consulting and science support services for industry and government.
- Specializing in current and accurate map-based applications and geodatabases to meet today's environmental challenges.
- Two full-time GIS Professionals (GISP) on-staff.
- Over 20 years of spill response experience.



GIS Platform for Emergency Response



GIS Server Enterprise GIS Data Web Services Dynamic Sensor Data (AIS, vehicles tracking, etc.)



GIS Platform for Emergency Response

- **Connected** Real-Time updates from the field to the command center.
- Rapid Deploy in days, not weeks or months.
- Hosted (Cloud-Based) Secured in a state of the art facility. Data is sequestered and only available to authorized users.
- Enterprise Class Built on industry standard platforms including ESRI ArcGIS Server and Microsoft SQL Server database.
- Flexible Scale up & scale down projects.
- **Cost Effective** You control the cost.



Mobile GIS for Emergency Response

- Connected Upload data from the mobile device to the server in real-time. Ability to cache the data when disconnected.
- Rapid Mobile device downloads the project and data from the server. No
 pre-loaded data required.
- Hosted (Cloud-Based) When connected, all data is instantly transmitted to the server. If the device is lost, the data is safe.
- Enterprise Class Powerful mobile applications built on the ESRI platform.
- Flexible Mobile device for all needs: Trimble, Android, iOS.
- **Cost Effective** Ability to utilize existing mobile devices.



Mobile GIS – Trimble Juno

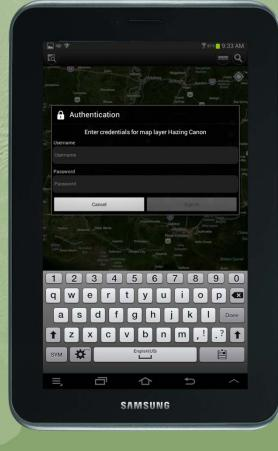








Mobile GIS – Android Tablet







Mobile GIS – Android Tablet

Florida Public Beach Access Location Segment Access Type Foot Name Holiday Isle Location Gulf Shore Dr and Moreno Point Rd	Ø
Segment Access Type Foot Name Holiday Isle	ons: Holiday Isle
Segment Access Type Foot Name Holiday Isle	
Access Type Foot Name Holiday Isle	
Foot Name Holiday Isle Location	
Foot Name Holiday Isle Location	
Holiday Isle	
Holiday Isle	
Location	
Gulf Shore Dr and Moreno Point Rd	
Attachments (2)	
Photo2.jpg Size 4848.iTyper image	Photo1.jpg Size.437 x33 rtyse Image
	¢ (t



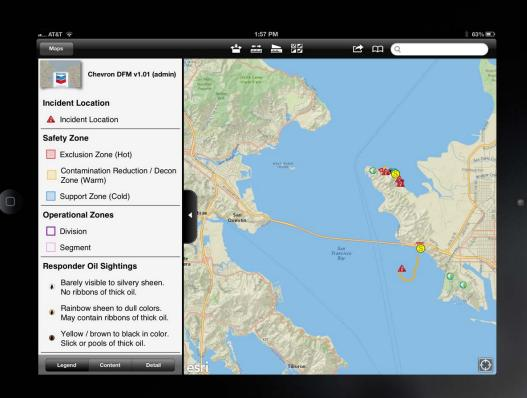
Es

Mobile GIS – iPad



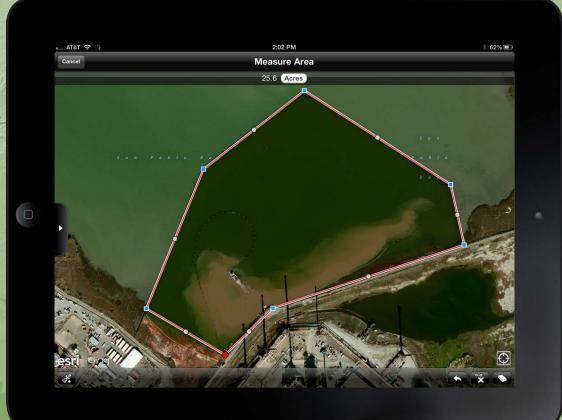


Mobile GIS – iPad





Mobile GIS – iPad

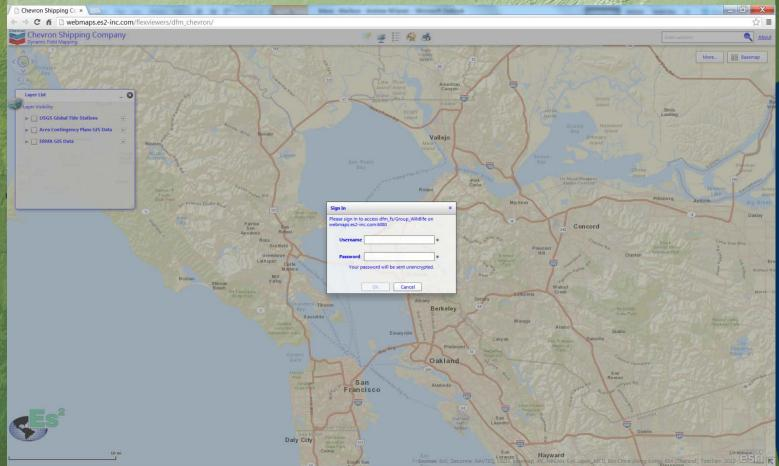




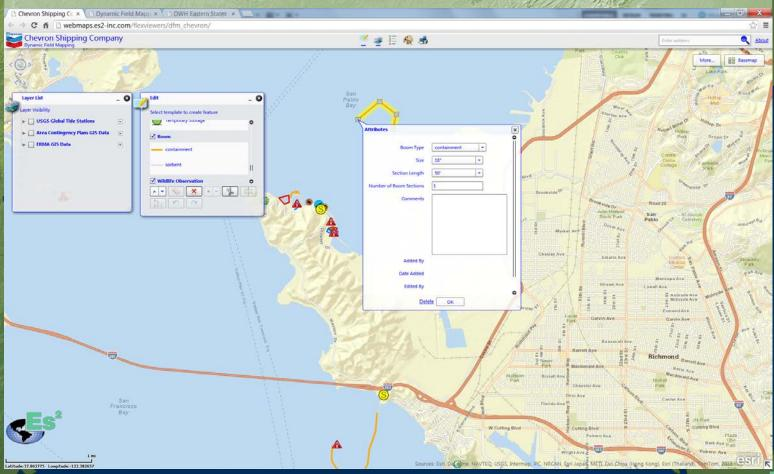
Web GIS for Common Operating Picture (COP)

- Real Time Display data as it is collected.
- Secure Assign security based on user roles.
- Customizable Display as much or as little data as desired.
- **Powerful** Perform GIS display and analysis on the web.
- Flexible Windows and Macintosh compatible.
- **Cost Effective** No client software required.



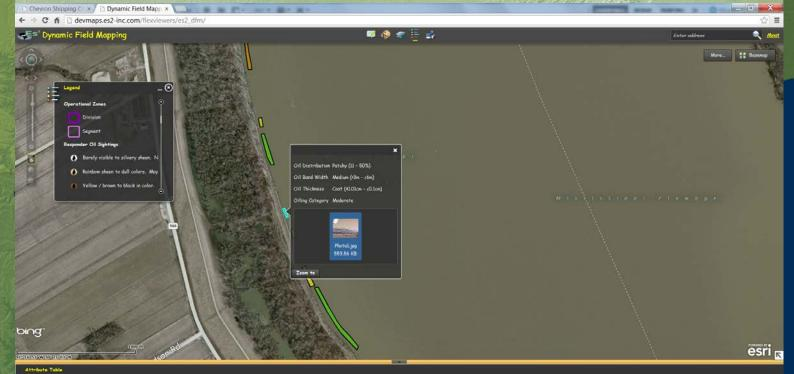


Es²



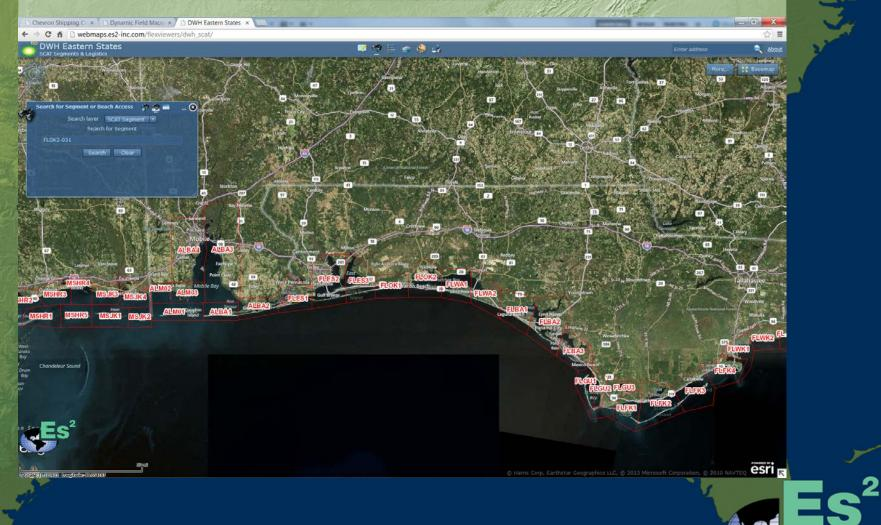


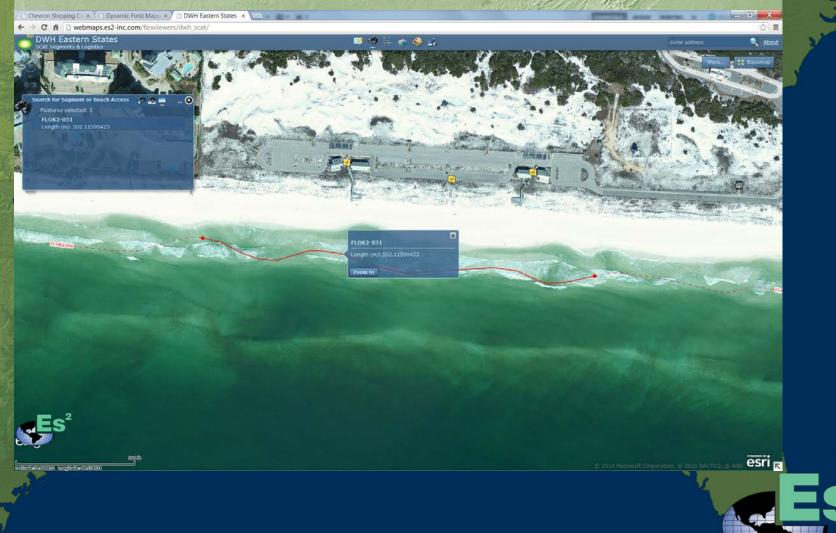
1



Oil Distribution	Oil Band Width	Oil Thickness	Oiling Category	Area (square meters)	Perimeter (meters)
Patchy (11 - 50%)	Medium (>3m - ±6m)	Coat (90.01cm - (0.1cm)	Moderate	908.1237446513205	201.77037441650387
Patchy (11 - 50%)	Medium (>3m - 56m)	Coat (x0.01cm - ±0.1cm)	Moderate	165.7758919271845	67.30314054314844
Sporadic (1 - 10%)	Medium (>3m - 56m)	Coat (+0.01cm - ±0.1cm)	Light	223.99216251606192	68.94434241064323
Sporadic (1 - 10%)	Medium (>3m - 16m)	Coat (x0.01cm - s0.1cm)	Light	806.6952433941883	154.4566562294715
Trace ((1%)	Medium (x3m - ±0m)	Stain or Film (c0.01cm)	Very Light	2504.2976927561685	463.80205652052996
Patche (11 - 50%)	Norman (V) Fee - + Reil	Cost (A) (Icm - c) Icm)	1 1.464	251 07426756860233	71 R4028150418AQA

Es²





2

Any Questions or Comments?

Andrew Milanes, GISP

Vice-President Environmental Science Services, Inc. (225) 927-7171 amilanes@es2-inc.com www.es2-inc.com

