Appendix L

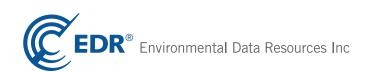
The EDR Radius Map^{TM} Report

SJR Hatchery

17372 Brook Trout Friant, CA 93626

Inquiry Number: 3375695.1s July 26, 2012

The EDR Radius Map[™] Report



440 Wheelers Farms Road Milford, CT 06461 Toll Free: 800.352.0050 www.edrnet.com

TABLE OF CONTENTS

SECTION

PAGE

Executive Summary	ES1
Overview Map	2
Detail Map	3
Map Findings Summary	4
Map Findings	8
Orphan Summary	37
Government Records Searched/Data Currency Tracking	GR-1

GEOCHECK ADDENDUM

GeoCheck - Not Requested

Thank you for your business. Please contact EDR at 1-800-352-0050 with any questions or comments.

Disclaimer - Copyright and Trademark Notice

This Report contains certain information obtained from a variety of public and other sources reasonably available to Environmental Data Resources, Inc. It cannot be concluded from this Report that coverage information for the target and surrounding properties does not exist from other sources. NO WARRANTY EXPRESSED OR IMPLIED, IS MADE WHATSOEVER IN CONNECTION WITH THIS REPORT. ENVIRONMENTAL DATA RESOURCES, INC. SPECIFICALLY DISCLAIMS THE MAKING OF ANY SUCH WARRANTIES, INCLUDING WITHOUT LIMITATION, MERCHANTABILITY OR FITNESS FOR A PARTICULAR USE OR PURPOSE. ALL RISK IS ASSUMED BY THE USER. IN NO EVENT SHALL ENVIRONMENTAL DATA RESOURCES, INC. BE LIABLE TO ANYONE, WHETHER ARISING OUT OF ERRORS OR OMISSIONS, NEGLIGENCE, ACCIDENT OR ANY OTHER CAUSE, FOR ANY LOSS OF DAMAGE, INCLUDING, WITHOUT LIMITATION, SPECIAL, INCIDENTAL, CONSEQUENTIAL, OR EXEMPLARY DAMAGES. ANY LIABILITY ON THE PART OF ENVIRONMENTAL DATA RESOURCES, INC. IS STRICTLY LIMITED TO A REFUND OF THE AMOUNT PAID FOR THIS REPORT. Purchaser accepts this Report "AS IS". Any analyses, estimates, ratings, environmental risk levels or risk codes provided in this Report are provided for illustrative purposes only, and are not intended to provide, nor should they be interpreted as providing any facts regarding, or prediction or forecast of, any environmental risk for any property. Only a Phase I Environmental St Assessment performed by an environmental professional can provide information regarding the environmental risk for any property. Additionally, the information provided in this Report is not to be construed as legal advice.

Copyright 2012 by Environmental Data Resources, Inc. All rights reserved. Reproduction in any media or format, in whole or in part, of any report or map of Environmental Data Resources, Inc., or its affiliates, is prohibited without prior written permission.

EDR and its logos (including Sanborn and Sanborn Map) are trademarks of Environmental Data Resources, Inc. or its affiliates. All other trademarks used herein are the property of their respective owners.

A search of available environmental records was conducted by Environmental Data Resources, Inc (EDR). The report was designed to assist parties seeking to meet the search requirements of EPA's Standards and Practices for All Appropriate Inquiries (40 CFR Part 312), the ASTM Standard Practice for Environmental Site Assessments (E 1527-05) or custom requirements developed for the evaluation of environmental risk associated with a parcel of real estate.

TARGET PROPERTY INFORMATION

ADDRESS

17372 BROOK TROUT FRIANT, CA 93626

COORDINATES

Latitude (North):	36.9867000 - 36° 59' 12.12''
Longitude (West):	119.7166000 - 119° 42' 59.76''
Universal Tranverse Mercator:	Zone 11
UTM X (Meters):	258214.4
UTM Y (Meters):	4096643.8
Elevation:	315 ft. above sea level

USGS TOPOGRAPHIC MAP ASSOCIATED WITH TARGET PROPERTY

Target Property Map:	36119-H6 FRIANT, CA
Most Recent Revision:	1964
North Map:	37119-A6 MILLERTON LAKE WEST, CA
Most Recent Revision:	1981

AERIAL PHOTOGRAPHY IN THIS REPORT

Portions of Photo from:	2009, 2010
Source:	USDA

TARGET PROPERTY SEARCH RESULTS

The target property was identified in the following records. For more information on this property see page 8 of the attached EDR Radius Map report:

Site	Database(s)	EPA ID
SAN JOAQUIN FISH HATCHERY 17372 BROOK TROUT DR FRIANT, CA 93626	RCRA-SQG	CAR000209353
SAN JOAQUIN FISH HATCHERY 17372 BROOKTROUT DRIVE FRIANT, CA 93626	FINDS	N/A
SAN JOAQUIN FISH HATCHERY 17372 BROOKTROUT FRIANT, CA 93626	AST	N/A

CA DFG SAN JOAQUIN HATCHERY 17372 BROOKTROUT DR FRIANT, CA 93626	HAZNET	N/A
SAN JOAQUIN FISH HATCHERY CA DEPT 17372 BROOKTROUT RD FRIANT, CA 93626	SWEEPS UST	N/A
SAN JOAQUIN FISH HATCHERY 17372 BROOK TROUT DRIVE FRIANT, CA 93626	NPDES ENF HAZNET	N/A

DATABASES WITH NO MAPPED SITES

No mapped sites were found in EDR's search of available ("reasonably ascertainable ") government records either on the target property or within the search radius around the target property for the following databases:

STANDARD ENVIRONMENTAL RECORDS

Federal NPL site list

NPL	National Priority List
Proposed NPL	Proposed National Priority List Sites
NPL LIENS	Federal Superfund Liens

Federal Delisted NPL site list

Delisted NPL_____ National Priority List Deletions

Federal CERCLIS list

Federal CERCLIS NFRAP site List

CERC-NFRAP...... CERCLIS No Further Remedial Action Planned

Federal RCRA CORRACTS facilities list

CORRACTS..... Corrective Action Report

Federal RCRA non-CORRACTS TSD facilities list

RCRA-TSDF..... RCRA - Treatment, Storage and Disposal

Federal RCRA generators list

RCRA-LQG_____ RCRA - Large Quantity Generators

RCRA-CESQG..... RCRA - Conditionally Exempt Small Quantity Generator

Federal institutional controls / engineering controls registries

US ENG CONTROLS....... Engineering Controls Sites List US INST CONTROL....... Sites with Institutional Controls

Federal ERNS list

ERNS_____ Emergency Response Notification System

State- and tribal - equivalent NPL

RESPONSE..... State Response Sites

State and tribal leaking storage tank lists

State and tribal registered storage tank lists

UST	Active UST Facilities
INDIAN UST	
	Underground Storage Tank Listing

State and tribal voluntary cleanup sites

INDIAN VCP	Voluntary Cleanup Priority Listing
VCP	Voluntary Cleanup Program Properties

ADDITIONAL ENVIRONMENTAL RECORDS

Local Brownfield lists

US BROWNFIELDS_____ A Listing of Brownfields Sites

Local Lists of Landfill / Solid Waste Disposal Sites

ODI	Open Dump Inventory
DEBRIS REGION 9	Torres Martinez Reservation Illegal Dump Site Locations
HAULERS	Registered Waste Tire Haulers Listing
INDIAN ODI	Report on the Status of Open Dumps on Indian Lands

Local Lists of Hazardous waste / Contaminated Sites

US CDL	Clandestine Drug Labs
HIST Cal-Sites	Historical Calsites Database
SCH	School Property Evaluation Program
Toxic Pits	Toxic Pits Cleanup Act Sites
CDL	Clandestine Drug Labs
US HIST CDL	National Clandestine Laboratory Register

Local Land Records

LIENS 2_____ CERCLA Lien Information

LUCIS	Land Use Control Information System
LIENS	
DEED	

Records of Emergency Release Reports

HMIRS	Hazardous Materials Information Reporting System
	California Hazardous Material Incident Report System
LDS	Land Disposal Sites Listing
MCS	Military Cleanup Sites Listing

Other Ascertainable Records

DOT OPS	Insident and Assident Data
	Department of Defense Sites
	Formerly Used Defense Sites
	_ Superfund (CERCLA) Consent Decrees
ROD	
UMTRA	
MINES.	
	Toxic Chemical Release Inventory System
	Toxic Substances Control Act
FTTS	FIFRA/ TSCA Tracking System - FIFRA (Federal Insecticide, Fungicide, & Rodenticide
	Act)/TSCA (Toxic Substances Control Act)
HIST FTTS	- FIFRA/TSCA Tracking System Administrative Case Listing
SSIS	Section 7 Tracking Systems
	Integrated Compliance Information System
	PCB Activity Database System
MLTS	_ Material Licensing Tracking System
RADINFO	Radiation Information Database
RAATS	_ RCRA Administrative Action Tracking System
CA BOND EXP. PLAN	Bond Expenditure Plan
WDS	
UIC	UIC Listing
Cortese	. "Cortese" Hazardous Waste & Substances Sites List
DRYCLEANERS	Cleaner Facilities
WIP	Well Investigation Program Case List
HAZNET	
EMI	Emissions Inventory Data
INDIAN RESERV	Indian Reservations
	State Coalition for Remediation of Drycleaners Listing
PRP	Potentially Responsible Parties
EPA WATCH LIST	FPA WATCH LIST
	Financial Assurance Information
	_ Medical Waste Management Program Listing
	Coal Combustion Residues Surface Impoundments List
	PCB Transformer Registration Database
	2020 Corrective Action Program List
	Sleam-Electric Plan Operation Data
	Registered Hazardous Waste Transporter Database EnviroStor Permitted Facilities Listing
	Certified Processors Database
FINANCIAL ASSURANCE	- Financial Assurance Information Listing

EDR PROPRIETARY RECORDS

EDR Proprietary Records

Manufactured Gas Plants_____ EDR Proprietary Manufactured Gas Plants

EDR Historical Auto Stations_ EDR Proprietary Historic Gas Stations EDR Historical Cleaners_____ EDR Proprietary Historic Dry Cleaners

SURROUNDING SITES: SEARCH RESULTS

Surrounding sites were identified in the following databases.

Elevations have been determined from the USGS Digital Elevation Model and should be evaluated on a relative (not an absolute) basis. Relative elevation information between sites of close proximity should be field verified. Sites with an elevation equal to or higher than the target property have been differentiated below from sites with an elevation lower than the target property. Page numbers and map identification numbers refer to the EDR Radius Map report where detailed data on individual sites can be reviewed.

Sites listed in **bold italics** are in multiple databases.

Unmappable (orphan) sites are not considered in the foregoing analysis.

STANDARD ENVIRONMENTAL RECORDS

Federal RCRA generators list

RCRA-SQG: RCRAInfo is EPA's comprehensive information system, providing access to data supporting the Resource Conservation and Recovery Act (RCRA) of 1976 and the Hazardous and Solid Waste Amendments (HSWA) of 1984. The database includes selective information on sites which generate, transport, store, treat and/or dispose of hazardous waste as defined by the Resource Conservation and Recovery Act (RCRA). Small quantity generators (SQGs) generate between 100 kg and 1,000 kg of hazardous waste per month.

A review of the RCRA-SQG list, as provided by EDR, and dated 03/15/2012 has revealed that there is 1 RCRA-SQG site within approximately 0.25 miles of the target property.

Equal/Higher Elevation	Address	Direction / Distance	Map ID	Page
USDOI BR FRIANT DAM	18015 FRIANT RD	N 1/8 - 1/4 (0.192 mi.)	25	33

State- and tribal - equivalent CERCLIS

ENVIROSTOR: The Department of Toxic Substances Control's (DTSC's) Site Mitigation and Brownfields Reuse Program's (SMBRP's) EnviroStor database identifes sites that have known contamination or sites for which there may be reasons to investigate further. The database includes the following site types: Federal Superfund sites (National Priorities List (NPL)); State Response, including Military Facilities and State Superfund; Voluntary Cleanup; and School sites. EnviroStor provides similar information to the information that was available in CalSites, and provides additional site information, including, but not limited to, identification of formerly-contaminated properties that have been released for reuse, properties where environmental deed restrictions have been recorded to prevent inappropriate land uses, and risk characterization information that is used to assess potential impacts to public health and the environment at contaminated sites.

A review of the ENVIROSTOR list, as provided by EDR, and dated 06/13/2012 has revealed that there is 1 ENVIROSTOR site within approximately 1 mile of the target property.

Equal/Higher Elevation	Address	Direction / Distance	Map ID	Page
SOUTHERN PACIFIC TRANSPORTATIO Status: Inactive - Needs Evaluation	17930 FRIANT ROAD	NNE 0 - 1/8 (0.107 mi.)	G22	30

State and tribal landfill and/or solid waste disposal site lists

SWF/LF: The Solid Waste Facilities/Landfill Sites records typically contain an inventory of solid waste disposal facilities or landfills in a particular state. The data come from the Integrated Waste Management Board's Solid Waste Information System (SWIS) database.

A review of the SWF/LF list, as provided by EDR, and dated 05/21/2012 has revealed that there is 1 SWF/LF site within approximately 0.5 miles of the target property.

Equal/Higher Elevation	Address	Direction / Distance	Map ID	Page
FRIANT ROAD INERT DISPOSAL SIT	ROOT AND WALDBY	0 - 1/8 (0.000 mi.)	D15	25

State and tribal leaking storage tank lists

LUST: The Leaking Underground Storage Tank Incident Reports contain an inventory of reported leaking underground storage tank incidents. The data come from the State Water Resources Control Board Leaking Underground Storage Tank Information System.

A review of the LUST list, as provided by EDR, and dated 06/14/2012 has revealed that there is 1 LUST site within approximately 0.5 miles of the target property.

Equal/Higher Elevation	Address	Direction / Distance	Map ID	Page
LOST LAKE PARK MAINTENANCE Status: Completed - Case Closed	16385 FRIANT RD N	0 - 1/8 (0.000 mi.)	12	21

ADDITIONAL ENVIRONMENTAL RECORDS

Local Lists of Landfill / Solid Waste Disposal Sites

WMUDS/SWAT: The Waste Management Unit Database System is used for program tracking and inventory of waste management units. The source is the State Water Resources Control Board.

A review of the WMUDS/SWAT list, as provided by EDR, and dated 04/01/2000 has revealed that there is 1 WMUDS/SWAT site within approximately 0.5 miles of the target property.

Equal/Higher Elevation	Address	Direction / Distance	Map ID	Page
FRIANT INERT DISPOSAL SITE	ROOT RD & WALDBY RD	0 - 1/8 (0.000 mi.)	D14	24

SWRCY: A listing of recycling facilities in California.

A review of the SWRCY list, as provided by EDR, and dated 06/11/2012 has revealed that there is 1 SWRCY site within approximately 0.5 miles of the target property.

Equal/Higher Elevation	Address	Direction / Distance	Map ID	Page
EOC LOCAL CONSERVATION CORPS R	17108 N FRIANT RD	ESE 0 - 1/8 (0.012 mi.)	17	27

Local Lists of Registered Storage Tanks

CA FID UST: The Facility Inventory Database contains active and inactive underground storage tank locations. The source is the State Water Resource Control Board.

A review of the CA FID UST list, as provided by EDR, and dated 10/31/1994 has revealed that there are 2 CA FID UST sites within approximately 0.25 miles of the target property.

Equal/Higher Elevation	Address	Direction / Distance	Map ID	Page
ROBERT L. NEAL	16242 N FRIANT RD	0 - 1/8 (0.000 mi.)	B 8	20
ANDREW J. CAGLIA	16040 N FRIANT RD	SSW 0 - 1/8 (0.023 mi.)	E19	28

HIST UST: Historical UST Registered Database.

A review of the HIST UST list, as provided by EDR, and dated 10/15/1990 has revealed that there are 7 HIST UST sites within approximately 0.25 miles of the target property.

Equal/Higher Elevation	Address	Direction / Distance	Map ID	Page
ROBERT L. NEAL	16242 NORTH FRIANT ROAD	0 - 1/8 (0.000 mi.)	B7	19
LUCKY BAIT	16959 N. FRIANT RD.	SSE 0 - 1/8 (0.006 mi.)	16	26
ANDREW J. CAGLIA	16040 NORTH FRIANT ROAD	SSW 0 - 1/8 (0.023 mi.)	E18	27
PARKS & RECREATION-LOST LAKE P	15901 NO. FRIANT RD.	SSW 0 - 1/8 (0.096 mi.)	F21	29
USBR FRIANT DAM	FRIANT ROAD	NNE 1/8 - 1/4 (0.133 mi.)	G23	31
K9 RANCH	6072 MILLERTON RD	NE 1/8 - 1/4 (0.149 mi.)	24	33
FRIANT SCHOOL	MARCUS & BURROUGHS	ESE 1/8 - 1/4 (0.233 mi.)	26	34

SWEEPS UST: Statewide Environmental Evaluation and Planning System. This underground storage tank listing was updated and maintained by a company contacted by the SWRCB in the early 1990's. The listing is no longer updated or maintained. The local agency is the contact for more information on a site on the SWEEPS list.

A review of the SWEEPS UST list, as provided by EDR, and dated 06/01/1994 has revealed that there are 5 SWEEPS UST sites within approximately 0.25 miles of the target property.

Equal/Higher Elevation	Address	Direction / Distance	Map ID	Page
ROBERT L. NEAL	16242 N FRIANT RD	0 - 1/8 (0.000 mi.)	B8	20
ANDREW J. CAGLIA	16040 N FRIANT RD	SSW 0 - 1/8 (0.023 mi.)	E19	28
PARKS & RECREATION-LOST LAKE P	15901 N FRIANT RD	SSW 0 - 1/8 (0.096 mi.)	F20	28
K9 RANCH	6072 MILLERTON RD	NE 1/8 - 1/4 (0.149 mi.)	24	33
FRIANT SCHOOL	MARCUS & BURROUGHS	ESE 1/8 - 1/4 (0.233 mi.)	26	34

Other Ascertainable Records

RCRA-NonGen: RCRAInfo is EPA's comprehensive information system, providing access to data supporting the Resource Conservation and Recovery Act (RCRA) of 1976 and the Hazardous and Solid Waste Amendments (HSWA) of 1984. The database includes selective information on sites which generate, transport, store, treat and/or dispose of hazardous waste as defined by the Resource Conservation and Recovery Act (RCRA). Non-Generators do not presently generate hazardous waste.

A review of the RCRA-NonGen list, as provided by EDR, and dated 03/15/2012 has revealed that there is

1 RCRA-NonGen site within approximately 0.25 miles of the target property.

Equal/Higher Elevation	Address	Direction / Distance	Map ID	Page
RET	17190 GRANITE CT	0 - 1/8 (0.000 mi.)	13	23

HIST CORTESE: The sites for the list are designated by the State Water Resource Control Board [LUST], the Integrated Waste Board [SWF/LS], and the Department of Toxic Substances Control [CALSITES]. This listing is no longer updated by the state agency.

A review of the HIST CORTESE list, as provided by EDR, and dated 04/01/2001 has revealed that there is 1 HIST CORTESE site within approximately 0.5 miles of the target property.

Equal/Higher Elevation	Address	Direction / Distance	Map ID	Page
FRIANT STORE	17254 FRIANT	0 - 1/8 (0.000 mi.)	9	21

Notify 65: Listings of all Proposition 65 incidents reported to counties by the State Water Resources Control Board and the Regional Water Quality Control Board. This database is no longer updated by the reporting agency.

A review of the Notify 65 list, as provided by EDR, and dated 10/21/1993 has revealed that there are 2 Notify 65 sites within approximately 1 mile of the target property.

Equal/Higher Elevation	Address	Direction / Distance	Map ID	Page
SAN JOAQUIN FISH HATCHERY		0 - 1/8 (0.000 mi.)	C10	21
SAN JOAQUIN FISH HATCHERY		0 - 1/8 (0.000 mi.)	C11	21

Due to poor or inadequate address information, the following sites were not mapped. Count: 7 records.

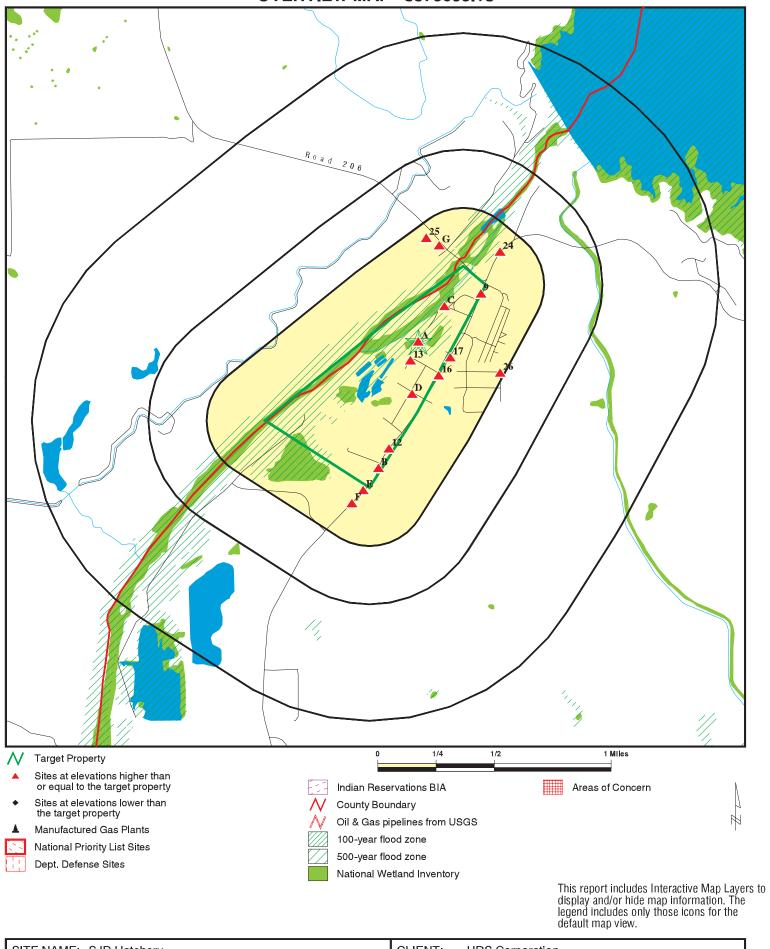
Site Name

MOLD SOLUTIONS INC. SAN JOAQUIN HATCHERY USBR FRIANT DAM SO PACIFIC TRANSPORTATION CO SAN JOAQUIN HATCHERY FRIANT DAM SAN JOAQUIN FISH HATCHERY

Database(s)

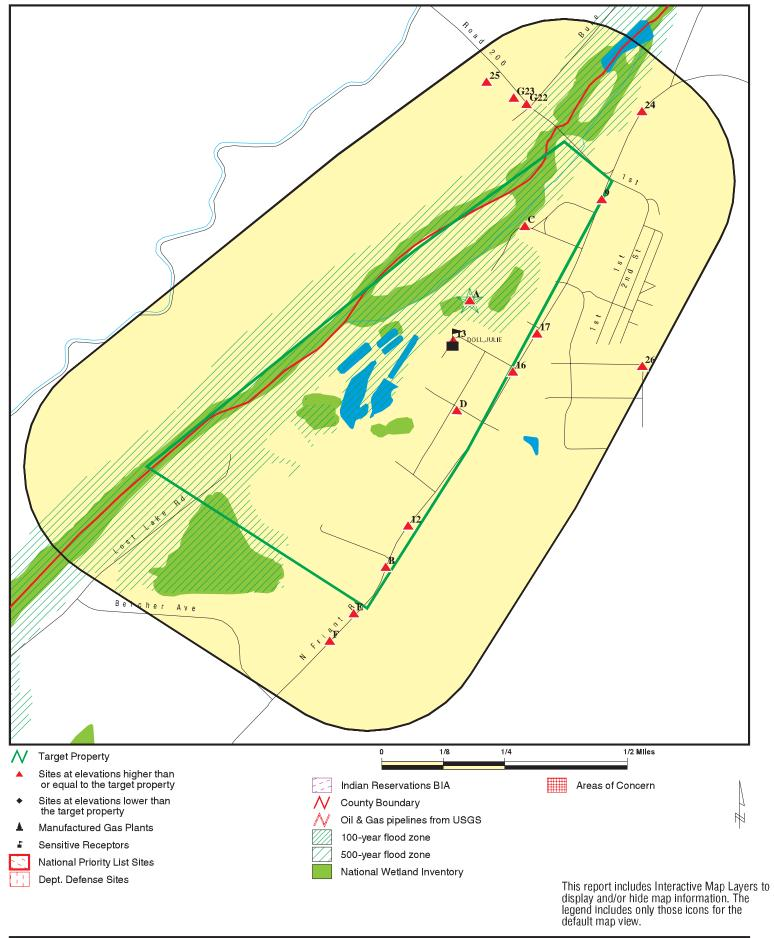
HWT SWEEPS UST SWEEPS UST CERC-NFRAP HIST UST AST WDS

OVERVIEW MAP - 3375695.1s



SITE NAME:	SJR Hatchery	CLIENT:	URS Corporation
ADDRESS:	17372 Brook Trout	CONTACT:	Megan Giglini
	Friant CA 93626	INQUIRY #:	3375695.1s
LAT/LONG:	36.9867 / 119.7166	DATE:	July 26, 2012 2:43 pm

DETAIL MAP - 3375695.1s



SITE NAME:	SJR Hatchery	CLIENT:	URS Corporation
ADDRESS:	17372 Brook Trout	CONTACT:	Megan Giglini
	Friant CA 93626	INQUIRY #:	3375695.1s
LAT/LONG:	36.9867 / 119.7166	DATE:	July 26, 2012 2:46 pm

Database	Search Distance (Miles)	Target Property	< 1/8	1/8 - 1/4	1/4 - 1/2	1/2 - 1	> 1	Total Plotted
STANDARD ENVIRONMEN	TAL RECORDS							
Federal NPL site list								
NPL Proposed NPL NPL LIENS	1.000 1.000 TP		0 0 NR	0 0 NR	0 0 NR	0 0 NR	NR NR NR	0 0 0
Federal Delisted NPL sit	te list							
Delisted NPL	1.000		0	0	0	0	NR	0
Federal CERCLIS list								
CERCLIS FEDERAL FACILITY	0.500 1.000		0 0	0 0	0 0	NR 0	NR NR	0 0
Federal CERCLIS NFRA	P site List							
CERC-NFRAP	0.500		0	0	0	NR	NR	0
Federal RCRA CORRAC	TS facilities l	ist						
CORRACTS	1.000		0	0	0	0	NR	0
Federal RCRA non-COR	RACTS TSD I	facilities list						
RCRA-TSDF	0.500		0	0	0	NR	NR	0
Federal RCRA generator	rs list							
RCRA-LQG RCRA-SQG RCRA-CESQG	0.250 0.250 0.250	1	0 0 0	0 1 0	NR NR NR	NR NR NR	NR NR NR	0 2 0
Federal institutional con engineering controls reg								
US ENG CONTROLS US INST CONTROL	0.500 0.500		0 0	0 0	0 0	NR NR	NR NR	0 0
Federal ERNS list								
ERNS	TP		NR	NR	NR	NR	NR	0
State- and tribal - equiva	alent NPL							
RESPONSE	1.000		0	0	0	0	NR	0
State- and tribal - equiva	alent CERCLI	S						
ENVIROSTOR	1.000		1	0	0	0	NR	1
State and tribal landfill and/or solid waste disposal site lists								
SWF/LF	0.500		1	0	0	NR	NR	1
State and tribal leaking	storage tank	lists						
LUST SLIC	0.500 0.500		1 0	0 0	0 0	NR NR	NR NR	1 0

Database	Search Distance (Miles)	Target Property	< 1/8	1/8 - 1/4	1/4 - 1/2	1/2 - 1	> 1	Total Plotted
INDIAN LUST	0.500		0	0	0	NR	NR	0
State and tribal registered storage tank lists								
UST AST INDIAN UST FEMA UST	0.250 0.250 0.250 0.250	1	0 0 0	0 0 0 0	NR NR NR NR	NR NR NR NR	NR NR NR NR	0 1 0 0
State and tribal voluntar	ry cleanup sit	es						
INDIAN VCP VCP	0.500 0.500		0 0	0 0	0 0	NR NR	NR NR	0 0
ADDITIONAL ENVIRONMEN	NTAL RECORD	<u>s</u>						
Local Brownfield lists								
US BROWNFIELDS	0.500		0	0	0	NR	NR	0
Local Lists of Landfill / S Waste Disposal Sites	Solid							
ODI DEBRIS REGION 9 WMUDS/SWAT SWRCY HAULERS INDIAN ODI	0.500 0.500 0.500 0.500 TP 0.500		0 0 1 NR 0	0 0 0 NR 0	0 0 0 NR 0	NR NR NR NR NR NR	NR NR NR NR NR NR	0 0 1 1 0 0
Local Lists of Hazardou Contaminated Sites	s waste /							
US CDL HIST Cal-Sites SCH Toxic Pits CDL US HIST CDL	TP 1.000 0.250 1.000 TP TP		NR 0 0 NR NR	NR 0 0 NR NR	NR 0 NR 0 NR NR	NR 0 NR 0 NR NR	NR NR NR NR NR	0 0 0 0 0
Local Lists of Registered Storage Tanks								
CA FID UST HIST UST SWEEPS UST	0.250 0.250 0.250	1	2 4 3	0 3 2	NR NR NR	NR NR NR	NR NR NR	2 7 6
Local Land Records								
LIENS 2 LUCIS LIENS DEED	TP 0.500 TP 0.500		NR 0 NR 0	NR 0 NR 0	NR 0 NR 0	NR NR NR NR	NR NR NR NR	0 0 0 0
Records of Emergency	Release Repo	orts						
HMIRS CHMIRS LDS	TP TP TP		NR NR NR	NR NR NR	NR NR NR	NR NR NR	NR NR NR	0 0 0

Database	Search Distance (Miles)	Target Property	< 1/8	1/8 - 1/4	1/4 - 1/2	1/2 - 1	> 1	Total Plotted
MCS	TP		NR	NR	NR	NR	NR	0
Other Ascertainable Reco	ords							
		1 1 1 2	NR 1 NR 0 0 0 0 0 NR	NR O NO O O O O O NR NR NR NR NR NR NR O NR NR O O O O	NR NR 0 0 0 0 NR NR R R R R R R R R R N 0 NR R 0 0 0 NR R R R	NR NR 0 0 0 0 RR RR R R R R R R R R R R R R	NR NR R R R R R R R R R R R R R R R R R	$\begin{array}{c} 0 \\ 1 \\ 0 \\ 0 \\ 0 \\ 0 \\ 0 \\ 0 \\ 0 \\ 0 \\$
HWP PROC	1.000 0.500		0 0	0	0	0 NR	NR NR	0 0
FINANCIAL ASSURANCE	TP DS		NR	NR	NR	NR	NR	0
EDR Proprietary Records Manufactured Gas Plants	1.000		0	0	0	0	NR	0

Database	Search Distance (Miles)	Target Property	< 1/8	1/8 - 1/4	1/4 - 1/2	1/2 - 1	> 1	Total Plotted
EDR Historical Auto Station	s 0.250		0	0	NR	NR	NR	0
EDR Historical Cleaners	0.250		0	0	NR	NR	NR	0

NOTES:

TP = Target Property

NR = Not Requested at this Search Distance

Sites may be listed in more than one database

Database(s)

EDR ID Number EPA ID Number

A1 Target Property	SAN JOAQUIN FISH HATCHERY 17372 BROOK TROUT DR FRIANT, CA 93626	RCRA-SQG	1014387407 CAR000209353
	Site 1 of 6 in cluster A		
Actual: 315 ft.	RCRA-SQG: Date form received by agency Facility name: Facility address: EPA ID: Mailing address: Contact: Contact address: Contact country: Contact telephone: Contact telephone: Contact email: EPA Region: Classification: Description:	:07/02/2010 SAN JOAQUIN FISH HATCHERY 17372 BROOK TROUT DR FRIANT, CA 93626 CAR000209353 PO BOX 247 FRIANT, CA 93626 GREG B KOLLENBORN 1234 E SHAW AVE FRESNO, CA 93710 US 559-903-6917 GKOLLENBORN@DFG.CA.GOV 09 Small Small Quantity Generator Handler: generates more than 100 and less than 1000 kg of hazardous waste during any calendar month and accumulates less than 6000 kg of hazardous waste at any time; or generates 100 kg or less of hazardous waste during any calendar month, and accumulates more than 1000 kg of hazardous waste at any time	
	Owner/Operator Summary: Owner/operator name: Owner/operator address: Owner/operator country: Owner/operator telephone: Legal status: Owner/Op start date: Owner/Op end date: Owner/Op end date: Owner/operator name: Owner/operator address: Owner/operator country: Owner/operator telephone: Legal status: Owner/Operator Type: Owner/Operator Type: Owner/Op start date: Owner/Op start date: Owner/Op start date: Owner/Op end date: Handler Activities Summary: U.S. importer of hazardous was Mixed waste (haz. and radioad Recycler of hazardous wass Treater, storer or disposer of H Underground injection activity: On-site burner exemption: Furnace exemption:	ctive): No No te: No I W: No	

Database(s)

EDR ID Number EPA ID Number

Used oil fuel burner: Used oil processor: User oil refiner: Used oil fuel marketer to burn Used oil Specification markete Used oil transfer facility: Used oil transporter:	
Universal Waste Summary: Waste type: Accumulated waste on-site: Generated waste on-site:	Other No No
Waste type:	Batteries
Accumulated waste on-site:	No
Generated waste on-site:	Not reported
Waste type:	Lamps
Accumulated waste on-site:	No
Generated waste on-site:	Not reported
Waste type:	Pesticides
Accumulated waste on-site:	No
Generated waste on-site:	Not reported
Waste type:	Thermostats
Accumulated waste on-site:	No
Generated waste on-site:	Not reported
Hazardous Waste Summary: Waste code: Waste name:	U051 CREOSOTE
Violation Status:	No violations found

A2 SAN JOAQUIN FISH HATCHERY Target 17372 BROOKTROUT DRIVE Property FRIANT, CA 93626

Site 2 of 6 in cluster A

Actual: FINDS: 315 ft. Registry ID: 110013380395 Environmental Interest/Information System

The NEI (National Emissions Inventory) database contains information on stationary and mobile sources that emit criteria air pollutants and their precursors, as well as hazardous air pollutants (HAPs).

RCRAInfo is a national information system that supports the Resource Conservation and Recovery Act (RCRA) program through the tracking of events and activities related to facilities that generate, transport, and treat, store, or dispose of hazardous waste. RCRAInfo allows RCRA program staff to track the notification, permit, compliance, and corrective action activities required under RCRA.

US National Pollutant Discharge Elimination System (NPDES) module of

1014387407

FINDS 1004441807 N/A

Map ID	
Direction	
Distance	
Elevation	Site

EDR ID Number Database(s) EPA ID Number

SAN JOAQUIN FISH HATCHERY (Continued)

the Compliance Information System (ICIS) tracks surface water permits issued under the Clean Water Act. Under NPDES, all facilities that discharge pollutants from any point source into waters of the United States are required to obtain a permit. The permit will likely contain limits on what can be discharged, impose monitoring and reporting requirements, and include other provisions to ensure that the discharge does not adversely affect water quality.

CRITERIA AND HAZARDOUS AIR POLLUTANT INVENTORY

PCS (Permit Compliance System) is a computerized management information system that contains data on National Pollutant Discharge Elimination System (NPDES) permit holding facilities. PCS tracks the permit, compliance, and enforcement status of NPDES facilities.

A3 SAN JOAQUIN FISH HATCHERY Target 17372 BROOKTROUT Property FRIANT, CA 93626

Site 3 of 6 in cluster A

 Actual:
 AST:

 315 ft.
 Owner:
 CALIFORNIA, STATE OF

 Total Gallons:
 1,320

 Certified Unified Program Agencies:
 Fresno

A4 CA DFG SAN JOAQUIN HATCHERY Target 17372 BROOKTROUT DR Property FRIANT, CA 93626

Site 4 of 6 in cluster A

Mailing Address:

Actual: 315 ft.

HAZNET: Year: Gepaid: Contact: Telephone: Mailing Name: Mailing Address: Mailing City,St,Zip: Gen County: TSD EPA ID: TSD County: Waste Category: Disposal Method:	1998 CAP000038026 CA SEPT OF FISH AND GAME 9166534633 Not reported 17372 BROOKTROUT DR FRIANT, CA 936260000 Fresno CAD059494310 Santa Clara Other organic solids Disposal, Other
Tons:	.0050
Facility County:	Fresno
Year: Gepaid: Contact: Telephone: Mailing Name:	1998 CAP000038026 CA SEPT OF FISH AND GAME 9166534633 Not reported

17372 BROOKTROUT DR

Mailing City, St, Zip: FRIANT, CA 936260000

AST A100176615 N/A

HAZNET S103953870 N/A

1004441807

Database(s)

EDR ID Number EPA ID Number

S103953870

CA DFG SAN JOAQUIN HATCHERY (Continued)

Gen County: Fresno CAD059494310 TSD EPA ID: TSD County: Santa Clara Waste Category: Other inorganic solid waste **Disposal Method: Transfer Station** Tons: .2150 Facility County: Fresno 1998 Year: Gepaid: CAP000038026 Contact: CA SEPT OF FISH AND GAME Telephone: 9166534633 Mailing Name: Not reported Mailing Address: 17372 BROOKTROUT DR Mailing City, St, Zip: FRIANT, CA 936260000 Gen County: Fresno TSD EPA ID: CAD059494310 TSD County: Santa Clara Waste Category: Liquids with pH <= 2 **Disposal Method:** Disposal, Other .1200 Tons: Facility County: Fresno Year: 1998 Gepaid: CAP000038026 Contact: CA SEPT OF FISH AND GAME Telephone: 9166534633 Mailing Name: Not reported Mailing Address: 17372 BROOKTROUT DR Mailing City, St, Zip: FRIANT, CA 936260000 Gen County: Fresno TSD EPA ID: CAD059494310 TSD County: Santa Clara Waste Category: Alkaline solution without metals pH >= 12.5 **Disposal Method:** Disposal, Other .0050 Tons: Facility County: Fresno 1998 Year: CAP000038026 Gepaid: Contact: CA SEPT OF FISH AND GAME Telephone: 9166534633 Mailing Name: Not reported Mailing Address: 17372 BROOKTROUT DR Mailing City, St, Zip: FRIANT, CA 936260000 Gen County: Fresno TSD EPA ID: CAD059494310 TSD County: Santa Clara Waste Category: Pesticides and other waste associated with pesticide production **Disposal Method: Transfer Station** Tons: .1150 Facility County: Fresno

> <u>Click this hyperlink</u> while viewing on your computer to access 12 additional CA_HAZNET: record(s) in the EDR Site Report.

Map ID Direction Distance Elevation	Site	MAP FINDINGS	Database(s)	EDR ID Number EPA ID Number
А5	SAN JOAQUIN FI	SH HATCHERY CA DEPT OF FISH & GAME	SWEEPS UST	S106931813

A5 Target Property	SAN JOAQUIN FISH HATCHERY CA DEPT OF FISH & GAME 17372 BROOKTROUT RD / FRIANT, CA 93626			SWEEPS UST	S106931813 N/A
	Site 5 of 6 in cluster A				
Actual: 315 ft.	SWEEPS UST: Status: Comp Number: Number: Board Of Equalization: Ref Date: Act Date: Created Date: Tank Status: Owner Tank Id: Swrcb Tank Id: Actv Date: Capacity: Tank Use: Stg: Content: Number Of Tanks:	A 72 6 Not reported 06-23-94 06-28-94 02-07-89 A Not reported 10-000-000072-0 06-23-94 1000 M.V. FUEL P REG UNLEADED 1			
A6 Target Property	SAN JOAQUIN FISH HATCI 17372 BROOK TROUT DRIV FRIANT, CA 93626 Site 6 of 6 in cluster A			NPDES ENF HAZNET	S103636160 N/A
Actual: 315 ft.	Site 6 or 6 in cluster A NPDES: Npdes Number: Facility Status: Agency Id: Region: Regulatory Measure Id: Order No: Regulatory Measure Type: Place Id: WDID: Program Type: Adoption Date Of Regulatory Measure: Effective Date Of Regulatory Measure: Expiration Date Of Regulatory Measure: Termination Date Of Regulatory Measure: Discharge Name: Discharge City: Discharge Zip:		CA0004812 Active 6896 Not reported 132871 R5-2004-0118 NPDES Permits 255315 5D100804002 NPDES 09/10/2004 09/01/2004 09/01/2009 Not reported Ca Dept of Fish & Game Fresno 1234 East Shaw Avenue Fresno CA 93710		
	ENF: Region: Facility Id: Agency Name: Place Type: Place Subtype: Facility Type: Agency Type:		5F 255315 Ca Dept of Fish & Game Fresno Facility Not reported All other facilities State Agency		

Database(s)

EDR ID Number EPA ID Number

SAN JOAQUIN FISH HATCHERY (Continued)

Of Agencies: Place Latitude: Place Longitude: SIC Code 1: SIC Desc 1: SIC Code 2: SIC Desc 2: SIC Code 3: SIC Desc 3: NAICS Code 1: NAICS Desc 1: NAICS Code 2: NAICS Desc 2: NAICS Code 3: NAICS Desc 3: # Of Places: Source Of Facility: Design Flow: Threat To Water Quality: Complexity: Pretreatment: Facility Waste Type: Facility Waste Type 2: Facility Waste Type 3: Facility Waste Type 4: Program: # Of Programs: WDID: Reg Measure Id: Reg Measure Type: Region: Order #: Npdes# CA#: Major-Minor: Npdes Type: Reclamation: Dredge Fill Fee: 301H: Application Fee Amt Received: Status: Status Date: Effective Date: Expiration/Review Date: Termination Date: WDR Review - Amend: WDR Review - Revise/Renew: WDR Review - Rescind: WDR Review - No Action Required: WDR Review - Pending: WDR Review - Planned: Status Enrollee: Individual/General: Fee Code: Direction/Voice: Enforcement Id(EID): Region: Order / Resolution Number:

1 Not reported Not reported 921 **Fish Hatcheries and Preserves** Not reported Reg Meas 22.6000000 2 С X - Facility is not a POTW Nonhazardous miscellaneous Not reported Not reported Not reported NPDES 5D100804002 146264 NPDES Permits 5F 97-001 CA0004812 Minor OTH N - No Not reported Ν Not reported Historical 01/24/1997 01/24/1997 01/24/2003 09/09/2004 Not reported Not reported Not reported Not reported Not reported Not reported Ν Not reported Passive 244701 5F Not reported

S103636160

Database(s)

EDR ID Number **EPA ID Number**

SAN JOAQUIN FISH HATCHERY (Continued)

S103636160 Enforcement Action Type: Notice of Violation 05/02/2003 Effective Date: Adoption/Issuance Date: Not reported Achieve Date: Not reported 05/02/2003 Termination Date: Not reported ACL Issuance Date: EPL Issuance Date: Not reported Status: Historical NOV 05/02/2003 for DFG San Joaquin Fish Hatchery Title: Description: Permit expired 1/24/03; RWD was due 5/30/02. NOV cites failure to submit RWD by 5/30/02 and advises discharger to comply with all WDR requirements including monitoring and reporting rqmts. NPDES Program: Latest Milestone Completion Date: Not reported # Of Programs1: 1 **Total Assessment Amount:** 0 Initial Assessed Amount: 0 Liability \$ Amount: 0 Project \$ Amount: 0 Liability \$ Paid: 0 Project \$ Completed: 0 Total \$ Paid/Completed Amount: 0 Region: 5F Facility Id: 255315 Agency Name: Ca Dept of Fish & Game Fresno Place Type: Facility Place Subtype: Not reported All other facilities Facility Type: Agency Type: State Agency # Of Agencies: Place Latitude: Not reported Place Longitude: Not reported SIC Code 1: 921 SIC Desc 1: Fish Hatcheries and Preserves SIC Code 2: Not reported SIC Desc 2: Not reported SIC Code 3: Not reported SIC Desc 3: Not reported NAICS Code 1: Not reported NAICS Desc 1: Not reported NAICS Code 2: Not reported NAICS Desc 2: Not reported Not reported NAICS Code 3: NAICS Desc 3: Not reported # Of Places: Source Of Facility: **Reg Meas** 22.6000000 Design Flow: Threat To Water Quality: 2 Complexity: С X - Facility is not a POTW Pretreatment: Facility Waste Type: Nonhazardous miscellaneous Facility Waste Type 2: Not reported Facility Waste Type 3: Not reported Facility Waste Type 4: Not reported Program: NPDES # Of Programs: 1

Database(s)

EDR ID Number EPA ID Number

S103636160

SAN JOAQUIN FISH HATCHERY (Continued)

WDID: 5D100804002 Reg Measure Id: 146264 Reg Measure Type: **NPDES** Permits Region: 5F Order #: 97-001 Npdes# CA#: CA0004812 Major-Minor: Minor Npdes Type: OTH Reclamation: N - No Dredge Fill Fee: Not reported 301H: N Not reported Application Fee Amt Received: Status: Historical Status Date: 01/24/1997 Effective Date: 01/24/1997 Expiration/Review Date: 01/24/2003 09/09/2004 Termination Date: WDR Review - Amend: Not reported WDR Review - Revise/Renew: Not reported WDR Review - Rescind: Not reported WDR Review - No Action Required: Not reported WDR Review - Pending: Not reported WDR Review - Planned: Not reported Status Enrollee: Ν Individual/General: 1 Fee Code: Not reported Direction/Voice: Passive Enforcement Id(EID): 349363 Region: 5F Order / Resolution Number: Not reported Notice of Violation Enforcement Action Type: Effective Date: 08/15/2008 Adoption/Issuance Date: Not reported Achieve Date: Not reported 09/15/2008 Termination Date: Not reported ACL Issuance Date: **EPL** Issuance Date: Not reported Status: Historical NOV 08/15/2008 to DFG SJR Fish Hatchery for MMP violations (1/1/00-5/31/08) Title: Not reported Description: Program: NPDES Latest Milestone Completion Date: Not reported # Of Programs1: 1 **Total Assessment Amount:** 0 Initial Assessed Amount: 0 Liability \$ Amount: 0 Project \$ Amount: 0 Liability \$ Paid: 0 Project \$ Completed: 0 Total \$ Paid/Completed Amount: 0 Region: 5F

Facility Id: Agency Name: Place Type: Place Subtype: Facility Type: 5F 255315 Ca Dept of Fish & Game Fresno Facility Not reported All other facilities

TC3375695.1s Page 15

Database(s) E

EDR ID Number EPA ID Number

S103636160

SAN JOAQUIN FISH HATCHERY (Continued)

Agency Type: # Of Agencies: Place Latitude: Place Longitude: SIC Code 1: SIC Desc 1: SIC Code 2: SIC Desc 2: SIC Code 3: SIC Desc 3: NAICS Code 1: NAICS Desc 1: NAICS Code 2: NAICS Desc 2: NAICS Code 3: NAICS Desc 3: # Of Places: Source Of Facility: Design Flow: Threat To Water Quality: Complexity: Pretreatment: Facility Waste Type: Facility Waste Type 2: Facility Waste Type 3: Facility Waste Type 4: Program: # Of Programs: WDID: Reg Measure Id: Reg Measure Type: Region: Order #: Npdes# CA#: Major-Minor: Npdes Type: Reclamation: Dredge Fill Fee: 301H: Application Fee Amt Received: Status: Status Date: Effective Date: Expiration/Review Date: Termination Date: WDR Review - Amend: WDR Review - Revise/Renew: WDR Review - Rescind: WDR Review - No Action Required: WDR Review - Pending: WDR Review - Planned: Status Enrollee: Individual/General: Fee Code: Direction/Voice: Enforcement Id(EID): Region:

State Agency 1 Not reported Not reported 921 **Fish Hatcheries and Preserves** Not reported Reg Meas 22.6000000 2 С X - Facility is not a POTW Nonhazardous miscellaneous Not reported Not reported Not reported NPDES 1 5D100804002 146264 **NPDES** Permits 5F 97-001 CA0004812 Minor OTH N - No Not reported Ν Not reported Historical 01/24/1997 01/24/1997 01/24/2003 09/09/2004 Not reported Not reported Not reported Not reported Not reported Not reported Ν Not reported Passive 251663 5F

Database(s)

EDR ID Number EPA ID Number

SAN JOAQUIN FISH HATCHERY (Continued)

S103636160

Order / Resolution Number:	Not reported
Enforcement Action Type:	Notice of Violation
Effective Date:	05/26/2004
Adoption/Issuance Date:	Not reported
Achieve Date:	Not reported
Termination Date:	05/26/2004
ACL Issuance Date:	Not reported
EPL Issuance Date:	
Status:	Not reported Historical
Title:	NOV 05/26/2004 for DFG San Joaquin Fish Hatchery
Description:	NOV cites failure to submit RWD for NPDES permit that expired 1/24/03.
Program:	NPDES Not reported
Latest Milestone Completion Date:	Not reported
# Of Programs1:	1
Total Assessment Amount:	0
Initial Assessed Amount:	0
Liability \$ Amount:	0
Project \$ Amount:	0
Liability \$ Paid:	0
Project \$ Completed:	0
Total \$ Paid/Completed Amount:	0
Region:	5F
Facility Id:	255315
Agency Name:	Ca Dept of Fish & Game Fresno
Place Type:	Facility
Place Subtype:	Not reported
Facility Type:	All other facilities
Agency Type:	State Agency
# Of Agencies:	1
Place Latitude:	Not reported
Place Longitude:	Not reported
SIC Code 1:	921
SIC Desc 1:	Fish Hatcheries and Preserves
SIC Code 2:	Not reported
SIC Desc 2:	
SIC Code 3:	Not reported
	Not reported
SIC Desc 3:	Not reported
NAICS Code 1:	Not reported
NAICS Desc 1:	Not reported
NAICS Code 2:	Not reported
NAICS Desc 2:	Not reported
NAICS Code 3:	Not reported
NAICS Desc 3:	Not reported
# Of Places:	
Source Of Facility:	Reg Meas
Design Flow:	22.600000
Threat To Water Quality:	2
Complexity:	
Pretreatment:	X - Facility is not a POTW
Facility Waste Type:	Nonhazardous miscellaneous
Facility Waste Type 2:	Not reported
Facility Waste Type 3:	Not reported
Facility Waste Type 4:	Not reported
Program:	NPDES
# Of Programs:	1
WDID:	5D100804002

Database(s)

EDR ID Number EPA ID Number

SAN JOAQUIN FISH HATCHERY (Continued)

Reg Measure Id: 132871 **NPDES** Permits Reg Measure Type: Region: 5F Order #: R5-2004-0118 Npdes# CA#: CA0004812 Major-Minor: Minor OTH Npdes Type: Reclamation: N - No Dredge Fill Fee: Not reported 301H: Ν Application Fee Amt Received: Not reported Status: Active 12/01/2010 Status Date: Effective Date: 09/10/2004 Expiration/Review Date: 09/01/2009 Termination Date: Not reported WDR Review - Amend: Not reported WDR Review - Revise/Renew: Not reported WDR Review - Rescind: Not reported WDR Review - No Action Required: Not reported WDR Review - Pending: Not reported WDR Review - Planned: Not reported Status Enrollee: Ν Individual/General: Т Fee Code: 60 - Minimal or no treatment to meet limits Category 3 Direction/Voice: Passive Enforcement Id(EID): 354396 Region: 5F R5-2008-0622 Order / Resolution Number: Admin Civil Liability Enforcement Action Type: Effective Date: 12/02/2008 Adoption/Issuance Date: Not reported Achieve Date: Not reported Termination Date: 11/05/2009 ACL Issuance Date: 12/02/2008 EPL Issuance Date: Not reported Status: Historical Title: MMPC R5-2008-0622 for DFG San Joaquin Fish Hatchery (1/1/00 to 4/30/08) Description: \$12,000 MMP ACLC issued 12/2/08 for 4 serious CAT1 violations from 1/1/00-4/30/08. Payment, due 1/5/09, received 11/5/09. Program: NPDES Latest Milestone Completion Date: 11/16/2009 # Of Programs1: 1 Total Assessment Amount: 12000 Initial Assessed Amount: 12000 Liability \$ Amount: 12000 Project \$ Amount: 0 Liability \$ Paid: 12000

HAZNET:

Project \$ Completed:

Total \$ Paid/Completed Amount:

Year:	2010
Gepaid:	CAR000209353
Contact:	GREG B KOLLENBORN
Telephone:	5599036917
Mailing Name:	Not reported

0

12000

S103636160

Database(s)

EDR ID Number EPA ID Number

SAN JOAQUIN FISH HATCHERY (Continued)

Mailing Address: Mailing City,St,Zip: Gen County: TSD EPA ID: TSD County: Waste Category: Disposal Method: Tons: Facility County:	PO BOX 247 FRIANT, CA 936260000 Not reported CAD008364432 Not reported Off-specification, aged or surplus organics Storage, Bulking, And/Or Transfer Off SiteNo Treatment/Reovery (H010-H129) Or (H131-H135) 0.1815 Fresno
Year:	1998
Gepaid:	CAL000041028
Contact:	DEPARTMENT OF FISH AND GAME
Telephone:	9166537664
Mailing Name:	Not reported
Mailing Address:	PO BOX 247
Mailing City,St,Zip:	FRIANT, CA 936260247
Gen County:	Fresno
TSD EPA ID:	CAD990794133
TSD County:	San Joaquin
Waste Category:	Asbestos containing waste
Disposal Method:	Not reported
Tons:	3.3712
Facility County:	Fresno
Year:	1996
Gepaid:	CAL000041028
Contact:	DEPARTMENT OF FISH AND GAME
Telephone:	9166537664
Mailing Name:	Not reported
Mailing Address:	PO BOX 247
Mailing City,St,Zip:	FRIANT, CA 936260247
Gen County:	Fresno
TSD EPA ID:	CAT080013352
TSD County:	Los Angeles
Waste Category:	Unspecified oil-containing waste
Disposal Method:	Recycler
Tons:	.6880
Facility County:	Fresno

B7 ROBERT L. NEAL

16242 NORTH FRIANT ROAD < 1/8 FRESNO, CA 93706

1 ft.

Site 1 of 2 in cluster B

Relative:	HIST UST:	
Higher	Region:	STATE
-	Facility ID:	0000065767
Actual:	Facility Type:	Other
342 ft.	Other Type:	RESIDENCE
	Total Tanks:	0002
	Contact Name:	R.L. NEAL
	Telephone:	2094317451
	Owner Name:	ROBERT L. NEAL
	Owner Address:	16242 NORTH FRIANT ROAD
	Owner City,St,Zip:	FRESNO, CA 93706

S103636160

HIST UST U001591837 N/A

Database(s)

EDR ID Number EPA ID Number

ROBERT L. NEAL (Continued)

•	,
Tank Num:	001
Container Num:	1
Year Installed:	1980
Tank Capacity:	00001000
Tank Used for:	PRODUCT
Type of Fuel:	UNLEADED
Tank Construction:	Not reported
Leak Detection:	Visual, Stock Inventor
Tank Num:	002
Tank Num: Container Num:	002 0000000001
Container Num:	000000001
Container Num: Year Installed:	0000000001 1982
Container Num: Year Installed: Tank Capacity:	0000000001 1982 00001000
Container Num: Year Installed: Tank Capacity: Tank Used for:	0000000001 1982 00001000 PRODUCT

B8 ROBERT L. NEAL 16242 N FRIANT RD

FRESNO, CA 93706 < 1/8

1 ft.

Site 2 of 2 in cluster B

	Site 2 of 2 in cluster B	
Relative: Higher Actual: 342 ft.	CA FID UST: Facility ID: Regulated By: Regulated ID: Cortese Code: SIC Code: Facility Phone: Mail To: Mailing Address: Mailing Address 2: Mailing City,St,Zip: Contact: Contact Phone: DUNs Number: NPDES Number: EPA ID: Comments: Status:	10000921 UTNKA 00065767 Not reported 2094317451 Not reported 16242 N FRIANT RD Not reported FRESNO 93706 Not reported Not reported Active
	SWEEPS UST: Status: Comp Number: Number: Board Of Equalizatio Ref Date: Act Date: Created Date: Tank Status: Owner Tank Id: Swrcb Tank Id: Actv Date: Capacity: Tank Use:	A 65767 9 0n: 44-004691 07-01-85 Not reported 02-29-88 A 1 10-000-065767-000001 07-01-85 1000 M.V. FUEL

CA FID UST S101621788

SWEEPS UST N/A

	ſ		1	
Map ID Direction	l	MAP FINDINGS		
Distance Elevation	Site		Database(s)	EDR ID Number EPA ID Number
	ROBERT L. NEAL (Continued)		S101621788
	Stg: P			
	Content: R Number Of Tanks: 1	EG UNLEADED		
9	FRIANT STORE		HIST CORTESE	S105023833
	17254 FRIANT		HIST CORTESE	N/A
< 1/8 1 ft.	FRESNO, CA 93626			
	CORTESE:			
Relative: Higher	Region: Facility County Code:	CORTESE 10		
Actual:	Reg By: Reg Id:	LTNKA 5T10000202		
340 ft.		5110000202		
C10	SAN JOAQUIN FISH HATCHE	RY	Notify 65	S100179508
< 1/8 1 ft.	FRIANT, CA 91951			N/A
1 n.	Site 1 of 2 in cluster C			
Relative:	Notify 65:			
Higher		reported reported		
Actual: 325 ft.		reported reported		
		reported		
C11	SAN JOAQUIN FISH HATCHE	۲Y	Notify 65	U000046510
< 1/8	FRIANT, CA 91951			N/A
1 ft.	Site 2 of 2 in cluster C			
Relative:	Notify 65:			
Higher		reported reported		
Actual: 324 ft.	Board File Number: Not	reported		
02411		reported reported 51		
12	LOST LAKE PARK MAINTENA	NCE	LUST	S105418569
	16385 FRIANT RD N			N/A
< 1/8 1 ft.	FRIANT, CA 93626			
Deletive	LUST: Region:	STATE		
Relative: Higher	Global Id:	T0601992011		
Actual:	Latitude: Longitude:	36.9746923 -119.7240717		
340 ft.	ŭ			

Database(s)

EDR ID Number EPA ID Number

LOST LAKE PARK MAINTENANCE (Continued)

S105418569

Case Type:	LUST Cleanup Site
Status:	Completed - Case Closed
Status Date:	05/07/2002
Lead Agency:	CENTRAL VALLEY RWQCB (REGION 5F)
Case Worker:	WWG
Local Agency:	FRESNO COUNTY
RB Case Number:	5T10000792
LOC Case Number:	FA0269284
File Location:	Not reported
Potential Media Affect:	Under Investigation
Potential Contaminants of Concern:	Diesel
Site History:	Not reported

Click here to access the California GeoTracker records for this facility:

LUST:

L	UST: Global Id:	T0601992011
	Contact Type:	Local Agency Caseworker
	Contact Name:	STEVEN T RHODES
	Organization Name: Address:	FRESNO COUNTY P.O. BOX 11867
	City:	FRESNO
	Email:	srhodes@co.fresno.ca.us
	Phone Number:	Not reported
	Global Id:	T0601992011
	Contact Type:	Regional Board Caseworker
	Contact Name:	WARREN GROSS
	Organization Name:	CENTRAL VALLEY RWQCB (REGION 5F)
	Address: City:	1685 E STREET FRESNO
	Email:	wgross@waterboards.ca.gov
	Phone Number:	Not reported
L	UST:	
	Global Id:	T0601992011
	Action Type:	Other
	Date:	01/01/1950
	Action:	Leak Stopped
	Global Id:	T0601992011
	Action Type:	ENFORCEMENT
	Date:	05/07/2002
	Action:	Closure/No Further Action Letter
	Global Id:	T0601992011
	Action Type:	Other
	Date:	01/01/1950
	Action:	Leak Reported
	Global Id:	T0601992011
	Action Type:	Other
	Date:	01/01/1950
	Action:	Leak Discovery
	Global Id:	T0601992011
	Action Type:	ENFORCEMENT

Database(s)

EDR ID Number EPA ID Number

	LOST LAKE PARK MAINTENAN	CE (Continued)	S105418569	
	Date: Action:	03/01/2002 * Verbal Communication		
	LUST REG 5: Region: 5 Status: Case Clos: Case Number: 5T1000073 Case Type: Undefined Substance: DIESEL Staff Initials: WWG Lead Agency: Regional Program: LUST MTBE Code: N/A	92		
13 < 1/8	R E T 17190 GRANITE CT FRIANT, CA 93626	RCRA-NonGen FINDS	1004678220 CAR000106377	
1 ft. Relative: Higher Actual: 326 ft.	RCRA-NonGen: Date form received by agenc Facility name: Facility address: EPA ID: Mailing address: Contact: Contact address: Contact country: Contact telephone: Contact telephone: Contact email: EPA Region: Classification: Description:	y:09/25/2001 R E T 17190 GRANITE CT FRIANT, CA 93626 CAR000106377 P O BOX 423 FRIANT, CA 93626 TAMMY ELLIS P O BOX 423 FRIANT, CA 93626 US (559) 822-6299 Not reported 09 Non-Generator Handler: Non-Generators do not presently generate hazardous waste		
	Owner/Operator Summary: Owner/operator name: Owner/operator address: Owner/operator country: Owner/operator telephone: Legal status: Owner/Operator Type: Owner/Op start date: Owner/Op end date: Handler Activities Summary: U.S. importer of hazardous w Mixed waste (haz. and radioa Recycler of hazardous waste Transporter of hazardous waste Owner/Operator telephone:	RONALD EVERETT ELLIS 17190 GRANITE CT FRIANT, CA 93626 Not reported (559) 822-6299 Private Owner Not reported Not reported Not reported vaste: No active): No : No ste: Yes HW: No		

Database(s)

EDR ID Number EPA ID Number

RET (Continued)

On-site burner exemption:	No
Furnace exemption:	No
Used oil fuel burner:	No
Used oil processor:	No
User oil refiner:	No
Used oil fuel marketer to burner:	No
Used oil Specification marketer:	No
Used oil transfer facility:	No
Used oil transporter:	No

Violation Status:

FINDS:

Registry ID: 110012264012

No violations found

Environmental Interest/Information System

RCRAInfo is a national information system that supports the Resource Conservation and Recovery Act (RCRA) program through the tracking of events and activities related to facilities that generate, transport, and treat, store, or dispose of hazardous waste. RCRAInfo allows RCRA program staff to track the notification, permit, compliance, and corrective action activities required under RCRA.

D14 < 1/8 1 ft.	FRIANT INERT DISPOSAL SIT ROOT RD & WALDBY RD FRIANT CA, CA Site 1 of 2 in cluster D	E WMUDS/SWAT S103442307 N/A
Relative: Higher Actual: 338 ft.	WMUDS/SWAT: Edit Date: Complexity: Primary Waste: Primary Waste Type:	Not reported Not reported Solid Wastes Nonhazardous Solid Wastes/Influent or Solid Wastes that contain nonhazardous putrescible and non putrescible solid, semisolid, and liquid wastes (E.G., garbage, trash, refuse, paper, demolition and construction wastes, manure, vegetable or animal solid and semisolid waste).
	Secondary Waste: Secondary Waste Type: Base Meridian: NPID: Tonnage: Regional Board ID: Municipal Solid Waste: Superorder: Open To Public: Waste List: Agency Type: Agency Type: Agency Name: Agency Department: Agency Department: Agency Address: Agency Cottact: Agency Telephone: Land Owner Name:	Not reported Not reported Not reported Not reported 0 Not reported False False False False False Private VISCIGLIO, NICK & SANDRA LYNNE Not reported 7420 N VAN NESS FRESNO CA 93711 NICK VISCIGLIO 5594393144 Not reported

Map ID	
Direction	
Distance	
Elevation	Site

Database(s)

EDR ID Number EPA ID Number

FRIANT INERT DISPOSAL SITE (Continued)

Land Owner Address:	Not reported	
Land Owner City,St,Zip:	Not reported	
Land Owner Contact:	Not reported	
Land Owner Phone:	Not reported	
Region:	5F	
Facility Type:	Other - Does	not fall into the category of Municipal/Domestic,
	Industrial, Ag	ricultural or Solid Waste (Class I, II or III)
Facility Description:	Not reported	
Facility Telephone:	Not reported	
SWAT Facility Name:	Not reported	
Primary SIC:	4953	
Secondary SIC:	Not reported	
Comments:	Not reported	
Last Facility Editors:	Not reported	
Waste Discharge System:	True	
Solid Waste Assessment Test Program: F		False
Toxic Pits Cleanup Act Program:		False
Resource Conservation Recovery Act:		False
Department of Defence:		False
Solid Waste Assessment Test Program:		Not reported
Threat to Water Quality:		Not reported
Sub Chapter 15:		True
Regional Board Project Of	ficer:	DEE
Number of WMUDS at Fac	cility:	1
Section Range:		Not reported
RCRA Facility:		No
Waste Discharge Requirements:		A
Self-Monitoring Rept. Frequency:		No Reporting Requirements
Waste Discharge System ID:		5D100323N02
Solid Waste Information ID:		Not reported

D15 FRIANT ROAD INERT DISPOSAL SITE ROOT AND WALDBY

< 1/8 FRIANT, CA 93626 1 ft.

Site 2 of 2 in cluster D

Registry ID:

Relative: FINDS: Higher

Actual: 335 ft.

110013940655

Environmental Interest/Information System

The NEI (National Emissions Inventory) database contains information on stationary and mobile sources that emit criteria air pollutants and their precursors, as well as hazardous air pollutants (HAPs).

CRITERIA AND HAZARDOUS AIR POLLUTANT INVENTORY

SWF/LF (SWIS):Region:STATEFacility ID:10-CR-0003Lat/Long:36.9833700 / -119.71751Owner Name:Visciglio, N & SOwner Telephone:Not reportedOwner Address:Not reportedOwner Address2:7420 N Van Ness

FINDS

SWF/LF

1006833413

N/A

Database(s)

EDR ID Number EPA ID Number

FRIANT ROAD INERT DISPOSAL SITE (Continued)

Owner City, St, Zip: Fresno, CA 93711 Operator: Not reported Operator Phone: Not reported Operator Address: Not reported **Operator Address2:** Not reported Operator City, St, Zip: Not reported Operator's Status: Closed Permit Date: Not reported Permit Status: Not reported Permitted Acreage: 0 Activity: Solid Waste Disposal Site Unpermitted **Regulation Status:** Not reported Landuse Name: GIS Source: Map Category: Disposal Unit Number: 01 None Inspection Frequency: Accepted Waste: Not reported Closure Date: Not reported Closure Type: Not reported **Disposal Acreage:** 0 SWIS Num: 10-CR-0003 Waste Discharge Requirement Num: Not reported Program Type: Not reported Permitted Throughput with Units: Not reported Not reported Actual Throughput with Units: Permitted Capacity with Units: Not reported Remaining Capacity: Not reported Remaining Capacity with Units: Not reported

16 LUCKY BAIT SSE 16959 N. FRIANT RD. < 1/8</td> FRIANT, CA 93626

0.006 mi. 31 ft.

HIST UST: **Relative:** STATE Region: Higher Facility ID: 0000001584 Actual: Gas Station Facility Type: 341 ft. Other Type: Not reported Total Tanks: 0003 Contact Name: JAMES H. SCRUGGS 2098222441 Telephone: JAMES H. SCRUGGS **Owner Name:** Owner Address: 16959 N. FRIANT RD. FRIANT, CA 93626 Owner City, St, Zip: Tank Num: 001 Container Num: 1 Year Installed: Not reported 00000500 Tank Capacity: Tank Used for: PRODUCT Type of Fuel: REGULAR Tank Construction: Not reported Leak Detection: Stock Inventor Tank Num: 002

HIST UST U001588386 N/A

1006833413

Database(s)

EDR ID Number EPA ID Number

	LUCKY BAIT (Continue	d)			U001588386
	Container Num: Year Installed: Tank Capacity: Tank Used for: Type of Fuel: Tank Construction: Leak Detection: Tank Num: Container Num: Year Installed: Tank Capacity: Tank Used for: Type of Fuel: Tank Construction: Leak Detection:	2 Not reported 00002000 PRODUCT REGULAR Not reported Stock Inventor 003 3 Not reported 00002000 PRODUCT PREMIUM Not reported Stock Inventor			
17 ESE < 1/8 0.012 mi. 65 ft.	EOC LOCAL CONSERV 17108 N FRIANT RD FRIANT, CA 93626	ATION CORPS RECYCI	LING AT FRIANT TRADING POS	SWRCY	S109850961 N/A
Relative: Higher Actual: 338 ft.	SWRCY: Facility Phone Numl Whether The Facility Effective Date: Rural: As Of: Party Number:		(559) 264-1048 N 10/01/2009 Y 06/11/2012 44060		
E18 SSW < 1/8 0.023 mi. 122 ft.	ANDREW J. CAGLIA 16040 NORTH FRIANT F FRESNO, CA 93706 Site 1 of 2 in cluster E	ROAD		HIST UST	U001591496 N/A
Relative: Higher Actual: 344 ft.	HIST UST: Region: Facility ID: Facility Type: Other Type: Total Tanks: Contact Name: Telephone: Owner Name: Owner Address: Owner City,St,Zip: Tank Num: Container Num: Year Installed: Tank Capacity: Tank Used for: Type of Fuel:	STATE 00000067594 Other PRIVATE 0001 Not reported 2094353504 ANDREWS J. CAGLIA 16040 N. FRIANT ROA FRESNO, CA 93706 001 1 1980 00001100 WASTE 1			

Tank Construction: Unkown centimeters

Map ID Direction Distance Elevation	Site	MAP FI	NDINGS	Database(s)	EDR ID Number EPA ID Number
	ANDREW J. CAGLIA (C	ontinued)			U001591496
	Leak Detection:	None			
E19 SSW < 1/8 0.023 mi. 122 ft.	ANDREW J. CAGLIA 16040 N FRIANT RD FRESNO, CA 93706 Site 2 of 2 in cluster E			CA FID UST SWEEPS UST	S101621517 N/A
Relative: Higher Actual: 344 ft.	CA FID UST: Facility ID: Regulated By: Regulated ID: Cortese Code: SIC Code: Facility Phone: Mail To: Mailing Address: Mailing Address 2: Mailing Address 2: Mailing City,St,Zip: Contact: Contact Phone: DUNs Number: NPDES Number: EPA ID: Comments: Status:	10000923 UTNKA 00067594 Not reported 2094353504 Not reported 16040 N FRIANT RD Not reported FRESNO 93706 Not reported Not reported Active			

А
67594
9
44-004716
07-01-85
Not reported
02-29-88
A
1
10-000-067594-000001
07-01-85
1100
M.V. FUEL
Р
REG UNLEADED
1

F20 SSW < 1/8 0.096 mi.		
509 ft.	Site 1 of 2 in cluster F	
Relative: Higher Actual: 339 ft.	SWEEPS UST: Status: Comp Number: Number: Board Of Equalization:	A 30557 9 44-004022

SWEEPS UST S106930503 N/A

Database(s)

EDR ID Number EPA ID Number

PARKS & RECREATION-LOST LAKE P (Continued)

Ref Date:	07-01-85
Act Date:	Not reported
Created Date:	02-29-88
Tank Status:	A
Owner Tank Id:	PUMP #56
Swrcb Tank Id:	10-000-030557-000001
Actv Date:	07-01-85
Capacity:	1000
Tank Use:	M.V. FUEL
Stg:	Р
Content:	REG UNLEADED
Number Of Tanks:	2
Status:	A
Comp Number:	30557
Number:	9
Board Of Equalization:	44-004022
Ref Date:	07-01-85
Act Date:	Not reported
Created Date:	02-29-88
Tank Status:	A
Owner Tank Id:	PUMP #51
Swrcb Tank Id:	10-000-030557-000002
Actv Date:	07-01-85
Capacity:	500
Tank Use:	M.V. FUEL
Stg:	Р
Content:	DIESEL
Number Of Tanks:	Not reported

F21PARKS & RECREATION-LOST LAKE PSSW15901 NO. FRIANT RD.< 1/8</td>FRIANT, CA 93702

0.096 mi. 509 ft. Site 2 of 2 in cluster F HIST UST: Relative: Region: STATE Higher Facility ID: 0000030557 Actual: Facility Type: Other 339 ft. Other Type: MTCE. OFFICE Total Tanks: 0002 Contact Name: Not reported 000000000 Telephone: Owner Name: FRESNO COUNTY GENERAL SERVICES Owner Address: 4551 E. HAMILTON Owner City,St,Zip: **FRESNO, CA 93702** Tank Num: 001 Container Num: **PUMP #56** Year Installed: Not reported Tank Capacity: 00001000 PRODUCT Tank Used for: Type of Fuel: UNLEADED Tank Construction: Not reported Leak Detection: None Tank Num: 002

S106930503

HIST UST U001591294 N/A

Map ID	
Direction	
Distance	
Elevation	Site

Database(s)

EDR ID Number EPA ID Number

	PARKS & RECREATION-LOST LAKE P (Continued)			U001591294	
	Year Installed: No Tank Capacity: 00 Tank Used for: PF Type of Fuel: DI Tank Construction: No	JMP #51 bt reported 000500 RODUCT ESEL bt reported one			
G22 NNE < 1/8 0.107 mi. 566 ft.	SOUTHERN PACIFIC TRANS 17930 FRIANT ROAD FRIANT, CA 93626 Site 1 of 2 in cluster G	SPORTATION CO.	ENVIROSTOR	S100183794 N/A	
Relative:	ENVIROSTOR:				
Higher Actual: 328 ft.	Site Type: Site Type Detailed: Acres: NPL: Regulatory Agencies: Lead Agency: Program Manager: Supervisor: Division Branch: Facility ID: Site Code: Assembly: Senate: Special Program: Status: Status Date: Restricted Use: Site Mgmt. Req.: Funding: Latitude: Longitude: APN: Past Use: Potential COC: Confirmed COC: Potential Description: Alias Name: Alias Type: Alias Name: Alias Type:	Historical * Historical Not reported NO NONE SPECIFIED NONE SPECIFIED Not reported Cleanup Sacramento 10400003 Not reported 05 12 * CERC2 Inactive - Needs Evaluation 11/23/1987 NO NONE SPECIFIED Not reported 36.99222 -119.7147 NONE SPECIFIED MR. BRYAN N.WAGNER/DEPOT DEVELOPMENT,INC Alternate Name PHONE (209) 224-0871/FAX (209) 224-0885 Alternate Name WHALE BURGER HAMBURGER STAND Alternate Name 10400003 Envirostor ID Number			
	Completed Info: Completed Area Name: Completed Sub Area Na Completed Document T Completed Date: Comments:	PROJECT WIDE ame: Not reported			

Map ID	
Direction	
Distance	
Elevation	Site

Database(s)

EDR ID Number EPA ID Number

Completed Area Name:	PROJECT WIDE
Completed Sub Area Name:	Not reported
Completed Document Type:	Preliminary Assessment Report
Completed Date:	11/23/1987
Comments:	Preliminary assessment done. SI to determine extent of possible groundwater soil, and/or surface water contamination.

Future Area Name:	Not reported
Future Sub Area Name:	Not reported
Future Document Type:	Not reported
Future Due Date:	Not reported
Schedule Area Name:	Not reported
Schedule Sub Area Name:	Not reported
Schedule Document Type:	Not reported
Schedule Due Date:	Not reported
Schedule Revised Date:	Not reported

G23 NNE 1/8-1/4 0.133 mi.	USBR FRIANT DAM FRIANT ROAD FRIANT, CA 93626		HIST UST	U001588392 N/A
703 ft.	Site 2 of 2 in cluster G			
Relative: Higher	HIST UST: Region: Facility ID:	STATE 00000057958		
Actual: 337 ft.	Facility Type: Facility Type: Other Type: Total Tanks: Contact Name: Telephone: Owner Name: Owner Address: Owner City,St,Zip: Tank Num: Container Num: Year Installed: Tank Capacity:	Other FEDERAL GOVERNMENT 0004 G.F. HUNTER 2098222211 U.S. BUREAU OF RECLAMATION FRIANT ROAD FRIANT, CA 93626 001 1 Not reported 00002000		
	Tank Used for: Type of Fuel: Tank Construction: Leak Detection:	PRODUCT UNLEADED Not reported Visual		
	Tank Num: Container Num: Year Installed: Tank Capacity: Tank Used for: Type of Fuel: Tank Construction: Leak Detection:	002 2 Not reported 00002000 PRODUCT DIESEL Not reported Visual		
	Tank Num: Container Num: Year Installed: Tank Capacity: Tank Used for:	003 3 Not reported 00002000 WASTE		

S100183794

Database(s)

EDR ID Number EPA ID Number

USBR FRIANT DAM (Continued)

Type of Fuel:	WASTE OIL
Tank Construction:	Not reported
Leak Detection:	Visual
Tank Num:	004
Container Num:	4
Year Installed:	1974
Tank Capacity:	00000280
Tank Used for:	PRODUCT
Type of Fuel:	DIESEL
Tank Construction:	12 gauge
Leak Detection:	Visual
Tank Num:	005
Container Num:	1
Year Installed:	Not reported
Tank Capacity:	00002000
Tank Used for:	PRODUCT
Type of Fuel:	UNLEADED
Tank Construction:	Not reported
Leak Detection:	Visual
Tank Num:	006
Container Num:	2
Year Installed:	Not reported
Tank Capacity:	00002000
Tank Used for:	PRODUCT
Type of Fuel:	DIESEL
Tank Construction:	Not reported
Leak Detection:	Visual
Tank Num:	007
Container Num:	3
Year Installed:	Not reported
Tank Capacity:	00002000
Tank Used for:	WASTE
Type of Fuel:	WASTE OIL
Tank Construction:	Not reported
Leak Detection:	Visual
Tank Num:	008
Container Num:	4
Year Installed:	1974
Tank Capacity:	00000280
Tank Used for:	PRODUCT
Type of Fuel:	DIESEL
Tank Construction:	12 gauge

Leak Detection:

Visual

MAP FINDINGS

Database(s)

EDR ID Number EPA ID Number

24 NE 1/8-1/4 0.149 mi. 785 ft.	K9 RANCH 6072 MILLERTON RD FRIANT, CA 93626		HIST UST SWEEPS UST	U001588384 N/A
Relative: Higher Actual: 344 ft.	HIST UST: Region: Facility ID: Facility Type: Other Type: Total Tanks: Contact Name: Telephone: Owner Name: Owner Address: Owner City,St,Zip: Tank Num: Container Num: Year Installed: Tank Capacity: Tank Used for: Type of Fuel: Tank Construction: Leak Detection: SWEEPS UST: Status: Comp Number: Number: Board Of Equalization Ref Date: Act Date: Created Date: Tank Status: Owner Tank Id: Swrcb Tank Id: Actv Date: Capacity: Tank Use: Stg: Content: Number Of Tanks:	STATE 00000038569 Other RANCH 0001 ROBERT B. CRAIG 2098222363 K9 RANCH 6072 MILLERTON RD. FRIANT, CA 93626 001 #1 Not reported 00000550 PRODUCT UNLEADED Not reported Visual, Stock Inventor, 10 A 38569 9 on: Not reported 07-01-85 Not reported 02-29-88 A #1 10-000-038569-000001 07-01-85 S50 M.V. FUEL P REG UNLEADED 1		
25 North 1/8-1/4 0.192 mi. 1012 ft.	USDOI BR FRIANT DAM 18015 FRIANT RD FRIANT, CA 93626		RCRA-SQG	1000598432 CA5140090593
Relative: Higher Actual: 359 ft.	RCRA-SQG: Date form received b Facility name: Facility address: EPA ID: Mailing address:	by agency: 07/03/1991 USDOI BR FRIANT DAM 18015 FRIANT RD FRIANT, CA 93626 CA5140090593 P O BOX 267 FRIANT, CA 93626		

FRIANT, CA 93626

MAP FINDINGS

Database(s)

EDR ID Number EPA ID Number

2

	USDOI BR FRIANT DAM (Continued)			1000598432
	Contact: Contact address:	ROSALIE FAUBION P O BOX 267		
	Contact country:	FRIANT, CA 93626 US		
	Contact telephone:	(209) 487-5138		
	Contact email: EPA Region:	Not reported 09		
	Classification:	Small Small Quantity Gen	erator	
	Description:		han 100 and less than 1000 kg of hazardous	
		•	month and accumulates less than 6000 kg of	
		u ,	ne; or generates 100 kg or less of hazardous	
		waste during any calendar	month, and accumulates more than 1000 kg of	
		hazardous waste at any tir	ne	
	Owner/Operator Summa			
	Owner/operator name	BUREAU OF RECLAMAT	ION	
	Owner/operator addre			
		NOT AVAIL, CA 99999		
	Owner/operator coun			
	Owner/operator telep	. ,		
	Legal status:	Federal		
	Owner/Operator Type	Owner Not reported		
	Owner/Op start date: Owner/Op end date:	Not reported Not reported		
	Owner/Op end date.	Notreponed		
	Handler Activities Summ			
	U.S. importer of haza			
	Mixed waste (haz. an			
	Recycler of hazardou Transporter of hazard			
	Treater, storer or disp			
	Underground injection			
	On-site burner exemp			
	Furnace exemption:	No		
	Used oil fuel burner:	No		
	Used oil processor:	No		
	User oil refiner:	No		
	Used oil fuel markete			
	Used oil Specification Used oil transfer facil			
	Used oil transporter:	No		
		No. Solo Concertante		
	Violation Status:	No violations found		
26	FRIANT SCHOOL		HIST UST	U001588381
ESE	MARCUS & BURROUGHS		SWEEPS UST	N/A
1/8-1/4	FRIANT, CA 93626			-
0.233 mi.				
1228 ft.				
Relative:	HIST UST:			
Higher		ГАТЕ		
•	-	000064307		
Actual:		her		
403 ft.	21	CHOOL		
		003		
		CHARD E. BLANCHARD		
	Telephone:	98222232		

Database(s)

EDR ID Number EPA ID Number

FRIANT SCHOOL (Continued)

Owner Name:	FRIANT UNION ELEMENTARY SCHOOL
Owner Address:	MARCUS & BURROUGHS
Owner City,St,Zip:	FRIANT, CA 93626
Tank Num:	001
Container Num:	001
Year Installed:	Not reported
Tank Capacity:	00000000
Tank Used for:	PRODUCT
Type of Fuel:	REGULAR
Tank Construction:	Not reported
Leak Detection:	Visual
Tank Num:	002
Container Num:	003
Year Installed:	Not reported
Tank Capacity:	00000000
Tank Used for:	WASTE
Type of Fuel:	06
Tank Construction:	Not reported
Leak Detection:	Visual
Tank Num:	003
Container Num:	002
Year Installed:	Not reported
Tank Capacity:	00000000
Tank Used for:	PRODUCT
Type of Fuel:	DIESEL
Tank Construction:	Not reported
Leak Detection:	Visual
SWEEPS UST: Status: Comp Number: Number: Board Of Equalization Ref Date: Act Date: Created Date: Tank Status: Owner Tank Id: Swrcb Tank Id: Actv Date: Capacity: Tank Use: Stg: Content: Number Of Tanks:	A 64307 4 on: 44-004668 07-01-85 Not reported 02-29-88 A 1 10-000-064307-000001 07-01-85 Not reported M.V. FUEL P LEADED 2
Status:	A
Comp Number:	64307
Number:	4
Board Of Equalizatio	nn: 44-004668
Ref Date:	07-01-85
Act Date:	Not reported
Created Date:	02-29-88
Tank Status:	A

U001588381

Database(s)

EDR ID Number EPA ID Number

FRIANT SCHOOL (Continued)

Owner Tank Id:	2
Swrcb Tank Id:	10-000-064307-000002
Actv Date:	07-01-85
Capacity:	Not reported
Tank Use:	M.V. FUEL
Stg:	Р
Content:	DIESEL
Number Of Tanks:	Not reported

U001588381

Count: 7 records.

ORPHAN SUMMARY

City	EDR ID	Site Name	Site Address	Zip	Database(s)
FRIANT	S106931815	SAN JOAQUIN HATCHERY	1416 009TH ST	93626	SWEEPS UST
FRIANT	U001588390	SAN JOAQUIN HATCHERY	1416 9TH STREET	93626	HIST UST
FRIANT	1001612301	SAN JOAQUIN FISH HATCHERY	PO BOX 247	93626	WDS
FRIANT	A100339403	FRIANT DAM	18015 FRIANT	93626	AST
FRIANT	S106933864	USBR FRIANT DAM	FRIANT RD	93626	SWEEPS UST
FRIANT	1003879047	SO PACIFIC TRANSPORTATION CO	FRIANT & PARKER RD S CORNER	93626	CERC-NFRAP
MADERA	S110376187	MOLD SOLUTIONS INC.	10710 HWY 41	93636	HWT

To maintain currency of the following federal and state databases, EDR contacts the appropriate governmental agency on a monthly or quarterly basis, as required.

Number of Days to Update: Provides confirmation that EDR is reporting records that have been updated within 90 days from the date the government agency made the information available to the public.

STANDARD ENVIRONMENTAL RECORDS

Federal NPL site list

NPL: National Priority List

National Priorities List (Superfund). The NPL is a subset of CERCLIS and identifies over 1,200 sites for priority cleanup under the Superfund Program. NPL sites may encompass relatively large areas. As such, EDR provides polygon coverage for over 1,000 NPL site boundaries produced by EPA's Environmental Photographic Interpretation Center (EPIC) and regional EPA offices.

Date of Government Version: 05/08/2012 Date Data Arrived at EDR: 05/10/2012 Date Made Active in Reports: 05/15/2012 Number of Days to Update: 5 Source: EPA Telephone: N/A Last EDR Contact: 07/05/2012 Next Scheduled EDR Contact: 10/22/2012 Data Release Frequency: Quarterly

NPL Site Boundaries

Sources:

EPA's Environmental Photographic Interpretation Center (EPIC) Telephone: 202-564-7333

EPA Region 1 Telephone 617-918-1143

EPA Region 3 Telephone 215-814-5418

EPA Region 4 Telephone 404-562-8033

EPA Region 5 Telephone 312-886-6686

EPA Region 10 Telephone 206-553-8665

Proposed NPL: Proposed National Priority List Sites

A site that has been proposed for listing on the National Priorities List through the issuance of a proposed rule in the Federal Register. EPA then accepts public comments on the site, responds to the comments, and places on the NPL those sites that continue to meet the requirements for listing.

EPA Region 6

EPA Region 7

EPA Region 8

EPA Region 9

Telephone: 214-655-6659

Telephone: 913-551-7247

Telephone: 303-312-6774

Telephone: 415-947-4246

Date of Government Version: 03/30/2012 Date Data Arrived at EDR: 04/05/2012 Date Made Active in Reports: 05/15/2012 Number of Days to Update: 40

Source: EPA Telephone: N/A Last EDR Contact: 07/05/2012 Next Scheduled EDR Contact: 10/22/2012 Data Release Frequency: Quarterly

NPL LIENS: Federal Superfund Liens

Federal Superfund Liens. Under the authority granted the USEPA by CERCLA of 1980, the USEPA has the authority to file liens against real property in order to recover remedial action expenditures or when the property owner received notification of potential liability. USEPA compiles a listing of filed notices of Superfund Liens.

Date of Government Version: 10/15/1991 Date Data Arrived at EDR: 02/02/1994 Date Made Active in Reports: 03/30/1994 Number of Days to Update: 56 Source: EPA Telephone: 202-564-4267 Last EDR Contact: 08/15/2011 Next Scheduled EDR Contact: 11/28/2011 Data Release Frequency: No Update Planned

Federal Delisted NPL site list

DELISTED NPL: National Priority List Deletions

The National Oil and Hazardous Substances Pollution Contingency Plan (NCP) establishes the criteria that the EPA uses to delete sites from the NPL. In accordance with 40 CFR 300.425.(e), sites may be deleted from the NPL where no further response is appropriate.

Date of Government Version: 03/30/2012 Date Data Arrived at EDR: 04/05/2012 Date Made Active in Reports: 05/15/2012 Number of Days to Update: 40 Source: EPA Telephone: N/A Last EDR Contact: 07/05/2012 Next Scheduled EDR Contact: 10/22/2012 Data Release Frequency: Quarterly

Federal CERCLIS list

CERCLIS: Comprehensive Environmental Response, Compensation, and Liability Information System CERCLIS contains data on potentially hazardous waste sites that have been reported to the USEPA by states, municipalities, private companies and private persons, pursuant to Section 103 of the Comprehensive Environmental Response, Compensation, and Liability Act (CERCLA). CERCLIS contains sites which are either proposed to or on the National Priorities List (NPL) and sites which are in the screening and assessment phase for possible inclusion on the NPL.

Date of Government Version: 12/27/2011 Date Data Arrived at EDR: 02/27/2012 Date Made Active in Reports: 03/12/2012 Number of Days to Update: 14 Source: EPA Telephone: 703-412-9810 Last EDR Contact: 07/05/2012 Next Scheduled EDR Contact: 09/10/2012 Data Release Frequency: Quarterly

FEDERAL FACILITY: Federal Facility Site Information listing

A listing of National Priority List (NPL) and Base Realignment and Closure (BRAC) sites found in the Comprehensive Environmental Response, Compensation and Liability Information System (CERCLIS) Database where EPA Federal Facilities Restoration and Reuse Office is involved in cleanup activities.

Date of Government Version: 12/10/2010 Date Data Arrived at EDR: 01/11/2011 Date Made Active in Reports: 02/16/2011 Number of Days to Update: 36 Source: Environmental Protection Agency Telephone: 703-603-8704 Last EDR Contact: 07/13/2012 Next Scheduled EDR Contact: 10/22/2012 Data Release Frequency: Varies

Federal CERCLIS NFRAP site List

CERCLIS-NFRAP: CERCLIS No Further Remedial Action Planned

Archived sites are sites that have been removed and archived from the inventory of CERCLIS sites. Archived status indicates that, to the best of EPA's knowledge, assessment at a site has been completed and that EPA has determined no further steps will be taken to list this site on the National Priorities List (NPL), unless information indicates this decision was not appropriate or other considerations require a recommendation for listing at a later time. This decision does not necessarily mean that there is no hazard associated with a given site; it only means that, based upon available information, the location is not judged to be a potential NPL site.

Date of Government Version: 12/28/2011 Date Data Arrived at EDR: 02/27/2012 Date Made Active in Reports: 03/12/2012 Number of Days to Update: 14 Source: EPA Telephone: 703-412-9810 Last EDR Contact: 07/05/2012 Next Scheduled EDR Contact: 09/10/2012 Data Release Frequency: Quarterly

Federal RCRA CORRACTS facilities list

CORRACTS: Corrective Action Report

CORRACTS identifies hazardous waste handlers with RCRA corrective action activity.

Date of Government Version: 08/19/2011 Date Data Arrived at EDR: 08/31/2011 Date Made Active in Reports: 01/10/2012 Number of Days to Update: 132 Source: EPA Telephone: 800-424-9346 Last EDR Contact: 05/15/2012 Next Scheduled EDR Contact: 08/27/2012 Data Release Frequency: Quarterly

Federal RCRA non-CORRACTS TSD facilities list

RCRA-TSDF: RCRA - Treatment, Storage and Disposal

RCRAInfo is EPA's comprehensive information system, providing access to data supporting the Resource Conservation and Recovery Act (RCRA) of 1976 and the Hazardous and Solid Waste Amendments (HSWA) of 1984. The database includes selective information on sites which generate, transport, store, treat and/or dispose of hazardous waste as defined by the Resource Conservation and Recovery Act (RCRA). Transporters are individuals or entities that move hazardous waste from the generator offsite to a facility that can recycle, treat, store, or dispose of the waste. TSDFs treat, store, or dispose of the waste.

Date of Government Version: 03/15/2012 Date Data Arrived at EDR: 04/04/2012 Date Made Active in Reports: 05/15/2012 Number of Days to Update: 41 Source: Environmental Protection Agency Telephone: (415) 495-8895 Last EDR Contact: 07/02/2012 Next Scheduled EDR Contact: 10/15/2012 Data Release Frequency: Quarterly

Federal RCRA generators list

RCRA-LQG: RCRA - Large Quantity Generators

RCRAInfo is EPA's comprehensive information system, providing access to data supporting the Resource Conservation and Recovery Act (RCRA) of 1976 and the Hazardous and Solid Waste Amendments (HSWA) of 1984. The database includes selective information on sites which generate, transport, store, treat and/or dispose of hazardous waste as defined by the Resource Conservation and Recovery Act (RCRA). Large quantity generators (LQGs) generate over 1,000 kilograms (kg) of hazardous waste, or over 1 kg of acutely hazardous waste per month.

Date of Government Version: 03/15/2012 Date Data Arrived at EDR: 04/04/2012 Date Made Active in Reports: 05/15/2012 Number of Days to Update: 41 Source: Environmental Protection Agency Telephone: (415) 495-8895 Last EDR Contact: 07/02/2012 Next Scheduled EDR Contact: 10/15/2012 Data Release Frequency: Quarterly

RCRA-SQG: RCRA - Small Quantity Generators

RCRAInfo is EPA's comprehensive information system, providing access to data supporting the Resource Conservation and Recovery Act (RCRA) of 1976 and the Hazardous and Solid Waste Amendments (HSWA) of 1984. The database includes selective information on sites which generate, transport, store, treat and/or dispose of hazardous waste as defined by the Resource Conservation and Recovery Act (RCRA). Small quantity generators (SQGs) generate between 100 kg and 1,000 kg of hazardous waste per month.

Date of Government Version: 03/15/2012 Date Data Arrived at EDR: 04/04/2012 Date Made Active in Reports: 05/15/2012 Number of Days to Update: 41 Source: Environmental Protection Agency Telephone: (415) 495-8895 Last EDR Contact: 07/02/2012 Next Scheduled EDR Contact: 10/15/2012 Data Release Frequency: Quarterly

RCRA-CESQG: RCRA - Conditionally Exempt Small Quantity Generators

RCRAInfo is EPA's comprehensive information system, providing access to data supporting the Resource Conservation and Recovery Act (RCRA) of 1976 and the Hazardous and Solid Waste Amendments (HSWA) of 1984. The database includes selective information on sites which generate, transport, store, treat and/or dispose of hazardous waste as defined by the Resource Conservation and Recovery Act (RCRA). Conditionally exempt small quantity generators (CESQGs) generate less than 100 kg of hazardous waste, or less than 1 kg of acutely hazardous waste per month.

Date of Government Version: 03/15/2012 Date Data Arrived at EDR: 04/04/2012 Date Made Active in Reports: 05/15/2012 Number of Days to Update: 41 Source: Environmental Protection Agency Telephone: (415) 495-8895 Last EDR Contact: 07/02/2012 Next Scheduled EDR Contact: 10/15/2012 Data Release Frequency: Varies

Federal institutional controls / engineering controls registries

US ENG CONTROLS: Engineering Controls Sites List

A listing of sites with engineering controls in place. Engineering controls include various forms of caps, building foundations, liners, and treatment methods to create pathway elimination for regulated substances to enter environmental media or effect human health.

Source: Environmental Protection Agency Telephone: 703-603-0695 Last EDR Contact: 06/11/2012 Next Scheduled EDR Contact: 09/24/2012 Data Release Frequency: Varies

US INST CONTROL: Sites with Institutional Controls

A listing of sites with institutional controls in place. Institutional controls include administrative measures, such as groundwater use restrictions, construction restrictions, property use restrictions, and post remediation care requirements intended to prevent exposure to contaminants remaining on site. Deed restrictions are generally required as part of the institutional controls.

Date of Government Version: 12/30/2011 Date Data Arrived at EDR: 12/30/2011 Date Made Active in Reports: 01/10/2012 Number of Days to Update: 11 Source: Environmental Protection Agency Telephone: 703-603-0695 Last EDR Contact: 06/11/2012 Next Scheduled EDR Contact: 09/24/2012 Data Release Frequency: Varies

Federal ERNS list

ERNS: Emergency Response Notification System

Emergency Response Notification System. ERNS records and stores information on reported releases of oil and hazardous substances.

Date of Government Version: 04/02/2012 Date Data Arrived at EDR: 04/03/2012 Date Made Active in Reports: 06/14/2012 Number of Days to Update: 72 Source: National Response Center, United States Coast Guard Telephone: 202-267-2180 Last EDR Contact: 07/02/2012 Next Scheduled EDR Contact: 10/15/2012 Data Release Frequency: Annually

State- and tribal - equivalent NPL

RESPONSE: State Response Sites

Identifies confirmed release sites where DTSC is involved in remediation, either in a lead or oversight capacity. These confirmed release sites are generally high-priority and high potential risk.

Date of Government Version: 06/13/2012	Source: Department of Toxic Substances Control
Date Data Arrived at EDR: 06/14/2012	Telephone: 916-323-3400
Date Made Active in Reports: 07/06/2012	Last EDR Contact: 06/14/2012
Number of Days to Update: 22	Next Scheduled EDR Contact: 08/20/2012
	Data Release Frequency: Quarterly
	Data Release Frequency: Quarterly

State- and tribal - equivalent CERCLIS

ENVIROSTOR: EnviroStor Database

The Department of Toxic Substances Control's (DTSC's) Site Mitigation and Brownfields Reuse Program's (SMBRP's) EnviroStor database identifes sites that have known contamination or sites for which there may be reasons to investigate further. The database includes the following site types: Federal Superfund sites (National Priorities List (NPL)); State Response, including Military Facilities and State Superfund; Voluntary Cleanup; and School sites. EnviroStor provides similar information to the information that was available in CalSites, and provides additional site information, including, but not limited to, identification of formerly-contaminated properties that have been released for reuse, properties where environmental deed restrictions have been recorded to prevent inappropriate land uses, and risk characterization information that is used to assess potential impacts to public health and the environment at contaminated sites.

Date of Government Version: 06/13/2012 Date Data Arrived at EDR: 06/14/2012 Date Made Active in Reports: 07/06/2012 Number of Days to Update: 22 Source: Department of Toxic Substances Control Telephone: 916-323-3400 Last EDR Contact: 06/14/2012 Next Scheduled EDR Contact: 08/20/2012 Data Release Frequency: Quarterly

State and tribal landfill and/or solid waste disposal site lists

SWF/LF (SWIS): Solid Waste Information System

Active, Closed and Inactive Landfills. SWF/LF records typically contain an inventory of solid waste disposal facilities or landfills. These may be active or inactive facilities or open dumps that failed to meet RCRA Section 4004 criteria for solid waste landfills or disposal sites.

Date of Government Version: 05/21/2012	Source: Department of Resources Recycling and Recovery
Date Data Arrived at EDR: 05/22/2012	Telephone: 916-341-6320
Date Made Active in Reports: 06/21/2012	Last EDR Contact: 05/22/2012
Number of Days to Update: 30	Next Scheduled EDR Contact: 09/03/2012
	Data Release Frequency: Quarterly

State and tribal leaking storage tank lists

LUST: Geotracker's Leaking Underground Fuel Tank Report

Leaking Underground Storage Tank Incident Reports. LUST records contain an inventory of reported leaking underground storage tank incidents. Not all states maintain these records, and the information stored varies by state. For more information on a particular leaking underground storage tank sites, please contact the appropriate regulatory agency.

Date of Government Version: 06/14/2012	Source: State Water Resources Control Board
Date Data Arrived at EDR: 06/14/2012	Telephone: see region list
Date Made Active in Reports: 06/21/2012	Last EDR Contact: 07/19/2012
Number of Days to Update: 7	Next Scheduled EDR Contact: 10/01/2012
	Data Release Frequency: Quarterly

LUST REG 2: Fuel Leak List

Leaking Underground Storage Tank locations. Alameda, Contra Costa, Marin, Napa, San Francisco, San Mateo, Santa Clara, Solano, Sonoma counties.

Date of Government Version: 09/30/2004	Source: California Regional Water Quality Control Board San Francisco Bay Region (2)
Date Data Arrived at EDR: 10/20/2004	Telephone: 510-622-2433
Date Made Active in Reports: 11/19/2004	Last EDR Contact: 09/19/2011
Number of Days to Update: 30	Next Scheduled EDR Contact: 01/02/2012
	Data Release Frequency: Quarterly

LUST REG 6V: Leaking Underground Storage Tank Case Listing

Leaking Underground Storage Tank locations. Inyo, Kern, Los Angeles, Mono, San Bernardino counties.

Date of Government Version: 06/07/2005 Date Data Arrived at EDR: 06/07/2005 Date Made Active in Reports: 06/29/2005	Source: California Regional Water Quality Control Board Victorville Branch Office (6) Telephone: 760-241-7365 Last EDR Contact: 09/12/2011
Number of Days to Update: 22	Next Scheduled EDR Contact: 12/26/2011 Data Release Frequency: No Update Planned
	Data Nelease Frequency. No opuate Franneu

LUST REG 1: Active Toxic Site Investigation

Del Norte, Humboldt, Lake, Mendocino, Modoc, Siskiyou, Sonoma, Trinity counties. For more current information, please refer to the State Water Resources Control Board's LUST database.

Date of Government Version: 02/01/2001 Date Data Arrived at EDR: 02/28/2001	Source: California Regional Water Quality Control Board North Coast (1) Telephone: 707-570-3769
Date Made Active in Reports: 03/29/2001	Last EDR Contact: 08/01/2011
Number of Days to Update: 29	Next Scheduled EDR Contact: 11/14/2011
	Data Release Frequency: No Update Planned

LUST REG 8: Leaking Underground Storage Tanks California Regional Water Quality Control Board to the State Water Resources Control Board's I	d Santa Ana Region (8). For more current information, please refer
Date of Government Version: 02/14/2005 Date Data Arrived at EDR: 02/15/2005 Date Made Active in Reports: 03/28/2005 Number of Days to Update: 41	Source: California Regional Water Quality Control Board Santa Ana Region (8) Telephone: 909-782-4496 Last EDR Contact: 08/15/2011 Next Scheduled EDR Contact: 11/28/2011 Data Release Frequency: Varies
LUST REG 7: Leaking Underground Storage Tank C Leaking Underground Storage Tank locations.	Case Listing Imperial, Riverside, San Diego, Santa Barbara counties.
Date of Government Version: 02/26/2004 Date Data Arrived at EDR: 02/26/2004 Date Made Active in Reports: 03/24/2004 Number of Days to Update: 27	Source: California Regional Water Quality Control Board Colorado River Basin Region (7) Telephone: 760-776-8943 Last EDR Contact: 08/01/2011 Next Scheduled EDR Contact: 11/14/2011 Data Release Frequency: No Update Planned
Dorado, Fresno, Glenn, Kern, Kings, Lake, Las	Database Alameda, Alpine, Amador, Butte, Colusa, Contra Costa, Calveras, El ssen, Madera, Mariposa, Merced, Modoc, Napa, Nevada, Placer, Plumas, anislaus, Sutter, Tehama, Tulare, Tuolumne, Yolo, Yuba counties.
Date of Government Version: 07/01/2008 Date Data Arrived at EDR: 07/22/2008 Date Made Active in Reports: 07/31/2008 Number of Days to Update: 9	Source: California Regional Water Quality Control Board Central Valley Region (5) Telephone: 916-464-4834 Last EDR Contact: 07/01/2011 Next Scheduled EDR Contact: 10/17/2011 Data Release Frequency: Quarterly
LUST REG 4: Underground Storage Tank Leak List Los Angeles, Ventura counties. For more curre Board's LUST database.	nt information, please refer to the State Water Resources Control
Date of Government Version: 09/07/2004 Date Data Arrived at EDR: 09/07/2004 Date Made Active in Reports: 10/12/2004 Number of Days to Update: 35	Source: California Regional Water Quality Control Board Los Angeles Region (4) Telephone: 213-576-6710 Last EDR Contact: 09/06/2011 Next Scheduled EDR Contact: 12/19/2011 Data Release Frequency: No Update Planned
LUST REG 6L: Leaking Underground Storage Tank For more current information, please refer to th	Case Listing e State Water Resources Control Board's LUST database.
Date of Government Version: 09/09/2003 Date Data Arrived at EDR: 09/10/2003 Date Made Active in Reports: 10/07/2003 Number of Days to Update: 27	Source: California Regional Water Quality Control Board Lahontan Region (6) Telephone: 530-542-5572 Last EDR Contact: 09/12/2011 Next Scheduled EDR Contact: 12/26/2011 Data Release Frequency: No Update Planned
LUST REG 3: Leaking Underground Storage Tank E Leaking Underground Storage Tank locations.	Database Monterey, San Benito, San Luis Obispo, Santa Barbara, Santa Cruz counties.
Date of Government Version: 05/19/2003 Date Data Arrived at EDR: 05/19/2003 Date Made Active in Reports: 06/02/2003 Number of Days to Update: 14	Source: California Regional Water Quality Control Board Central Coast Region (3) Telephone: 805-542-4786 Last EDR Contact: 07/18/2011 Next Scheduled EDR Contact: 10/31/2011 Data Release Frequency: No Update Planned

LUST REG 9: Leaking Underground Storage Tank Report

Orange, Riverside, San Diego counties. For more current information, please refer to the State Water Resources Control Board's LUST database.

rom spills, leaks, and similar discharges. Date of Government Version: 06/14/2012 Date Data Arrived at EDR: 06/14/2012 Date Made Active in Reports: 06/21/2012 Number of Days to Update: 7 REG 1: Active Toxic Site Investigations	Source: California Regional Water Quality Control Board San Diego Region (9) Telephone: 858-637-5595 Last EDR Contact: 09/26/2011 Next Scheduled EDR Contact: 01/09/2012 Data Release Frequency: No Update Planned eanup) program is designed to protect and restore water quality Source: State Water Resources Control Board Telephone: 866-480-1028 Last EDR Contact: 07/19/2012 Next Scheduled EDR Contact: 10/01/2012 Data Release Frequency: Varies eanup) program is designed to protect and restore water quality Source: California Regional Water Quality Control Board, North Coast Region (1) Telephone: 707-576-2220 Last EDR Contact: 08/01/2011 Next Scheduled EDR Contact: 11/14/2011
The SLIC (Spills, Leaks, Investigations and Clerrom spills, leaks, and similar discharges. Date of Government Version: 06/14/2012 Date Data Arrived at EDR: 06/14/2012 Date Made Active in Reports: 06/21/2012 Number of Days to Update: 7 REG 1: Active Toxic Site Investigations The SLIC (Spills, Leaks, Investigations and Clerrom spills, leaks, and similar discharges. Date of Government Version: 04/03/2003 Date Data Arrived at EDR: 04/07/2003 Date Made Active in Reports: 04/25/2003	Source: State Water Resources Control Board Telephone: 866-480-1028 Last EDR Contact: 07/19/2012 Next Scheduled EDR Contact: 10/01/2012 Data Release Frequency: Varies eanup) program is designed to protect and restore water quality Source: California Regional Water Quality Control Board, North Coast Region (1) Telephone: 707-576-2220 Last EDR Contact: 08/01/2011
Date Data Arrived at EDR: 06/14/2012 Date Made Active in Reports: 06/21/2012 Number of Days to Update: 7 REG 1: Active Toxic Site Investigations The SLIC (Spills, Leaks, Investigations and Cle rom spills, leaks, and similar discharges. Date of Government Version: 04/03/2003 Date Data Arrived at EDR: 04/07/2003 Date Made Active in Reports: 04/25/2003	Telephone: 866-480-1028 Last EDR Contact: 07/19/2012 Next Scheduled EDR Contact: 10/01/2012 Data Release Frequency: Varies eanup) program is designed to protect and restore water quality Source: California Regional Water Quality Control Board, North Coast Region (1) Telephone: 707-576-2220 Last EDR Contact: 08/01/2011
The SLIC (Spills, Leaks, Investigations and Cle rom spills, leaks, and similar discharges. Date of Government Version: 04/03/2003 Date Data Arrived at EDR: 04/07/2003 Date Made Active in Reports: 04/25/2003	Source: California Regional Water Quality Control Board, North Coast Region (1) Telephone: 707-576-2220 Last EDR Contact: 08/01/2011
Date Data Arrived at EDR: 04/07/2003 Date Made Active in Reports: 04/25/2003	Telephone: 707-576-2220 Last EDR Contact: 08/01/2011
	Data Release Frequency: No Update Planned
The SLIC (Spills, Leaks, Investigations and Cle	Cost Recovery Listing eanup) program is designed to protect and restore water quality
Date Data Arrived at EDR: 10/20/2004 Date Made Active in Reports: 11/19/2004	Source: Regional Water Quality Control Board San Francisco Bay Region (2) Telephone: 510-286-0457 Last EDR Contact: 09/19/2011 Next Scheduled EDR Contact: 01/02/2012 Data Release Frequency: Quarterly
The SLIC (Spills, Leaks, Investigations and Cle	Cost Recovery Listing eanup) program is designed to protect and restore water quality
Date Data Arrived at EDR: 05/18/2006 Date Made Active in Reports: 06/15/2006	Source: California Regional Water Quality Control Board Central Coast Region (3) Telephone: 805-549-3147 Last EDR Contact: 07/18/2011 Next Scheduled EDR Contact: 10/31/2011 Data Release Frequency: Semi-Annually
The SLIC (Spills, Leaks, Investigations and Cle	Cost Recovery Listing eanup) program is designed to protect and restore water quality
Date Data Arrived at EDR: 11/18/2004 Date Made Active in Reports: 01/04/2005	Source: Region Water Quality Control Board Los Angeles Region (4) Telephone: 213-576-6600 Last EDR Contact: 07/01/2011 Next Scheduled EDR Contact: 10/17/2011 Data Release Frequency: Varies
T F C C C P T F C C C P T F	from spills, leaks, and similar discharges. Date of Government Version: 09/30/2004 Date Data Arrived at EDR: 10/20/2004 Date Made Active in Reports: 11/19/2004 Number of Days to Update: 30 REG 3: Spills, Leaks, Investigation & Cleanup The SLIC (Spills, Leaks, Investigations and Cle from spills, leaks, and similar discharges. Date of Government Version: 05/18/2006 Date Data Arrived at EDR: 05/18/2006 Date Made Active in Reports: 06/15/2006 Number of Days to Update: 28 REG 4: Spills, Leaks, Investigation & Cleanup

The SLIC (Spills, Leaks, Investigations and Cleanup) program is designed to protect and restore water quality from spills, leaks, and similar discharges.

Date of Government Version: 04/01/2005 Date Data Arrived at EDR: 04/05/2005 Date Made Active in Reports: 04/21/2005 Number of Days to Update: 16	Source: Regional Water Quality Control Board Central Valley Region (5) Telephone: 916-464-3291 Last EDR Contact: 09/12/2011 Next Scheduled EDR Contact: 12/26/2011 Data Release Frequency: Semi-Annually
SLIC REG 6V: Spills, Leaks, Investigation & Clean The SLIC (Spills, Leaks, Investigations and C from spills, leaks, and similar discharges.	up Cost Recovery Listing leanup) program is designed to protect and restore water quality
Date of Government Version: 05/24/2005 Date Data Arrived at EDR: 05/25/2005 Date Made Active in Reports: 06/16/2005 Number of Days to Update: 22	Source: Regional Water Quality Control Board, Victorville Branch Telephone: 619-241-6583 Last EDR Contact: 08/15/2011 Next Scheduled EDR Contact: 11/28/2011 Data Release Frequency: Semi-Annually
SLIC REG 6L: SLIC Sites The SLIC (Spills, Leaks, Investigations and C from spills, leaks, and similar discharges.	leanup) program is designed to protect and restore water quality
Date of Government Version: 09/07/2004 Date Data Arrived at EDR: 09/07/2004 Date Made Active in Reports: 10/12/2004 Number of Days to Update: 35	Source: California Regional Water Quality Control Board, Lahontan Region Telephone: 530-542-5574 Last EDR Contact: 08/15/2011 Next Scheduled EDR Contact: 11/28/2011 Data Release Frequency: No Update Planned
SLIC REG 7: SLIC List The SLIC (Spills, Leaks, Investigations and C from spills, leaks, and similar discharges.	leanup) program is designed to protect and restore water quality
Date of Government Version: 11/24/2004 Date Data Arrived at EDR: 11/29/2004 Date Made Active in Reports: 01/04/2005 Number of Days to Update: 36	Source: California Regional Quality Control Board, Colorado River Basin Region Telephone: 760-346-7491 Last EDR Contact: 08/01/2011 Next Scheduled EDR Contact: 11/14/2011 Data Release Frequency: No Update Planned
SLIC REG 8: Spills, Leaks, Investigation & Cleanu The SLIC (Spills, Leaks, Investigations and C from spills, leaks, and similar discharges.	p Cost Recovery Listing leanup) program is designed to protect and restore water quality
Date of Government Version: 04/03/2008 Date Data Arrived at EDR: 04/03/2008 Date Made Active in Reports: 04/14/2008 Number of Days to Update: 11	Source: California Region Water Quality Control Board Santa Ana Region (8) Telephone: 951-782-3298 Last EDR Contact: 09/12/2011 Next Scheduled EDR Contact: 12/26/2011 Data Release Frequency: Semi-Annually
SLIC REG 9: Spills, Leaks, Investigation & Cleanu The SLIC (Spills, Leaks, Investigations and C from spills, leaks, and similar discharges.	p Cost Recovery Listing leanup) program is designed to protect and restore water quality
Date of Government Version: 09/10/2007 Date Data Arrived at EDR: 09/11/2007 Date Made Active in Reports: 09/28/2007 Number of Days to Update: 17	Source: California Regional Water Quality Control Board San Diego Region (9) Telephone: 858-467-2980 Last EDR Contact: 08/08/2011 Next Scheduled EDR Contact: 11/21/2011 Data Release Frequency: Annually
INDIAN LUST R8: Leaking Underground Storage	Tanks on Indian Land

JIAN LUST R8: Leaking Underground Storage Tanks on Indian Land LUSTs on Indian land in Colorado, Montana, North Dakota, South Dakota, Utah and Wyoming.

Date of Government Version: 08/18/2011 Date Data Arrived at EDR: 08/19/2011 Date Made Active in Reports: 09/13/2011 Number of Days to Update: 25	Source: EPA Region 8 Telephone: 303-312-6271 Last EDR Contact: 07/26/2012 Next Scheduled EDR Contact: 11/26/2012 Data Release Frequency: Quarterly
INDIAN LUST R7: Leaking Underground Storage T LUSTs on Indian land in Iowa, Kansas, and Ne	
Date of Government Version: 02/07/2012 Date Data Arrived at EDR: 02/17/2012 Date Made Active in Reports: 05/15/2012 Number of Days to Update: 88	Source: EPA Region 7 Telephone: 913-551-7003 Last EDR Contact: 07/26/2012 Next Scheduled EDR Contact: 11/12/2012 Data Release Frequency: Varies
INDIAN LUST R6: Leaking Underground Storage T LUSTs on Indian land in New Mexico and Okla	
Date of Government Version: 09/12/2011 Date Data Arrived at EDR: 09/13/2011 Date Made Active in Reports: 11/11/2011 Number of Days to Update: 59	Source: EPA Region 6 Telephone: 214-665-6597 Last EDR Contact: 07/26/2012 Next Scheduled EDR Contact: 11/12/2012 Data Release Frequency: Varies
INDIAN LUST R1: Leaking Underground Storage T A listing of leaking underground storage tank lo	
Date of Government Version: 04/12/2012 Date Data Arrived at EDR: 05/09/2012 Date Made Active in Reports: 07/10/2012 Number of Days to Update: 62	Source: EPA Region 1 Telephone: 617-918-1313 Last EDR Contact: 05/01/2012 Next Scheduled EDR Contact: 08/13/2012 Data Release Frequency: Varies
INDIAN LUST R10: Leaking Underground Storage LUSTs on Indian land in Alaska, Idaho, Orego	
Date of Government Version: 05/07/2012 Date Data Arrived at EDR: 05/08/2012 Date Made Active in Reports: 07/10/2012 Number of Days to Update: 63	Source: EPA Region 10 Telephone: 206-553-2857 Last EDR Contact: 07/26/2012 Next Scheduled EDR Contact: 11/12/2012 Data Release Frequency: Quarterly
INDIAN LUST R9: Leaking Underground Storage T LUSTs on Indian land in Arizona, California, N	
Date of Government Version: 05/25/2012 Date Data Arrived at EDR: 05/25/2012 Date Made Active in Reports: 07/16/2012 Number of Days to Update: 52	Source: Environmental Protection Agency Telephone: 415-972-3372 Last EDR Contact: 07/26/2012 Next Scheduled EDR Contact: 11/12/2012 Data Release Frequency: Quarterly
INDIAN LUST R4: Leaking Underground Storage T LUSTs on Indian land in Florida, Mississippi ar	
Date of Government Version: 12/14/2011 Date Data Arrived at EDR: 12/15/2011 Date Made Active in Reports: 01/10/2012 Number of Days to Update: 26	Source: EPA Region 4 Telephone: 404-562-8677 Last EDR Contact: 07/26/2012 Next Scheduled EDR Contact: 11/12/2012 Data Release Frequency: Semi-Annually

State and tribal registered storage tank lists

UST: Active UST Facilities Active UST facilities gathered from the local re	egulatory agencies
Date of Government Version: 06/14/2012 Date Data Arrived at EDR: 06/14/2012 Date Made Active in Reports: 07/06/2012 Number of Days to Update: 22	Source: SWRCB Telephone: 916-341-5851 Last EDR Contact: 07/19/2012 Next Scheduled EDR Contact: 10/01/2012 Data Release Frequency: Semi-Annually
AST: Aboveground Petroleum Storage Tank Facilit Registered Aboveground Storage Tanks.	ies
Date of Government Version: 08/01/2009 Date Data Arrived at EDR: 09/10/2009 Date Made Active in Reports: 10/01/2009 Number of Days to Update: 21	Source: State Water Resources Control Board Telephone: 916-327-5092 Last EDR Contact: 07/03/2012 Next Scheduled EDR Contact: 10/22/2012 Data Release Frequency: Quarterly
	ndian Land database provides information about underground storage tanks on Indian rgia, Kentucky, Mississippi, North Carolina, South Carolina, Tennessee
Date of Government Version: 12/14/2011 Date Data Arrived at EDR: 12/15/2011 Date Made Active in Reports: 01/10/2012 Number of Days to Update: 26	Source: EPA Region 4 Telephone: 404-562-9424 Last EDR Contact: 07/26/2012 Next Scheduled EDR Contact: 11/12/2012 Data Release Frequency: Semi-Annually
	ndian Land database provides information about underground storage tanks on Indian assachusetts, New Hampshire, Rhode Island, Vermont and ten Tribal
Date of Government Version: 04/12/2012 Date Data Arrived at EDR: 05/02/2012 Date Made Active in Reports: 07/16/2012 Number of Days to Update: 75	Source: EPA, Region 1 Telephone: 617-918-1313 Last EDR Contact: 05/01/2012 Next Scheduled EDR Contact: 08/13/2012 Data Release Frequency: Varies
INDIAN UST R10: Underground Storage Tanks on The Indian Underground Storage Tank (UST) land in EPA Region 10 (Alaska, Idaho, Oregor	database provides information about underground storage tanks on Indian
Date of Government Version: 05/07/2012 Date Data Arrived at EDR: 05/08/2012 Date Made Active in Reports: 07/16/2012 Number of Days to Update: 69	Source: EPA Region 10 Telephone: 206-553-2857 Last EDR Contact: 07/26/2012 Next Scheduled EDR Contact: 11/12/2012 Data Release Frequency: Quarterly
INDIAN UST R7: Underground Storage Tanks on In The Indian Underground Storage Tank (UST) land in EPA Region 7 (Iowa, Kansas, Missour	database provides information about underground storage tanks on Indian
Date of Government Version: 02/07/2012	Source: EPA Region 7

Date of Government Version: 02/07/2012	Source: EPA Region 7
Date Data Arrived at EDR: 02/17/2012	Telephone: 913-551-7003
Date Made Active in Reports: 05/15/2012	Last EDR Contact: 07/26/2012
Number of Days to Update: 88	Next Scheduled EDR Contact: 11/12/2012
	Data Release Frequency: Varies

INDIAN UST R6: Underground Storage Tanks on Indian Land The Indian Underground Storage Tank (UST) database provides information about underground storage tanks on Indian land in EPA Region 6 (Louisiana, Arkansas, Oklahoma, New Mexico, Texas and 65 Tribes).

Date of Government Version: 05/10/2011	
Date Data Arrived at EDR: 05/11/2011	
Date Made Active in Reports: 06/14/2011	
Number of Days to Update: 34	

Source: EPA Region 6 Telephone: 214-665-7591 Last EDR Contact: 07/26/2012 Next Scheduled EDR Contact: 11/12/2012 Data Release Frequency: Semi-Annually

INDIAN UST R5: Underground Storage Tanks on Indian Land

The Indian Underground Storage Tank (UST) database provides information about underground storage tanks on Indian land in EPA Region 5 (Michigan, Minnesota and Wisconsin and Tribal Nations).

Date of Government Version: 02/28/2012	Source: EPA Region 5
Date Data Arrived at EDR: 02/29/2012	Telephone: 312-886-6136
Date Made Active in Reports: 05/15/2012	Last EDR Contact: 07/26/2012
Number of Days to Update: 76	Next Scheduled EDR Contact: 11/12/2012
	Data Release Frequency: Varies

INDIAN UST R9: Underground Storage Tanks on Indian Land

The Indian Underground Storage Tank (UST) database provides information about underground storage tanks on Indian land in EPA Region 9 (Arizona, California, Hawaii, Nevada, the Pacific Islands, and Tribal Nations).

Date of Government Version: 11/28/2011 Date Data Arrived at EDR: 11/29/2011 Date Made Active in Reports: 01/10/2012 Number of Days to Update: 42 Source: EPA Region 9 Telephone: 415-972-3368 Last EDR Contact: 07/26/2012 Next Scheduled EDR Contact: 11/12/2012 Data Release Frequency: Quarterly

INDIAN UST R8: Underground Storage Tanks on Indian Land

The Indian Underground Storage Tank (UST) database provides information about underground storage tanks on Indian land in EPA Region 8 (Colorado, Montana, North Dakota, South Dakota, Utah, Wyoming and 27 Tribal Nations).

Date of Government Version: 08/18/2011 Date Data Arrived at EDR: 08/19/2011 Date Made Active in Reports: 09/13/2011 Number of Days to Update: 25 Source: EPA Region 8 Telephone: 303-312-6137 Last EDR Contact: 07/26/2012 Next Scheduled EDR Contact: 11/12/2012 Data Release Frequency: Quarterly

FEMA UST: Underground Storage Tank Listing

A listing of all FEMA owned underground storage tanks.

Date of Government Version: 01/01/2010	Source: FEMA
Date Data Arrived at EDR: 02/16/2010	Telephone: 202-646-5797
Date Made Active in Reports: 04/12/2010	Last EDR Contact: 07/12/2012
Number of Days to Update: 55	Next Scheduled EDR Contact: 10/29/2012
	Data Release Frequency: Varies

State and tribal voluntary cleanup sites

INDIAN VCP R7: Voluntary Cleanup Priority Lisitng

A listing of voluntary cleanup priority sites located on Indian Land located in Region 7.

Date of Government Version: 03/20/2008	Source: EPA, Region 7
Date Data Arrived at EDR: 04/22/2008	Telephone: 913-551-7365
Date Made Active in Reports: 05/19/2008	Last EDR Contact: 04/20/2009
Number of Days to Update: 27	Next Scheduled EDR Contact: 07/20/2009
	Data Release Frequency: Varies

INDIAN VCP R1: Voluntary Cleanup Priority Listing

A listing of voluntary cleanup priority sites located on Indian Land located in Region 1.

Date of Government Version: 02/17/2012 Date Data Arrived at EDR: 04/03/2012 Date Made Active in Reports: 05/15/2012 Number of Days to Update: 42 Source: EPA, Region 1 Telephone: 617-918-1102 Last EDR Contact: 07/02/2012 Next Scheduled EDR Contact: 10/15/2012 Data Release Frequency: Varies

VCP: Voluntary Cleanup Program Properties

Contains low threat level properties with either confirmed or unconfirmed releases and the project proponents have request that DTSC oversee investigation and/or cleanup activities and have agreed to provide coverage for DTSC's costs.

Date of Government Version: 06/13/2012 Date Data Arrived at EDR: 06/14/2012 Date Made Active in Reports: 07/06/2012 Number of Days to Update: 22 Source: Department of Toxic Substances Control Telephone: 916-323-3400 Last EDR Contact: 06/14/2012 Next Scheduled EDR Contact: 08/20/2012 Data Release Frequency: Quarterly

ADDITIONAL ENVIRONMENTAL RECORDS

Local Brownfield lists

US BROWNFIELDS: A Listing of Brownfields Sites

Brownfields are real property, the expansion, redevelopment, or reuse of which may be complicated by the presence or potential presence of a hazardous substance, pollutant, or contaminant. Cleaning up and reinvesting in these properties takes development pressures off of undeveloped, open land, and both improves and protects the environment. Assessment, Cleanup and Redevelopment Exchange System (ACRES) stores information reported by EPA Brownfields grant recipients on brownfields properties assessed or cleaned up with grant funding as well as information on Targeted Brownfields Assessments performed by EPA Regions. A listing of ACRES Brownfield sites is obtained from Cleanups in My Community. Cleanups in My Community provides information on Brownfields properties for which information is reported back to EPA, as well as areas served by Brownfields grant programs.

Date of Government Version: 06/27/2011 Date Data Arrived at EDR: 06/27/2011 Date Made Active in Reports: 09/13/2011 Number of Days to Update: 78 Source: Environmental Protection Agency Telephone: 202-566-2777 Last EDR Contact: 06/25/2012 Next Scheduled EDR Contact: 10/08/2012 Data Release Frequency: Semi-Annually

Local Lists of Landfill / Solid Waste Disposal Sites

DEBRIS REGION 9: Torres Martinez Reservation Illegal Dump Site Locations

A listing of illegal dump sites location on the Torres Martinez Indian Reservation located in eastern Riverside County and northern Imperial County, California.

Date of Government Version: 01/12/2009 Date Data Arrived at EDR: 05/07/2009 Date Made Active in Reports: 09/21/2009 Number of Days to Update: 137 Source: EPA, Region 9 Telephone: 415-947-4219 Last EDR Contact: 07/03/2012 Next Scheduled EDR Contact: 10/08/2012 Data Release Frequency: No Update Planned

ODI: Open Dump Inventory

An open dump is defined as a disposal facility that does not comply with one or more of the Part 257 or Part 258 Subtitle D Criteria.

Date of Government Version: 06/30/1985 Date Data Arrived at EDR: 08/09/2004 Date Made Active in Reports: 09/17/2004 Number of Days to Update: 39 Source: Environmental Protection Agency Telephone: 800-424-9346 Last EDR Contact: 06/09/2004 Next Scheduled EDR Contact: N/A Data Release Frequency: No Update Planned

WMUDS/SWAT: Waste Management Unit Database

Waste Management Unit Database System. WMUDS is used by the State Water Resources Control Board staff and the Regional Water Quality Control Boards for program tracking and inventory of waste management units. WMUDS is composed of the following databases: Facility Information, Scheduled Inspections Information, Waste Management Unit Information, SWAT Program Information, SWAT Report Summary Information, SWAT Report Summary Data, Chapter 15 (formerly Subchapter 15) Information, Chapter 15 Monitoring Parameters, TPCA Program Information, RCRA Program Information, Closure Information, and Interested Parties Information.

Date of Government Version: 04/01/2000 Date Data Arrived at EDR: 04/10/2000 Date Made Active in Reports: 05/10/2000 Number of Days to Update: 30	Source: State Water Resources Control Board Telephone: 916-227-4448 Last EDR Contact: 05/15/2012 Next Scheduled EDR Contact: 08/27/2012 Data Release Frequency: No Update Planned
SWRCY: Recycler Database A listing of recycling facilities in California.	
Date of Government Version: 06/11/2012 Date Data Arrived at EDR: 06/14/2012 Date Made Active in Reports: 07/06/2012 Number of Days to Update: 22	Source: Department of Conservation Telephone: 916-323-3836 Last EDR Contact: 06/14/2012 Next Scheduled EDR Contact: 10/01/2012 Data Release Frequency: Quarterly
HAULERS: Registered Waste Tire Haulers Listing A listing of registered waste tire haulers.	
Date of Government Version: 05/10/2012 Date Data Arrived at EDR: 05/10/2012 Date Made Active in Reports: 05/25/2012 Number of Days to Update: 15	Source: Integrated Waste Management Board Telephone: 916-341-6422 Last EDR Contact: 06/27/2012 Next Scheduled EDR Contact: 09/03/2012 Data Release Frequency: Varies
INDIAN ODI: Report on the Status of Open Dumps Location of open dumps on Indian land.	on Indian Lands
Date of Government Version: 12/31/1998 Date Data Arrived at EDR: 12/03/2007 Date Made Active in Reports: 01/24/2008	Source: Environmental Protection Agency Telephone: 703-308-8245 Last EDR Contact: 05/07/2012

Local Lists of Hazardous waste / Contaminated Sites

Number of Days to Update: 52

US CDL: Clandestine Drug Labs

A listing of clandestine drug lab locations. The U.S. Department of Justice ("the Department") provides this web site as a public service. It contains addresses of some locations where law enforcement agencies reported they found chemicals or other items that indicated the presence of either clandestine drug laboratories or dumpsites. In most cases, the source of the entries is not the Department, and the Department has not verified the entry and does not guarantee its accuracy. Members of the public must verify the accuracy of all entries by, for example, contacting local law enforcement and local health departments.

Date of Government Version: 03/16/2012
Date Data Arrived at EDR: 06/12/2012
Date Made Active in Reports: 07/16/2012
Number of Days to Update: 34

Source: Drug Enforcement Administration Telephone: 202-307-1000 Last EDR Contact: 06/04/2012 Next Scheduled EDR Contact: 09/17/2012 Data Release Frequency: Quarterly

Next Scheduled EDR Contact: 08/20/2012

Data Release Frequency: Varies

HIST CAL-SITES: Calsites Database

The Calsites database contains potential or confirmed hazardous substance release properties. In 1996, California EPA reevaluated and significantly reduced the number of sites in the Calsites database. No longer updated by the state agency. It has been replaced by ENVIROSTOR.

Date of Government Version: 08/08/2005 Date Data Arrived at EDR: 08/03/2006 Date Made Active in Reports: 08/24/2006 Number of Days to Update: 21 Source: Department of Toxic Substance Control Telephone: 916-323-3400 Last EDR Contact: 02/23/2009 Next Scheduled EDR Contact: 05/25/2009 Data Release Frequency: No Update Planned

SCH: School Property Evaluation Program

This category contains proposed and existing school sites that are being evaluated by DTSC for possible hazardous materials contamination. In some cases, these properties may be listed in the CalSites category depending on the level of threat to public health and safety or the environment they pose.

Date of Government Version: 06/13/2012 Date Data Arrived at EDR: 06/14/2012 Date Made Active in Reports: 07/06/2012 Number of Days to Update: 22 Source: Department of Toxic Substances Control Telephone: 916-323-3400 Last EDR Contact: 06/14/2012 Next Scheduled EDR Contact: 08/20/2012 Data Release Frequency: Quarterly

TOXIC PITS: Toxic Pits Cleanup Act Sites

Toxic PITS Cleanup Act Sites. TOXIC PITS identifies sites suspected of containing hazardous substances where cleanup has not yet been completed.

Date of Government Version: 07/01/1995 Date Data Arrived at EDR: 08/30/1995 Date Made Active in Reports: 09/26/1995 Number of Days to Update: 27 Source: State Water Resources Control Board Telephone: 916-227-4364 Last EDR Contact: 01/26/2009 Next Scheduled EDR Contact: 04/27/2009 Data Release Frequency: No Update Planned

CDL: Clandestine Drug Labs

A listing of drug lab locations. Listing of a location in this database does not indicate that any illegal drug lab materials were or were not present there, and does not constitute a determination that the location either requires or does not require additional cleanup work.

Date of Government Version: 12/31/2011 Date Data Arrived at EDR: 02/14/2012 Date Made Active in Reports: 02/21/2012 Number of Days to Update: 7 Source: Department of Toxic Substances Control Telephone: 916-255-6504 Last EDR Contact: 07/17/2012 Next Scheduled EDR Contact: 10/15/2012 Data Release Frequency: Varies

US HIST CDL: National Clandestine Laboratory Register

A listing of clandestine drug lab locations. The U.S. Department of Justice ("the Department") provides this web site as a public service. It contains addresses of some locations where law enforcement agencies reported they found chemicals or other items that indicated the presence of either clandestine drug laboratories or dumpsites. In most cases, the source of the entries is not the Department, and the Department has not verified the entry and does not guarantee its accuracy. Members of the public must verify the accuracy of all entries by, for example, contacting local law enforcement and local health departments.

Date of Government Version: 09/01/2007	Source: Drug Enforcement Administration
Date Data Arrived at EDR: 11/19/2008	Telephone: 202-307-1000
Date Made Active in Reports: 03/30/2009	Last EDR Contact: 03/23/2009
Number of Days to Update: 131	Next Scheduled EDR Contact: 06/22/2009
	Data Release Frequency: No Update Planned

Local Lists of Registered Storage Tanks

CA FID UST: Facility Inventory Database

The Facility Inventory Database (FID) contains a historical listing of active and inactive underground storage tank locations from the State Water Resource Control Board. Refer to local/county source for current data.

Date of Government Version: 10/31/1994 Date Data Arrived at EDR: 09/05/1995 Date Made Active in Reports: 09/29/1995 Number of Days to Update: 24 Source: California Environmental Protection Agency Telephone: 916-341-5851 Last EDR Contact: 12/28/1998 Next Scheduled EDR Contact: N/A Data Release Frequency: No Update Planned

UST MENDOCINO: Mendocino County UST Database

A listing of underground storage tank locations in Mendocino County.

Date of Government Version: 09/23/2009	Source: Department of Public Health
Date Data Arrived at EDR: 09/23/2009	Telephone: 707-463-4466
Date Made Active in Reports: 10/01/2009	Last EDR Contact: 06/04/2012
Number of Days to Update: 8	Next Scheduled EDR Contact: 09/17/2012
	Data Release Frequency: Annually

HIST UST: Hazardous Substance Storage Container Database

The Hazardous Substance Storage Container Database is a historical listing of UST sites. Refer to local/county source for current data.

Date of Government Version: 10/15/1990	Source: State Water Resources Control Board
Date Data Arrived at EDR: 01/25/1991	Telephone: 916-341-5851
Date Made Active in Reports: 02/12/1991	Last EDR Contact: 07/26/2001
Number of Days to Update: 18	Next Scheduled EDR Contact: N/A
	Data Release Frequency: No Update Planned

SWEEPS UST: SWEEPS UST Listing

Statewide Environmental Evaluation and Planning System. This underground storage tank listing was updated and maintained by a company contacted by the SWRCB in the early 1990's. The listing is no longer updated or maintained. The local agency is the contact for more information on a site on the SWEEPS list.

Date of Government Version: 06/01/1994	Source: State Water Resources Control Board
Date Data Arrived at EDR: 07/07/2005	Telephone: N/A
Date Made Active in Reports: 08/11/2005	Last EDR Contact: 06/03/2005
Number of Days to Update: 35	Next Scheduled EDR Contact: N/A
	Data Release Frequency: No Update Planned

Local Land Records

LIENS 2: CERCLA Lien Information

A Federal CERCLA ('Superfund') lien can exist by operation of law at any site or property at which EPA has spent Superfund monies. These monies are spent to investigate and address releases and threatened releases of contamination. CERCLIS provides information as to the identity of these sites and properties.

Date of Government Version: 02/16/2012	Source: Environmental Protection Agency
Date Data Arrived at EDR: 03/26/2012	Telephone: 202-564-6023
Date Made Active in Reports: 06/14/2012	Last EDR Contact: 04/30/2012
Number of Days to Update: 80	Next Scheduled EDR Contact: 08/13/2012
	Data Release Frequency: Varies

LUCIS: Land Use Control Information System

LUCIS contains records of land use control information pertaining to the former Navy Base Realignment and Closure properties.

Date of Government Version: 12/09/2005 Date Data Arrived at EDR: 12/11/2006 Date Made Active in Reports: 01/11/2007 Number of Days to Update: 31 Source: Department of the Navy Telephone: 843-820-7326 Last EDR Contact: 05/21/2012 Next Scheduled EDR Contact: 09/03/2012 Data Release Frequency: Varies

LIENS: Environmental Liens Listing

A listing of property locations with environmental liens for California where DTSC is a lien holder.

Date of Government Version: 03/12/2012	Source: Department of Toxic Substances Control
Date Data Arrived at EDR: 03/13/2012	Telephone: 916-323-3400
Date Made Active in Reports: 04/02/2012	Last EDR Contact: 06/25/2012
Number of Days to Update: 20	Next Scheduled EDR Contact: 09/24/2012
	Data Release Frequency: Varies

DEED: Deed Restriction Listing

Site Mitigation and Brownfields Reuse Program Facility Sites with Deed Restrictions & Hazardous Waste Management Program Facility Sites with Deed / Land Use Restriction. The DTSC Site Mitigation and Brownfields Reuse Program (SMBRP) list includes sites cleaned up under the program's oversight and generally does not include current or former hazardous waste facilities that required a hazardous waste facility permit. The list represents deed restrictions that are active. Some sites have multiple deed restrictions. The DTSC Hazardous Waste Management Program (HWMP) has developed a list of current or former hazardous waste facilities that have a recorded land use restriction at the local county recorder's office. The land use restrictions on this list were required by the DTSC HWMP as a result of the presence of hazardous substances that remain on site after the facility (or part of the facility) has been closed or cleaned up. The types of land use restriction include deed notice, deed restriction, or a land use restriction that binds current and future owners.

Date of Government Version: 06/11/2012 Date Data Arrived at EDR: 06/12/2012 Date Made Active in Reports: 07/06/2012 Number of Days to Update: 24 Source: Department of Toxic Substances Control Telephone: 916-323-3400 Last EDR Contact: 06/12/2012 Next Scheduled EDR Contact: 09/24/2012 Data Release Frequency: Semi-Annually

Records of Emergency Release Reports

HMIRS: Hazardous Materials Information Reporting System

Hazardous Materials Incident Report System. HMIRS contains hazardous material spill incidents reported to DOT.

Date of Government Version: 04/01/2012	Source: U.S. Department of Transportation
Date Data Arrived at EDR: 04/03/2012	Telephone: 202-366-4555
Date Made Active in Reports: 06/14/2012	Last EDR Contact: 07/02/2012
Number of Days to Update: 72	Next Scheduled EDR Contact: 10/15/2012
	Data Release Frequency: Annually

CHMIRS: California Hazardous Material Incident Report System

California Hazardous Material Incident Reporting System. CHMIRS contains information on reported hazardous material incidents (accidental releases or spills).

Date of Government Version: 03/28/2012	Source: Office of Emergency Services
Date Data Arrived at EDR: 05/01/2012	Telephone: 916-845-8400
Date Made Active in Reports: 05/25/2012	Last EDR Contact: 05/01/2012
Number of Days to Update: 24	Next Scheduled EDR Contact: 08/13/2012
	Data Release Frequency: Varies

LDS: Land Disposal Sites Listing

The Land Disposal program regulates of waste discharge to land for treatment, storage and disposal in waste management units.

Date of Government Version: 06/14/2012	Source: State Water Qualilty Control Board	
Date Data Arrived at EDR: 06/14/2012	Telephone: 866-480-1028	
Date Made Active in Reports: 07/06/2012	Last EDR Contact: 07/19/2012	
Number of Days to Update: 22	Next Scheduled EDR Contact: 10/01/2012	
	Data Release Frequency: Quarterly	

MCS: Military Cleanup Sites Listing

The State Water Resources Control Board and nine Regional Water Quality Control Boards partner with the Department of Defense (DoD) through the Defense and State Memorandum of Agreement (DSMOA) to oversee the investigation and remediation of water quality issues at military facilities.

Date of Government Version: 06/14/2012	Source: State Water Resources Control Board
Date Data Arrived at EDR: 06/14/2012	Telephone: 866-480-1028
Date Made Active in Reports: 07/06/2012	Last EDR Contact: 07/19/2012
Number of Days to Update: 22	Next Scheduled EDR Contact: 10/01/2012
	Data Release Frequency: Quarterly

Other Ascertainable Records

RCRA-NonGen: RCRA - Non Generators

RCRAInfo is EPA's comprehensive information system, providing access to data supporting the Resource Conservation and Recovery Act (RCRA) of 1976 and the Hazardous and Solid Waste Amendments (HSWA) of 1984. The database includes selective information on sites which generate, transport, store, treat and/or dispose of hazardous waste as defined by the Resource Conservation and Recovery Act (RCRA). Non-Generators do not presently generate hazardous waste.

Date of Government Version: 03/15/2012 Date Data Arrived at EDR: 04/04/2012 Date Made Active in Reports: 05/15/2012 Number of Days to Update: 41	Source: Environmental Protection Agency Telephone: (415) 495-8895 Last EDR Contact: 07/02/2012 Next Scheduled EDR Contact: 10/15/2012 Data Release Frequency: Varies
DOT OPS: Incident and Accident Data Department of Transporation, Office of Pipelir	ne Safety Incident and Accident data.
Date of Government Version: 07/29/2011 Date Data Arrived at EDR: 08/09/2011 Date Made Active in Reports: 11/11/2011 Number of Days to Update: 94	Source: Department of Transporation, Office of Pipeline Safety Telephone: 202-366-4595 Last EDR Contact: 05/08/2012 Next Scheduled EDR Contact: 08/20/2012 Data Release Frequency: Varies

DOD: Department of Defense Sites

This data set consists of federally owned or administered lands, administered by the Department of Defense, that have any area equal to or greater than 640 acres of the United States, Puerto Rico, and the U.S. Virgin Islands.

Date of Government Version: 12/31/2005	Source
Date Data Arrived at EDR: 11/10/2006	Teleph
Date Made Active in Reports: 01/11/2007	Last ED
Number of Days to Update: 62	Next Se

e: USGS none: 888-275-8747 DR Contact: 07/19/2012 Scheduled EDR Contact: 10/29/2012 Data Release Frequency: Semi-Annually

FUDS: Formerly Used Defense Sites

The listing includes locations of Formerly Used Defense Sites properties where the US Army Corps of Engineers is actively working or will take necessary cleanup actions.

Date of Government Version: 12/31/2009
Date Data Arrived at EDR: 08/12/2010
Date Made Active in Reports: 12/02/2010
Number of Days to Update: 112

Source: U.S. Army Corps of Engineers Telephone: 202-528-4285 Last EDR Contact: 06/11/2012 Next Scheduled EDR Contact: 09/24/2012 Data Release Frequency: Varies

CONSENT: Superfund (CERCLA) Consent Decrees

Major legal settlements that establish responsibility and standards for cleanup at NPL (Superfund) sites. Released periodically by United States District Courts after settlement by parties to litigation matters.

Date of Government Version: 12/01/2011	Source: Department of Justice, Consent Decree Library
Date Data Arrived at EDR: 01/25/2012	Telephone: Varies
Date Made Active in Reports: 03/01/2012	Last EDR Contact: 06/27/2012
Number of Days to Update: 36	Next Scheduled EDR Contact: 10/15/2012
	Data Release Frequency: Varies

ROD: Records Of Decision

Record of Decision. ROD documents mandate a permanent remedy at an NPL (Superfund) site containing technical and health information to aid in the cleanup.

Date of Government Version: 02/27/2012	Source: EPA
Date Data Arrived at EDR: 03/14/2012	Telephone: 703-416-0223
Date Made Active in Reports: 06/14/2012	Last EDR Contact: 06/13/2012
Number of Days to Update: 92	Next Scheduled EDR Contact: 09/24/2012
	Data Release Frequency: Annually

UMTRA: Uranium Mill Tailings Sites

Uranium ore was mined by private companies for federal government use in national defense programs. When the mills shut down, large piles of the sand-like material (mill tailings) remain after uranium has been extracted from the ore. Levels of human exposure to radioactive materials from the piles are low; however, in some cases tailings were used as construction materials before the potential health hazards of the tailings were recognized.

Date of Government Version: 09/14/2010 Date Data Arrived at EDR: 10/07/2011 Date Made Active in Reports: 03/01/2012 Number of Days to Update: 146	Source: Department of Energy Telephone: 505-845-0011 Last EDR Contact: 05/29/2012 Next Scheduled EDR Contact: 09/10/2012 Data Release Frequency: Varies	
MINES: Mines Master Index File Contains all mine identification numbers issue violation information.	ed for mines active or opened since 1971. The data also includes	
Date of Government Version: 08/18/2011 Date Data Arrived at EDR: 09/08/2011 Date Made Active in Reports: 09/29/2011 Number of Days to Update: 21	Source: Department of Labor, Mine Safety and Health Administration Telephone: 303-231-5959 Last EDR Contact: 06/05/2012 Next Scheduled EDR Contact: 09/17/2012 Data Release Frequency: Semi-Annually	
TRIS: Toxic Chemical Release Inventory System Toxic Release Inventory System. TRIS identi Iand in reportable quantities under SARA Title	fies facilities which release toxic chemicals to the air, water and e III Section 313.	
Date of Government Version: 12/31/2009 Date Data Arrived at EDR: 09/01/2011 Date Made Active in Reports: 01/10/2012 Number of Days to Update: 131	Source: EPA Telephone: 202-566-0250 Last EDR Contact: 05/29/2012 Next Scheduled EDR Contact: 09/10/2012 Data Release Frequency: Annually	
	es manufacturers and importers of chemical substances included on the includes data on the production volume of these substances by plant	
Date of Government Version: 12/31/2006 Date Data Arrived at EDR: 09/29/2010 Date Made Active in Reports: 12/02/2010 Number of Days to Update: 64	Source: EPA Telephone: 202-260-5521 Last EDR Contact: 06/29/2012 Next Scheduled EDR Contact: 10/08/2012 Data Release Frequency: Every 4 Years	
FTTS tracks administrative cases and pestici	ederal Insecticide, Fungicide, & Rodenticide Act)/TSCA (Toxic Substances Control Act) de enforcement actions and compliance activities related to FIFRA, d Community Right-to-Know Act). To maintain currency, EDR contacts the	
Date of Government Version: 04/09/2009 Date Data Arrived at EDR: 04/16/2009 Date Made Active in Reports: 05/11/2009 Number of Days to Update: 25	Source: EPA/Office of Prevention, Pesticides and Toxic Substances Telephone: 202-566-1667 Last EDR Contact: 05/23/2012 Next Scheduled EDR Contact: 09/10/2012 Data Release Frequency: Quarterly	
FTTS INSP: FIFRA/ TSCA Tracking System - FIFRA (Federal Insecticide, Fungicide, & Rodenticide Act)/TSCA (Toxic Substances Control Act) A listing of FIFRA/TSCA Tracking System (FTTS) inspections and enforcements.		
Date of Government Version: 04/09/2009 Date Data Arrived at EDR: 04/16/2009 Date Made Active in Reports: 05/11/2009 Number of Days to Update: 25	Source: EPA Telephone: 202-566-1667 Last EDR Contact: 05/23/2012 Next Scheduled EDR Contact: 09/10/2012 Data Release Frequency: Quarterly	

HIST FTTS: FIFRA/TSCA Tracking System Administrative Case Listing

A complete administrative case listing from the FIFRA/TSCA Tracking System (FTTS) for all ten EPA regions. The information was obtained from the National Compliance Database (NCDB). NCDB supports the implementation of FIFRA (Federal Insecticide, Fungicide, and Rodenticide Act) and TSCA (Toxic Substances Control Act). Some EPA regions are now closing out records. Because of that, and the fact that some EPA regions are not providing EPA Headquarters with updated records, it was decided to create a HIST FTTS database. It included records that may not be included in the newer FTTS database updates. This database is no longer updated.

Date of Government Version: 10/19/2006	Source: Environmental Protection Agency
Date Data Arrived at EDR: 03/01/2007	Telephone: 202-564-2501
Date Made Active in Reports: 04/10/2007	Last EDR Contact: 12/17/2007
Number of Days to Update: 40	Next Scheduled EDR Contact: 03/17/2008
	Data Release Frequency: No Update Planned

HIST FTTS INSP: FIFRA/TSCA Tracking System Inspection & Enforcement Case Listing

A complete inspection and enforcement case listing from the FIFRA/TSCA Tracking System (FTTS) for all ten EPA regions. The information was obtained from the National Compliance Database (NCDB). NCDB supports the implementation of FIFRA (Federal Insecticide, Fungicide, and Rodenticide Act) and TSCA (Toxic Substances Control Act). Some EPA regions are now closing out records. Because of that, and the fact that some EPA regions are not providing EPA Headquarters with updated records, it was decided to create a HIST FTTS database. It included records that may not be included in the newer FTTS database updates. This database is no longer updated.

Date of Government Version: 10/19/2006	Source: Environmental Protection Agency
Date Data Arrived at EDR: 03/01/2007	Telephone: 202-564-2501
Date Made Active in Reports: 04/10/2007	Last EDR Contact: 12/17/2008
Number of Days to Update: 40	Next Scheduled EDR Contact: 03/17/2008
	Data Release Frequency: No Update Planned

SSTS: Section 7 Tracking Systems

Section 7 of the Federal Insecticide, Fungicide and Rodenticide Act, as amended (92 Stat. 829) requires all registered pesticide-producing establishments to submit a report to the Environmental Protection Agency by March 1st each year. Each establishment must report the types and amounts of pesticides, active ingredients and devices being produced, and those having been produced and sold or distributed in the past year.

Date of Government Version: 12/31/2009 Date Data Arrived at EDR: 12/10/2010 Date Made Active in Reports: 02/25/2011 Number of Days to Update: 77 Source: EPA Telephone: 202-564-4203 Last EDR Contact: 04/30/2012 Next Scheduled EDR Contact: 08/13/2012 Data Release Frequency: Annually

ICIS: Integrated Compliance Information System

The Integrated Compliance Information System (ICIS) supports the information needs of the national enforcement and compliance program as well as the unique needs of the National Pollutant Discharge Elimination System (NPDES) program.

Date of Government Version: 07/20/2011 Date Data Arrived at EDR: 11/10/2011 Date Made Active in Reports: 01/10/2012 Number of Days to Update: 61 Source: Environmental Protection Agency Telephone: 202-564-5088 Last EDR Contact: 06/21/2012 Next Scheduled EDR Contact: 10/08/2012 Data Release Frequency: Quarterly

PADS: PCB Activity Database System

PCB Activity Database. PADS Identifies generators, transporters, commercial storers and/or brokers and disposers of PCB's who are required to notify the EPA of such activities.

Date of Government Version: 11/01/2010	Source: EPA
Date Data Arrived at EDR: 11/10/2010	Telephone: 202-566-0500
Date Made Active in Reports: 02/16/2011	Last EDR Contact: 07/19/2012
Number of Days to Update: 98	Next Scheduled EDR Contact: 10/29/2012
	Data Release Frequency: Annually

MLTS: Material Licensing Tracking System

MLTS is maintained by the Nuclear Regulatory Commission and contains a list of approximately 8,100 sites which possess or use radioactive materials and which are subject to NRC licensing requirements. To maintain currency, EDR contacts the Agency on a quarterly basis.

Date of Government Version: 06/21/2011	Source: Nuclear Regulatory Commission
Date Data Arrived at EDR: 07/15/2011	Telephone: 301-415-7169
Date Made Active in Reports: 09/13/2011	Last EDR Contact: 06/11/2012
Number of Days to Update: 60	Next Scheduled EDR Contact: 09/24/2012
	Data Release Frequency: Quarterly

RADINFO: Radiation Information Database

The Radiation Information Database (RADINFO) contains information about facilities that are regulated by U.S. Environmental Protection Agency (EPA) regulations for radiation and radioactivity.

Date of Government Version: 01/10/2012 Date Data Arrived at EDR: 01/12/2012 Date Made Active in Reports: 03/01/2012 Number of Days to Update: 49

Source: Environmental Protection Agency Telephone: 202-343-9775 Last EDR Contact: 07/11/2012 Next Scheduled EDR Contact: 10/22/2012 Data Release Frequency: Quarterly

FINDS: Facility Index System/Facility Registry System

Facility Index System. FINDS contains both facility information and 'pointers' to other sources that contain more detail. EDR includes the following FINDS databases in this report: PCS (Permit Compliance System), AIRS (Aerometric Information Retrieval System), DOCKET (Enforcement Docket used to manage and track information on civil judicial enforcement cases for all environmental statutes), FURS (Federal Underground Injection Control), C-DOCKET (Criminal Docket System used to track criminal enforcement actions for all environmental statutes), FFIS (Federal Facilities Information System), STATE (State Environmental Laws and Statutes), and PADS (PCB Activity Data System).

Date of Government Version: 10/23/2011 Date Data Arrived at EDR: 12/13/2011 Date Made Active in Reports: 03/01/2012 Number of Days to Update: 79

Source: EPA Telephone: (415) 947-8000 Last EDR Contact: 06/12/2012 Next Scheduled EDR Contact: 09/24/2012 Data Release Frequency: Quarterly

RAATS: RCRA Administrative Action Tracking System

RCRA Administration Action Tracking System. RAATS contains records based on enforcement actions issued under RCRA pertaining to major violators and includes administrative and civil actions brought by the EPA. For administration actions after September 30, 1995, data entry in the RAATS database was discontinued. EPA will retain a copy of the database for historical records. It was necessary to terminate RAATS because a decrease in agency resources made it impossible to continue to update the information contained in the database.

Date of Government Version: 04/17/1995 Date Data Arrived at EDR: 07/03/1995 Date Made Active in Reports: 08/07/1995 Number of Days to Update: 35

Source: EPA Telephone: 202-564-4104 Last EDR Contact: 06/02/2008 Next Scheduled EDR Contact: 09/01/2008 Data Release Frequency: No Update Planned

BRS: Biennial Reporting System

The Biennial Reporting System is a national system administered by the EPA that collects data on the generation and management of hazardous waste. BRS captures detailed data from two groups: Large Quantity Generators (LQG) and Treatment, Storage, and Disposal Facilities.

Date of Government Version: 12/31/2009 Date Data Arrived at EDR: 03/01/2011	Source: EPA/NTIS Telephone: 800-424-9346
Date Made Active in Reports: 05/02/2011	Last EDR Contact: 06/01/2012
Number of Days to Update: 62	Next Scheduled EDR Contact: 09/10/2012
	Data Release Frequency: Biennially

CA BOND EXP. PLAN: Bond Expenditure Plan

Department of Health Services developed a site-specific expenditure plan as the basis for an appropriation of Hazardous Substance Cleanup Bond Act funds. It is not updated.

	Hazardous Substance Cleanup Bond Act fund	ls. It is not updated.
	Date of Government Version: 01/01/1989 Date Data Arrived at EDR: 07/27/1994 Date Made Active in Reports: 08/02/1994 Number of Days to Update: 6	Source: Department of Health Services Telephone: 916-255-2118 Last EDR Contact: 05/31/1994 Next Scheduled EDR Contact: N/A Data Release Frequency: No Update Planned
1	NPDES: NPDES Permits Listing A listing of NPDES permits, including stormwa	ater.
	Date of Government Version: 05/21/2012 Date Data Arrived at EDR: 05/22/2012 Date Made Active in Reports: 06/21/2012 Number of Days to Update: 30	Source: State Water Resources Control Board Telephone: 916-445-9379 Last EDR Contact: 05/22/2012 Next Scheduled EDR Contact: 09/03/2012 Data Release Frequency: Quarterly
١	WDS: Waste Discharge System Sites which have been issued waste discharg	e requirements.
	Date of Government Version: 06/19/2007 Date Data Arrived at EDR: 06/20/2007 Date Made Active in Reports: 06/29/2007 Number of Days to Update: 9	Source: State Water Resources Control Board Telephone: 916-341-5227 Last EDR Contact: 05/23/2012 Next Scheduled EDR Contact: 09/10/2012 Data Release Frequency: Quarterly
ι	UIC: UIC Listing A listing of underground control injection wells	
	Date of Government Version: 12/09/2011 Date Data Arrived at EDR: 02/29/2012 Date Made Active in Reports: 04/04/2012 Number of Days to Update: 35	Source: Deaprtment of Conservation Telephone: 916-445-2408 Last EDR Contact: 07/24/2012 Next Scheduled EDR Contact: 10/01/2012 Data Release Frequency: Varies
(CORTESE: "Cortese" Hazardous Waste & Substar The sites for the list are designated by the Sta Board (SWF/LS), and the Department of Toxic	te Water Resource Control Board (LUST), the Integrated Waste
	Date of Government Version: 04/02/2012 Date Data Arrived at EDR: 04/03/2012 Date Made Active in Reports: 06/11/2012 Number of Days to Update: 69	Source: CAL EPA/Office of Emergency Information Telephone: 916-323-3400 Last EDR Contact: 07/02/2012 Next Scheduled EDR Contact: 10/15/2012 Data Release Frequency: Quarterly
ł	HIST CORTESE: Hazardous Waste & Substance S	Site List Ite Water Resource Control Board [LUST], the Integrated Waste B

The sites for the list are designated by the State Water Resource Control Board [LUST], the Integrated Waste Board [SWF/LS], and the Department of Toxic Substances Control [CALSITES]. This listing is no longer updated by the state agency.

Date of Government Version: 04/01/2001 Date Data Arrived at EDR: 01/22/2009 Date Made Active in Reports: 04/08/2009 Number of Days to Update: 76 Source: Department of Toxic Substances Control Telephone: 916-323-3400 Last EDR Contact: 01/22/2009 Next Scheduled EDR Contact: N/A Data Release Frequency: No Update Planned

NOTIFY 65: Proposition 65 Records

Listings of all Proposition 65 incidents reported to counties by the State Water Resources Control Board and the Regional Water Quality Control Board. This database is no longer updated by the reporting agency.

Date of Government Version: 10/21/1993 Date Data Arrived at EDR: 11/01/1993 Date Made Active in Reports: 11/19/1993 Number of Days to Update: 18 Source: State Water Resources Control Board Telephone: 916-445-3846 Last EDR Contact: 06/21/2012 Next Scheduled EDR Contact: 10/08/2012 Data Release Frequency: No Update Planned

DRYCLEANERS: Cleaner Facilities

A list of drycleaner related facilities that have EPA ID numbers. These are facilities with certain SIC codes: power laundries, family and commercial; garment pressing and cleaner's agents; linen supply; coin-operated laundries and cleaning; drycleaning plants, except rugs; carpet and upholster cleaning; industrial launderers; laundry and garment services.

Date of Government Version: 01/19/2012 Date Data Arrived at EDR: 01/19/2012 Date Made Active in Reports: 02/21/2012 Number of Days to Update: 33 Source: Department of Toxic Substance Control Telephone: 916-327-4498 Last EDR Contact: 06/27/2012 Next Scheduled EDR Contact: 09/24/2012 Data Release Frequency: Annually

WIP: Well Investigation Program Case List

Well Investigation Program case in the San Gabriel and San Fernando Valley area.

Source: Los Angeles Water Quality Control Board
Telephone: 213-576-6726
Last EDR Contact: 06/27/2012
Next Scheduled EDR Contact: 10/15/2012
Data Release Frequency: Varies

ENF: Enforcement Action Listing

A listing of Water Board Enforcement Actions. Formal is everything except Oral/Verbal Communication, Notice of Violation, Expedited Payment Letter, and Staff Enforcement Letter.

Date of Government Version: 08/15/2011 Date Data Arrived at EDR: 08/23/2011 Date Made Active in Reports: 10/03/2011 Number of Days to Update: 41 Source: State Water Resoruces Control Board Telephone: 916-445-9379 Last EDR Contact: 07/26/2012 Next Scheduled EDR Contact: 11/12/2012 Data Release Frequency: Varies

HAZNET: Facility and Manifest Data

Facility and Manifest Data. The data is extracted from the copies of hazardous waste manifests received each year by the DTSC. The annual volume of manifests is typically 700,000 - 1,000,000 annually, representing approximately 350,000 - 500,000 shipments. Data are from the manifests submitted without correction, and therefore many contain some invalid values for data elements such as generator ID, TSD ID, waste category, and disposal method.

Date of Government Version: 12/31/2011	Source: California Environmental Protection Agency
Date Data Arrived at EDR: 06/22/2012	Telephone: 916-255-1136
Date Made Active in Reports: 07/06/2012	Last EDR Contact: 07/16/2012
Number of Days to Update: 14	Next Scheduled EDR Contact: 10/29/2012
	Data Release Frequency: Annually

EMI: Emissions Inventory Data

Toxics and criteria pollutant emissions data collected by the ARB and local air pollution agencies.

Date of Government Version: 12/31/2008 Date Data Arrived at EDR: 09/29/2010 Date Made Active in Reports: 10/18/2010 Number of Days to Update: 19	Source: California Air Resources Board Telephone: 916-322-2990 Last EDR Contact: 06/29/2012 Next Scheduled EDR Contact: 10/08/2012 Data Release Frequency: Varies
	Data Release Frequency: Varies

INDIAN RESERV: Indian Reservations

This map layer portrays Indian administered lands of the United States that have any area equal to or greater than 640 acres.

Date of Government Version: 12/31/2005 Date Data Arrived at EDR: 12/08/2006 Date Made Active in Reports: 01/11/2007 Number of Days to Update: 34 Source: USGS Telephone: 202-208-3710 Last EDR Contact: 07/19/2012 Next Scheduled EDR Contact: 10/29/2012 Data Release Frequency: Semi-Annually

SCRD DRYCLEANERS: State Coalition for Remediation of Drycleaners Listing

The State Coalition for Remediation of Drycleaners was established in 1998, with support from the U.S. EPA Office of Superfund Remediation and Technology Innovation. It is comprised of representatives of states with established drycleaner remediation programs. Currently the member states are Alabama, Connecticut, Florida, Illinois, Kansas, Minnesota, Missouri, North Carolina, Oregon, South Carolina, Tennessee, Texas, and Wisconsin.

Date of Government Version: 03/07/2011 Date Data Arrived at EDR: 03/09/2011 Date Made Active in Reports: 05/02/2011 Number of Days to Update: 54 Source: Environmental Protection Agency Telephone: 615-532-8599 Last EDR Contact: 07/19/2012 Next Scheduled EDR Contact: 11/05/2012 Data Release Frequency: Varies

FINANCIAL ASSURANCE 2: Financial Assurance Information Listing

A listing of financial assurance information for solid waste facilities. Financial assurance is intended to ensure that resources are available to pay for the cost of closure, post-closure care, and corrective measures if the owner or operator of a regulated facility is unable or unwilling to pay.

Date of Government Version: 05/23/2012 Date Data Arrived at EDR: 05/24/2012 Date Made Active in Reports: 07/06/2012 Number of Days to Update: 43 Source: California Integrated Waste Management Board Telephone: 916-341-6066 Last EDR Contact: 05/21/2012 Next Scheduled EDR Contact: 09/03/2012 Data Release Frequency: Varies

FEDLAND: Federal and Indian Lands

Federally and Indian administrated lands of the United States. Lands included are administrated by: Army Corps of Engineers, Bureau of Reclamation, National Wild and Scenic River, National Wildlife Refuge, Public Domain Land, Wilderness, Wilderness Study Area, Wildlife Management Area, Bureau of Indian Affairs, Bureau of Land Management, Department of Justice, Forest Service, Fish and Wildlife Service, National Park Service.

Date of Government Version: 12/31/2005 Date Data Arrived at EDR: 02/06/2006 Date Made Active in Reports: 01/11/2007 Number of Days to Update: 339 Source: U.S. Geological Survey Telephone: 888-275-8747 Last EDR Contact: 07/19/2012 Next Scheduled EDR Contact: 10/29/2012 Data Release Frequency: N/A

FINANCIAL ASSURANCE 1: Financial Assurance Information Listing Financial Assurance information

Date of Government Version: 03/01/2007 Date Data Arrived at EDR: 06/01/2007 Date Made Active in Reports: 06/29/2007 Number of Days to Update: 28 Source: Department of Toxic Substances Control Telephone: 916-255-3628 Last EDR Contact: 05/04/2012 Next Scheduled EDR Contact: 08/13/2012 Data Release Frequency: Varies

PCB TRANSFORMER: PCB Transformer Registration Database

The database of PCB transformer registrations that includes all PCB registration submittals.

Date of Government Version: 02/01/2011	Source: Envi
Date Data Arrived at EDR: 10/19/2011	Telephone: 2
Date Made Active in Reports: 01/10/2012	Last EDR Co
Number of Days to Update: 83	Next Schedul

Source: Environmental Protection Agency Telephone: 202-566-0517 Last EDR Contact: 05/04/2012 Next Scheduled EDR Contact: 08/13/2012 Data Release Frequency: Varies

MWMP: Medical Waste Management Program Listing

The Medical Waste Management Program (MWMP) ensures the proper handling and disposal of medical waste by permitting and inspecting medical waste Offsite Treatment Facilities (PDF) and Transfer Stations (PDF) throughout the state. MWMP also oversees all Medical Waste Transporters.

Date of Government Version: 06/01/2012	Source: Department of Public Health
Date Data Arrived at EDR: 06/12/2012	Telephone: 916-558-1784
Date Made Active in Reports: 07/06/2012	Last EDR Contact: 06/11/2012
Number of Days to Update: 24	Next Scheduled EDR Contact: 09/24/2012
	Data Release Frequency: Varies

COAL ASH EPA: Coal Combustion Residues Surface Impoundments List

A listing of coal combustion residues surface impoundments with high hazard potential ratings.

Date of Government Version: 08/17/2010	Source: Environmental Protection Agency
Date Data Arrived at EDR: 01/03/2011	Telephone: N/A
Date Made Active in Reports: 03/21/2011	Last EDR Contact: 06/12/2012
Number of Days to Update: 77	Next Scheduled EDR Contact: 09/24/2012
	Data Release Frequency: Varies

US FIN ASSUR: Financial Assurance Information

All owners and operators of facilities that treat, store, or dispose of hazardous waste are required to provide proof that they will have sufficient funds to pay for the clean up, closure, and post-closure care of their facilities.

Date of Government Version: 05/24/2012	5
Date Data Arrived at EDR: 06/05/2012	٦
Date Made Active in Reports: 06/14/2012	L
Number of Days to Update: 9	1

Source: Environmental Protection Agency Telephone: 202-566-1917 Last EDR Contact: 05/21/2012 Next Scheduled EDR Contact: 09/03/2012 Data Release Frequency: Quarterly

EPA WATCH LIST: EPA WATCH LIST

EPA maintains a "Watch List" to facilitate dialogue between EPA, state and local environmental agencies on enforcement matters relating to facilities with alleged violations identified as either significant or high priority. Being on the Watch List does not mean that the facility has actually violated the law only that an investigation by EPA or a state or local environmental agency has led those organizations to allege that an unproven violation has in fact occurred. Being on the Watch List does not represent a higher level of concern regarding the alleged violations that were detected, but instead indicates cases requiring additional dialogue between EPA, state and local agencies - primarily because of the length of time the alleged violation has gone unaddressed or unresolved.

Date of Government Version: 03/31/2012 Date Data Arrived at EDR: 05/17/2012 Date Made Active in Reports: 06/14/2012 Number of Days to Update: 28

Source: Environmental Protection Agency Telephone: 617-520-3000 Last EDR Contact: 05/15/2012 Next Scheduled EDR Contact: 08/27/2012 Data Release Frequency: Quarterly

PRP: Potentially Responsible Parties

A listing of verified Potentially Responsible Parties

Date of Government Version: 02/27/2012	Source: EPA
Date Data Arrived at EDR: 04/04/2012	Telephone: 202-564-6023
Date Made Active in Reports: 05/15/2012	Last EDR Contact: 07/02/2012
Number of Days to Update: 41	Next Scheduled EDR Contact: 10/15/2012
	Data Release Frequency: Quarterly

2020 COR ACTION: 2020 Corrective Action Program List

The EPA has set ambitious goals for the RCRA Corrective Action program by creating the 2020 Corrective Action Universe. This RCRA cleanup baseline includes facilities expected to need corrective action. The 2020 universe contains a wide variety of sites. Some properties are heavily contaminated while others were contaminated but have since been cleaned up. Still others have not been fully investigated yet, and may require little or no remediation. Inclusion in the 2020 Universe does not necessarily imply failure on the part of a facility to meet its RCRA obligations.

Date of Government Version: 11/11/2011 Date Data Arrived at EDR: 05/18/2012 Date Made Active in Reports: 05/25/2012 Number of Days to Update: 7 Source: Environmental Protection Agency Telephone: 703-308-4044 Last EDR Contact: 05/18/2012 Next Scheduled EDR Contact: 08/27/2012 Data Release Frequency: Varies

COAL ASH DOE: Sleam-Electric Plan Operation Data A listing of power plants that store ash in surface ponds.

Date of Government Version: 12/31/2005 Date Data Arrived at EDR: 08/07/2009 Date Made Active in Reports: 10/22/2009 Number of Days to Update: 76	Source: Department of Energy Telephone: 202-586-8719 Last EDR Contact: 07/16/2012 Next Scheduled EDR Contact: 10/29/2012 Data Release Frequency: Varies
---	---

HWP: EnviroStor Permitted Facilities Listing

Detailed information on permitted hazardous waste facilities and corrective action ("cleanups") tracked in EnviroStor.

Source: Department of Toxic Substances Control
Telephone: 916-323-3400
Last EDR Contact: 06/01/2012
Next Scheduled EDR Contact: 09/10/2012
Data Release Frequency: Quarterly

HWT: Registered Hazardous Waste Transporter Database

A listing of hazardous waste transporters. In California, unless specifically exempted, it is unlawful for any person to transport hazardous wastes unless the person holds a valid registration issued by DTSC. A hazardous waste transporter registration is valid for one year and is assigned a unique registration number.

Telephone: 916-440-7145

Telephone: 916-323-3836

Last EDR Contact: 06/14/2012

Last EDR Contact: 07/17/2012

Date of Government Version: 04/11/2012 Date Data Arrived at EDR: 04/12/2012 Date Made Active in Reports: 05/08/2012 Number of Days to Update: 26

PROC: Certified Processors Database A listing of certified processors.

> Date of Government Version: 06/11/2012 Date Data Arrived at EDR: 06/14/2012 Date Made Active in Reports: 07/06/2012 Number of Days to Update: 22

EDR PROPRIETARY RECORDS

EDR Proprietary Records

Manufactured Gas Plants: EDR Proprietary Manufactured Gas Plants

The EDR Proprietary Manufactured Gas Plant Database includes records of coal gas plants (manufactured gas plants) compiled by EDR's researchers. Manufactured gas sites were used in the United States from the 1800's to 1950's to produce a gas that could be distributed and used as fuel. These plants used whale oil, rosin, coal, or a mixture of coal, oil, and water that also produced a significant amount of waste. Many of the byproducts of the gas production, such as coal tar (oily waste containing volatile and non-volatile chemicals), sludges, oils and other compounds are potentially hazardous to human health and the environment. The byproduct from this process was frequently disposed of directly at the plant site and can remain or spread slowly, serving as a continuous source of soil and groundwater contamination.

Date of Government Version: N/A Date Data Arrived at EDR: N/A Date Made Active in Reports: N/A Number of Days to Update: N/A Source: EDR, Inc. Telephone: N/A Last EDR Contact: N/A Next Scheduled EDR Contact: N/A Data Release Frequency: No Update Planned

Source: Department of Toxic Substances Control

Next Scheduled EDR Contact: 10/29/2012 Data Release Frequency: Quarterly

Source: Department of Conservation

Data Release Frequency: Quarterly

Next Scheduled EDR Contact: 10/01/2012

EDR Historical Auto Stations: EDR Proprietary Historic Gas Stations

EDR has searched selected national collections of business directories and has collected listings of potential gas station/filling station/service station sites that were available to EDR researchers. EDR's review was limited to those categories of sources that might, in EDR's opinion, include gas station/filling station/service station establishments. The categories reviewed included, but were not limited to gas, gas station, gasoline station, filling station, auto, automobile repair, auto service station, service station, etc.

Date of Government Version: N/A Date Data Arrived at EDR: N/A Date Made Active in Reports: N/A Number of Days to Update: N/A Source: EDR, Inc. Telephone: N/A Last EDR Contact: N/A Next Scheduled EDR Contact: N/A Data Release Frequency: Varies

EDR Historical Cleaners: EDR Proprietary Historic Dry Cleaners

EDR has searched selected national collections of business directories and has collected listings of potential dry cleaner sites that were available to EDR researchers. EDR's review was limited to those categories of sources that might, in EDR's opinion, include dry cleaning establishments. The categories reviewed included, but were not limited to dry cleaners, cleaners, laundry, laundromat, cleaning/laundry, wash & dry etc.

Source: EDR, Inc.

Last EDR Contact: N/A

Next Scheduled EDR Contact: N/A Data Release Frequency: Varies

Telephone: N/A

Date of Government Version: N/A Date Data Arrived at EDR: N/A Date Made Active in Reports: N/A Number of Days to Update: N/A

COUNTY RECORDS

ALAMEDA COUNTY:

Contaminated Sites

A listing of contaminated sites overseen by the Toxic Release Program (oil and groundwater contamination from chemical releases and spills) and the Leaking Underground Storage Tank Program (soil and ground water contamination from leaking petroleum USTs).

Date of Government Version: 04/03/2012 Date Data Arrived at EDR: 04/04/2012 Date Made Active in Reports: 05/08/2012 Number of Days to Update: 34 Source: Alameda County Environmental Health Services Telephone: 510-567-6700 Last EDR Contact: 06/27/2012 Next Scheduled EDR Contact: 10/15/2012 Data Release Frequency: Semi-Annually

Underground Tanks

Underground storage tank sites located in Alameda county.

Date of Government Version: 04/03/2012Source: Alameda County Environmental Health ServicesDate Data Arrived at EDR: 04/04/2012Telephone: 510-567-6700Date Made Active in Reports: 05/08/2012Last EDR Contact: 06/27/2012Number of Days to Update: 34Next Scheduled EDR Contact: 10/15/2012Data Release Frequency: Semi-Annually

CONTRA COSTA COUNTY:

Site List

List includes sites from the underground tank, hazardous waste generator and business plan/2185 programs.

Date of Government Version: 06/13/2012	Source: Contra Costa Health Services Department
Date Data Arrived at EDR: 06/14/2012	Telephone: 925-646-2286
Date Made Active in Reports: 07/06/2012	Last EDR Contact: 05/07/2012
Number of Days to Update: 22	Next Scheduled EDR Contact: 08/20/2012
	Data Release Frequency: Semi-Annually

KERN COUNTY:

Underground Storage Tank Sites & Tank Listing Kern County Sites and Tanks Listing.	
Date of Government Version: 08/31/2010 Date Data Arrived at EDR: 09/01/2010 Date Made Active in Reports: 09/30/2010 Number of Days to Update: 29	Source: Kern County Environment Health Services Department Telephone: 661-862-8700 Last EDR Contact: 06/15/2012 Next Scheduled EDR Contact: 08/27/2012 Data Release Frequency: Quarterly
LOS ANGELES COUNTY:	
San Gabriel Valley Areas of Concern San Gabriel Valley areas where VOC contamination is at or above the MCL as designated by region 9 EPA office.	
Date of Government Version: 03/30/2009 Date Data Arrived at EDR: 03/31/2009 Date Made Active in Reports: 10/23/2009 Number of Days to Update: 206	Source: EPA Region 9 Telephone: 415-972-3178 Last EDR Contact: 06/21/2012 Next Scheduled EDR Contact: 10/09/2012 Data Release Frequency: No Update Planned
HMS: Street Number List Industrial Waste and Underground Storage Tank Sites.	
Date of Government Version: 03/29/2012 Date Data Arrived at EDR: 05/29/2012 Date Made Active in Reports: 06/21/2012 Number of Days to Update: 23	Source: Department of Public Works Telephone: 626-458-3517 Last EDR Contact: 07/16/2012 Next Scheduled EDR Contact: 10/26/2012 Data Release Frequency: Semi-Annually
List of Solid Waste Facilities Solid Waste Facilities in Los Angeles County.	
Date of Government Version: 04/23/2012 Date Data Arrived at EDR: 04/24/2012 Date Made Active in Reports: 05/25/2012 Number of Days to Update: 31	Source: La County Department of Public Works Telephone: 818-458-5185 Last EDR Contact: 07/26/2012 Next Scheduled EDR Contact: 11/05/2012 Data Release Frequency: Varies
City of Los Angeles Landfills Landfills owned and maintained by the City of Los Angeles.	
Date of Government Version: 03/05/2009 Date Data Arrived at EDR: 03/10/2009 Date Made Active in Reports: 04/08/2009 Number of Days to Update: 29	Source: Engineering & Construction Division Telephone: 213-473-7869 Last EDR Contact: 05/21/2012 Next Scheduled EDR Contact: 09/03/2012 Data Release Frequency: Varies
Site Mitigation List Industrial sites that have had some sort of spill or complaint.	
Date of Government Version: 12/29/2011 Date Data Arrived at EDR: 02/02/2012 Date Made Active in Reports: 02/21/2012 Number of Days to Update: 19	Source: Community Health Services Telephone: 323-890-7806 Last EDR Contact: 07/17/2012 Next Scheduled EDR Contact: 11/05/2012 Data Release Frequency: Annually

City of El Segundo Underground Storage Tank

Underground storage tank sites located in El Segundo city.

Date of Government Version: 04/26/2012 Date Data Arrived at EDR: 05/01/2012 Date Made Active in Reports: 05/24/2012 Number of Days to Update: 23	Source: City of El Segundo Fire Department Telephone: 310-524-2236 Last EDR Contact: 07/17/2012 Next Scheduled EDR Contact: 11/05/2012 Data Release Frequency: Semi-Annually
City of Long Beach Underground Storage Tank Underground storage tank sites located in the o	sity of Long Beach.
Date of Government Version: 03/28/2003 Date Data Arrived at EDR: 10/23/2003 Date Made Active in Reports: 11/26/2003 Number of Days to Update: 34	Source: City of Long Beach Fire Department Telephone: 562-570-2563 Last EDR Contact: 07/26/2012 Next Scheduled EDR Contact: 11/12/2012 Data Release Frequency: Annually
City of Torrance Underground Storage Tank Underground storage tank sites located in the o	sity of Torrance.
Date of Government Version: 03/16/2012 Date Data Arrived at EDR: 04/16/2012 Date Made Active in Reports: 05/08/2012 Number of Days to Update: 22	Source: City of Torrance Fire Department Telephone: 310-618-2973 Last EDR Contact: 07/12/2012 Next Scheduled EDR Contact: 10/29/2012 Data Release Frequency: Semi-Annually
MARIN COUNTY:	
Underground Storage Tank Sites Currently permitted USTs in Marin County.	
Date of Government Version: 05/22/2012 Date Data Arrived at EDR: 05/29/2012 Date Made Active in Reports: 07/06/2012 Number of Days to Update: 38	Source: Public Works Department Waste Management Telephone: 415-499-6647 Last EDR Contact: 07/23/2012 Next Scheduled EDR Contact: 10/22/2012 Data Release Frequency: Semi-Annually

NAPA COUNTY:

Sites With Reported Contamination

A listing of leaking underground storage tank sites located in Napa county.

Date of Government Version: 12/05/2011 Date Data Arrived at EDR: 12/06/2011	Source: Napa County Department of Environmental Management Telephone: 707-253-4269
Date Made Active in Reports: 02/07/2012	Last EDR Contact: 06/04/2012
Number of Days to Update: 63	Next Scheduled EDR Contact: 09/17/2012
	Data Release Frequency: No Update Planned

Closed and Operating Underground Storage Tank Sites Underground storage tank sites located in Napa county.

ORANGE COUNTY:

List of Industrial Site Cleanups Petroleum and non-petroleum spills.	
Date of Government Version: 05/01/2012 Date Data Arrived at EDR: 05/17/2012 Date Made Active in Reports: 06/11/2012 Number of Days to Update: 25	Source: Health Care Agency Telephone: 714-834-3446 Last EDR Contact: 05/15/2012 Next Scheduled EDR Contact: 08/27/2012 Data Release Frequency: Annually
List of Underground Storage Tank Cleanups Orange County Underground Storage Tank Cle	eanups (LUST).
Date of Government Version: 05/01/2012 Date Data Arrived at EDR: 05/18/2012 Date Made Active in Reports: 06/21/2012 Number of Days to Update: 34	Source: Health Care Agency Telephone: 714-834-3446 Last EDR Contact: 05/15/2012 Next Scheduled EDR Contact: 08/27/2012 Data Release Frequency: Quarterly
List of Underground Storage Tank Facilities Orange County Underground Storage Tank Fa	cilities (UST).
Date of Government Version: 05/01/2012 Date Data Arrived at EDR: 05/17/2012 Date Made Active in Reports: 05/24/2012 Number of Days to Update: 7	Source: Health Care Agency Telephone: 714-834-3446 Last EDR Contact: 05/15/2012 Next Scheduled EDR Contact: 08/27/2012 Data Release Frequency: Quarterly

PLACER COUNTY:

Master List of Facilities

List includes aboveground tanks, underground tanks and cleanup sites.

Date of Government Version: 06/12/2012 Date Data Arrived at EDR: 06/13/2012 Date Made Active in Reports: 07/06/2012 Number of Days to Update: 23 Source: Placer County Health and Human Services Telephone: 530-889-7312 Last EDR Contact: 06/11/2012 Next Scheduled EDR Contact: 09/24/2012 Data Release Frequency: Semi-Annually

RIVERSIDE COUNTY:

Listing of Underground Tank Cleanup Sites Riverside County Underground Storage Tank Cleanup Sites (LUST).

Date of Government Version: 04/23/2012Source: Department of Environmental HealthDate Data Arrived at EDR: 04/24/2012Telephone: 951-358-5055Date Made Active in Reports: 05/25/2012Last EDR Contact: 06/25/2012Number of Days to Update: 31Next Scheduled EDR Contact: 10/08/2012Data Release Frequency: Quarterly

Underground Storage Tank Tank List

Underground storage tank sites located in Riverside county.

Date of Government Version: 04/23/2012	Source: Department of Environmental Health
Date Data Arrived at EDR: 04/24/2012	Telephone: 951-358-5055
Date Made Active in Reports: 05/24/2012	Last EDR Contact: 06/25/2012
Number of Days to Update: 30	Next Scheduled EDR Contact: 10/08/2012
	Data Release Frequency: Quarterly

SACRAMENTO COUNTY:

Toxic Site Clean-Up List

List of sites where unauthorized releases of potentially hazardous materials have occurred.

Date of Government Version: 02/07/2012	
Date Data Arrived at EDR: 04/16/2012	
Date Made Active in Reports: 05/08/2012	
Number of Days to Update: 22	

Source: Sacramento County Environmental Management Telephone: 916-875-8406 Last EDR Contact: 07/13/2012 Next Scheduled EDR Contact: 10/22/2012 Data Release Frequency: Quarterly

Master Hazardous Materials Facility List

Any business that has hazardous materials on site - hazardous material storage sites, underground storage tanks, waste generators.

Date of Government Version: 02/02/2012 Date Data Arrived at EDR: 04/17/2012 Date Made Active in Reports: 05/08/2012 Number of Days to Update: 21 Source: Sacramento County Environmental Management Telephone: 916-875-8406 Last EDR Contact: 07/13/2012 Next Scheduled EDR Contact: 10/22/2012 Data Release Frequency: Quarterly

SAN BERNARDINO COUNTY:

Hazardous Material Permits

This listing includes underground storage tanks, medical waste handlers/generators, hazardous materials handlers, hazardous waste generators, and waste oil generators/handlers.

Date of Government Version: 05/30/2012Source: San Bernardino County Fire Department Hazardous Materials DivisionDate Data Arrived at EDR: 05/31/2012Telephone: 909-387-3041Date Made Active in Reports: 07/06/2012Last EDR Contact: 05/15/2012Number of Days to Update: 36Next Scheduled EDR Contact: 08/27/2012Data Release Frequency: Quarterly

SAN DIEGO COUNTY:

Hazardous Materials Management Division Database

The database includes: HE58 - This report contains the business name, site address, business phone number, establishment 'H' permit number, type of permit, and the business status. HE17 - In addition to providing the same information provided in the HE58 listing, HE17 provides inspection dates, violations received by the establishment, hazardous waste generated, the quantity, method of storage, treatment/disposal of waste and the hauler, and information on underground storage tanks. Unauthorized Release List - Includes a summary of environmental contamination cases in San Diego County (underground tank cases, non-tank cases, groundwater contamination, and soil contamination are included.)

Date of Government Version: 09/09/2010 Date Data Arrived at EDR: 09/15/2010 Date Made Active in Reports: 09/29/2010 Number of Days to Update: 14 Source: Hazardous Materials Management Division Telephone: 619-338-2268 Last EDR Contact: 06/15/2012 Next Scheduled EDR Contact: 09/24/2012 Data Release Frequency: Quarterly

Solid Waste Facilities

San Diego County Solid Waste Facilities.

Date of Government Version: 10/31/2011 Date Data Arrived at EDR: 11/04/2011 Date Made Active in Reports: 12/13/2011 Number of Days to Update: 39 Source: Department of Health Services Telephone: 619-338-2209 Last EDR Contact: 07/26/2012 Next Scheduled EDR Contact: 11/12/2012 Data Release Frequency: Varies

Environmental Case Listing

The listing contains all underground tank release cases and projects pertaining to properties contaminated with hazardous substances that are actively under review by the Site Assessment and Mitigation Program.

Date of Government Version: 03/23/2010 Date Data Arrived at EDR: 06/15/2010 Date Made Active in Reports: 07/09/2010 Number of Days to Update: 24 Source: San Diego County Department of Environmental Health Telephone: 619-338-2371 Last EDR Contact: 06/11/2012 Next Scheduled EDR Contact: 09/24/2012 Data Release Frequency: No Update Planned

SAN FRANCISCO COUNTY:

Local Oversite Facilities

A listing of leaking underground storage tank sites located in San Francisco county.

Date of Government Version: 09/19/2008Source: Department Of Public Health San Francisco CountyDate Data Arrived at EDR: 09/19/2008Telephone: 415-252-3920Date Made Active in Reports: 09/29/2008Last EDR Contact: 05/15/2012Number of Days to Update: 10Next Scheduled EDR Contact: 08/27/2012Data Release Frequency: Quarterly

Underground Storage Tank Information

Underground storage tank sites located in San Francisco county.

Date of Government Version: 11/29/2010	Source: Department of Public Health
Date Data Arrived at EDR: 03/10/2011	Telephone: 415-252-3920
Date Made Active in Reports: 03/15/2011	Last EDR Contact: 05/15/2012
Number of Days to Update: 5	Next Scheduled EDR Contact: 08/27/2012
	Data Release Frequency: Quarterly

SAN JOAQUIN COUNTY:

San Joaquin Co. UST

A listing of underground storage tank locations in San Joaquin county.

Date of Government Version: 03/29/2012	Source: Environmental Health Department
Date Data Arrived at EDR: 03/30/2012	Telephone: N/A
Date Made Active in Reports: 05/08/2012	Last EDR Contact: 06/21/2012
Number of Days to Update: 39	Next Scheduled EDR Contact: 10/08/2012
	Data Release Frequency: Semi-Annually

SAN MATEO COUNTY:

Business Inventory

List includes Hazardous Materials Business Plan, hazardous waste generators, and underground storage tanks.

Date of Government Version: 04/09/2012	Source: San Mateo County Environmental Health Services Division
Date Data Arrived at EDR: 04/09/2012	Telephone: 650-363-1921
Date Made Active in Reports: 05/08/2012	Last EDR Contact: 06/17/2012
Number of Days to Update: 29	Next Scheduled EDR Contact: 10/01/2012
	Data Release Frequency: Annually

Fuel Leak List

A listing of leaking underground storage tank sites located in San Mateo county.

Date of Government Version: 06/19/2012 Date Data Arrived at EDR: 06/20/2012 Date Made Active in Reports: 07/06/2012 Number of Dave to Lindate: 16	Source: San Mateo County Environmental Health Services Division Telephone: 650-363-1921 Last EDR Contact: 06/18/2012 Next Scheduled EDR Contact: 10/01/2012
Number of Days to Update: 16	Next Scheduled EDR Contact: 10/01/2012 Data Release Frequency: Semi-Annually

SANTA CLARA COUNTY:

HIST LUST - Fuel Leak Site Activity Report

A listing of open and closed leaking underground storage tanks. This listing is no longer updated by the county. Leaking underground storage tanks are now handled by the Department of Environmental Health.

Date of Government Version: 03/29/2005	Source: Santa Clara Valley Water District
Date Data Arrived at EDR: 03/30/2005	Telephone: 408-265-2600
Date Made Active in Reports: 04/21/2005	Last EDR Contact: 03/23/2009
Number of Days to Update: 22	Next Scheduled EDR Contact: 06/22/2009
	Data Release Frequency: No Update Planned

LOP Listing

A listing of leaking underground storage tanks located in Santa Clara county.

Date of Government Version: 06/04/2012	Source: Department of Environmental Health
Date Data Arrived at EDR: 06/08/2012	Telephone: 408-918-3417
Date Made Active in Reports: 07/06/2012	Last EDR Contact: 06/04/2012
Number of Days to Update: 28	Next Scheduled EDR Contact: 09/17/2012
	Data Release Frequency: Annually

Hazardous Material Facilities

Hazardous material facilities, including underground storage tank sites.

Date of Government Version: 05/15/2012	Source: City of San Jose Fire Department
Date Data Arrived at EDR: 05/15/2012	Telephone: 408-535-7694
Date Made Active in Reports: 05/25/2012	Last EDR Contact: 05/15/2012
Number of Days to Update: 10	Next Scheduled EDR Contact: 08/27/2012
	Data Release Frequency: Annually

SOLANO COUNTY:

Leaking Underground Storage Tanks

A listing of leaking underground storage tank sites located in Solano county.

Date of Government Version: 06/18/2012	Source: Solano County Department of Environmental Management
Date Data Arrived at EDR: 06/21/2012	Telephone: 707-784-6770
Date Made Active in Reports: 07/06/2012	Last EDR Contact: 06/15/2012
Number of Days to Update: 15	Next Scheduled EDR Contact: 10/01/2012
	Data Release Frequency: Quarterly

Underground Storage Tanks

Underground storage tank sites located in Solano county.

Date of Government Version: 06/18/2012	Source: Solano County Department of Environmental Management
Date Data Arrived at EDR: 06/22/2012	Telephone: 707-784-6770
Date Made Active in Reports: 07/06/2012	Last EDR Contact: 06/15/2012
Number of Days to Update: 14	Next Scheduled EDR Contact: 10/01/2012
	Data Release Frequency: Quarterly

SONOMA COUNTY:

Leaking Underground Storage Tank Sites

A listing of leaking underground storage tank sites located in Sonoma county.

Date of Government Version: 04/05/2011	:
Date Data Arrived at EDR: 04/06/2011	-
Date Made Active in Reports: 05/12/2011	I
Number of Days to Update: 36	I

Source: Department of Health Services Telephone: 707-565-6565 Last EDR Contact: 06/27/2012 Next Scheduled EDR Contact: 10/15/2012 Data Release Frequency: Quarterly

SUTTER COUNTY:

Underground Storage Tanks Underground storage tank sites located in Sutt	er county.
Date of Government Version: 06/11/2012 Date Data Arrived at EDR: 06/12/2012 Date Made Active in Reports: 07/06/2012 Number of Days to Update: 24	Source: Sutter County Department of Agriculture Telephone: 530-822-7500 Last EDR Contact: 06/11/2012 Next Scheduled EDR Contact: 09/24/2012 Data Release Frequency: Semi-Annually
VENTURA COUNTY:	
Business Plan, Hazardous Waste Producers, and Operating Underground Tanks The BWT list indicates by site address whether the Environmental Health Division has Business Plan (B), Waste Producer (W), and/or Underground Tank (T) information.	
Date of Government Version: 03/30/2012 Date Data Arrived at EDR: 05/25/2012 Date Made Active in Reports: 07/06/2012 Number of Days to Update: 42	Source: Ventura County Environmental Health Division Telephone: 805-654-2813 Last EDR Contact: 05/21/2012 Next Scheduled EDR Contact: 09/03/2012 Data Release Frequency: Quarterly
Inventory of Illegal Abandoned and Inactive Sites Ventura County Inventory of Closed, Illegal Abandoned, and Inactive Sites.	
Date of Government Version: 12/01/2011 Date Data Arrived at EDR: 12/01/2011 Date Made Active in Reports: 01/19/2012 Number of Days to Update: 49	Source: Environmental Health Division Telephone: 805-654-2813 Last EDR Contact: 07/03/2012 Next Scheduled EDR Contact: 10/22/2012 Data Release Frequency: Annually
Listing of Underground Tank Cleanup Sites Ventura County Underground Storage Tank Cleanup Sites (LUST).	
Date of Government Version: 05/29/2008 Date Data Arrived at EDR: 06/24/2008 Date Made Active in Reports: 07/31/2008 Number of Days to Update: 37	Source: Environmental Health Division Telephone: 805-654-2813 Last EDR Contact: 05/21/2012 Next Scheduled EDR Contact: 09/03/2012 Data Release Frequency: Quarterly
	vironment from potential exposure to disease causing agents, the Program regulates the generation, handling, storage, treatment and tty.
Date of Government Version: 03/30/2012 Date Data Arrived at EDR: 05/04/2012 Date Made Active in Reports: 05/25/2012 Number of Days to Update: 21	Source: Ventura County Resource Management Agency Telephone: 805-654-2813 Last EDR Contact: 04/30/2012 Next Scheduled EDR Contact: 08/13/2012 Data Release Frequency: Quarterly
Underground Tank Closed Sites List Ventura County Operating Underground Storag	ge Tank Sites (UST)/Underground Tank Closed Sites List.
Date of Government Version: 02/27/2012 Date Data Arrived at EDR: 03/21/2012 Date Made Active in Reports: 05/08/2012 Number of Days to Update: 48	Source: Environmental Health Division Telephone: 805-654-2813 Last EDR Contact: 06/27/2012 Next Scheduled EDR Contact: 10/01/2012 Data Release Frequency: Quarterly

YOLO COUNTY:

Underground Storage Tank Comprehensive Facility Report Underground storage tank sites located in Yolo county.

Date of Government Version: 03/26/2012 Date Data Arrived at EDR: 03/30/2012 Date Made Active in Reports: 05/08/2012 Number of Days to Update: 39 Source: Yolo County Department of Health Telephone: 530-666-8646 Last EDR Contact: 06/21/2012 Next Scheduled EDR Contact: 10/08/2012 Data Release Frequency: Annually

OTHER DATABASE(S)

Depending on the geographic area covered by this report, the data provided in these specialty databases may or may not be complete. For example, the existence of wetlands information data in a specific report does not mean that all wetlands in the area covered by the report are included. Moreover, the absence of any reported wetlands information does not necessarily mean that wetlands do not exist in the area covered by the report.

CT MANIFEST: Hazardous Waste Manifest Data

Facility and manifest data. Manifest is a document that lists and tracks hazardous waste from the generator through transporters to a tsd facility.

Source: Department of Energy & Environmental Protection
Telephone: 860-424-3375
Last EDR Contact: 05/22/2012
Next Scheduled EDR Contact: 09/03/2012
Data Release Frequency: Annually

NJ MANIFEST: Manifest Information Hazardous waste manifest information.

> Date of Government Version: 12/31/2010 Date Data Arrived at EDR: 07/20/2011 Date Made Active in Reports: 08/11/2011 Number of Days to Update: 22

Source: Department of Environmental Protection Telephone: N/A Last EDR Contact: 07/19/2012 Next Scheduled EDR Contact: 10/29/2012 Data Release Frequency: Annually

NY MANIFEST: Facility and Manifest Data

Manifest is a document that lists and tracks hazardous waste from the generator through transporters to a TSD facility.

Date of Government Version: 05/01/2012 Date Data Arrived at EDR: 05/09/2012 Date Made Active in Reports: 06/14/2012 Number of Days to Update: 36 Source: Department of Environmental Conservation Telephone: 518-402-8651 Last EDR Contact: 05/09/2012 Next Scheduled EDR Contact: 08/20/2012 Data Release Frequency: Annually

PA MANIFEST: Manifest Information Hazardous waste manifest information.

> Date of Government Version: 12/31/2010 Date Data Arrived at EDR: 04/27/2012 Date Made Active in Reports: 06/05/2012 Number of Days to Update: 39

RI MANIFEST: Manifest information Hazardous waste manifest information

> Date of Government Version: 12/31/2010 Date Data Arrived at EDR: 06/24/2011 Date Made Active in Reports: 06/30/2011 Number of Days to Update: 6

Source: Department of Environmental Protection Telephone: 717-783-8990 Last EDR Contact: 07/19/2012 Next Scheduled EDR Contact: 11/05/2012 Data Release Frequency: Annually

Source: Department of Environmental Management Telephone: 401-222-2797 Last EDR Contact: 02/27/2012 Next Scheduled EDR Contact: 06/11/2012 Data Release Frequency: Annually

WI MANIFEST: Manifest Information Hazardous waste manifest information.

> Date of Government Version: 12/31/2010 Date Data Arrived at EDR: 08/19/2011 Date Made Active in Reports: 09/15/2011 Number of Days to Update: 27

Source: Department of Natural Resources Telephone: N/A Last EDR Contact: 07/16/2012 Next Scheduled EDR Contact: 10/01/2012 Data Release Frequency: Annually

Oil/Gas Pipelines: This data was obtained by EDR from the USGS in 1994. It is referred to by USGS as GeoData Digital Line Graphs from 1:100,000-Scale Maps. It was extracted from the transportation category including some oil, but primarily gas pipelines.

Electric Power Transmission Line Data Source: Rextag Strategies Corp. Telephone: (281) 769-2247

U.S. Electric Transmission and Power Plants Systems Digital GIS Data

Sensitive Receptors: There are individuals deemed sensitive receptors due to their fragile immune systems and special sensitivity to environmental discharges. These sensitive receptors typically include the elderly, the sick, and children. While the location of all sensitive receptors cannot be determined, EDR indicates those buildings and facilities - schools, daycares, hospitals, medical centers, and nursing homes - where individuals who are sensitive receptors are likely to be located.

AHA Hospitals: Source: American Hospital Association, Inc. Telephone: 312-280-5991 The database includes a listing of hospitals based on the American Hospital Association's annual survey of hospitals. Medical Centers: Provider of Services Listing Source: Centers for Medicare & Medicaid Services Telephone: 410-786-3000 A listing of hospitals with Medicare provider number, produced by Centers of Medicare & Medicaid Services, a federal agency within the U.S. Department of Health and Human Services. Nursing Homes Source: National Institutes of Health Telephone: 301-594-6248 Information on Medicare and Medicaid certified nursing homes in the United States. **Public Schools** Source: National Center for Education Statistics Telephone: 202-502-7300 The National Center for Education Statistics' primary database on elementary and secondary public education in the United States. It is a comprehensive, annual, national statistical database of all public elementary and secondary schools and school districts, which contains data that are comparable across all states. **Private Schools** Source: National Center for Education Statistics Telephone: 202-502-7300 The National Center for Education Statistics' primary database on private school locations in the United States. Daycare Centers: Licensed Facilities Source: Department of Social Services Telephone: 916-657-4041

Flood Zone Data: This data, available in select counties across the country, was obtained by EDR in 2003 & 2011 from the Federal Emergency Management Agency (FEMA). Data depicts 100-year and 500-year flood zones as defined by FEMA.

NWI: National Wetlands Inventory. This data, available in select counties across the country, was obtained by EDR in 2002 and 2005 from the U.S. Fish and Wildlife Service.

Scanned Digital USGS 7.5' Topographic Map (DRG)

Source: United States Geologic Survey

A digital raster graphic (DRG) is a scanned image of a U.S. Geological Survey topographic map. The map images are made by scanning published paper maps on high-resolution scanners. The raster image

is georeferenced and fit to the Universal Transverse Mercator (UTM) projection.

STREET AND ADDRESS INFORMATION

© 2010 Tele Atlas North America, Inc. All rights reserved. This material is proprietary and the subject of copyright protection and other intellectual property rights owned by or licensed to Tele Atlas North America, Inc. The use of this material is subject to the terms of a license agreement. You will be held liable for any unauthorized copying or disclosure of this material.