

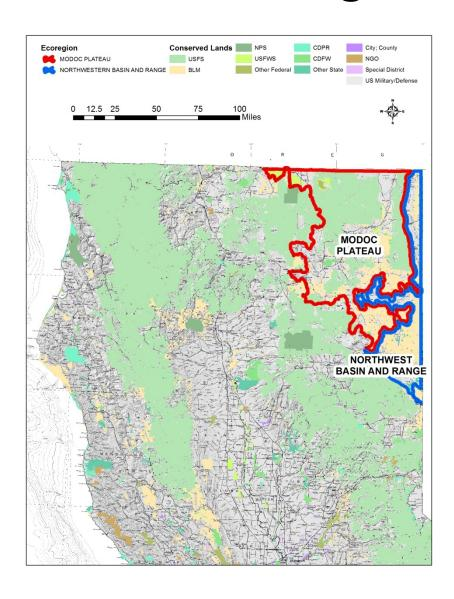


State Wildlife Action Plan 2015 Update

Modoc Plateau & Northwest Basin and Range
Sagebrush Steppe

Richard Shinn Jr., Brad Henderson, Bob Hawkins
12 November 2013

Modoc Plateau/Northwest Basin and Range





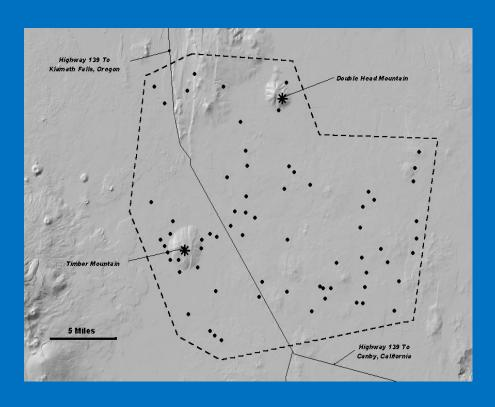
Species Associated with Target



Stresses and Threats

Western juniper expansion Invasive annual grass (cheatgrass, medusahead) Fragmentation due to development/energy e proveudion. 2015 - Potential ESA listing (sage-grouse) = land use restriction

Vegetation Monitoring on Devil's Garden



- 69 linear transects and photo stations established and measured 4 times from 1957-1998
- Since 1967, tree overstory increased, live shrubs declined and dead shrubs increased


50 Years of Vegetation Change on Devil's Garden



1948 1998

Schaefer et al. 2003.

50 years of vegetation change on Devil's Garden

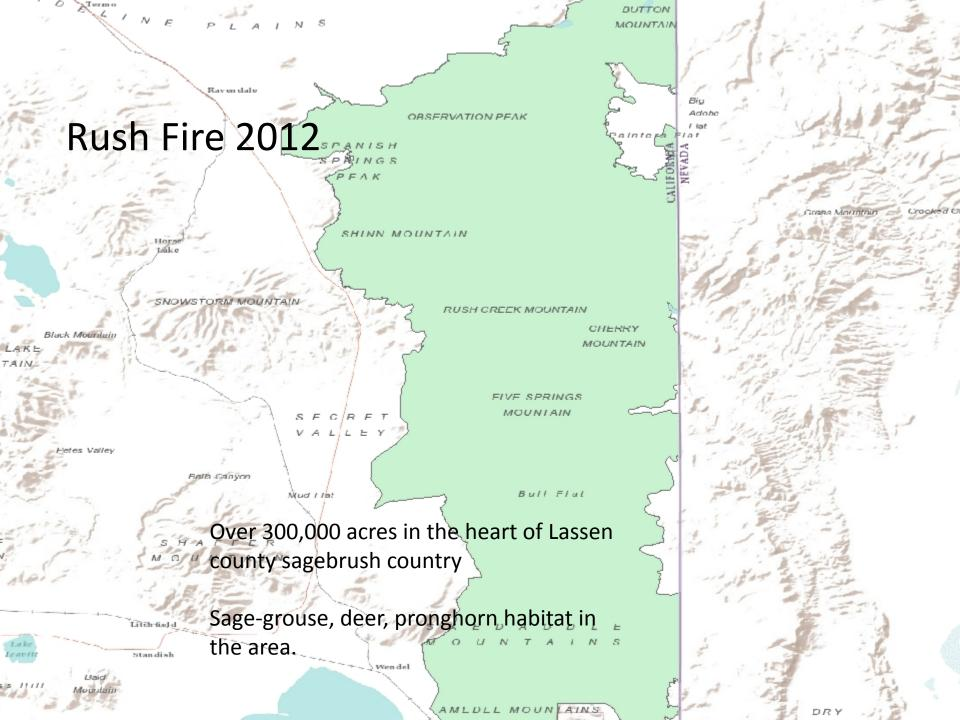




1948 1998

Cheatgrass









Post fire landscape



Invasive species management objectives

Reduce spread of invasive annual grasses/juniper Remove pockets of invasives from otherwise intact sagesteppe habitats Restoration in highest priority areas Coordinate management efforts



